

# PALM AVENUE REVITALIZATION PLAN

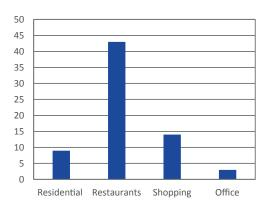
What community members are saying about Palm Avenue...

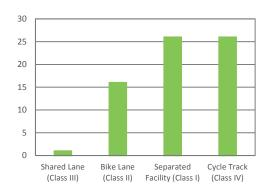
What types of new land uses would you like to see along Palm Avenue?

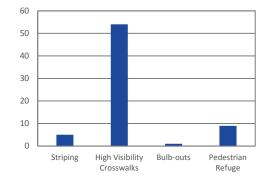
Which type of bikeway do you think is most suitable for Palm Avenue?

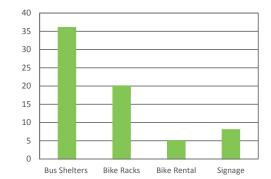
Which types of pedestrian crossings do you think are needed along Palm Avenue?


Which kind of transit amenities do you think are most needed along Palm Avenue?













38% Indicated Class I or IV





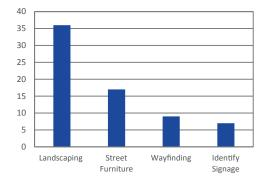
52% Indicated Bus Shelters

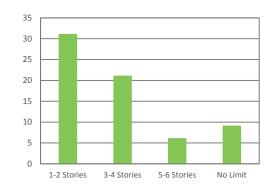


# PALM AVENUE REVITALIZATION PLAN

### What community members are saying about Palm Avenue...

Which kind of streetscape design features would you like to see along Palm Avenue?







MASSAGE THAI WAY

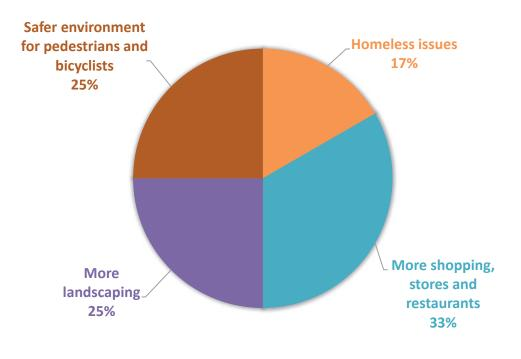
46% Indicated 1-2 Stories

How tall should the tallest

building be along Palm

Avenue?

#### Additional Comments:



### PALM AVENUE REVITALIZATION PLAN Community Workshop #1 - Summary of Input

#### **Visioning Station 1**

#### What do you like about Palm Avenue?

- Plants in median
- Pond 20 fencing
- Uniform decoration, signage, vegetation
- Lots of old bars and hangouts are gone



#### What do you dislike about Palm Avenue?

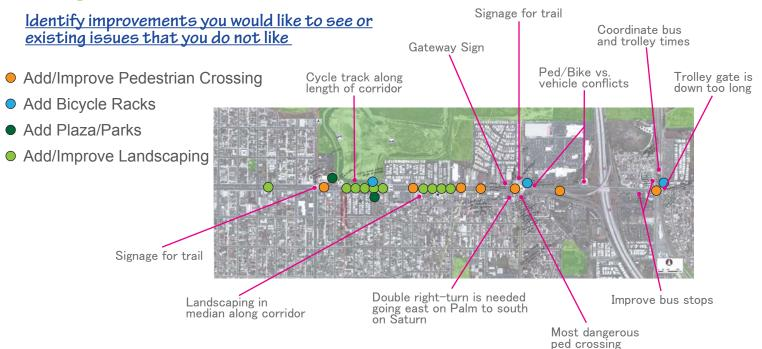
- Crazy traffic; kids driving
- South San Diego and its citizens are too often ignored
- Intersection of Hollister and Palm Ave...Messy!
- School bus pickup on Palm Ave a little scary
- Disreptuable businesses

#### What is your future vision Palm Avenue?

- Remove parking from Palm Avenue to side streets
- Xeriscaping, drought resistant trees in median
- Safe & sustainable Palm Avenue
- Improve pedestrian access from Saturn to Trolley
- Alternative entrance to Southland Plaza from I-5
- Traffic lanes not diminished in width or number
- Eliminate parking on Palm Avenue or on one side
- Consistant look from IB to Trolley
- Want walkable neighborhood uses
- Improved senior center & pool at Pond 20
- Wide sidewalks w/ peds separate from bikes, skateboards and cars
- Ped bridge over Palm Avenue
- Thematic signage
- Paved & colored cycle track
- More trash receptacles
- Speed limit control
- Less density
- Safer crossings
- More bike facilities



### **Visioning Station 2**

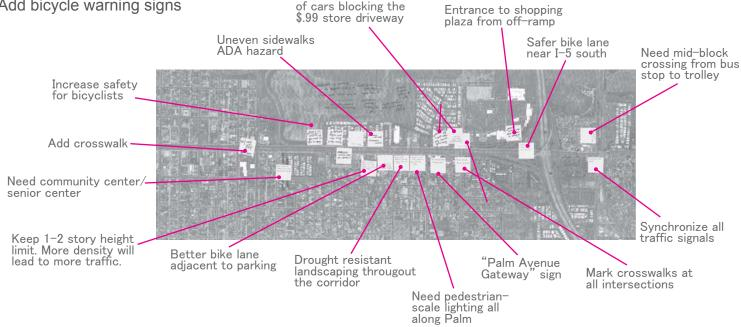


### PALM AVENUE REVITALIZATION PLAN **Community Workshop #1 - Summary of Input**

#### Visioning Station 2 (continued)

#### General Comments:

- Add ped countdown signal heads
- Driveways are problematic for wheelchairs
- Add flashing beacon crosswalks
- Gray water for landscaping
- Add bicycle warning signs



Increased enforcement

#### **Visioning Station 3**

"Streetmix" program displayed the existing variations between three Palm Avenue cross-sections

Participants were invited to alter the cross-sections to add/remove/change vehicle lanes, bike facilities, sidewalks, and building heights while using the existing curb-to-curb widths.

This activity helped participants envision what Palm Avenue could look like with different features and dimensions.





