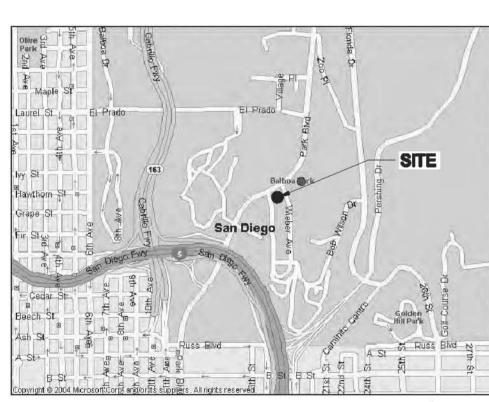


BALBOA PARK ACTIVITY CENTER 2117 PARK BOULEVARD SAN DIEGO, CA 92101 NAVAL HOSPITAL

VICINITY MAP





THOMAS GUIDE PAGE 1289, C1

ADDRESS: 2117 PARK BOULEVARD SAN DIEGO, CA 92101

COORDINATES OF ANTENNA SECTORS (NAD 83)

ALPHA,: LATITUDE: 32° 43' 37.81" NORTH

BETA & LONGITUDE: 117" 08' 50.93" WEST

COORDINATES OF ANTENNA SECTORS (NAD 27) ALPHA,: LATITUDE: 32° 43' 37.63" NORTH

BETA & LONGITUDE: 117" 08' 47.81" WEST

DIRECTIONS:

(FROM VZW'S OFFICES IN IRVINE:) TAKE I-5 SOUTH TO I-805 SOUTH; CONTINUE ON 1-805 SOUTH TO 1-163 SOUTH; CONTINUE SOUTH ON I-163 TO PARK BOULEVARD EXIT: TAKE THE PARK BOULEVARD EXIT AND TURN LEFT ON PARK BOULEVARD; CONTINUE NORTH ON PARK BOULEVARD AND FOLLOW SIGNS TO ACTIVITY CENTER.

NOTE

THE ANTENNAS ARE LOCATED MORE THAN 100 FEET FROM THE PROPERTY LINE OF THE FOLLOWING PRIMARY USES: DAY CARE, ELEMENTARY OR MIDDLE SCHOOL, OR RESIDENTIAL, THIS WILL DETERMINE THE PERMIT PROCESS LEVEL.

CONSULTANT TEAM

ARCHITECT:

WILLIAM BOOTH & ROBERT SUAREZ ARCHITECTURE & PLANNING 325 CARLSBAD VILLAGE DRIVE, SUITE D2 CARLSBAD, CA 92008 (760) 434-8474 (760) 434-8596 (FAX)

LEASING/PLANNING:

PLANCOM, INC. BRENT HELMING **302 STATE PLACE** ESCONDIDO, CA 92029 (760) 533-6065

SURVEYOR:

FLOYD SURVEYING 11576 NORGATE CIRCLE CORONA, CA 92880 (951) 739-7949

PERMITS REQUIRED

● PLANNED DEVELOPMENT PERMIT (PDP) - PROCESS 4

SCALE

THE DRAWING SCALES SHOWN IN THIS SET REPRESENT THE CORRECT SCALE ONLY WHEN THESE DRAWINGS ARE PRINTED IN A 24" x 36" FORMAT. IF THIS DRAWING SET IS NOT 24" x 36", THIS SET IS NOT TO SCALE.

PROJECT SUMMARY

APPLICANT:

15505 SAND CANYON AVENUE

IRVINE, CA 92618

CONTACT: BRENT HELMING PHONE: (760) 533-6065

OWNER:

1200 THIRD AVENUE, SUITE 1700 SAN DIEGO, CA 92101

CONTACT: CAROL YOUNG

SUPERVISING PROPERTY AGENT PHONE: (619) 236-6081

PROJECT DESCRIPTION:

- INSTALLATION OF VERIZON WIRELESS TELECOMMUNICATION EQUIPMENT RACKS INSIDE A NEW POUR-IN-PLACE CONCRETE EQUIPMENT BUILDING ON A CONCRETE PAD
- INSTALLATION OF THREE (3) VERIZON WIRELESS ANTENNA SECTORS, OF FOUR (4) ANTENNAS EACH (TOTAL OF 12 ANTENNAS) INSIDE A
 NEW 54'-1" HIGH POUR-IN-PLACE CONCRETE MONUMENT TOWER BEHIND RF TRANSPARENT SCREENS
- INSTALLATION OF TWO (2) NEW GPS ANTENNAS
- INSTALLATION OF A NEW 200 AMP ELECTRICAL SERVICE FROM EXISTING SDG&E ELECTRICAL TRANSFORMER
- INSTALLATION OF A NEW TELCO SERVICE CONNECTION FROM EXISTING TELCO ROOM AT GRADE LEVEL
- MINOR LANDSCAPE AND IRRIGATION IS PLANNED FOR THIS PROJECT

PROJECT ADDRESS: 2117 PARK BOULEVARD SAN DIEGO, CA 92101

52,515 SF

ASSESSORS PARCEL NUMBER: 534-450-11

EXISTING ZONING: UNZONED

TOTAL SITE AREA: 1,504,286 SF

34.53 ACRES

EXISTING & PROPOSED BUILDING AREA: EXISTING BUILDING "A" AREA: 37,969 SF EXISTING BUILDING "B" AREA: 7,725 SF

EXISTING BUILDING "C" AREA: 6,480 SF PROPOSED VERIZON BUILDING AREA: 247 SF PROPOSED MECH. ENCLOSURE AREA: 94 SF

PROPOSED PROJECT AREA: 341 SF

TOTAL BUILDING AREA:

TYPE VB

PROPOSED OCCUPANCY:

NOTE: THERE ARE NO EXISTING TELECOMMUNICATIONS FACILITIES

REQUIRED INFORMATION FOR **AIRPORT AUTHORITY** CONSISTENCY DETERMINATION

1. HEIGHT OF BUILDING(S) ABOVE GRADE: 54.11 FT.

2. MAXIMUM FEET ABOVE MEAN SEA LEVEL: 306.27 FT.

3. LOT COVERAGE: 3.4%

4. TOTAL BUILDING SPACE AREA: 52,421 SF 5. AREA OF PROPERTY: 1,504,286 SF

6. FLOOR AREA RATIO (FAR):

A. PROPERTY DEED OR TITLE REPORT LISTING CURRENT OWNER

B. ASSESSOR'S PARCEL MAP PAGE SHOWING PROPERTY

C. FAA PART 77 DETERMINATION OF NO HAZARD

SHEET SCHEDULE

TITLE SHEET & PROJECT DATA

SITE PLAN

WATER POLLUTION CONTROL PLANS

ENLARGED SITE PLAN

EQUIPMENT FLOOR PLAN

EQUIPMENT ROOF PLAN & ANTENNA PLAN

EXTERIOR ELEVATIONS

TOWER ELEVATIONS

LANDSCAPE DEVELOPMENT PLAN

PLANTING LEGEND

SITE SURVEY

SITE SURVEY SITE SURVEY

LEGAL DESCRIPTION:

THAT PORTION OF THE PUEBLO LANDS OF SAN DIEGO. IN THE CITY OF SAN DIEGO, COUNTY OF SAN DIEGO, STATE OF CALIFORNIA, ACCORDING TO MISCELLANEOUS MAPS THEREOF NO. 36 BY JAMES PASCOE, FILED IN THE OFFICE OF THE COUNTY RECORDER OF SAID COUNTY, BEING A PORTION OF PUEBLO LOT 1136 AND PUEBLO LOT 1143 OF SAID PUEBLO LAND ACCORDING TO MISCELLANEOUS MAPS THEREOF NO. 35. BY CHARLES B. POOLE, FILED IN THE OFFICE OF THE COUNTY RECORDER OF SAID COUNTY.

APPLICABLE CODES

ALL WORK SHALL COMPLY WITH THE FOLLOWING APPLICABLE CODES:

CALIFORNIA STATE BUILDING CODE, TITLE 24, 2010 EDITION CALIFORNIA PLUMBING CODE, 2010 EDITION

CALIFORNIA MECHANICAL CODE, 2010 EDITION CALIFORNIA ELECTRICAL CODE, 2010 EDITION CALIFORNIA ENERGY CODE, 2010 EDITION

IN THE EVENT OF CONFLICT, THE MOST RESTRICTIVE CODE SHALL PREVAIL

ACCESSIBILITY DISCLAIMER

THIS PROJECT IS AN UNOCCUPIED WIRELESS PCS TELECOMMUNICATIONS FACILITY AND, ACCORDING TO WRITTEN INTERPRETATION FROM THE CALIFORNIA DEPARTMENT OF THE STATE ARCHITECT, IS EXEMPT FROM DISABLED ACCESS REQUIREMENTS.



PREPARED FOR



P.O. BOX 19707 IRVINE, CA 92623-9707 (949) 222-7000

APPROVALS

DATE

DATE

DATE

DATE

DATE

PROJECT NAME

BALBOA PARK ACTIVITY CENTER

(NAVAL HOSPITAL) 2117 PARK BOULEVARD SAN DIEGO, CA 92101 SAN DIEGO COUNTY

DRAWING DATES

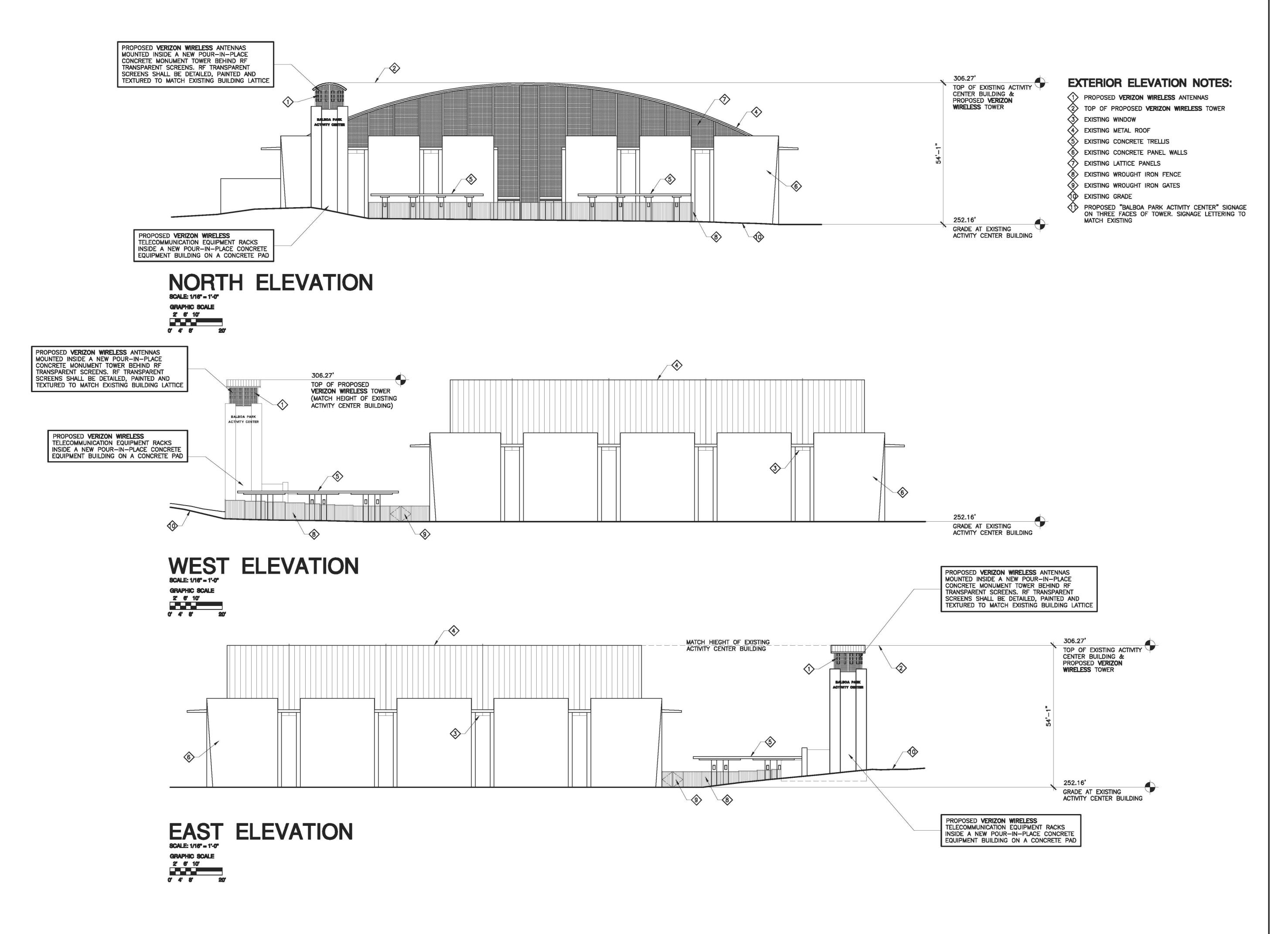
100% ZD (se) 1A-CERT. 100% ZD (rd) PLANNING REV. 100% ZD (rd) 06/27/11


PLANNING REV. 100% ZD (rd)

SHEET TITLE

TITLE SHEET PROJECT DATA

PROJECTS\Verizon\11054zd





WILLIAM M. BOOTH. ARCHITECT ROBERT J. SUAREZ. ARCHITECT P. O. BOX 4651. CARLSBAD, CA. 92018 (760) 434-8474



PREPARED FOR



P.O. BOX 19707 IRVINE, CA 92623-9707 (949) 222-7000

APPROVALS

DATE

DATE

DATE

DATE

DATE

DATE

EE/IN

DATE

EE/OUT

PROJECT NAME

BALBOA PARK ACTIVITY CENTER (NAVAL HOSPITAL)

2117 PARK BOULEVARD SAN DIEGO, CA 92101 SAN DIEGO COUNTY

DRAWING DATES

04/15/11

100% ZD (se)
1A-CERT. 100% ZD (rd)
PLANNING REV. 100% ZD (rd)
PLANNING REV. 100% ZD (rd)

SHEET TITLE

EXTERIOR ELEVATIONS

PROJECTS\Verizon\11054zd

PLANTING LEGEND

SYMBOL	BOTANICAL NAME	COMMON NAME	FORM / FUNCTION	PLANTING SIZE	QUANTITY	MATURE HEIGHT & SPREAD	EXISTING HEIGHT & SPREAD
Ti	SCHINUS MOLLE	CALIFORNIA PEPPER TREE	EXISTING	EXISTING	5	40' HT 40' W.	32' HT 30' W.
T2	EUCALYPTUS CITRIODORA	LEMON SCENTED EUCALYPTUS	EXISTING	EXISTING	3	60' HT 40' W.	64' H⊤ 32' W.
T3	EUCALYPTUS POLYANTHEMOS	SILVER DOLLAR EUCALYPTUS	EXISTING	EXISTING	7	75' HT 45' W.	50° HT 30° W.
T4	ARBUTUS MENZIESII	PACIFIC MANDRONE	EXISTING	EXISTING	4	80' HT 60' W.	45° HT 30° W.
T4	ARBUTUS MENZIESII	PACIFIC MANDRONE	EXISTING	RELOCATE 6™ CALIPER	1	80' HT 60' W.	15' HT 15' W.
T4	ARBUTUS MENZIESII	PACIFIC MANDRONE	EXISTING	RELOCATED 6" CALIPER	1	80' HT 60' W.	15' HT 15' W.
81	SALVIA FARINACEA	BLUE SALVIA	EXISTING	EXISTING	1	2' HT 2' W.	-
82	BRUXUS MICROPHYLLA	JAPANESE BOXWOOD	EXISTING	EXISTING	55	6' HT 4' W.	-
82	BRUXUS MICROPHYLLA	JAPANESE BOXWOOD	SCREENING SHRUB	15 GAL.	10	6' HT 4' W.	-
83	ACACIA REDOLENS	PROSTRATE ACACIA	EXISTING	REMOVE & REPLACE W/SAME SIZE & SPECIES	15	2' HT 15' W.	
83	ACACIA REDOLENS	PROSTRATE ACACIA	SCREENING SHRUB	15 GAL.	9	2' HT 15' W.	-
VI	BOUGAINVILLEA SPECTABILIS	BOUGAINVILLEA	CLIMBING VINE	EXISTING	2	30' HT 30' W.	-
V2	WISTERIA SINENSIS	WISTERIA	CLIMBING VINE	EXISTING	9	15' HT 25' W.	<u></u>
G1 × ×	LANTANA MONTEVIDENSIS	TRAILING LANTANA	GROUND COVER	REMOVE & REPLACE W/SAME SIZE & SPECIES	-	15" HT 6' W.	-
	_,	MULCH	GROUND COVER	EXISTING	-	-	-



ARCHITECTURE ## PLANNING WILLIAM M. BOOTH. ARCHITECT ROBERT J. SUAREZ. ARCHITECT





PREPARED FOR



P.O. BOX 19707 IRVINE, CA 92623-9707 (949) 222-7000

APPROVALS

DATE DATE DATE

DATE DATE

DATE

PROJECT NAME

DATE

BALBOA PARK **ACTIVITY CENTER** (NAVAL HOSPITAL)

2117 PARK BOULEVARD SAN DIEGO, CA 92101 SAN DIEGO COUNTY


DRAWING DATES


04/15/11 100% ZD (se)
06/20/11 1A-CERT. 100% ZD (rd)
06/27/11 PLANNING REV. 100% ZD (rd)
08/17/11 PLANNING REV. 100% ZD (rd)

SHEET TITLE

PLANTING LEGEND

PROJECTS\Verizon\11054zd





Photosimulation of proposed telecommunications site: Location B



PROPOSED