TITLE: STATE ROUTE 52 - SANTO ROAD TO MISSION GORGE ROAD

DEPARTMENT: ENGINEERING AND CAPITAL PROJECTS PROJECT: T1

COUNCIL DISTRICT: 7

CIP NO.: N/A COMMUNITY PLAN: TIERRASANTA

DESCRIPTION: THIS PROJECT PROVIDED FOR THE EXTENSION OF STATE ROUTE 52 FROM SANTO ROAD TO

MISSION GORGE ROAD WITH A CLASS I BICYCLE PATH.

JUSTIFICATION: THIS PROJECT WAS COMPLETED IN CONFORMANCE WITH THE CITY'S PROGRESS GUIDE,

GENERAL PLAN GUIDELINES AND THE TIERRASANTA COMMUNITY PLAN, AND RESULTED

IN THE DESIGN AND CONSTRUCTION OF STATE ROUTE 52 AS A 4-LANE FREEWAY.

SCHEDULE: COMPLETED IN 1993

COST/FUNDING: \$104,200,000 STATE



TITLE: TIERRASANTA BLVD. - SANTO RD. WESTERLY TO I-15

DEPARTMENT: ENGINEERING AND CAPITAL PROJECTS PROJECT: T2

COUNCIL DISTRICT: 7

CIP NO.: 52-367.0 COMMUNITY PLAN: TIERRASANTA

DESCRIPTION: THIS PROJECT PROVIDED FOR THE WIDENING OF TIERRASANTA BOULEVARD ON THE SOUTH

SIDE BY 10 FEET, FROM SANTO ROAD WESTERLY FOR 1,700 FEET, AND AN ADDITIONAL RIGHT TURN LANE ON TIERRASANTA BOULEVARD AT THE SANTO ROAD INTERSECTION WITH CLASS

II BICYCLE LANES.

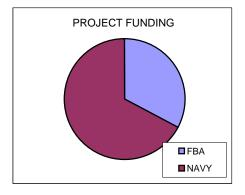
JUSTIFICATION: THIS PROJECT WAS COMPLETED IN CONFORMANCE WITH THE CITY'S PROGRESS

GUIDE, GENERAL PLAN GUIDELINES, AND THE TIERRASANTA COMMUNITY PLAN.

SCHEDULE: COMPLETED IN 1988

COST/FUNDING: FBA \$82,851

NAVY \$170,000 Total: \$252,851





TITLE: TIERRASANTA BOULEVARD -

COLINA DORADO TO MISSION GORGE ROAD

DEPARTMENT: ENGINEERING AND CAPITAL PROJECTS PROJECT: T3

COUNCIL DISTRICT: 7

CIP NO.: N/A COMMUNITY PLAN: TIERRASANTA

DESCRIPTION: THIS PROJECT PROVIDES FOR THE EXTENSION OF TIERRASANTA BOULEVARD AS A FOUR-LANE

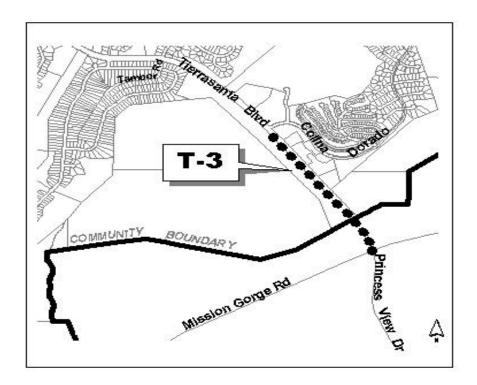
MAJOR STREET FROM POINT WEST OF COLINA DORADO DRIVE TO MISSION GORGE ROAD AT PRINCESS VIEW DRIVE. IMPROVEMENTS WILL INCLUDE RECONSTRUCTION OF THE CREST ON TIERRASANTA BOULEVARD AT COLINA DORADO, A BRIDGE ACROSS THE SAN DIEGO RIVER, AND MODIFICATION OF THE EXISTING TRAFFIC SIGNAL SYSTEM AT MISSION GORGE ROAD.

JUSTIFICATION THIS PROJECT IS IN CONFORMANCE WITH THE CITY'S PROGRESS GUIDE, GENERAL

PLAN GUIDELINES, AND THE TIERRASANTA COMMUNITY PLAN

SCHEDULE: ON HOLD

COST/FUNDING: \$25,061,700 UNIDENTIFIED



TITLE: SANTO ROAD -

NORTHERLY TERMINUS TO STATE ROUTE 52

DEPARTMENT: ENGINEERING AND CAPITAL PROJECTS PROJECT: T4

COUNCIL DISTRICT: 7

CIP NO.: N/A COMMUNITY PLAN: TIERRASANTA

DESCRIPTION: THIS PROJECT PROVIDED FOR THE EXTENSION OF SANTO ROAD FROM ITS PREVIOUS

TERMINUS NEAR PORTOBELO DRIVE, NORTHERLY TO THE STATE ROUTE 52 INTERCHANGE,

RESULTING IN A FOUR-LANE FACILITY WITH CLASS II BICYCLE LANES.

JUSTIFICATION: THIS PROJECT WAS COMPLETED IN CONFORMANCE WITH THE CITY'S PROGRESS

GUIDE, GENERAL PLAN GUIDELINES, AND THE TIERRASANTA COMMUNITY PLAN

SCHEDULE: COMPLETED IN 1993

COST/FUNDING: \$450,000 STATE



TITLE: CLAIREMONT MESA BLVD. - RUEDA TO JACKSON DR.

DEPARTMENT: ENGINEERING AND CAPITAL PROJECTS PROJECT: T5

COUNCIL DISTRICT: 7

CIP NO.: N/A COMMUNITY PLAN: TIERRASANTA

DESCRIPTION: THIS PROJECT PROVIDES FOR THE CONSTRUCTION OF CLAIREMONT MESA BLVD.

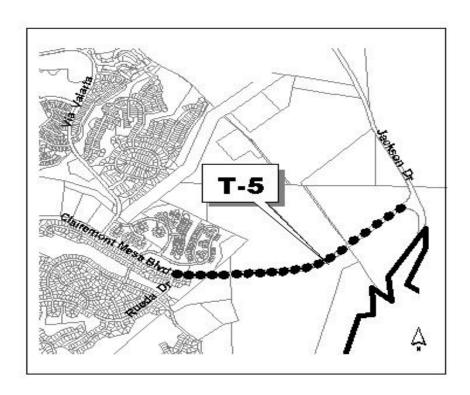
TO A FOUR-LANE MAJOR STREET FROM EASTERLY OF RUEDA DRIVE TO JACKSON DR.

JUSTIFICATION: THIS PROJECT IS IN CONFORMANCE WITH THE CITY'S PROGRESS GUIDE, GENERAL

PLAN GUIDELINES, AND THE TIERRASANTA COMMUNITY PLAN.

SCHEDULE: ON HOLD

COST/FUNDING: \$15,773,720 UNIDENTIFIED



TITLE: JACKSON DRIVE - MISSION GORGE ROAD TO SR-52

DEPARTMENT: ENGINEERING AND CAPITAL PROJECTS PROJECT: T6

COUNCIL DISTRICT: 7

CIP NO.: N/A COMMUNITY PLAN: TIERRASANTA

DESCRIPTION: THIS PROJECT PROVIDES FOR THE CONSTRUCTION OF JACKSON DRIVE TO MEET FOUR-LANE

MAJOR STREET STANDARDS FROM MISSION GORGE RD NORTHERLY THROUGH MISSION TRAILS REGIONAL PARK TO S.R. 52, FOR A DISTANCE OF ABOUT 17,400 FT. IMPROVEMENTS WILL ALSO

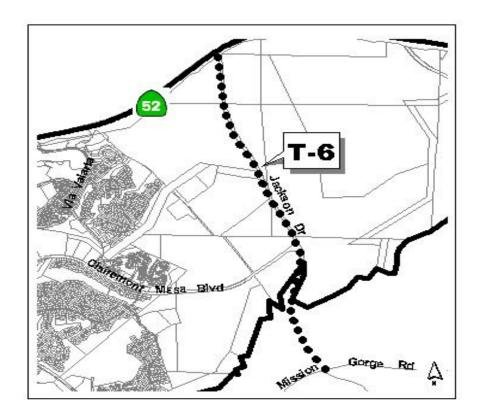
INCLUDE A 1,500 FOOT BRIDGE AND CLASS II BICYCLE LANES.

JUSTIFICATION: THIS PROJECT IS IN CONFORMANCE WITH THE CITY'S PROGRESS GUIDE, GENERAL

PLAN GUIDELINES, AND THE TIERRASANTA COMMUNITY PLAN.

SCHEDULE: ON HOLD

COST/FUNDING: \$62,219,180 UNIDENTIFIED



TITLE: ANTIGUA BOULEVARD -

PRESENT TERMINUS TO VIA VALARTA

DEPARTMENT: ENGINEERING AND CAPITAL PROJECTS PROJECT: T7

COUNCIL DISTRICT: 7

CIP NO.: N/A COMMUNITY PLAN: TIERRASANTA

DESCRIPTION: THIS PROJECT EXTENDS ANTIGUA BOULEVARD FROM ITS PRESENT TERMINUS EASTERLY TO

VIA VALARTA AS A FOUR-LANE COLLECTOR STREET, A DISTANCE OF 2,100 FEET WITH CLASS II

BICYCLE LANES.

JUSTIFICATION: THIS PROJECT WAS COMPLETED IN CONFORMANCE WITH THE CITY'S PROGRESS GUIDE,

GENERAL PLAN GUIDELINES, AND THE TIERRASANTA COMMUNITY PLAN.

SCHEDULE: COMPLETED IN 1990

COST/FUNDING: \$2,100,000 SUBDIVIDER



TITLE: PORTOBELO DRIVE/VIA VALARTA

DEPARTMENT: ENGINEERING AND CAPITAL PROJECTS PROJECT: T8

COUNCIL DISTRICT: 7

CIP NO.: N/A COMMUNITY PLAN: TIERRASANTA

DESCRIPTION: THIS IMPROVEMENT WOULD EXTEND PORTOBELO DRIVE EASTERLY FROM ITS TERMINUS AS A

TWO-LANE COLLECTOR STREET FOR A DISTANCE OF APPROXIMATELY 2,600 FEET; AND VIA VALARTA, FROM PORTOBELO DRIVE SOUTHERLY AS A FOUR-LANE COLLECTOR STREET WITH

CLASS II BIKE LANES, FOR A DISTANCE OF 5,000 FEET.

JUSTIFICATION: THIS PROJECT WAS COMPLETED IN CONFORMANCE WITH THE CITY'S PROGRESS GUIDE,

GENERAL PLAN GUIDELINES, AND THE TIERRASANTA COMMUNITY PLAN.

SCHEDULE: COMPLETED IN 1990

COST/FUNDING: \$4,200,000 SUBDIVIDER



TITLE: SANTO ROAD - PATRIOT STREET TO AMBROSIA DRIVE

DEPARTMENT: ENGINEERING AND CAPITAL PROJECTS PROJECT: T9

COUNCIL DISTRICT: 7

CIP NO.: N/A COMMUNITY PLAN: TIERRASANTA

DESCRIPTION: THIS PROJECT PROVIDES FOR THE SOUTHERLY EXTENSION OF SANTO ROAD FROM ITS

SOUTHERN TERMINUS NEAR PATRIOT STREET TO ITS NORTHERN TERMINUS AT AMBROSIA DRIVE. THE PROJECT WILL COMPLETE THE GAP ON SANTO ROAD. CONSTRUCTION IS A FOURLANE MAJOR STREET, APPROXIMATELY 1,800 FEET. CONSTRUCTION OF THIS ROAD IS DEPENDENT UPON FULL DEVELOPMENT OF ABUTTING PROPERTY WHICH IS OWNED BY THE

U.S. NAVY AND INCLUDES OPEN SPACE. THIS PROJECT WILL ALSO INCLUDE CLASS II BICYCLE

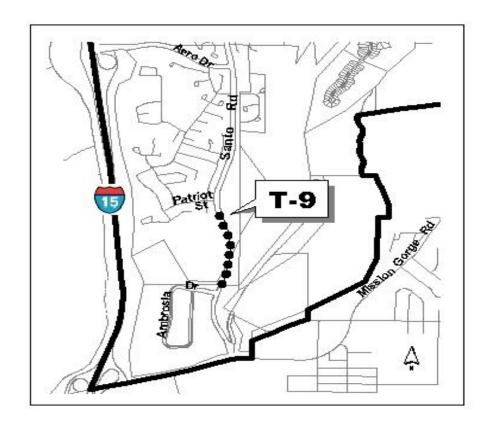
LANES.

JUSTIFICATION: THIS PROJECT IS IN CONFORMANCE WITH THE CITY'S PROGRESS GUIDE, GENERAL PLAN

GUIDELINES, AND THE TIERRASANTA COMMUNITY PLAN.

SCHEDULE: ON HOLD

COST/FUNDING: \$6,948,332 UNIDENTIFIED



TRAFFIC SIGNALS - TIERRASANTA COMMUNITY

DEPARTMENT: ENGINEERING AND CAPITAL PROJECTS PROJECT: T10

COUNCIL DISTRICT: 7

CIP NO.: MULTIPLE CIP NUMBERS COMMUNITY PLAN: TIERRASANTA

DESCRIPTION: THIS PROJECT PROVIDES FOR THE INSTALLATION OF TRAFFIC SIGNALS AT VARIOUS LOCATIONS

WITHIN THE TIERRASANTA COMMUNITY.

JUSTIFICATION: THIS PROJECT IS IN CONFORMANCE WITH THE CITY'S PROGRESS GUIDE, GENERAL PLAN

GUIDELINES, AND THE TIERRASANTA COMMUNITY PLAN. AS POPULATION IN THE TIERRASANTA COMMUNITY INCREASES DUE TO FURTHER DEVELOPMENT, TRAFFIC VOLUMES WILL INCREASE TO LEVELS WHERE EXISTING AND FUTURE INTERSECTIONS WILL NEED TO BE SIGNALED TO PROVIDE

THE NECESSARY PUBLIC SAFETY.

SCHEDULE: THE SCHEDULING OF EACH SIGNAL IS DEPENDENT UPON THE GROWTH RATE OF THE COMMUNITY

AND ASSESSING EACH INTERSECTION INDEPENDENTLY AS TO ITS NEED FOR SIGNALIZATION.

	CIP	LOCATION OF TRAFFIC SIGNAL	STATUS	FUNDING	COST	FBA/DIF ELIG.
T10-(1)		CLRMNT MESA/SANTO RD	COMPLETED	SUBDIV	N/A	\$0
T10-(5)	622754	RUEDA DR/TIERR. BLVD	COMPLETED	FBA	\$90,123	\$90,123
T10-(6)		CLRMNT MESA/RUEDA DR	DELETED	-	0	\$0
T10-(7)	627555	CLRMNT MESA/LA CUENTA DR	COMPLETED	FBA	\$75,000	\$75,000
T10-(8)		ANTIGUA/CLRMNT MESA	COMPLETED	CITY	\$75,000	\$75,000
T10-(9)	927553	ANTIGUA BLVD/SANTO RD	COMPLETED	FBA	\$98,575	\$98,575
T10-(10)	w/T3	COLINA DORADO/TIERR. BLVD	ON HOLD	TBD	\$160,000	\$160,000
T10-(11)	w/T5	CLRMNT MESA/COLINA DORADO	ON HOLD	TBD	\$160,000	\$160,000
T10-(12)	w/T9	PATRIOT STREET/SANTO ROAD	ON HOLD	TBD	\$160,000	\$160,000
T10-(13)		CLRMNT MESA/VIA VALARTA	COMPLETED	SUBDIV	N/A	\$0
T10-(14)	627551	PORTOBELO DR/SANTO RD	COMPLETED	FBA	\$126,672	\$126,672
T10-(18)		CLRMNT MESA/JACKSON DR	DELETED	-	0	\$0
T10-(22)		ANTIGUA BLVD/VIA VALARTA	COMPLETED	SUBDIV	N/A	\$0
		SANTO RD/SNOOK ST		UNIDEN	\$160,000	\$160,000
		REMORA ST/SANTO RD		UNIDEN	\$160,000	\$160,000
		EL COMAL DR/SANTO RD		UNIDEN	\$160,000	\$160,000
			<u> </u>		\$1,425,370	\$1,425,370

COST/FUNDING:

FUNDING	SOURCE	EXP./ENC.	CONT. APP.	FY08	FY09
\$390,370	FBA	\$390,370			
\$75,000	CITY	\$75,000			
\$960,000	UNIDEN				
\$1,425,370	TOTAL	\$465,370	\$0	\$0	\$0

 Contact:
 Jerry McKee

 Email:
 JMcKee@sandiego.gov

 Phone:
 (619) 533-3744

TITLE: I-15 - LIGHT RAIL TRANSIT ALIGNMENT STUDY

DEPARTMENT: ENGINEERING AND CAPITAL PROJECTS PROJECT: T11

COUNCIL DISTRICT: 7

CIP NO.: 27-717.8 COMMUNITY PLAN: TIERRASANTA

DESCRIPTION: PHASE I OF THE PROJECT IS A RECONNAISSANCE-LEVEL STUDY TO DEFINE AN ALIGNMENT FOR A

LIGHT RAIL TRANSIT LINE IN THE I-15 CORRIDOR. PHASE II WILL CONSIST OF THE PRELIMINARY

ENGINEERING FOR THE LIGHT RAIL TRANSIT LINE.

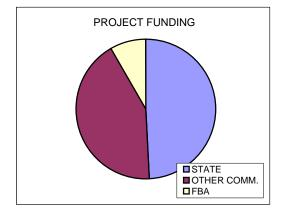
JUSTIFICATION: THIS PROJECT WAS COMPLETED IN CONFORMANCE WITH THE CITY'S PROGRESS

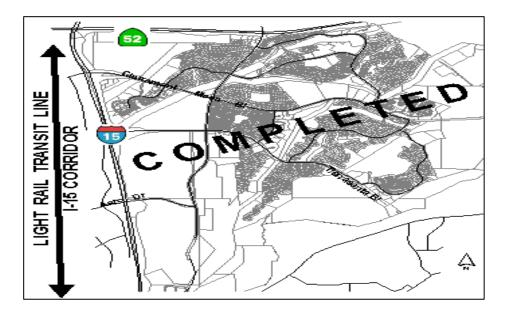
GUIDE, GENERAL PLAN GUIDELINES, AND THE TIERRASANTA COMMUNITY PLAN.

SCHEDULE: COMPLETED IN 1992

COST/FUNDING: STATE \$64,000

OTHER COMM. \$55,000 FBA \$11,000 TOTAL: \$130,000





TITLE: MEDIAN ENHANCEMENT -

CLAIREMONT MESA BOULEVARD: ANTIGUA TO I-15

DEPARTMENT: ENGINEERING AND CAPITAL PROJECTS PROJECT: T12

COUNCIL DISTRICT: 7

CIP NO.: 29-439.0 COMMUNITY PLAN: TIERRASANTA

DESCRIPTION: THIS PROJECT PROVIDED FOR ENHANCEMENTS TO THE MEDIAN ON CLAIREMONT MESA

BOULEVARD BETWEEN ANTIGUA AND I-15.

JUSTIFICATION: THIS PROJECT WAS COMPLETED IN CONFORMANCE WITH THE CITY'S PROGRESS GUIDE,

GENERAL PLAN GUIDELINES, AND THE TIERRASANTA COMMUNITY PLAN.

SCHEDULE: COMPLETED IN 2000

COST/FUNDING: \$129,727 FBA



Contact: Jerry McKee
Email: JMcKee@sandiego.gov
Phone: (619) 533-3744

CITY OF SAN DIEGO

FACILITIES FINANCING PROGRAM

TITLE: TIERRASANTA MEDIAN IMPROVEMENTS

DEPARTMENT: ENGINEERING AND CAPITAL PROJECTS PROJECT: T13

COUNCIL DISTRICT: 7

CIP NO.: 52-310.0 COMMUNITY PLAN: TIERRASANTA

DESCRIPTION: THIS PROJECT PROVIDES FOR THE INSTALLATION OF NEW, RAISED CENTER MEDIANS AND

RELATED IMPROVEMENTS ALONG SANTO ROAD FROM SR-52 TO ITS TERMINUS; CLAIREMONT

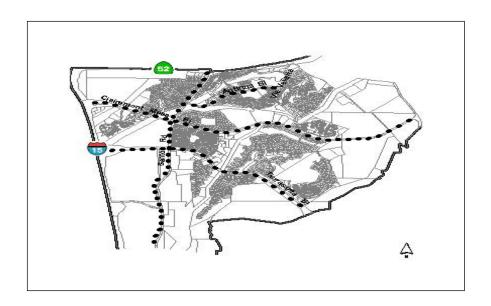
MESA BOULEVARD AND TIERRASANTA BOULEVARD FROM I-15 TO THEIR PRESENT TERMINUS; AND ANTIGUA BOULEVARD FROM SANTO ROAD TO VIA VALARTA.

JUSTIFICATION: THIS PROJECT IS IN CONFORMANCE WITH THE CITY'S PROGRESS GUIDE, GENERAL

PLAN GUIDELINES, AND THE TIERRASANTA COMMUNITY PLAN

SCHEDULE: PROJECT IS IN THE DESIGN STAGE, WITH CONSTRUCTION DEFERRED DUE TO

UNAVAILABILITY OF FUNDING.



COST/FUNDING:

FUNDING	SOURCE	EXP./ENC.	CONT. APP	FY08
\$465,751	FBA	\$465,751		
\$464,249	DIF	\$464,249		
\$270,000	TRANSNET	\$280,430	-\$10,430	
\$84,000	UNIDEN			
\$1,284,000	TOTAL	\$1,210,430	-\$10,430	\$0

 Contact:
 Jerry McKee

 Email:
 JMcKee@sandieqo.gov

 Phone:
 (619) 533-3744

TITLE: TIERRASANTA BIKE PATH DESIGN AND CONSTRUCTION

DEPARTMENT: ENGINEERING AND CAPITAL PROJECTS PROJECT: T14

COUNCIL DISTRICT: 7

CIP NO.: 58-159.0 COMMUNITY PLAN: TIERRASANTA

DESCRIPTION: THIS PROJECT WILL PROVIDE FOR A CLASS I BIKE PATH THAT WILL CONNECT THE EASTERLY

END OF TIERRASANTA BOULEVARD TO MISSION GORGE ROAD AT PRINCESS VIEW DRIVE. \$410,000 HAS BEEN IDENTIFIED FOR THE DESIGN OF THE PROJECT, WHILE THE FUNDS FOR

CONSTRUCTION REMAIN UNIDENTIFIED.

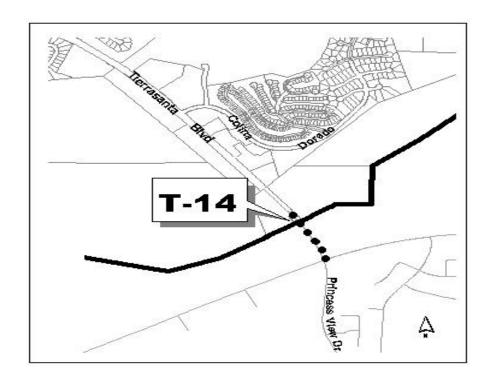
JUSTIFICATION: THIS PROJECT IS IN CONFORMANCE WITH THE CITY'S PROGRESS GUIDE, GENERAL PLAN

GUIDELINES, AND THE TIERRASANTA COMMUNITY PLAN. THIS PROJECT IS NEEDED AS A

CRITICAL CONNECTION FOR BICYCLISTS AS NO ALTERNATIVE ROUTE EXISTS.

SCHEDULE: ON HOLD

COST/FUNDING: \$1,826,460 UNIDENTIFIED



TITLE: TIERRASANTA COMMUNITY ENTRANCE SIGNS

DEPARTMENT: ENGINEERING AND CAPITAL PROJECTS PROJECT: T15

COUNCIL DISTRICT: 7

CIP NO.: N/A COMMUNITY PLAN: TIERRASANTA

DESCRIPTION: THIS PROJECT PROVIDED FOR THREE (3) COMMUNITY MONUMENT SIGNS LOCATED IN THE

CENTER MEDIANS AT THE ENTRANCE TO THE COMMUNITY ON TIERRASANTA BOULEVARD NEAR I-15, CLAIREMONT MESA BOULEVARD NEAR I-15, AND SANTO ROAD JUST SOUTH OF

THE INTERSECTION WITH PORTOBELO DRIVE.

JUSTIFICATION: THIS PROJECT WAS COMPLETED IN CONFORMANCE WITH THE CITY'S PROGRESS

GUIDE, GENERAL PLAN GUIDELINES, AND THE TIERRASANTA COMMUNITY PLAN.

SCHEDULE: COMPLETED IN 2002

COST/FUNDING: \$26,844 DEVELOPMENT AGREEMENT

