TITLE: TIERRASANTA COMMUNITY SWIMMING POOL

DEPARTMENT: PARK & RECREATION PROJECT: P1

COUNCIL DISTRICT: 7

CIP NO.: 29-708.0 COMMUNITY PLAN: TIERRASANTA

DESCRIPTION: THIS PROJECT PROVIDED FOR THE DESIGN AND CONSTRUCTION OF A COMMUNITY

SWIMMING POOL IN THE TIERRASANTA COMMUNITY AND LANDSCAPING ENHANCEMENTS

ADJACENT TO THE POOL.

JUSTIFICATION: THIS PROJECT WAS COMPLETED IN CONFORMANCE WITH THE CITY'S PROGRESS GUIDE.

GENERAL PLAN GUIDELINES FOR POPULATION-BASED PARK ACREAGE, AND THE TIERRASANTA COMMUNITY PLAN. ALTHOUGH THE PROJECTED POPULATION FOR THIS COMMUNITY IS LESS THAN GENERAL PLAN GUIDELINES FOR A COMMUNITY SWIMMING

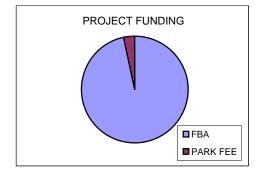
POOL, THE ISOLATED NATURE OF THE AREA WITH RESPECT TO SURROUNDING

COMMUNITY JUSTIFIED THE POOL.

SCHEDULE: COMPLETED IN 1997

COST/FUNDING: FBA \$2,743,726

PARK FEE \$94,048 TOTAL: \$2,837,774





TITLE: TIERRASANTA VILLA NORTE NEIGHBORHOOD PARK

DEPARTMENT: PARK & RECREATION PROJECT: P2

COUNCIL DISTRICT: 7

CIP NO.: 29-681.0 COMMUNITY PLAN: TIERRASANTA

DESCRIPTION: THIS PROJECT PROVIDED FOR THE DEVELOPMENT OF AN APPROXIMATE FIVE-ACRE

NEIGHBORHOOD PARK, WHICH WAS BUILT BY THE DEVELOPER IN LIEU OF PARK FEES AND/OR FBA CHARGES. THE PARK IS LOCATED ADJACENT TO AN ELEMENTARY SCHOOL IN TIERRASANTA NORTE AREA AND INCLUDES TURFED PLAY AREAS, A TOT LOT, AND

PICNIC AREAS.

JUSTIFICATION: THIS PROJECT WAS COMPLETED IN CONFORMANCE WITH THE CITY'S PROGRESS GUIDE

AND GENERAL PLAN GUIDELINES FOR POPULATION-BASED PARK ACREAGE, AND

THE TIERRASANTA COMMUNITY PLAN.

SCHEDULE: COMPLETED IN 1993

COST/FUNDING: \$693,647 FBA



TITLE: ROADRUNNER NEIGHBORHOOD PARK DEVELOPMENT

DEPARTMENT: PARK & RECREATION PROJECT: P3

COUNCIL DISTRICT: 7

CIP NO.: 29-403.0 COMMUNITY PLAN: TIERRASANTA

DESCRIPTION: THIS PROJECT PROVIDED FOR THE COMPLETION OF A NEIGHBORHOOD PARK LOCATED ON

LA CUENTA DRIVE, SOUTH OF TIERRASANTA BOULEVARD.

JUSTIFICATION THIS PROJECT WAS COMPLETED IN CONFORMANCE WITH THE CITY'S PROGRESS

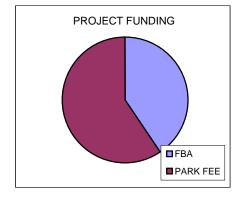
GUIDE AND GENERAL PLAN GUIDELINES FOR POPULATION-BASED PARK ACREAGE

AND THE TIERRASANTA COMMUNITY PLAN.

SCHEDULE: COMPLETED IN 1992

COST/FUNDING: FBA \$167,443

PARK FEE \$245,000 TOTAL: \$412,443





TITLE: CAMP ELLIOTT NEIGHBORHOOD PARK DEVELOPMENT

DEPARTMENT: PARK & RECREATION PROJECT: P4

COUNCIL DISTRICT: 7

CIP NO.: 29-401.0 COMMUNITY PLAN: TIERRASANTA

DESCRIPTION: THIS PROJECT WILL PROVIDE FOR THE DESIGN AND CONSTRUCTION OF 5.0 USABLE ACRES OF

NEIGHBORHOOD PARK FACILITIES LOCATED ADJACENT TO MISSION TRAILS REGIONAL PARK

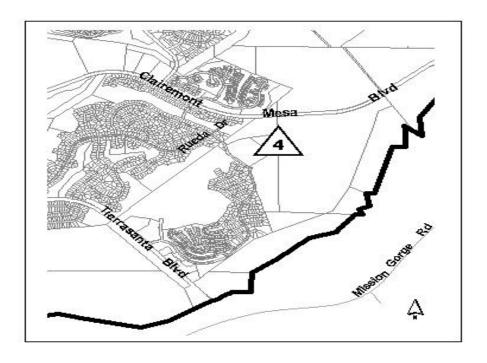
AND THE FUTURE CAMP ELLIOTT ELEMENTARY SCHOOL.

JUSTIFICATION: THIS PROJECT IS IN CONFORMANCE WITH THE CITY'S PROGRESS GUIDE AND GENERAL PLAN

GUIDELINES FOR POPULATION-BASED PARK ACREAGE, AND THE TIERRASANTA COMMUNITY PLAN. THE CAMP ELLIOTT NEIGHBORHOOD PARK SITE IS CURRENTLY INACCESSIBLE. DEVELOPMENT OF THE SITE IS CONTINGENT UPON CONSTRUCTION OF THE CAMP ELLIOTT ELEMENTARY SCHOOL. CURRENTLY, THERE ARE NO PLANS TO CONSTRUCT THE SCHOOL.

SCHEDULE: ON HOLD

COST/FUNDING: \$2,000,000 UNIDENTIFIED



TITLE: MISSION TRAILS REGIONAL PARK STAGING AREA

DEPARTMENT: PARK & RECREATION PROJECT: P5

COUNCIL DISTRICT: 7

CIP NO.: 29-438.0 & 20-101.1 COMMUNITY PLAN: TIERRASANTA

DESCRIPTION: THIS PROJECT PROVIDED FOR THE DESIGN AND CONSTRUCTION OF A STAGING

AREA/IMPROVED WESTERN ENTRANCE INTO MISSION TRAILS REGIONAL PARK. THE IMPROVEMENTS INCLUDE LANDSCAPING, INFORMATIONAL KIOSKS, PICNIC TABLES, PEDESTRIAN BRIDGE, AND PARKING AREA LOCATED AT THE EASTERN TERMINUS OF

CLAIREMONT MESA BOULEVARD.

JUSTIFICATION: THIS PROJECT WAS COMPLETED IN CONFORMANCE WITH THE CITY'S PROGRESS GUIDE

AND GENERAL PLAN GUIDELINES FOR POPULATION-BASED PARK ACREAGE, AND

THE TIERRASANTA COMMUNITY PLAN.

SCHEDULE: COMPLETED IN 1997

COST/FUNDING: \$330,952 FBA



TITLE: TIERRASANTA SKATE PARK

DEPARTMENT: PARK & RECREATION PROJECT: P6

COUNCIL DISTRICT: 7

CIP NO.: 29-613.0 COMMUNITY PLAN: TIERRASANTA

DESCRIPTION: THIS PROJECT PROVIDES FOR THE ACQUISITION, DESIGN AND CONSTRUCTION OF A SKATE

PARK WITHIN THE TIERRASANTA COMMUNITY PLANNING AREA AT A LOCATION TO BE

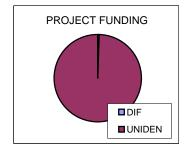
DETERMINED.

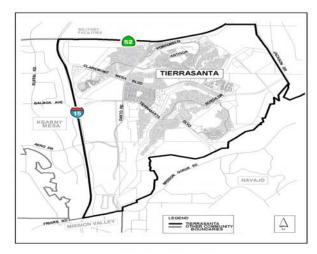
JUSTIFICATION: THIS PROJECT IS IN CONFORMANCE WITH THE CITY'S PROGRESS GUIDE AND GENERAL

PLAN GUIDELINES FOR POPULATION-BASED PARK ACREAGE, AND THE TIERRASANTA

COMMUNITY PLAN.

SCHEDULE: DESIGN AND CONSTRUCTION WILL BE SCHEDULED WHEN FUNDING IS IDENTIFIED.





COST/FUNDING:

FUNDING	SOURCE	EXP./ENC.	CONT. APP.	FY08
\$25,000	DIF	\$51	\$24,949	
\$5,185,000	UNIDEN			
\$5,210,000	TOTAL	\$51	\$24,949	\$0

TITLE: TIERRASANTA COMMUNITY PARK - RECREATION BUILDING

DEPARTMENT: PARK AND RECREATION PROJECT: P7

COUNCIL DISTRICT: 7

CIP NO.: 23-590.1 COMMUNITY PLAN: TIERRASANTA

DESCRIPTION: THIS PROJECT PROVIDED FOR THE DESIGN AND CONSTRUCTION OF A RECREATION BUILDING

AND RELATED IMPROVEMENTS AT TIERRASANTA COMMUNITY PARK.

JUSTIFICATION: THIS PROJECT WAS COMPLETED IN CONFORMANCE WITH THE CITY'S PROGRESS GUIDE

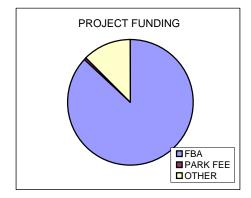
AND GENERAL PLAN GUIDELINES FOR POPULATION-BASED PARK ACREAGE, AND

THE TIERRASANTA COMMUNITY PLAN.

SCHEDULE: COMPLETED IN 1993

COST/FUNDING: FBA \$2,100,000

PARK FEE \$12,000 OTHER \$300,000 TOTAL: \$2,412,000





TITLE: CAMP ELLIOTT ELEMENTARY SCHOOL -

JOINT USE IMPROVEMENTS

DEPARTMENT: PARK AND RECREATION PROJECT: P8

COUNCIL DISTRICT: 7

CIP NO.: N/A COMMUNITY PLAN: TIERRASANTA

DESCRIPTION: THIS PROJECT WILL PROVIDE FOR THE DESIGN AND CONSTRUCTION OF A 2.0 ACRE JOINT USE

FACILITY ON THE FUTURE CAMP ELLIOTT ELEMENTARY SCHOOL WHEN IT IS CONSTRUCTED,

WHICH WILL BE LOCATED ADJACENT TO CAMP ELLIOTT NEIGHBORHOOD PARK.

JUSTIFICATION: THIS PROJECT IS IN CONFORMANCE WITH THE CITY'S PROGRESS GUIDE AND GENERAL PLAN

GUIDELINES FOR POPULATION-BASED PARK ACREAGE, AND THE TIERRASANTA COMMUNITY PLAN. THE SITE FOR THE CAMP ELLIOTT ELEMENTARY SCHOOL-JOINT USE FACILITY IS

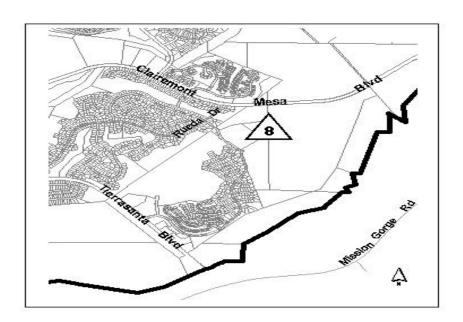
CURRENTLY INACCESSIBLE. DEVELOPMENT OF THE SITE IS CONTINGENT UPON

CONSTRUCTION OF THE CAMP ELLIOTT ELEMENTARY SCHOOL. CURRENTLY, THERE ARE NO

PLANS TO CONSTRUCT THE SCHOOL.

SCHEDULE: ON HOLD

COST/FUNDING: \$856,000 FBA



TITLE: VISTA GRANDE ELEMENTARY SCHOOL -

JOINT USE IMPROVEMENTS

DEPARTMENT: PARK AND RECREATION PROJECT: P9

COUNCIL DISTRICT: 7

CIP NO.: 29-656.0 COMMUNITY PLAN: TIERRASANTA

DESCRIPTION: THIS PROJECT PROVIDED FOR THE DESIGN AND CONSTRUCTION OF 2 ACRES OF

IMPROVEMENTS WITHIN A 4 ACRE JOINT-USE SITE AT THE VISTA GRANDE ELEMENTARY SCHOOL. AMENITIES INCLUDE THE TURFING OF EXISTING DECOMPOSED GRANITE

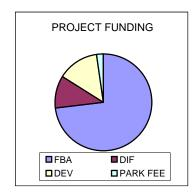
PLAYFIELDS.

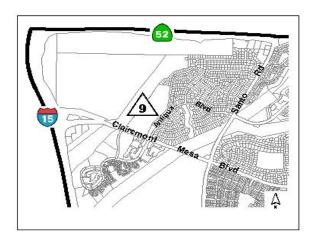
JUSTIFICATION: THIS PROJECT IS IN CONFORMANCE WITH THE CITY'S PROGRESS GUIDE AND GENERAL

PLAN GUIDELINES FOR POPULATION-BASED PARK ACREAGE, AND THE TIERRASANTA

COMMUNITY PLAN.

SCHEDULE: SCHEDULED FOR COMPLETION IN 2007.





COST/FUNDING:

FUNDING	SOURCE	EXP./ENC.	CONT. APP.	FY08
\$822,723	FBA	\$822,723	\$0	
\$124,063	DIF	\$62,779	\$61,285	
\$156,000	DEV	\$74,684	\$81,316	
\$25,000	PARK FEE	\$25,000	\$0	
\$1,127,786	TOTAL	\$985,185	\$142,601	\$0

Contact: Samir Mahmalji
Email: SMahmalji@sandiego.gov
Phone: (619) 236-7342

TITLE: KUMEYAAY ELEMENTARY SCHOOL -

JOINT USE IMPROVEMENTS

DEPARTMENT: PARK AND RECREATION PROJECT: P10

COUNCIL DISTRICT: 7

CIP NO.: 29-655.0 COMMUNITY PLAN: TIERRASANTA

DESCRIPTION: THIS PROJECT PROVIDED FOR THE DESIGN AND CONSTRUCTION OF APPROXIMATELY 3.0

ACRES OF THE EXISTING ELEMENTARY SCHOOL SITE FOR JOINT-USE FACILITIES.

JUSTIFICATION: THIS PROJECT WAS COMPLETED IN CONFORMANCE WITH THE CITY'S PROGRESS GUIDE

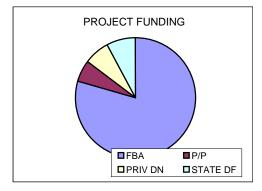
AND GENERAL PLAN GUIDELINES FOR POPULATION-BASED PARK ACREAGE, AND

THE TIERRASANTA COMMUNITY PLAN.

SCHEDULE: COMPLETED IN 2005

COST/FUNDING: FBA \$515,995

P/P \$37,501 PRIV DN \$45,000 STATE DF \$50,000 TOTAL: \$648,496





TITLE: DePORTOLA FIELDS COMFORT STATION

DEPARTMENT: PARK & RECREATION PROJECT: P11

COUNCIL DISTRICT: 7

CIP NO.: 29-615.0 COMMUNITY PLAN: TIERRASANTA

DESCRIPTION: THIS PROJECT PROVIDES FOR THE DESIGN AND CONSTRUCTION OF A COMFORT STATION,

WITH CONCESSION AREA, TO SERVE THE SPORTS FIELD USERS OF THE DePORTOLA MIDDLE

SCHOOL JOINT USE AREA.

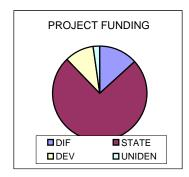
JUSTIFICATION: THIS PROJECT WAS COMPLETED IN CONFORMANCE WITH THE CITY'S PROGRESS GUIDE

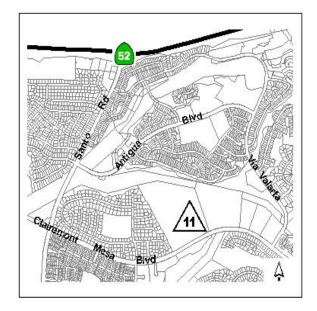
AND GENERAL PLAN GUIDELINES FOR POPULATION-BASED PARK ACREAGE, AND

THE TIERRASANTA COMMUNITY PLAN.

SCHEDULE: DESIGN BEGAN IN FISCAL YEAR 2004, CONSTRUCTION BEGAN IN FISCAL YEAR 2005, AND

COMPLETION EXPECTED IN FISCAL YEAR 2008.





COST/FUNDING:

FUNDING	SOURCE	EXP./ENC.	CONT. APP.	FY08
\$145,000	DIF	169,586	-\$24,586	
\$818,005	STATE	791,637	\$26,368	
\$111,995	DEV	111,995		
\$23,490	UNIDEN			
\$1,098,490	TOTAL	\$1,073,217	\$1,783	\$0

Contact: Deborah Sharpe
Email: Deborah Sharpe
Phone: 0619) 525-8261

TITLE: TIERRASANTA COMMUNITY CENTER BUILDING

DEPARTMENT: PARK AND RECREATION PROJECT: P12

COUNCIL DISTRICT: 7

CIP NO.: N/A COMMUNITY PLAN: TIERRASANTA

DESCRIPTION: THIS PROJECT WILL PROVIDE FOR THE ACQUISITION, DESIGN AND CONSTRUCTION OF A 17,000

SQ FT COMMUNITY CENTER BUILDING ON PUBLIC LAND, TO INCLUDE COMMUNITY MEETING

ROOMS, SENIOR AND TEEN ROOMS, A FULL KITCHEN AND RESTROOMS.

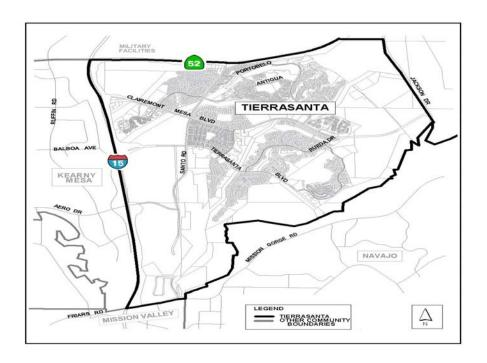
JUSTIFICATION: THIS PROJECT IS IN CONFORMANCE WITH THE CITY'S PROGRESS GUIDE AND GENERAL

PLAN GUIDELINES FOR POPULATION-BASED PARK ACREAGE, AND THE TIERRASANTA

COMMUNITY PLAN.

SCHEDULE: DESIGN AND CONSTRUCTION WILL BE SCHEDULED WHEN FUNDING IS IDENTIFIED.

COST/FUNDING: \$7,950,000 UNIDENTIFIED



TITLE: DE PORTOLA MIDDLE SCHOOL - JOINT USE IMPROVEMENTS

DEPARTMENT: PARK & RECREATION PROJECT: P13

COUNCIL DISTRICT: 7

CIP NO.: N/A COMMUNITY PLAN: TIERRASANTA

DESCRIPTION: THIS PROJECT WILL PROVIDE FOR JOINT USE IMPROVEMENTS TO INCLUDE MULTI-PURPOSE

COURTS WITH SPORTS LIGHTING, EXPANDED PARKING LOT, AND CONVERSION OF DRY

GROUND TO TURF.

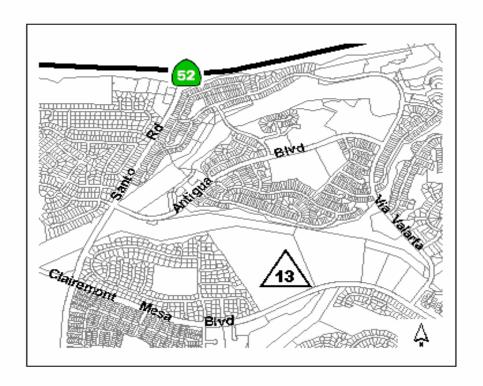
JUSTIFICATION: THIS PROJECT IS IN CONFORMANCE WITH THE CITY'S PROGRESS GUIDE AND GENERAL

PLAN GUIDELINES FOR POPULATION-BASED PARK ACREAGE, AND THE TIERRASANTA

COMMUNITY PLAN.

SCHEDULE: DESIGN AND CONSTRUCTION WILL BE SCHEDULED WHEN FUNDING IS IDENTIFIED.

COST/FUNDING: \$1,150,000 UNIDENTIFIED



TITLE: TIERRASANTA COMMUNITY PARK -

ADA UPGRADES AND SPORTS FIELD LIGHTING

DEPARTMENT: PARK & RECREATION PROJECT: P14

COUNCIL DISTRICT: 7

CIP NO.: N/A COMMUNITY PLAN: TIERRASANTA

DESCRIPTION: THIS PROJECT WILL PROVIDE FOR ADA UPGRADES TO THE RECREATION CENTER BUILDING,

TO COMPLY WITH STATE AND FEDERAL SAFETY AND ACCESSIBILITY GUIDELINES, AND FOR

LIGHTING THE MULTI-PURPOSE SPORTS FIELDS.

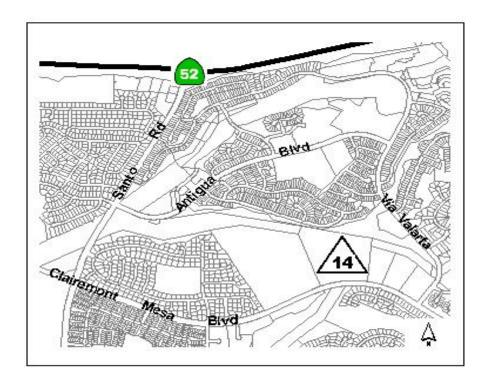
JUSTIFICATION: THIS PROJECT IS IN CONFORMANCE WITH THE CITY'S PROGRESS GUIDE AND GENERAL

PLAN GUIDELINES FOR POPULATION-BASED PARK ACREAGE, AND THE TIERRASANTA

COMMUNITY PLAN.

SCHEDULE: DESIGN AND CONSTRUCTION WILL BE SCHEDULED WHEN FUNDING IS IDENTIFIED.

COST/FUNDING: \$850,000 UNIDENTIFIED



TITLE: VILLA MONSERATE NEIGHBORHOOD PARK -

ADA UPGRADES AND PICNIC SHELTER

DEPARTMENT: PARK & RECREATION PROJECT: P15

COUNCIL DISTRICT: 7

CIP NO.: N/A COMMUNITY PLAN: TIERRASANTA

DESCRIPTION: THIS PROJECT WILL PROVIDE FOR A PICNIC SHELTER, AND UPGRADES TO THE CHILDREN'S

PLAY AREA AND PATHS OF TRAVEL TO COMPLY WITH STATE AND FEDERAL SAFETY AND

ACCESSIBILITY GUIDELINES.

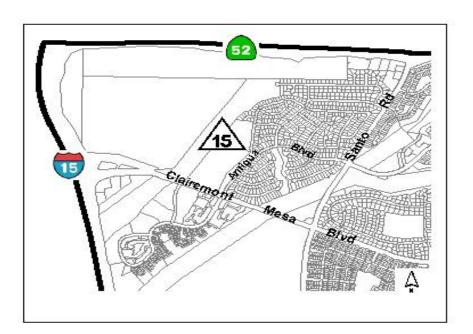
JUSTIFICATION: THIS PROJECT IS IN CONFORMANCE WITH THE CITY'S PROGRESS GUIDE AND GENERAL

PLAN GUIDELINES FOR POPULATION-BASED PARK ACREAGE, AND THE TIERRASANTA

COMMUNITY PLAN.

SCHEDULE: DESIGN AND CONSTRUCTION WILL BE SCHEDULED WHEN FUNDING IS IDENTIFIED.

COST/FUNDING: \$520,000 UNIDENTIFIED



VILLA NORTE NEIGHBORHOOD PARK - ADA UPGRADES AND PICNIC SHELTER

DEPARTMENT: PARK & RECREATION PROJECT: P16

COUNCIL DISTRICT: 7

CIP NO.: N/A COMMUNITY PLAN: TIERRASANTA

DESCRIPTION: THIS PROJECT WILL PROVIDE FOR A PICNIC SHELTER, AND UPGRADES TO THE CHILDREN'S

PLAY AREA AND PATHS OF TRAVEL TO COMPLY WITH STATE AND FEDERAL SAFETY AND

ACCESSIBILITY GUIDELINES.

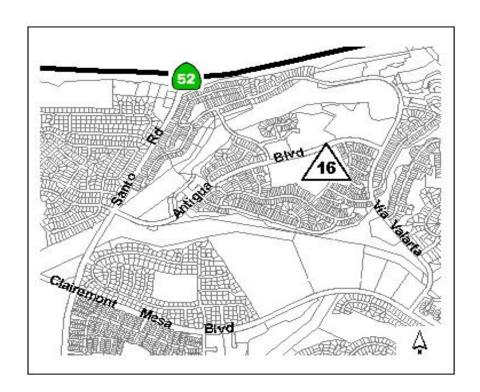
JUSTIFICATION: THIS PROJECT IS IN CONFORMANCE WITH THE CITY'S PROGRESS GUIDE AND GENERAL

PLAN GUIDELINES FOR POPULATION-BASED PARK ACREAGE, AND THE TIERRASANTA

COMMUNITY PLAN.

SCHEDULE: DESIGN AND CONSTRUCTION WILL BE SCHEDULED WHEN FUNDING IS IDENTIFIED.

COST/FUNDING: \$520,000 UNIDENTIFIED



TITLE: ROAD RUNNER NEIGHBORHOOD PARK - PICNIC SHELTER

DEPARTMENT: PARK & RECREATION PROJECT: P17

COUNCIL DISTRICT: 7

CIP NO.: N/A COMMUNITY PLAN: TIERRASANTA

DESCRIPTION: THIS PROJECT WILL PROVIDE FOR A PICNIC SHELTER AT THIS NEIGHBORHOOD PARK.

JUSTIFICATION: THIS PROJECT IS IN CONFORMANCE WITH THE CITY'S PROGRESS GUIDE AND GENERAL

PLAN GUIDELINES FOR POPULATION-BASED PARK ACREAGE, AND THE TIERRASANTA

COMMUNITY PLAN.

SCHEDULE: DESIGN AND CONSTRUCTION WILL BE SCHEDULED WHEN FUNDING IS IDENTIFIED.

COST/FUNDING: \$165,000 UNIDENTIFIED

