TITLE: CHICARITA CREEK SEWER - MAJOR TRUNK LINE (FORMERLY PROJECT 22)

DEPARTMENT: METROPOLITAN WASTEWATER COUNCIL DISTRICT: 5
CIP or JO #: N/A COMMUNITY PLAN: SS

DESCRIPTION:

THIS PROJECT PROVIDED FOR THE CONSTRUCTION OF A TRUNK SEWER RUNNING FROM THE NORTHERN BOUNDARY OF THE COMMUNITY TO A JUNCTION WITH THE 27" POMERADO OUTFALL NO. 1 SEWER NEAR POWAY ROAD.

JUSTIFICATION:

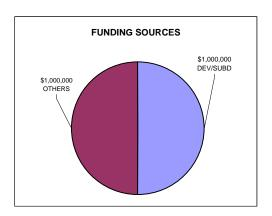
THE SABRE SPRINGS COMMUNITY PLAN PUBLIC SERVICES ELEMENT CITES THE NEED FOR THIS FACILITY TO SERVE THE NORTH SABRE SPRINGS COMMUNITY AS WELL AS THE CARMEL MOUNTAIN RANCH DEVELOPMENT TO THE NORTH.

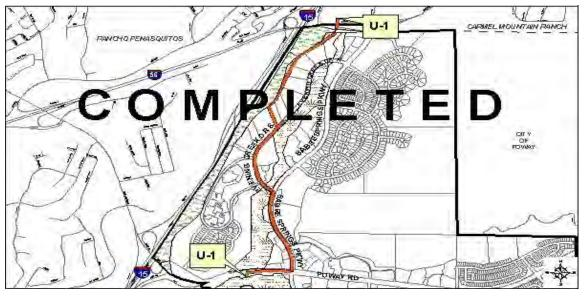
SCHEDULE:

PROJECT WAS COMPLETED IN FY 1984.

FUNDING:

TOTAL	\$2,000,000
OTHERS	\$1,000,000
DEV/SUBD	\$1,000,000





TITLE: POMERADO EXTENSION TRUNK SEWER - PHASE I (FORMERLY PROJECT 24)

DEPARTMENT: METROPOLITAN WASTEWATER COUNCIL DISTRICT: 5
CIP or JO #: N/A COMMUNITY PLAN: SS

DESCRIPTION:

THIS PROJECT PROVIDED FOR THE CONSTRUCTION OF THE POMERADO EXTENSION WHICH WILL PARALLEL THE EXISTING 21" POMERADO OUTFALL NO. 1 FROM THE POWAY CITY LIMIT TO THE JUNCTION WITH PHASE II (PROJECT U-3) NEAR THE CHICARITA TRUNK SEWER CONNECTION. ONCE COMPLETED, THE EXISTING 21" LINE WAS ABANDONED.

JUSTIFICATION:

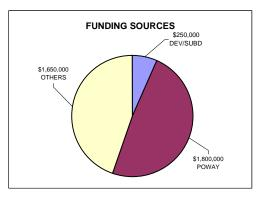
THE SABRE SPRINGS COMMUNITY PLAN PUBLIC SERVICES ELEMENT INDICATED THE NEED FOR A PARALLEL FACILITY. THE POMERADO ROAD EXTENSION TRUNK SEWER STUDY RECOMMENDED CONSTRUCTION OF THE FACILITY TO SERVE THE SABRE SPRINGS COMMUNITY AND THE CITY OF POWAY AS WELL AS FUTURE DEVELOPING PROPERTIES TO THE EAST.

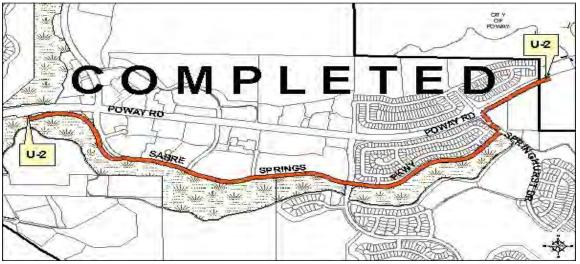
SCHEDULE:

PROJECT WAS COMPLETED IN FY 1996.

FUNDING:

TOTAL	\$3,700,000
OTHERS	\$1,650,000
POWAY	\$1,800,000
DEV/SUBD	\$250,000





TITLE: POMERADO EXTENSION TRUNK SEWER - PHASE II (FORMERLY PROJECT 23)

DEPARTMENT: METROPOLITAN WASTEWATER COUNCIL DISTRICT: 5
CIP or JO #: N/A COMMUNITY PLAN: SS

DESCRIPTION:

THIS PROJECT PROVIDED FOR THE EXTENSION OF THE POMERADO EXTENSION TRUNK SEWER PHASE I (PROJECT U-2) FROM THE TERMINATION POINT OF PHASE 1 TO THE POINT OF CONNECTION WITH THE CITY OF SAN DIEGO'S EXISTING LINE (PENASQUITOS CANYON INTERCEPTOR SEWER) AT INTERSTATE 15.

JUSTIFICATION:

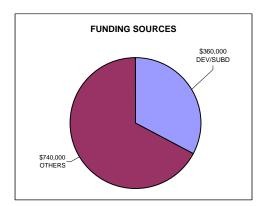
THE SEWER STUDY FOR THE POMERADO EXTENSION TRUNK SEWER COMPLETED BY LEPPERT ENGINEERING CORPORATION IN DECEMBER, 1985 RECOMMENDED THE CONSTRUCTION OF THIS FACILITY BEFORE SEWAGE FLOW IN THE EXISTING LOS PENASQUITOS LAND OUTFALL SEWER EXCEEDED CAPACITY.

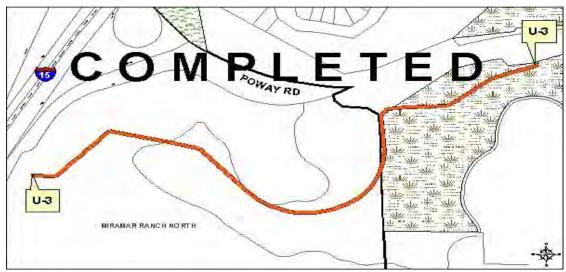
SCHEDULE:

PROJECT WAS COMPLETED IN FY 1992-93.

FUNDING:

TOTAL	\$1.100.000
OTHERS	\$740,000
DEV/SUBD	\$360,000





TITLE: OFFSITE 20" WATER MAIN - EAST PHASE (MERCY RD WATER TRANS. LINE) (FORMERLY PROJECT 25)

DEPARTMENT: WATER DEPARTMENT COUNCIL DISTRICT: 5
CIP or JO #: N/A COMMUNITY PLAN: SS

DESCRIPTION:

THIS PROJECT PROVIDED FOR THE CONSTRUCTION OF THE EASTERN PORTION OF A 20" WATER MAIN CONNECTING POWAY ROAD WITH THE RANCHO BERNARDO PIPELINE IN BLACK MOUNTAIN ROAD (THE MIRAMAR 712' ZONE). THIS PHASE WAS FROM THE I-15/MERCY ROAD INTERCHANGE TO POWAY ROAD, APPROXIMATELY 8,300 FEET IN LENGTH. PORTIONS OF THE PIPELINE ALIGNMENT ARE LOCATED WITHIN AN EXISTING CLASS I BIKEWAY. THIS PROJECT ALSO INCLUDED ADDITIONAL SURFACE IMPROVEMENTS FOR THIS BIKEWAY.

JUSTIFICATION:

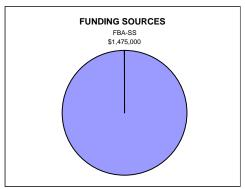
THE SABRE SPRINGS COMMUNITY PLAN PUBLIC SERVICES ELEMENT DISCUSSES THE MIRAMAR 712' ZONE AS THE PRIMARY SOURCE OF WATER FOR THE COMMUNITY. THIS FACILITY IS THE SECOND CONDUIT FOR THAT SUPPLY.

SCHEDULE:

PROJECT WAS COMPLETED IN FY 1990.

FUNDING:

FBA-SS \$1,475,000





TITLE: OFFSITE 20" WATER MAIN - WEST PHASE (FORMERLY PROJECT 26)

DEPARTMENT: WATER DEPARTMENT COUNCIL DISTRICT: 5
CIP or JO #: N/A COMMUNITY PLAN: SS

DESCRIPTION:

THIS PROJECT PROVIDED FOR THE CONSTRUCTION OF THE WESTERN PORTION OF THE 20" WATER MAIN CONNECTING POWAY ROAD WITH THE RANCHO BERNARDO PIPELINE IN BLACK MOUNTAIN ROAD (THE MIRAMAR 712' ZONE). THIS PHASE WAS FROM THE I-15/MERCY ROAD INTERCHANGE TO BLACK MOUNTAIN ROAD, APPROXIMATELY 6,350 FEET IN LENGTH.

JUSTIFICATION:

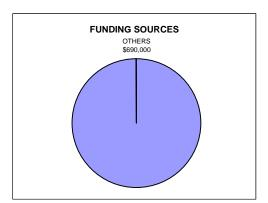
THE SABRE SPRINGS COMMUNITY PLAN PUBLIC SERVICES ELEMENT DISCUSSES THE MIRAMAR 712' ZONE AS THE PRIMARY SOURCE OF WATER FOR THE COMMUNITY. THIS FACILITY IS THE SECOND CONDUIT FOR THAT SUPPLY.

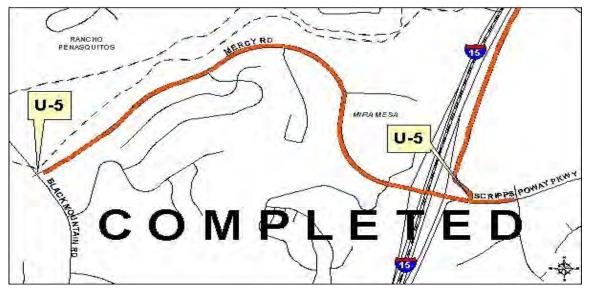
SCHEDULE:

PROJECT WAS COMPLETED IN FY 1990.

FUNDING:

OTHERS \$690,000





TITLE: OFFSITE 10" WATER MAINS (FORMERLY PROJECT 27)

DEPARTMENT: WATER DEPARTMENT COUNCIL DISTRICT: 5
CIP or JO #: N/A COMMUNITY PLAN: SS

DESCRIPTION:

THIS PROJECT WAS TO PROVIDE FOR THE CONSTRUCTION OF TWO 10" WATER MAINS FROM MIRAMAR RANCH NORTH TO THE SOUTHERN BOUNDARY OF THE COMMUNITY.

JUSTIFICATION:

THE SABRE SPRINGS COMMUNITY PLAN PUBLIC SERVICES ELEMENT DISCUSSES THE MIRAMAR RANCH NORTH 1020' PRESSURE ZONE AS A POTENTIAL SOURCE OF WATER FOR THE SABRE SPRINGS AREA TO AUGMENT THE SUPPLY FROM THE RANCHO BERNARDO PIPELINE IN PENASQUITOS EAST.

SCHEDULE:

THIS PROJECT WAS DELETED.