
CITY OF SAN DIEGO FACILITIES FINANCING PROGRAM

PROJECT: S/P-T1 COUNCIL DISTRICT: 4 COMMUNITY: SKYLINE/PARADISE HILLS

TITLE: JAMACHA RD./LISBON ST.---217 FEET E. OF 71ST ST. TO CARDIFF

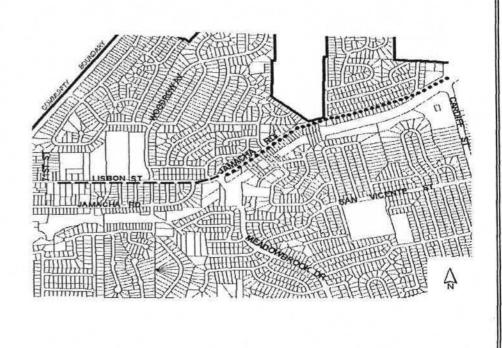
DEPARTMENT: TRANSPORTATION-STREETS



DESCRIPTION: THIS PROJECT PROVIDES FOR IMPROVEMENTS AND INSTALLING MISSING, BROKEN CURBS, GUTTERS AND SIDEWALKS ON JAMACHA ROAD FROM CARDIFF STREET TO MEADOWBROOK DRIVE. JAMACHA ROAD WILL BE A TWO-LANE COLLECTOR. THIS PROJECT ALSO PROVIDES FOR WIDENING LISBON STREET FROM 217 FEET EAST OF 71ST STREET TO MEADOWBROOK DRIVE TO A FOUR-LANE COLLECTOR.

JUSTIFICATION: PHASE I, WHICH IS THE WIDENING FROM EAST OF 71ST STREET TO MEADOWBROOK TO FOUR LANES IS COMPLETED. PHASE II, WHICH IS THE IMPROVEMENT TO A TWO LANE COLLECTOR FROM MEADOWBROOK TO CARDIFF, IS IN DESIGN. THIS PROJECT IS NECESSARY TO IMPROVE THE ROAD TO CURRENT STANDARDS.

SCHEDULE: CONSTRUCTION BEGAN IN FISCAL YEAR 1996, AND IS SCHEDULED TO CONTINUE THROUGH FISCAL YEAR 2003 CONTINGENT UPON THE AVAILABILITY OF FUNDING.



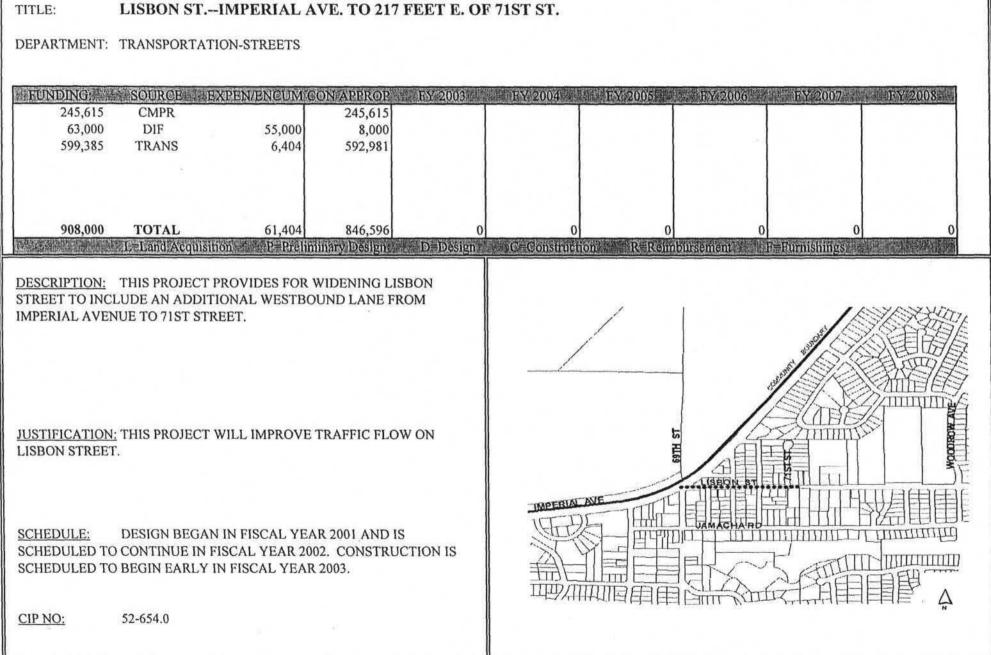
<u>CIP NO:</u> 52-509.0

17

CITY OF SAN DIEGO FACILITIES FINANCING PROGRAM

18

PROJECT: S/P-T2 COUNCIL DISTRICT: 4 COMMUNITY: SKYLINE/PARADISE HILLS

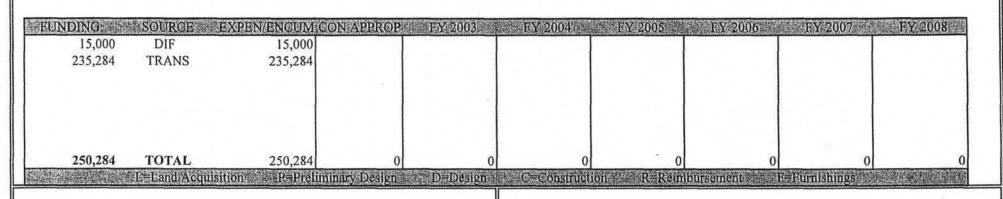


CITY OF SAN DIEGO FACILITIES FINANCING PROGRAM

PROJECT: S/P-T3 COUNCIL DISTRICT: 4 COMMUNITY: SKYLINE/PARADISE HILLS

TITLE: BLUERIDGE ST & RACHAEL AVE STORM DRAIN IMPROVEMENTS

DEPARTMENT: TRANSPORTATION-STREETS



DESCRIPTION: THIS PROJECT PROVIDED FOR APPROXIMATELY 200 FEET OF NEW 24-INCH REINFORCED CONCRETE PIPE, AND FOR AN EASEMENT FOR THE NEW STORM DRAIN ALIGNMENT. THE EXISTING UNDERSIZED STORM DRAIN WILL BE ABANDONED.

JUSTIFICATION: DUE TO A SUBSTANDARD STORM DRAIN SYSTEM, THE AREA AT THE CORNER OF BLUERIDGE STREET AND RACHAEL AVENUE FLOODED DURING RAIN STORMS. THIS PROJECT PROVIDES FOR ADEQUATE DRAINAGE FACILITIES TO HANDLE THE STORM RUNOFF.

SCHEDULE: THIS PROJECT WAS COMPLETED IN FISCAL YEAR 2002.

CUMBERLAND ST OWNUT OUNDARY National City National City National City National City

19

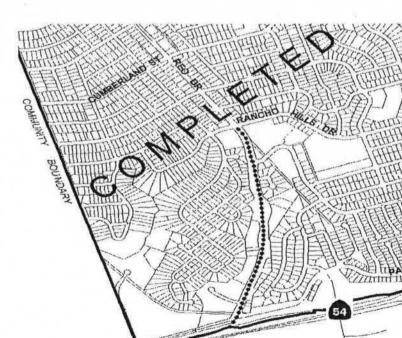
CIP NO:

12-129.0

PROJECT: S/P-T4 COUNCIL DISTRICT: 4 COMMUNITY: SKYLINE/PARADISE HILLS

CITY OF SAN DIEGO FACILITIES FINANCING PROGRAM TITLE: **REO DRIVE--STATE ROUTE 54 TO RANCHO HILLS DRIVE** DEPARTMENT: TRANSPORTATION-STREETS FUNDING: SOURCE EXPEN/ENCUM CON APPROP FY 2003 - FY 2004 FY 2005 FY 2006 FY 2007 FY 2008 2,770,000 FEDGR 2,770,000 208,000 CAPOUT 208,000 442,000 442,000 PROP A 3,420,000 TOTAL 3,420,000 L=Land Acquisition P=Preliminary Design D=Design C=Construction R=Reimbursement E=Furnishings DESCRIPTION: THIS PROJECT PROVIDED FOR THE WIDENING OF REO DRIVE TO FOUR LANES, INCLUDING A CLASS II BIKEWAY FROM STATE ROUTE 54 TO RANCHO HILLS DRIVE. JUSTIFICATION: REO DRIVE WAS A WINDING, TWO-LANE ROAD WITH A VOLUME OF 9,000 VEHICLES PER DAY. WIDENING AND REALIGNMENT OF THIS COLLECTOR STREET PROVIDED NEEDED CAPACITY AND IMPROVED SAFETY. SCHEDULE: THIS PROJECT IS COMPLETED.

CIP NO: 52-283.0



20

