
SKYLINE / PARADISE HILLS

Public Facilities Financing Plan

Fiscal Year 2003





July 2002

Planning Department Facilities Financing

RESOLUTION NUMBER R-296842

ADOPTED ON JUL 2 3 2002

RESOLUTION OF THE COUNCIL OF THE CITY OF SAN DIEGO APPROVING THE SKYLINE/PARADISE HILLS PUBLIC FACILITIES FINANCING PLAN RESCINDING THE EXISTING DEVELOPMENT IMPACT FEES.

BE IT RESOLVED, by the Council of the City of San Diego as follows:

- 1. That Council rescind the existing Development Impact Fees; and
- Approve the establishment of new development fees for all property within the Skyline/Paradise Hills Community.
- 3. The Council approves the Skyline/Paradise Hills Public Facilities Financing Plan for Fiscal Year 2003 for the Skyline/Paradise Hills Community, a copy of which is on file in the office of the City Clerk as Document No. RR-________.

APPROVED: CASEY GWINN, City Attorney

Ву ____

Kristin Schenone

Deputy City Attorney

KS:mm

06/20/02

Or.Dept:Plann.

R-2003-20

Form=fbaplanr.frm

Mayor

Dick Murphy

City Council

Scott Peters, Council District 1 Byron Wear, Council District 2 Toni Atkins, Council District 3 George Stevens, Council District 4 Brian Maienschein, Council District 5 Donna Frye, Council District 6 Jim Madaffer, Council District 7 Ralph Inzunza, Council District 8

City Attorney's Office

Casey Gwinn, City Attorney Kristin Schenone, Deputy City Attorney

Planning Department

S. Gail Goldberg, AICP, Planning Director
Gary W. Halbert, Chief Deputy Director
Charlene M. Gabriel, Facilities Financing Manager
Pamela Bernasconi, Supervising Project Manager
Vicki Burgess, Project Manager
Gloria Hensley, Principal Engineering Aide
Rosalinda Macaraeg, Admin Aide II
Mary Griego, Word Processing Operator

Skyline/Paradise Hills Planning Committee

Guy Preuss, Chair
Wayne English, Vice-Chair
Cathy Ramsey, Secretary
Alfred Florence, Treasurer
Vernon Brinkley
Ezra B. Caroll
Bill Gomez
Kenneth Courtney
Mildred Hutcherson
Nick Jaconette
Carol Olson
Lyle Olson
Cynthia Ramero
Frank Von Roenn
Sal Zavala

Figure 1
SKYLINE - PARADISE HILLS
BOUNDARY MAP

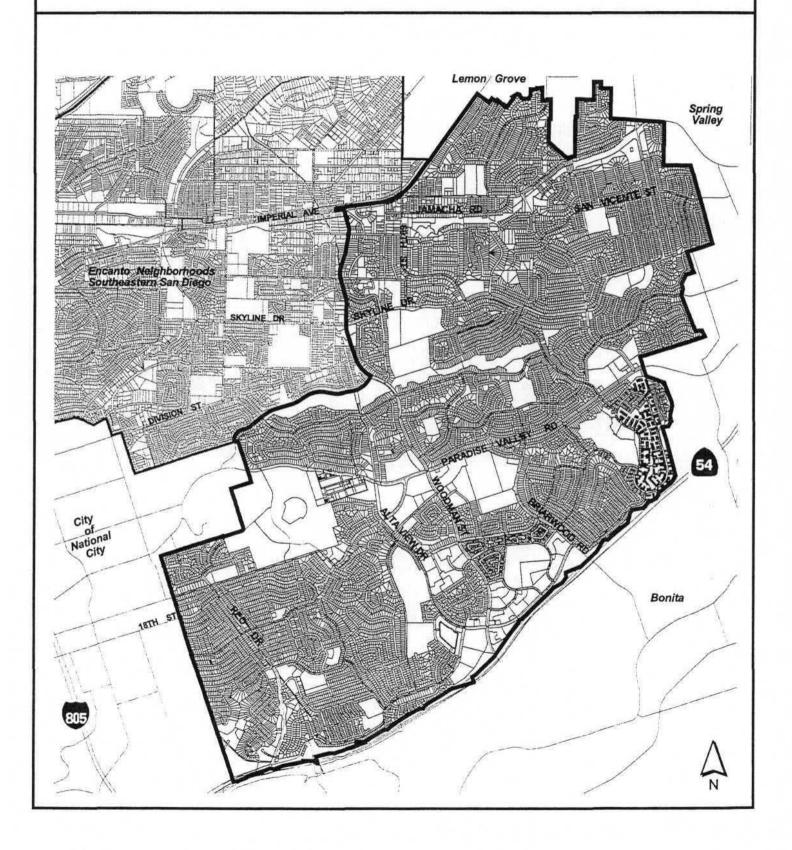


Table of Contents

Summary	1
General	1
Development Forecast and Analysis	1
Periodic Revision	
Existing Public Facilities & Future Needs	2
Transportation	2
Park and Recreation	2
Library	3
Fire Protection	3
Police Protection	
Summary of Public Facilities Needs	4
	56
Skyline/Paradise Hills - Public Facilities Financing Plan	
Financing Strategy	
General Assumptions and Conditions	8
Development Impact Fee Determination	
Background	9
Distribution of Project Costs and Fee Determination	9
Transportation	9
Park and Recreation	10
Library	10
Fire Facilities	11
Development Impact Fee Schedule	12
Skyline/Paradise Hills Planning Committee, Priority List	13
Table 1-Skyline/Paradise Hills Facilities Summary	14
Transportation	17
Park and Recreation	32
ibrary	44
Pire .	16
THE STATE OF THE S	716

Skyline/Paradise Hills Summary

General

The PROGRESS GUIDE AND GENERAL PLAN for the City of San Diego recommends division of the City into planning areas which are designated as Urbanized, Planned Urbanizing and Future Urbanizing areas. Urbanized areas include the central portion of San Diego as well as the remaining older sections of the City. Planned Urbanizing areas consist of newly developing communities. Future Urbanizing areas include land which is primarily undeveloped.

The Skyline/Paradise Hills community planning area is an Urbanized area. This document is the first Public Facilities Financing Plan which sets forth the major public facilities needs in the areas of transportation (streets, storm drains, traffic signals, etc.), libraries, park and recreation facilities, and fire stations.

This plan supersedes the previously approved Community Facilities Summary List. The facilities listed in this Financing Plan will be needed over the next approximately twenty years when the ultimate build-out of the community is programmed. The Skyline/Paradise Hills Public Facilities Financing Plan is a guide for future development within the community and serves to determine the public facility needs reflected in this document. The City Council has previously adopted a Development Impact Fee to help mitigate the cost of the public facilities necessitated by development in the community. The Development Impact Fees for residential development were adopted on August 4, 1987, by Resolution #R-269019, and commercial/industrial Development Impact Fees were adopted on September 14, 1987, by Resolution #R-269274.

Development Forecast and Analysis

The Skyline/Paradise Hills Community Plan is a comprehensive policy guide for the physical development of the community. The Skyline/Paradise Hills Community is located in the southeastern portion of the city. The community is bordered on the north by the City of Lemon Grove and the Encanto Neighborhood in the community planning area of Southeastern San Diego, on the east by an unincorporated area of San Diego county, on the south by the South Bay Freeway and an unincorporated area of San Diego county, and on the west by the City of National City.

The Skyline/Paradise Hills Community, totaling approximately 4,500 acres, is developing in accordance with the Skyline/Paradise Hills Community Plan, adopted in 1987. Currently, the Skyline/Paradise Hills community contains approximately 15,218 single family detached units, 87 mobile homes, and 3,884 multiple family dwelling units, with a total population of 69,118.

An analysis of present and projected development, and using the community plan as a guide indicates that, over the next twenty-year period, approximately 2,445 additional residential dwelling units will be constructed.

Periodic Revision

To ensure that this program maintains its viability, this plan may be periodically revised to include, but not necessarily limited to, City Council changes (amendments) to the Community Plan.

Existing Public Facilities & Future Needs

Transportation

Skyline/Paradise Hills is served by a transportation network which consists of automobile and public transportation systems, a bicycle system, and a pedestrian circulation system. Provision of adequate transportation facilities has been a continuing process of providing those facilities to support the needs of existing and future development.

Transportation improvements in Skyline/Paradise Hills are dictated by traffic volume. Improvements will be funded through a combination of Development Impact Fees (DIF), grants and other funding sources yet to be determined.

Park and Recreation

The Skyline/Paradise Hills community is currently served by three population-based community parks, the Bay Terraces Community Park, Paradise Hills Community Park, and the Skyline Community Park. Neighborhood parks in the community include Boone, Keiller, Lomita, Parkside, Skyview, and Marie Widman Neighborhood Parks. There are also two joint use areas in the Skyline/Paradise Hills community, Penn Elementary and the School of Creative & Performing Arts. Based on the City of San Diego Progress Guide and

General Plan standards for population-based park acreage, with a current population of 69,118, park acreage is deficient.

As additional dwelling units are constructed, the resulting residents will require park or park-like facilities to serve them. In order to help satisfy the park acreage deficiency, the mutually-beneficial development of joint-use facilities with the San Diego Unified School District is encouraged. The Park and Recreation Department and the San Diego Unified School District have recently negotiated a Draft Memorandum of Understanding (MOU) related to the development and maintenance of joint-use facilities which recommends joint-use areas contain two (2) useable acres to accommodate turf in a configuration acceptable for multi-sports use.

Library

Two City of San Diego branch libraries are located within the vicinity of the Skyline/Paradise Hills Community. The Paradise Hills Branch, built in 1964 has 3,875 square feet, the Skyline Hills Branch, built in 1969 has 4,400 square feet.

The Skyline/Paradise Hills Community needs two new Libraries; the Paradise Hills Branch will be expanded to 15,000 square feet, and the Skyline Hills Branch will be expanded to 25,000. The additional space is needed to accommodate the increased population and provide meeting rooms and additional technology capabilities.

Fire Protection

Fire protection for Skyline/Paradise Hills is provided by Station No. 32, located at 484 Briarwood Road. An additional fire station No. 54 is proposed to serve the area, with construction to begin in Fiscal Year 2005, and completion of the project estimated in early Fiscal Year 2007.

Police Protection

The Skyline/Paradise Hills Community is served by the San Diego Police Department's Southeastern Division, located at 7222 Skyline Drive. In addition to this police substation, there is one police storefront in the community, located at 6919 Paradise Valley Road.

Summary of Public Facilities Needs

Table 1 summarizes the facility needs of the Skyline/Paradise Hills community. This table reflects both long range needs and those reflected in the current Council adopted Capital Improvement's Program (CIP). These projects are more fully described in Appendix A, pages 17 to 47.

The needs listed in Table 1 are subject to annual revision in conjunction with Council adoption of the Annual Capital Improvement's Program budget. Depending on priorities and availability of resources, substantial changes from year to year are possible.

Skyline/Paradise Hills - Public Facilities Financing Plan

Financing Strategy

The City of San Diego has a variety of potential funding sources for financing public facilities which will be provided in part by developers through the subdivision process. Potential methods for financing public facilities are listed below:

- A. DEVELOPMENT IMPACT FEES (DIF)
- B. SPECIAL PARK FEE (SPF)
- C. TRANSNET, GAS TAX
- D. ASSESSMENT DISTRICTS
- E. LANDSCAPING AND LIGHTING ACTS
- F. GENERAL OBLIGATION BOND ISSUES
- G. CERTIFICATES OF PARTICIPATION (COP)
- H. LEASE REVENUE BONDS
- I. BUSINESS LICENSE TAX REVENUE*
- J. CAPITAL OUTLAY
- K. COMMUNITY DEVELOPMENT BLOCK GRANT (CDBG)
- L. FRANCHISE FEE REVENUE*
- M. LOCAL TRANSPORTATION FUND
- N. MOTOR VEHICLE LICENSE FEE (MVLF) REVENUE*
- O. PARKING VIOLATION REVENUE*
- P. PARKING METER REVENUE*
- Q. PARK SERVICE DISTRICT FEES (PSD)

- R. PROPERTY TAX REVENUE*
- S. TRANSIENT OCCUPANCY TAX (TOT)*
- T. ANNUAL ALLOCATIONS
- U. PRIVATE CONTRIBUTIONS
- V. UTILITY USERS TAX
- W. SPECIAL TAXES FOR FIRE AND POLICE PROTECTION
- X. SPECIAL TAXES FOR PUBLIC LIBRARIES
- Y. PARK AND PLAYGROUND ACT OF 1909
- Z. GRANTS
- *These funds are currently allocated for general City operations, but may be used for capital improvements.
- A. DEVELOPMENT IMPACT FEES (DIF) Development Impact Fees are a method whereby the impact of new development upon the infrastructure is assessed, and, a fee system developed and imposed on developers to mitigate the impact of new development. DIF cannot be used for existing development's share. Impact fees are collected at the time of building permit issuance. Funds collected are deposited in a special interest bearing account and can only be used for facilities serving the community in which they were collected, and those which are identified in this plan. As sufficient funds are collected, the City proceeds with a construction program. Use of impact fees is one of the financing methods recommended for Skyline/Paradise Hills.
- B. SPECIAL PARK FEE (SPF) Special Park Fees are a method whereby the impact of residential development upon the Park and Recreation infrastructure is assessed, and, a fee system developed and imposed on developers to mitigate the impact of development. Special Park Fees are collected at the time of building permit issuance. Funds collected are deposited in a special interest bearing account and can only be used for identified Park and Recreation facilities serving the community in which they were collected. As sufficient funds are collected, the City proceeds with a Park and Recreation construction program.
- C. TRANSNET, GAS TAX, and other programs such as a state-local partnership program may provide funds for community transportation projects. These funds will be allocated annually and may be used to fund a portion of the long-range capital need for future transportation improvements in Skyline/Paradise Hills.
- D. ASSESSMENT DISTRICTS Special assessment financing, using 1913/1915 Assessment Acts or a Mello-Roos District could be used as a

- supplementary or alternative method of financing some facilities. A Mello-Roos District requires a 2/3 approval vote for passage. Other assessment districts generally require the support of the majority of the community. If an assessment is subject to Proposition 218, it would require a 2/3 vote.
- E. LANDSCAPING AND LIGHTING ACTS Funds may be used for parks, recreation, open space, installation/construction of planting and landscaping, street lighting facilities, and maintenance. These ballot measures require 2/3 voter approval for passage.
- F. GENERAL OBLIGATION BOND ISSUES Cities, counties and school districts may issue these bonds to finance land acquisition and capital improvements. The bonds are repaid with the revenues from increased property taxes. Bond issuance require 2/3 voter approval for passage.
- G. CERTIFICATES OF PARTICIPATION (COP) These funds may only be used for land acquisition and capital improvements. City Council approval is required and a funding source for Debt Service must be identified.
- H. LEASE REVENUE BONDS These funds may only be used for capital improvements. City Council approval is required.
- BUSINESS LICENSE TAX REVENUE These funds are currently allocated for general City operations; but, may be used for capital improvements. City Council approval is required.
- J. CAPITAL OUTLAY These funds are to be used for capital improvements. City Council approval is required.
- K. COMMUNITY DEVELOPMENT BLOCK GRANT (CDBG) This is a Federal grant that is applied for annually. Applications are reviewed annually; City Council and HUD approval are required.
- L. FRANCHISE FEE REVENUE The City collects franchise funds from San Diego Gas and Electric and cable companies for use of City right-ofway. These funds are currently allocated for general City operations; but, may be used for capital improvements. City Council approval is required.
- M. LOCAL TRANSPORTATION FUND These funds are applied for and are used only for bikeway projects. City Council and Federal approval are required.

- N. MOTOR VEHICLE LICENSE FEE (MVLF) REVENUE The State allocates a portion of vehicle license fee revenue to local governments. These funds are currently allocated for general City operations; but, may be used for capital projects. City Council approval is required.
- O. PARKING VIOLATION REVENUE These funds are currently allocated for general City operations; but, may be used for capital improvements. City Council approval is required.
- P. PARKING METER REVENUE These funds are currently allocated for general City operations; but, may be used for capital improvements. City Council approval is required.
- Q. PARK SERVICE DISTRICT FEE (PSD) This fee is charged at the subdivision level and can only be used for parks and park improvements. City Council approval is required.
- R. PROPERTY TAX REVENUE Property owners are taxed one percent of the assessed value of the property. The City receives approximately 17 percent of the one percent. These funds are currently allocated for general City operations; but, may be used for capital improvements. City Council approval is required.
- S. TRANSIENT OCCUPANCY TAX (TOT) The City's hotel tax is currently allocated to eligible (tourist related) organizations that request funding annually and to tourist related City activities; but, may be used for capital improvements. City Council approval is required.
- T. ANNUAL ALLOCATIONS In the years prior to the passage of Proposition 13, the City was able to respond to community facility needs by using a portion of sales tax revenue to support the Capital Improvements Program. This has not been possible for some time. However, if other revenues are increased, annual allocations could again be used to fund some capital facilities. This is a recommended method of funding some park and recreation facilities and transportation improvements. City Council approval is required.
- U. PRIVATE CONTRIBUTIONS Any private donations received by the City for capital improvements. City Council approval is required.

Potential methods for financing public facilities are described below:

- V. UTILITY USERS TAX These funds may be used for any general City operation or capital improvement. These require 2/3 voter approval for passage.
- W. SPECIAL TAXES FOR FIRE AND POLICE PROTECTION -These funds may only be used for fire and police activities. These require 2/3 voter approval for passage.
- X. SPECIAL TAXES FOR PUBLIC LIBRARIES These funds may only be used for libraries and library improvements. These require 2/3 voter approval for passage.
- Y. PARK AND PLAYGROUND ACT OF 1909 These funds may be used for parks, urban open-space land, playground, and library facilities. These require 2/3 voter approval for passage.
- Z. GRANTS Grants are available and applied for from the federal government, state and other agencies.

General Assumptions and Conditions

In connection with the application of the following methods of financing, these general assumptions and conditions would apply:

- Developers will be required to provide facilities normally provided within the subdivision process as a condition of subdivision approval, including but not limited to traffic signals.
- Abutting property owners are responsible for frontage improvements such as sidewalks, curbs and gutters.
- 3. The DEVELOPMENT IMPACT FEE, will be paid by the developer at the time of building permit issuance.
- DEVELOPMENT IMPACT FEE funds collected will be placed in a separate trust fund with interest earnings accumulated for use in the community planning area for identified facilities.

Development Impact Fee Determination

Background

In late 1987, staff developed and recommended impact fees for 28 urbanized communities. The City Council adopted the recommended fees, including those for the Skyline/Paradise Hills community planning area, to mitigate the impact of new development on public facilities. All undeveloped and underdeveloped parcels are subject to development impact fees. Monies collected are placed in City interest-accruing funds, to be used only for capital improvements in the Skyline/Paradise Hills Community.

The Skyline/Paradise Hills Community Plan area is almost fully developed. Since the community is near build out, the fees will provide only a small portion of the financing needed for the facilities. Thus, the majority of the required public improvements will have to be provided through special funding mechanisms other than DIF.

Distribution of Project Costs and Fee Determination

Development of the actual DIF to be imposed is based on the extent or degree to which each type of development generates a demand for, or receives benefit from the various existing public facilities. For example, all development generates vehicular traffic and thus, on an equitable basis, should share in the cost of transportation projects.

Development Impact Fees were determined for the various categories of needed public facilities on the basis of total amount of development at community plan build-out and on the basis of additional public facilities needed at community plan build-out. The impact fee base includes all project needs except those identified as subdivider funded. The fees also include a 5% charge to cover City administrative costs.

Transportation

There is a clear relationship between the use of transportation facilities and the generation of vehicular trips based upon land use. In the report "San Diego Traffic Generators," authored by CALTRANS and SANDAG, the traffic

generated by various classes of use is detailed. This report summarizes data collected at major regional traffic generators as well as neighborhood and local traffic generators in the San Diego area. Traffic counts taken at each facility are related to various characteristics of the facility such as size, type of use, number of employees, floor area, parking spaces, or number of persons. For impact fee purposes, multi-family residential development is assumed for Skyline/Paradise Hills (and all other urbanized communities). The residential portion of the impact fee reflects an average daily trip factor (ADT) of seven (7) as a basis for determining the impact fee. A considerable range has been found for traffic generation in non-residential developments depending on the character and use of the property. Non-residential land uses typically generate between 100 to 900 average daily trips per acre. For non-residential development in the Skyline/Paradise Hills Community, average daily trips were used.

Using the approved land use intensity and trip generation rates, the total number of trips at community plan build-out is estimated to be 163,803. An analysis of the DIF eligible street improvements required at community build-out (estimated costs in FY 2003 dollars) totaling \$19,201,681 indicates that cost per average daily trip for transportation facilities, including administrative costs, is \$123 per trip and \$861 per dwelling unit. The fee per dwelling unit is calculated using the average daily trip rate factor of seven. These amounts will be paid by all future development. Transportation projects are shown in Table 1 and in detailed project sheets (pages 17-30).

Park and Recreation

Park and Recreation needs are based on population derived from the number of dwelling units in the community. The Park and Recreation Department has identified projects needed in the Skyline/Paradise Hills Community at build-out. These are shown in Table 1 and in detailed project sheets, pages (32-43).

Allocating total park and recreation facility costs of \$76,263,492 to the residential development at build-out of 21,634 units, results in an impact fee, including administrative costs, of \$3,701 per unit.

Library

Library needs are based on population which is derived from the number of dwelling units estimated at build-out. Therefore, only residential developments are charged development impact fee for libraries.

The existing branch libraries are proposed to be replaced with two larger branch libraries. Allocating total library requirements only to residential property results in a library impact fee of \$840 per dwelling unit. This was calculated by dividing

total library requirements of \$17,300,000 by 21,634, the number of residential dwelling units at build-out. Library projects are shown in Table 1 and in detailed project sheets (pages 44 & 45).

Fire Facilities

The Fire Station portion of the impact fee relates to the cost of providing fire facilities to adequately provide fire protection services to both residential and non-residential development within the community. Residential impact fees are based on an average cost per dwelling unit. The average cost per 1,000 square feet of gross building area is used to determine fees for non-residential development.

The Fire Department has identified two fire stations serving the Skyline/Paradise Hills area as needing renovation/reconstruction, or construction. Using the total amount of development, both residential and non-residential (approximately 27,471,040 square feet), and the Skyline/Paradise Hills proportionate share of needed fire facilities (\$4,804,827), the resulting impact fee is \$230 per residential dwelling unit and \$230 per thousand square feet of non-residential development. Fire projects are shown in Table 1 and in detailed project sheets (pages 46 & 47).

Development Impact Fee Schedule

The resulting impact fees for the Skyline/Paradise Hills community planning area are as follows:

I	RESIDEN	TIAL PR	OPERT	ГУ	COMMERCIAL/	INDUSTRIAL
Transportation	Park & Rec	Library	Fire	Total per Residential Unit	Transportation	Fire
	\$ Per	Residential	Unit		\$/Trip	\$/1000 sq. ft. of Gross Building Area (GBA)
\$861	\$3,701	\$840	\$230	\$5,632	\$123	\$230

Skyline/Paradise Hills Planning Committee

Priority List

The following list represents the priorities of the Planning Committee ranked from highest to lowest.

Transportation

- T13 Streets, Curbs, Gutters and Storm Drains
- T2 Lisbon St. Imperial Ave. To 217 feet East of 71st St.
- T9 Potomac St. Alta View Drive to Paradise Valley Road
- T1 Jamacha Rd. Lisbon St. 217 feet East of 71st St. to Cardiff
- T11 Traffic Signal Improvements
- T10 Traffic Signal Installation
- T15 Paradise Hills Revitalization
- T7 Paradise Valley Road, Zest Street to Woodman Street
- T8 Paradise Valley Road, Potomac St. to Westerly City Limits
- T14 Architectural Barrier Removal
- T3 Blueridge St. and Rachael Ave. Storm Drain Reconstruction (completed project)
- T6 Jamacha Road Bikeway
- T12 Traffic Signal Interconnect, Paradise Valley Road
- T4 Reo Drive State Route 54 to Rancho Hills Drive (completed project)
- T5 Briarwood Road Median (completed project)

Park and Recreation

- P1 Paradise Hills Community Park Phase III
- Zamorano Elementary/Bay Terraces Community Center
- P6 Cardiff Mini-Park
- P3 Bay Terraces Community Park
- P2 Swimming Pool, Design and Construction
- P12 Park Comfort Stations
- P8 Community, Neighborhood, Mini-Park Acquisition
- P7 Bay Terraces Community Park, Recreation Building
 P4 Joint-Use Facilities, Design and Construction
- P5 Bay Terraces #11 Elementary School Site
- P10 ADA Requirements
- P11 Paradise Hills Community Park, Skateboard Park

Library

- L1 Paradise Hills Branch Library
- L2 Skyline Hills Branch Library

Fire

- F1 Fire Station #32
- F2 Fire Station #54

Skyline/Paradise Hills Planning Committee

Priority List

The following list represents the priorities of the Planning Committee ranked from highest to lowest.

Transportation

- T13 Streets, Curbs, Gutters and Storm Drains
- T2 Lisbon St. Imperial Ave. To 217 feet East of 71st St.
- T9 Potomac St. Alta View Drive to Paradise Valley Road
- T1 Jamacha Rd. Lisbon St. 217 feet East of 71st St. to Cardiff
- T11 Traffic Signal Improvements
- T10 Traffic Signal Installation
- T15 Paradise Hills Revitalization
- Paradise Valley Road, Zest Street to Woodman Street
 Paradise Valley Road, Potomac St. to Westerly City Limits
- T14 Architectural Barrier Removal
- T3 Blueridge St. and Rachael Ave. Storm Drain Reconstruction (completed project)
 T6 Jamacha Road Bikeway
- T12 Traffic Signal Interconnect, Paradise Valley Road
- T4 Reo Drive State Route 54 to Rancho Hills Drive (completed project)
- T5 Briarwood Road Median (completed project)

Park and Recreation

- P1 Paradise Hills Community Park Phase III
- P9 Zamorano Elementary/Bay Terraces Community Center
- P6 Cardiff Mini-Park
- P3 Bay Terraces Community Park
- P2 Swimming Pool, Design and Construction
- P12 Park Comfort Stations
- P8 Community, Neighborhood, Mini-Park Acquisition
- P7 Bay Terraces Community Park, Recreation Building
- P4 Joint-Use Facilities, Design and Construction
- P5 Bay Terraces #11 Elementary School Site
- P10 ADA Requirements
- P11 Paradise Hills Community Park, Skateboard Park

Library

- L1 Paradise Hills Branch Library
- L2 Skyline Hills Branch Library

Fire

- F1 Fire Station #32
- F2 Fire Station #54

TABLE 1

SKYLINE/PARADISE HILLS-FACILITIES SUMMARY

FISCAL YEAR 2003

PROJECT NO.	PROJECT DESCRIPTION	PAGE NO	ESTIMATED COST	BASIS FOR D.I.F.	IDENTIFIED FUNDING	FUNDING SOURCE(S)	POTENTIAL FUNDING SOURCE
RANSP	ORTATION PROJECTS						
Tl	Jamacha Rd./Lisbon St217 feet E. of 71ST St. to Cardiff	17	\$2,126,397	\$2,126,397	\$1,757,397	CMPR,S/L JL,TRANS,TRANSP	A,C,F,L,N,P,R,T,V,2
T2	Lisbon StImperial Ave. to 217 feet E. of 71ST St.	18	\$908,000	\$908,000	\$908,000	CMPR,DIF 23,TRANS	۸,C,F,L,N,P,R,T,V,2
Т3	Blueridge St. and Rachael Ave. Storm Drain Improvements	19	\$250,284	\$250,284	\$250,284	DIF 23,TRANS	COMPLETE
T4	Reo DriveState Route 54 to Rancho Hills Drive	20	\$3,420,000	\$3,420,000	\$3,420,000	FEDGR,CAPOUT,PROP A	COMPLETE
T5	Briarwood RoadMedian	21	\$117,000	\$117,000	\$117,000	TRANS	COMPLETE
T6	Jamacha Road Bikeway	22	\$2,000,000	\$2,000,000	\$0		A,C,F,L,N,P,R,T,V,
T7	Paradise Valley RoadZest Street to Woodman Street	23	\$1,000,000	\$1,000,000	\$0		A,C,F,L,N,P,R,T,V,
T8	Paradise Valley RoadPotomac St. To Westerly City Limits	24	\$5,500,000	\$5,500,000	\$0		A,C,F,L,N,P,R,T,V,
T9	Potomac StreetAlta View Drive to Paradise Valley Road	25	\$600,000	\$600,000	\$0		A,C,F,L,N,P,R,T,V,
T10	Traffic Signal Installation	26	\$960,000	\$960,000	\$120,000	TRANSNET	A,C,F,L,N,P,R,T,V,
T11	Traffic Signal Improvements/Upgrades	27	\$115,000	\$115,000	\$0		A,C,F,L,N,P,R,T,V,
T12	Traffic Signal InterconnectParadise Valley Road	28	\$15,000	\$15,000	\$0		A,C,F,L,N,P,R,T,V,
T13	Streets, Curbs, Gutters and Storm Drains	29	\$1,500,000	\$1,500,000	\$0		A,C,F,L,N,P,R,T,V,
T14	Architectural Barrier Removal	30	\$690,000	\$690,000	\$0		A,C,F,L,N,P,R,T,V,
T15	Paradise Hills Revitalization	31	\$594,000	\$0	\$356,484	CDBG,OLDCOM,STATEPD	A,C,F,L,N,P,R,T,V,
	TOTAL-TRANSPORTATION PROJECTS		\$19,795,681	\$19,201,681	\$6,929,165		
						1	

TABLE 1 SKYLINE/PARADISE HILLS-FACILITIES SUMMARY

PROJECT NO.	PROJECT DESCRIPTION	PAGE NO	ESTIMATED COST	BASIS FOR D.L.F.	IDENTIFIED FUNDING	FUNDING SOURCE(S)	POTENTIAL FUNDING SOURCE
PARK AN	ND RECREATION PROJECTS						
P1	Paradise Hills Community ParkPhase III	32	\$2,358,492	\$2,358,492	\$376,992	CITYGF,DEV PH,PRKFEE DD,STATE DF,STATE PF	A,D,F-L,N-T,U,V,Y,Z
P2	Swimming PoolDesign and Construction	33	\$4,400,000	\$4,400,000	\$0		A,D,F-L,N-T,U,V,Y,Z
P3	Bay Terraces Community Park	34	\$6,200,000	\$6,200,000	\$0		A,D,F-L,N-T,U,V,Y,Z
P4	Joint-Use FacilitiesDesign and Construction	35	\$8,250,000	\$8,250,000	\$0		A,D,F-L,N-T,U,V,Y,Z
P5	Bay Terraces #11 Elementary School Site	36	\$3,950,000	\$3,950,000	\$0		A,D,F-L,N-T,U,V,Y,2
P6	Cardiff Mini-Park	37	\$775,000	\$775,000	\$0		A,D,F-L,N-T,U,V,Y,2
P7	Bay Terraces Community ParkRecreation Building	38	\$5,000,000	\$5,000,000	\$0		A,D,F-L,N-T,U,V,Y,
P8	Community, Neighborhood, Mini-ParkAcquisition	39	\$41,850,000	\$41,850,000	\$0		A,D,F-L,N-T,U,V,Y,
P9	Zamorano Elementary/Bay Terraces Community Center	40	\$2,000,000	\$2,000,000	\$965,000	STATE DF	A,D,F-L,N-T,U,V,Y,2
P10	ADA Requirements	41	\$450,000	\$450,000	\$0		A,D,F-L,N-T,U,V,Y,
P11	Paradise Hills Community ParkSkateboard Park	42	\$280,000	\$280,000	\$280,000	STATE GRANT	A,D,F-L,N-T,U,V,Y,
P12	Park Comfort Stations	43	\$750,000	\$750,000	\$0		A,D,F-L,N-T,U,V,Y,
	TOTAL-PARK AND RECREATION PROJECTS		\$76,263,492	\$76,263,492	\$1,621,992		

TABLE 1

SKYLINE/PARADISE HILLS-FACILITIES SUMMARY FISCAL YEAR 2003

PROJECT NO.	PROJECT DESCRIPTION	PAGE NO	ESTIMATED COST	BASIS FOR D.I.F.	IDENTIFIED FUNDING	FUNDING SOURCE(S)	POTENTIAL FUNDING SOURCE
JBRAR	Y PROJECTS						
LI	Paradise Hills Branch Library	44	\$7,025,000	\$7,025,000	\$0		A,D,F-L,N-P,R-V,X-2
L2	Skyline Hills Branch Library	45	\$10,275,000	\$10,275,000	\$0		A,D,F-L,N-P,R-V,X-2
	TOTAL-LIBRARY PROJECTS		\$17,300,000	\$17,300,000	so		
FIRE PR	OJECTS						
FI	Fire Station #32	46	\$2,446,278	\$2,446,278	\$2,446,278	REVBND FR	A,D,F-L,N-P,R-V,X-Z
F2	Fire Station #54	47	\$2,358,549	\$2,358,549	\$2,358,549	REVBND FR	A,D,F-L,N-P,R-V,X-Z
	TOTAL-FIRE PROJECTS		\$4,804,827	\$4,804,827	\$4,804,827		
	TOTAL-ALL PROJECTS		\$118,164,000	\$117,570,000	\$13,355,984		
			3710,104,000	311 (370,000	913,333,704		
		-					

CITY OF SAN DIEGO FACILITIES FINANCING PROGRAM

PROJECT: S/P-T1

COUNCIL DISTRICT: 4

COMMUNITY: SKYLINE/PARADISE HILLS

TITLE:

JAMACHA RD./LISBON ST.---217 FEET E. OF 71ST ST. TO CARDIFF

DEPARTMENT: TRANSPORTATION-STREETS

FUNDING:	SOURCE EXP	EN/ENCUM CO	ON APPROP	FY 2003	FY 2004	FY 2005	FY 2006	FY 2007	FY 2008
251,000	CMPR		251,000						
75,339	S/L JL	75,339			- 1				
1,412,064	TRANS	412,064	1,000,000		1		1		
18,994	TRANSP	18,994				1			
369,000 t	UNIDENTIFIED				369,000				
2,126,397	TOTAL	506,397	1,251,000	0	369,000	0	0	0	
专项编制的2000的数据	L=Land Acquisition	P=Prelim	inary Design	D=Design a	C=Constructio	n R=Reimb	ursement P=	Furnishings	and the state of the state of

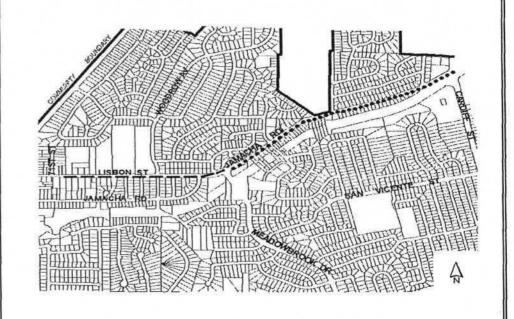
DESCRIPTION: THIS PROJECT PROVIDES FOR IMPROVEMENTS AND INSTALLING MISSING, BROKEN CURBS, GUTTERS AND SIDEWALKS ON JAMACHA ROAD FROM CARDIFF STREET TO MEADOWBROOK DRIVE. JAMACHA ROAD WILL BE A TWO-LANE COLLECTOR. THIS PROJECT ALSO PROVIDES FOR WIDENING LISBON STREET FROM 217 FEET EAST OF 71ST STREET TO MEADOWBROOK DRIVE TO A FOUR-LANE COLLECTOR.

JUSTIFICATION: PHASE I, WHICH IS THE WIDENING FROM EAST OF 71ST STREET TO MEADOWBROOK TO FOUR LANES IS COMPLETED. PHASE II, WHICH IS THE IMPROVEMENT TO A TWO LANE COLLECTOR FROM MEADOWBROOK TO CARDIFF, IS IN DESIGN. THIS PROJECT IS NECESSARY TO IMPROVE THE ROAD TO CURRENT STANDARDS.

SCHEDULE: CONSTRUCTION BEGAN IN FISCAL YEAR 1996, AND IS SCHEDULED TO CONTINUE THROUGH FISCAL YEAR 2003 CONTINGENT UPON THE AVAILABILITY OF FUNDING.

CIP NO:

52-509.0



_

CITY OF SAN DIEGO FACILITIES FINANCING PROGRAM

PROJECT: S/P-T2

COUNCIL DISTRICT: 4

COMMUNITY: SKYLINE/PARADISE HILLS

TITLE:

LISBON ST.--IMPERIAL AVE. TO 217 FEET E. OF 71ST ST.

DEPARTMENT: TRANSPORTATION-STREETS

FU			EXPENSENCUM	SON APPROP	FY 2003	FY 2004	FX 2005	FY/2006	FY 2007	FY 2008
	245,615	CMPR	CONTRACTOR AND	245,615			Annual State of the State of th			
[]	63,000	DIF	55,000	8,000	1					
	599,385	TRANS	6,404	592,981					1	1
	908,000	TOTAL	61,404	846,596	0	0	0	0	0	0
	SARETERN MEDIT	L=Land Aca	uisition P=Prelii	minary Design	D=Design	C=Construct	ion R=Reim	bursement	F=Furnishings	

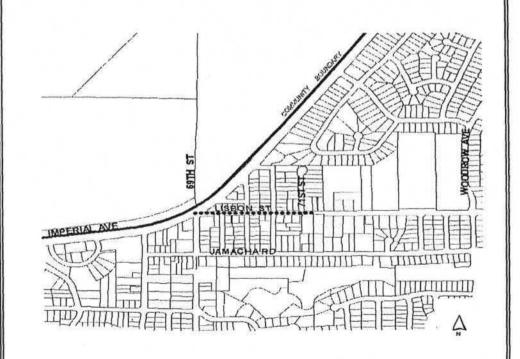
<u>DESCRIPTION:</u> THIS PROJECT PROVIDES FOR WIDENING LISBON STREET TO INCLUDE AN ADDITIONAL WESTBOUND LANE FROM IMPERIAL AVENUE TO 71ST STREET.

JUSTIFICATION: THIS PROJECT WILL IMPROVE TRAFFIC FLOW ON LISBON STREET.

SCHEDULE: DESIGN BEGAN IN FISCAL YEAR 2001 AND IS SCHEDULED TO CONTINUE IN FISCAL YEAR 2002. CONSTRUCTION IS SCHEDULED TO BEGIN EARLY IN FISCAL YEAR 2003.

CIP NO:

52-654.0



CITY OF SAN DIEGO FACILITIES FINANCING PROGRAM

PROJECT: S/P-T3

COUNCIL DISTRICT: 4

COMMUNITY: SKYLINE/PARADISE HILLS

TITLE:

BLUERIDGE ST & RACHAEL AVE STORM DRAIN IMPROVEMENTS

DEPARTMENT: TRANSPORTATION-STREETS

FUNDING:	SOURCE	EXPEN/BNCUM CON APPR	OP FY 2003	FY 2004	FY 2005	FY 2006	FY 2007	FY 2008
15,000	DIF	15,000						
235,284	TRANS	235,284						
		2						
		1						
							24	
250,284	TOTAL	250,284	0 0	0	0	0	0	
THE PARTY AND PROPERTY AND ADDRESS OF PARTY AND ADDRESS.	TOTAL	250,284	0 0 lon D∋Désion	0	0 Ion R≡Rein	0 bursement	0 3⊭Burnishings	a company

<u>DESCRIPTION:</u> THIS PROJECT PROVIDED FOR APPROXIMATELY 200 FEET OF NEW 24-INCH REINFORCED CONCRETE PIPE, AND FOR AN EASEMENT FOR THE NEW STORM DRAIN ALIGNMENT. THE EXISTING UNDERSIZED STORM DRAIN WILL BE ABANDONED.

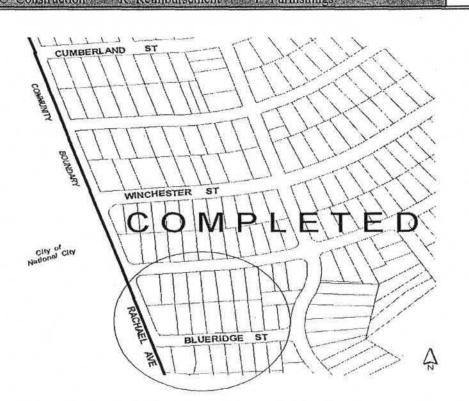
JUSTIFICATION: DUE TO A SUBSTANDARD STORM DRAIN SYSTEM, THE AREA AT THE CORNER OF BLUERIDGE STREET AND RACHAEL AVENUE FLOODED DURING RAIN STORMS. THIS PROJECT PROVIDES FOR ADEQUATE DRAINAGE FACILITIES TO HANDLE THE STORM RUNOFF.

SCHEDULE:

THIS PROJECT WAS COMPLETED IN FISCAL YEAR 2002.

CIP NO:

12-129.0



CITY OF SAN DIEGO FACILITIES FINANCING PROGRAM

PROJECT: S/P-T4

COUNCIL DISTRICT: 4

COMMUNITY: SKYLINE/PARADISE HILLS

TITLE:

REO DRIVE--STATE ROUTE 54 TO RANCHO HILLS DRIVE

DEPARTMENT: TRANSPORTATION-STREETS

2,770,000	SOURCE - E	XPEN/ENCUM CON/ 2,770,000	APPROP E	Y 2003	Y 2004 FY	Y 2005 F	Y 2006 FY	2007 FY
208,000	CAPOUT	208,000		1	1			
442,000	PROP A	442,000				1	1	
							i	
3,420,000	TOTAL	3,420,000						

<u>DESCRIPTION:</u> THIS PROJECT PROVIDED FOR THE WIDENING OF REO DRIVE TO FOUR LANES, INCLUDING A CLASS II BIKEWAY FROM STATE ROUTE 54 TO RANCHO HILLS DRIVE.

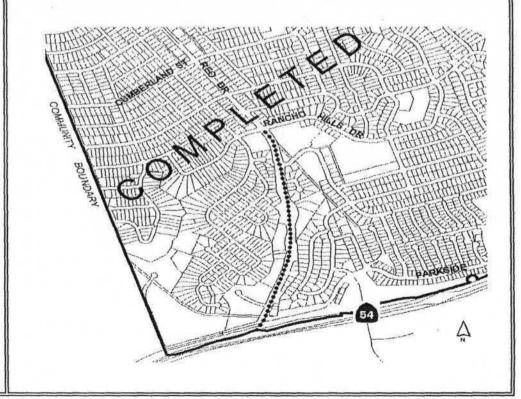
JUSTIFICATION: REO DRIVE WAS A WINDING, TWO-LANE ROAD WITH A VOLUME OF 9,000 VEHICLES PER DAY. WIDENING AND REALIGNMENT OF THIS COLLECTOR STREET PROVIDED NEEDED CAPACITY AND IMPROVED SAFETY.

SCHEDULE:

THIS PROJECT IS COMPLETED.

CIP NO:

52-283.0



CITY OF SAN DIEGO FACILITIES FINANCING PROGRAM

PROJECT: S/P-T5

COUNCIL DISTRICT: 4

COMMUNITY: SKYLINE/PARADISE HILLS

TITLE:

BRIARWOOD ROAD--MEDIAN

DEPARTMENT: TRANSPORTATION-STREETS

FUNDING:		EXPENSENCUM CON	APPROP	Y 2003	Y 2004	Y 2005	Y 2006 F	Y 2007 EY	2008
117,000	TRANS	117,000							
				1					
117,000	TOTAL	117,000 isition P=Preliminars	0	0 D≕Design: C	0 =Construction	0 R≡Reimburset	0	0 ushings	(

DESCRIPTION: THIS PROJECT PROVIDED FOR THE CONSTRUCTION OF A RAISED CENTER MEDIAN ON BRIARWOOD ROAD, STARTING FROM PRAIRIE MOUND WAY AND ENDING AT ALSACIA STREET.

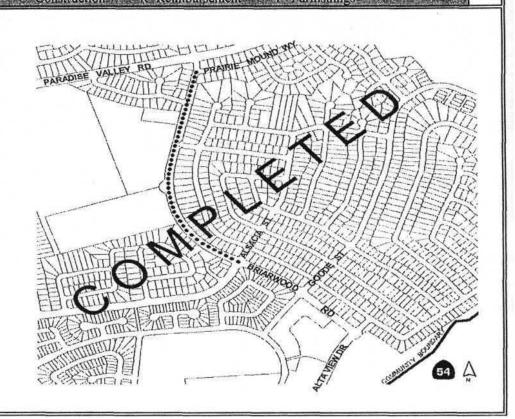
JUSTIFICATION: THE CONSTRUCTION OF A RAISED CENTER MEDIAN PROVIDED FOR AN EFFICIENT TRAFFIC FLOW NEAR A SCHOOL FACILITY.

SCHEDULE:

THIS PROJECT IS COMPLETED.

CIP NO:

62-272.0



CITY OF SAN DIEGO FACILITIES FINANCING PROGRAM

PROJECT: S/P-T6

COUNCIL DISTRICT: 4

TITLE:

JAMACHA ROAD BIKEWAY

DEPARTMENT: TRANSPORTATION-STREETS

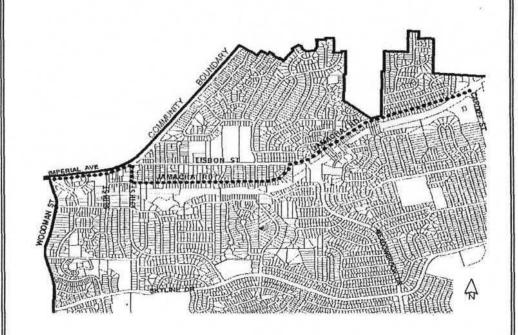
COMMUNITY: SKYLINE/PARADISE HILLS

FUNDING: SOURCE EX 2,000,000 UNIDENTIFIED	PEN/ENCUM CON	APPROP	Y 2003	Y 2004 FY	Y 2005 I	Y 2006 F	Y 2007 F	Y.2008
		1				"		
			5					
2,000,000 TOTAL								

DESCRIPTION: THIS PROJECT WILL PROVIDE FOR THE CONSTRUCTION OF A CLASS I BIKEWAY (BIKE PATH) THAT WILL CONNECT WOODMAN STREET AT IMPERIAL AVENUE TO CARDIFF STREET AT JAMACHA ROAD. THE PATH IS PROPOSED TO BEGIN AT MARIE WIDMAN PARK ON IMPERIAL AVE. AND PROCEED EAST THROUGH CITY OWNED PROPERTY SOUTH OF JAMACHA ROAD AND END AT MEADOWBROOK DRIVE.

JUSTIFICATION: THE INSTALLATION OF A BIKE PATH WILL PROVIDE ADDITIONAL SAFETY FOR PEOPLE TRAVELING BY BICYCLE.

SCHEDULE: DESIGN AND CONSTRUCTION WILL BE SCHEDULED WHEN FUNDING IS IDENTIFIED.



CITY OF SAN DIEGO FACILITIES FINANCING PROGRAM

PROJECT: S/P-T7

COUNCIL DISTRICT: 4

COMMUNITY: SKYLINE/PARADISE HILLS

TITLE:

PARADISE VALLEY ROAD-ZEST STREET TO WOODMAN STREET

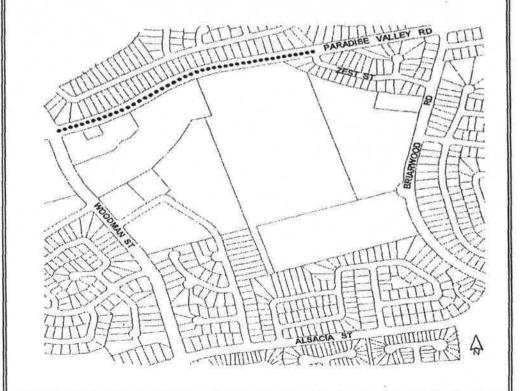
DEPARTMENT: TRANSPORTATION-STREETS

FUNDING: SOURCE EXPEN 1,000,000 UNIDENTIFIED	MENGUM CON	APPROP F	Y 2003	Y 2004 P	Y 2005	Y 2006 FY	2007 FY	2008
								ay.
N		2						
1,000,000 TOTAL	0 P=Prelimina	0	0 D∋Design C	0 Construction	0 R=Reimbursen	0 nent F≅Furnis	0	MINTER STATE

<u>DESCRIPTION:</u> THIS PROJECT WILL PROVIDE FOR THE IMPROVEMENT OF PARADISE VALLEY ROAD TO A FOUR LANE MAJOR STREET FROM ZEST STREET TO WOODMAN STREET.

JUSTIFICATION: THIS PROJECT WILL IMPROVE TRAFFIC FLOW ON PARADISE VALLEY ROAD.

SCHEDULE: DESIGN AND CONSTRUCTION WILL BE SCHEDULED WHEN FUNDING IS IDENTIFIED.



CITY OF SAN DIEGO FACILITIES FINANCING PROGRAM

PROJECT: S/P-T8

COUNCIL DISTRICT: 4

COMMUNITY: SKYLINE/PARADISE HILLS

TITLE:

PARADISE VALLEY RD.--POTOMAC ST. TO WESTERLY CITY LIMITS

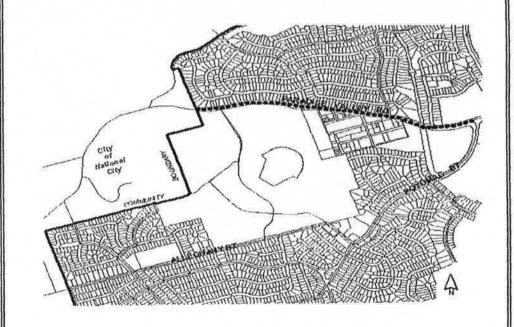
DEPARTMENT: TRANSPORTATION-STREETS

FUNDING: SOURCE EXPENSENCEM	CON APPROP	Y 2003 FY 2004	FY 2005 FY 2006	FY 2007	FY 2008
5,500,000 UNIDENTIFIED					
£5					
5,500,000 TOTAL (Calculation P=Pro	oj liminary Design — D	0 0 Design C=Construction	0 R#Reimbursement - ≠	0	0

<u>DESCRIPTION:</u> THIS PROJECT WILL PROVIDE FOR THE IMPROVEMENT OF PARADISE VALLEY ROAD TO A FOUR LANE MAJOR STREET FROM POTOMAC STREET TO THE WESTERLY CITY LIMITS. ADDITIONAL RIGHT-OF-WAY WILL BE REQUIRED.

JUSTIFICATION: THIS PROJECT WILL IMPROVE TRAFFIC FLOW ON PARADISE VALLEY ROAD.

SCHEDULE: DESIGN, LAND ACQUISITION AND CONSTRUCTION WILL BE SCHEDULED WHEN FUNDING IS IDENTIFIED.



CITY OF SAN DIEGO FACILITIES FINANCING PROGRAM

PROJECT: S/P-T9

COUNCIL DISTRICT: 4

COMMUNITY: SKYLINE/PARADISE HILLS

TITLE:

POTOMAC STREET--ALTA VIEW DRIVE TO PARADISE VALLEY ROAD

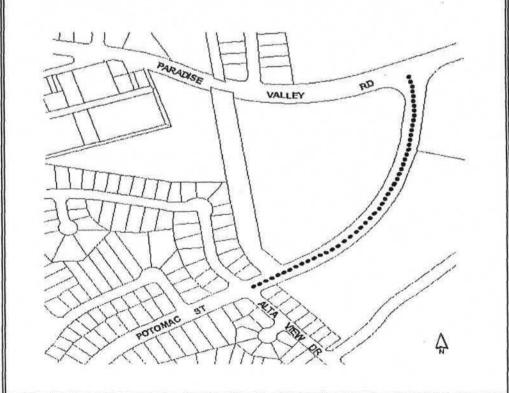
DEPARTMENT: TRANSPORTATION-STREETS

FUNDING: SOURCE EXP 600,000 UNIDENTIFIED	EN/ENGUM CON APPROP	FY 2003	FY 2004 FY	2005 FY 2006	FY 2007	FY 2008
C00 000						
600,000 TOTAL L=Land Acquisition	0 0 P=Preliminary Design	0 D=Design	0[C=Construction	0 R=Reimbursement	0] **F=Furnishings	

DESCRIPTION: THIS PROJECT WILL PROVIDE FOR THE IMPROVEMENT OF POTOMAC STREET TO A FOUR LANE COLLECTOR FROM ALTA VISTA DRIVE TO PARADISE VALLEY ROAD. IMPROVEMENTS CONSIST OF PAVEMENT, CURB, GUTTER AND SIDEWALKS ADJACENT TO CITY OWNED PARADISE HILLS PARK.

JUSTIFICATION: THIS PROJECT WILL IMPROVE TRAFFIC FLOW ON POTOMAC STREET, AND PROVIDE NECESSARY SIDEWALKS.

SCHEDULE: DESIGN AND CONSTRUCTION WILL BE SCHEDULED WHEN FUNDING IS IDENTIFIED.



CITY OF SAN DIEGO FACILITIES FINANCING PROGRAM

PROJECT: S/P-T10

COUNCIL DISTRICT: 4

COMMUNITY: SKYLINE/PARADISE HILLS

TITLE:

TRAFFIC SIGNAL INSTALLATION

DEPARTMENT: TRANSPORTATION-STREETS

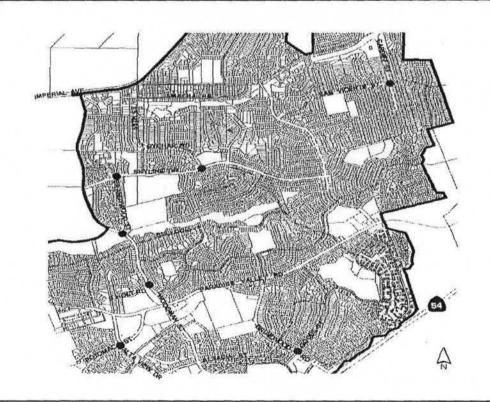
FUNDING: SOURCE 840,000 UNIDENTIFII 120,000 TRANSNET	ED	PPROP	003 FY 2004	PY 2005	Y 2006 FY	2007 FY	2008
960,000 TOTAL L=Land Acc	120,000 juisition ₽≒Preliminary	0	0 0 Design C=Construction	0 on R=Reimbursen	0 nent R=Furnis	0	0

<u>DESCRIPTION</u>: THIS PROJECT WILL PROVIDE FOR THE INSTALLATION OF TRAFFIC SIGNALS AT SELECTED LOCATIONS.

 ALTA VIEW DRIVE AND POTOMAC STREET 	\$140,000
2. BENJAMIN HOLT ROAD AND WOODMAN STREET	\$140,000
3. BRANDYWOOD STREET AND SKYLINE DRIVE	\$140,000
4. BRANDYWOOD STREET AND WOODMAN STREET	\$140,000
5. BRIARWOOD ROAD AND GOODE STREET	\$140,000
6. CARDIFF STREET AND SAN VICENTE STREET	\$140,000
7. SKYLINE DRIVE AND SYCHAR ROAD	\$120,000
(COMPLETED, FY 1996, CIP 68-010.0)	

JUSTIFICATION: THIS PROJECT WILL PROVIDE BETTER TRAFFIC FLOW AND SAFETY IN THE COMMUNITY.

SCHEDULE: DESIGN AND CONSTRUCTION WILL BE SCHEDULED WHEN FUNDING IS IDENTIFIED. #7 WAS COMPLETED IN FY 1996.



CITY OF SAN DIEGO FACILITIES FINANCING PROGRAM

PROJECT: S/P-T11

COUNCIL DISTRICT: 4

COMMUNITY: SKYLINE/PARADISE HILLS

TITLE:

TRAFFIC SIGNAL IMPROVEMENTS/UPGRADES

DEPARTMENT: TRANSPORTATION-STREETS

FUNDING SOURCE EX 115,000 UNIDENTIFIED	PEN/ENCUM CON A	VPPROP FY 200	S FY 2004	FY 2005	FY 2006 FY	2007 FY 2008
113,000 CINDLIVIII ILD						
		1	1 1			

<u>DESCRIPTION:</u> THIS PROJECT WILL PROVIDE FOR MINOR SIGNAL IMPROVEMENTS AT SELECTED LOCATIONS IN THE COMMUNITY. IMPROVEMENTS WILL INCLUDE ADA UPGRADES.

1. MEADOWBROOK DRIVE AND PARADISE VALLEY ROAD

\$20,000

2. PARADISE VALLEY ROAD AND POTOMAC STREET

\$20,000

3. BRIARWOOD ROAD AND PARADISE VALLEY ROAD

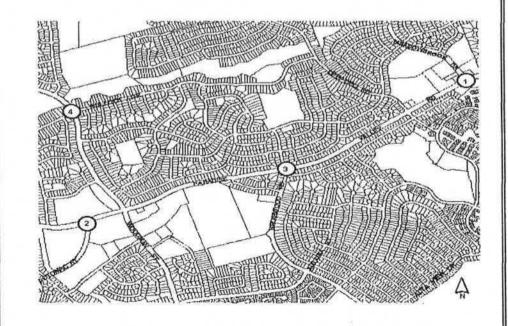
\$60,000

4. BULLOCK DRIVE AND WOODMAN STREET

\$15,000

JUSTIFICATION: THIS PROJECT WILL PROVIDE UPGRADES TO THE TRAFFIC SIGNALS IN THE COMMUNITY.

SCHEDULE: DESIGN AND CONSTRUCTION WILL BE SCHEDULED WHEN FUNDING IS IDENTIFIED.



CITY OF SAN DIEGO FACILITIES FINANCING PROGRAM

PROJECT: S/P-T12

COUNCIL DISTRICT: 4

COMMUNITY: SKYLINE/PARADISE HILLS

TITLE:

TRAFFIC SIGNAL INTERCONNECT--PARADISE VALLEY ROAD

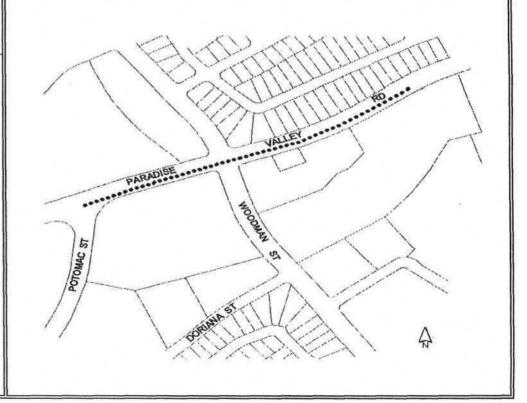
DEPARTMENT: TRANSPORTATION-STREETS

* FUNDING SOURCE EXPE	VENCUM CON	APPROP F	Y 2003 F	Y 2004 FY	2005 IF	Y 2006 FY	2007 FY	Y 2008
15,000 CHIDENTITED								
15,000 TOTAL								

<u>DESCRIPTION:</u> THIS PROJECT WILL PROVIDE FOR THE INSTALLATION OF A TRAFFIC SIGNAL INTERCONNECT SYSTEM ON PARADISE VALLEY ROAD FROM POTOMAC STREET TO THE WOODMAN VILLAGE DRIVEWAY.

JUSTIFICATION: THIS PROJECT WILL IMPROVE TRAFFIC FLOW ON PARADISE VALLEY ROAD.

SCHEDULE: DESIGN AND CONSTRUCTION WILL BE SCHEDULED WHEN FUNDING IS IDENTIFIED.



CITY OF SAN DIEGO FACILITIES FINANCING PROGRAM

PROJECT: S/P-T13

COUNCIL DISTRICT: 4

COMMUNITY: SKYLINE/PARADISE HILLS

TITLE:

STREETS, CURBS, GUTTERS AND STORM DRAINS

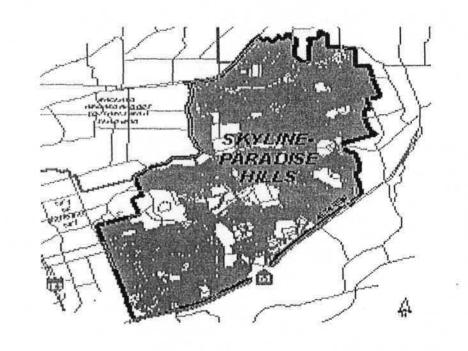
DEPARTMENT: TRANSPORTATION-STREETS

FUNDING:	SOURCE	EXPEN/ENCUM	CON APPROP	FY 2003	FY 2004	FY 2005	FY 2006	FY 2007	FY 2008
1,500,000	UNIDENTIFIED)						*	
							1	1	
				1					
								1	
1,500,000	TOTAL	0	0	0	0	0	0	0	0
	_ L≕Land Acqui	sition. P=Preli	minary Design	D=Design	C=Construction	n R=Reiml	oursement F	#Furnishings	

<u>DESCRIPTION:</u> THIS PROJECT WILL PROVIDE FOR THE INSTALLATION, AND UPGRADING OF PAVEMENT, CURBS, GUTTERS, SIDEWALKS AND STORM DRAINS AT VARIOUS LOCATIONS.

JUSTIFICATION; THIS PROJECT WILL REDUCE FLOODING AND IMPROVE PEDESTRIAN ACCESS THROUGHOUT THE COMMUNITY.

SCHEDULE: DESIGN AND CONSTRUCTION WILL BE SCHEDULED WHEN FUNDING IS IDENTIFIED,



CITY OF SAN DIEGO FACILITIES FINANCING PROGRAM

PROJECT: S/P-T14

COUNCIL DISTRICT: 4

TITLE:

ARCHITECTURAL BARRIER REMOVAL

DEPARTMENT: TRANSPORTATION-STREETS

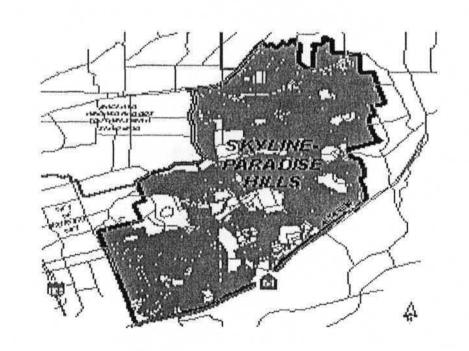
COMMUNITY: SKYLINE/PARADISE HILLS

FUNDING:	SOURCE	EXPEN/ENCUM	CON APPROP	FY 2003	FY 2004	FY 2005	FY 2006	FY 2007	FY 2008
690,00	00 UNIDENTIFI	ED							
					1				1
									ļ
				1					
				1					
690,0	00 TOTAL	0	o	0	0	0	0	0	0
	L=Land Ac	quisition P=Prel	iminary Design	D=Design #	C=Construct	ion R=Reim	bursement	7#Furnishings	

DESCRIPTION: THIS PROJECT WILL PROVIDE FOR THE INSTALLATION OF CURB (PEDESTRIAN) RAMPS AT VARIOUS LOCATIONS.

JUSTIFICATION: PERSONS WITH DISABILITIES AND MANY SENIOR CITIZENS FIND THEIR MOBILITY RESTRICTED BY CURBS WHICH THEY FIND DIFFICULT OR IMPOSSIBLE TO NEGOTIATE. THIS PROJECT WILL ELIMINATE BARRIERS AT INTERSECTIONS THROUGHOUT THE COMMUNITY.

SCHEDULE: CONSTRUCTION WILL BE SCHEDULED AS FUNDING IS IDENTIFIED.



w

CITY OF SAN DIEGO FACILITIES FINANCING PROGRAM

PROJECT: S/P-T15

COUNCIL DISTRICT: 4

COMMUNITY: SKYLINE/PARADISE HILLS

TITLE:

PARADISE HILLS REVITALIZATION

DEPARTMENT: COMMUNITY AND ECONOMIC DEVELOPMENT

RUNDING:	SOURCE	EXPENSENCUM CO	N APPROP	FY 2003	FY/2004	FY 2005	FY 2006	FY 2007	FY 2008
17,108	CDBG	17,108							
55,375	OLDCOM	1,870	53,505			1	1		1
284,001	STATE PD	1	284,000						
237,516 1	UNIDENTIFIED)							
					1	1		1	
			1					1	
12277122	and the same of						(2)		
594,000	TOTAL	18,979	337,505	0	0	0[0	0	0
	L-Land Acqui	isition P=Prelimi	nary Design	D=Design##	C=Construction	m R=Reimb	oursement F	=Furnishings	14年中25年

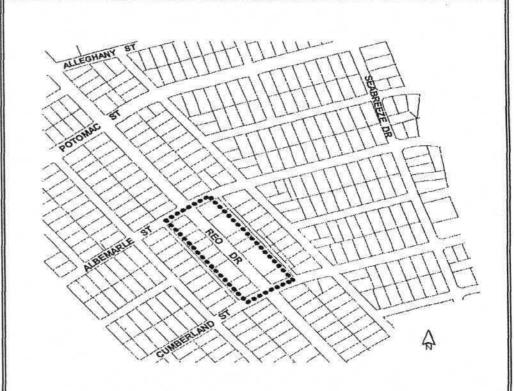
<u>DESCRIPTION:</u> THIS PROJECT PROVIDES FOR A VISION AND IMPLEMENTATION STRATEGY FOR REHABILITATING AN OLDER COMMERCIAL STRIP DEVELOPMENT ON REO DRIVE IN PARADISE HILLS.

JUSTIFICATION: REVITALIZATION OF THIS STRIP WILL ENCOURAGE COMMERCIAL OPPORTUNITIES IN THIS UNDERSERVED COMMUNITY.

SCHEDULE: DESIGN BEGAN IN FISCAL YEAR 2002 AND WILL CONTINUE IN FISCAL YEAR 2003. CONSTRUCTION IS SCHEDULED TO BEGIN IN FISCAL YEAR 2003 CONTINGENT ON AVAILABILITY OF FUNDING.

CIP NO:

39-233.0



Ų.

CITY OF SAN DIEGO FACILITIES FINANCING PROGRAM

PROJECT: S/P-P1

COUNCIL DISTRICT: 4

COMMUNITY: SKYLINE/PARADISE HILLS

TITLE:

PARADISE HILLS COMMUNITY PARK--PHASE III

DEPARTMENT: PARK AND RECREATION

FUNDING	SOURCE	EXPEN/ENCUM CO	N APPROP	FY 2005	FY 2004	FY 2005	FY 2006	FY 2007	FY 2008
14,775	CITYGF	1,313	13,462						
52,392	DEV PH	52,392		(
16,800	PRKFEE DD	8,495	8,305						
278,250	STATE DF		278,250						
14,775	STATE PF	14,775							
1,981,500	UNIDENTIFIED		Î	1,981,500					
2,358,492	TOTAL	76,975	300,017	1,981,500	. 0	0	0	0	

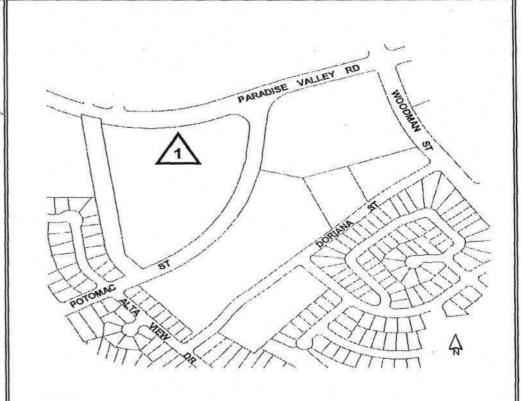
DESCRIPTION: THIS PROJECT PROVIDES FOR IMPROVEMENTS TO THE LOWER PART OF PARADISE HILLS COMMUNITY PARK. THE PROJECT WILL PROVIDE FILL TO COVER THE OLD CLOSED LANDFILL AREA AND CONSTRUCT PARK IMPROVEMENTS ON THE FILL. THE FIRST PHASE OF THIS PROJECT WILL INCLUDE AN ENVIRONMENTAL IMPACT REPORT FOR THE PROPOSED PARK PLAN AND PROCUREMENT OF FILL MATERIAL. IN THE INTERIM, DECOMPOSED GRANITE HAS BEEN SPREAD ACROSS THE LOWER PART OF THE PARK, AND A STORM DRAIN WAS INSTALLED.

JUSTIFICATION: THIS PROJECT WILL PROVIDE NEEDED POPULATION BASED PARK FACILITIES IN THE COMMUNITY.

SCHEDULE: DESIGN AND INITIAL CONSTRUCTION ARE SCHEDULED IN FISCAL YEAR 2002 USING CONTINUING APPROPRIATIONS. FURTHER CONSTRUCTION WILL BE SCHEDULED AS FUNDING BECOMES AVAILABLE.

CIP NO:

29-432.0



w

CITY OF SAN DIEGO FACILITIES FINANCING PROGRAM

PROJECT: S/P-P2

COUNCIL DISTRICT: 4

COMMUNITY: SKYLINE/PARADISE HILLS

TITLE:

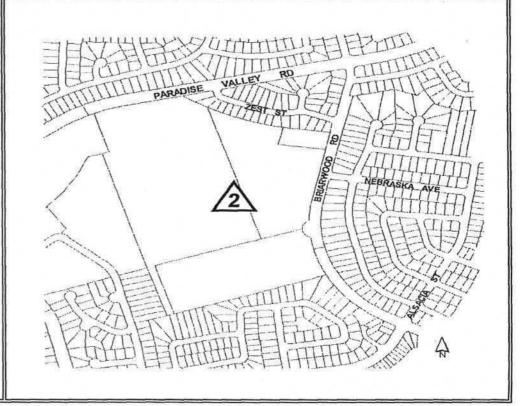
SWIMMING POOL--DESIGN AND CONSTRUCTION

DEPARTMENT: PARK AND RECREATION

FUNDING SOURCE EXE 4,400,000 UNIDENTIFIED	PEN/ENGUM CON	APPROP	Y 2003	Y 2004 FY	(2005 F	Y-2006 FY	7 2007 F)	Y 2008
4,400,000 TOTAL	0	0	0	0	0	0	0	

DESCRIPTION: THIS PROJECT WILL PROVIDE FOR THE DESIGN AND CONSTRUCTION OF A SWIMMING POOL. A JOINT USE OF THE BELL MIDDLE SCHOOL SITE MAY BE CONSIDERED.

JUSTIFICATION: THE FACILITY IS NEEDED TO PROVIDE THIS COMMUNITY WITH THE REQUIRED FACILITIES NEEDED TO SATISFY THE RECREATION ELEMENT OF THE PROGRESS GUIDE AND GENERAL PLAN.



Ç

CITY OF SAN DIEGO FACILITIES FINANCING PROGRAM

PROJECT: S/P-P3

COUNCIL DISTRICT: 4

COMMUNITY: SKYLINE/PARADISE HILLS

TITLE:

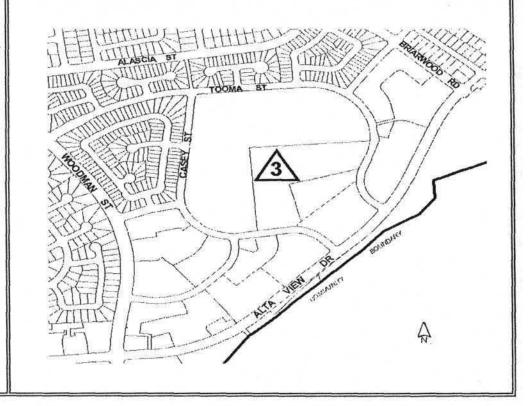
BAY TERRACES COMMUNITY PARK

DEPARTMENT: PARK AND RECREATION

FUNDING: SOURCE EXPENA 6,200,000 UNIDENTIFIED	ENCUMICON	APPROP	Y 2003 R	Y 2004 FY	(2005) F	Y 2006 FY	2007 FY	2008
			1				380	
				*				
6,200,000 TOTAL	0	0	0	0	0	0	0	

DESCRIPTION: THIS PROJECT WILL PROVIDE FOR THE ACQUISITION, DESIGN AND CONSTRUCTION OF EIGHT (8) ADDITIONAL ACRES ADJACENT TO THE EXISTING UNDERSIZED BAY TERRACES COMMUNITY PARK.

JUSTIFICATION: THIS PROJECT WILL PROVIDE NEEDED POPULATION BASED PARK FACILITIES IN THE COMMUNITY.



CITY OF SAN DIEGO FACILITIES FINANCING PROGRAM

PROJECT: S/P-P4

COUNCIL DISTRICT: 4

COMMUNITY: SKYLINE/PARADISE HILLS

TITLE:

JOINT-USE FACILITIES--DESIGN AND CONSTRUCTION

DEPARTMENT: PARK AND RECREATION

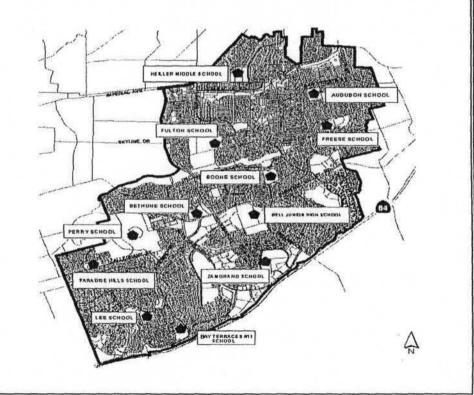
	SOURCE E.	XPEN/ENCUM CON	APPROP	FY 2003	FY 2004 F	Y 2005 F	Y 2006	Y 2007 F	Y 2008
			1						
8,250,000	TOTAL L=Land Acquisiti	0 on	0 v Design	0 D≓Design	0 Construction	0 R≑Reimburser	0 nent F=Furn	0 lishings	0

DESCRIPTION: THIS PROJECT WILL PROVIDE FOR THE DESIGN AND CONSTRUCTION OF JOINT-USE FACILITIES, UP TO 33 ACRES, WITHIN THE SKYLINE-PARADISE HILLS COMMUNITY PLANNING AREA TO ASSIST IN MEETING POPULATION BASED PARK STANDARDS. THE FOLLOWING SCHOOLS AND ACREAGE SHOULD BE CONSIDERED.

1. AUDUBON ELEMENTARY SCHOOL	4 ACRES
2. BAY TERRACES #11 ELEMENTARY SITE	5 ACRES
3. FULTON ELEMENTARY SCHOOL	2 ACRES
4. BELL MIDDLE SCHOOL	4 ACRES
5. BETHUNE ELEMENTARY SCHOOL	2 ACRES
6. BOONE ELEMENTARY SCHOOL	2 ACRES
7. FREESE ELEMENTARY SCHOOL	2 ACRES
8. KEILLER MIDDLE SCHOOL	3 ACRES
9. LEE ELEMENTARY SCHOOL	3 ACRES
10.PARADISE HILLS ELEMENTARY SCHOOL	2 ACRES
11.PERRY ELEMENTARY SCHOOL	2 ACRES
12.ZAMORANO ELEMENTARY SCHOOL	2 ACRES

JUSTIFICATION: THIS PROJECT WILL PROVIDE NEEDED POPULATION BASED PARK FACILITIES IN THE COMMUNITY.

SCHEDULE: PROJECTS WILL BE SCHEDULED AS FUNDING ALLOWS.



CITY OF SAN DIEGO FACILITIES FINANCING PROGRAM

PROJECT: S/P-P5

COUNCIL DISTRICT: 4

COMMUNITY: SKYLINE/PARADISE HILLS

TITLE:

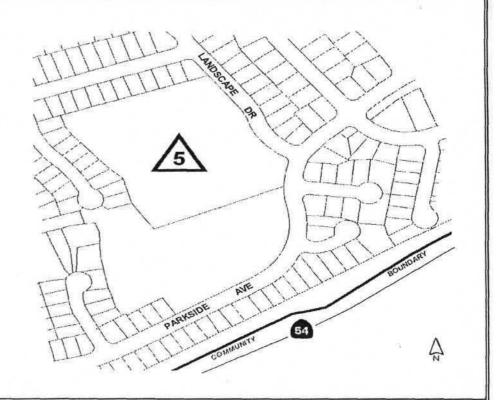
BAY TERRACES #11 ELEMENTARY SCHOOL SITE

DEPARTMENT: PARK AND RECREATION

FUNDING SOURCE EXPI	en/engum con	APPROP	FY 2003	Y 2004 FY	2005 FY	2006 FY	2007	7 2008
3,950,000 TOTAL L=Land Acquisition	0 P≠Prelimina	0	0 D≅Design C	0 Construction	0 R≒Reimbursem	0 ent F≡Furnis	o	0

DESCRIPTION: THIS PROJECT WILL PROVIDE FOR THE ACQUISITION, DESIGN AND CONSTRUCTION OF THE FIVE (5) ACRE BAY TERRACE #11 ELEMENTARY SCHOOL SITE, WHEN IT HAS BEEN DECLARED SURPLUS PROPERTY BY THE SCHOOL DISTRICT.

JUSTIFICATION: THIS PROJECT WILL PROVIDE NEEDED POPULATION BASED PARK FACILITIES IN THE COMMUNITY.



CITY OF SAN DIEGO FACILITIES FINANCING PROGRAM

PROJECT: S/P-P6

COUNCIL DISTRICT: 4

COMMUNITY: SKYLINE/PARADISE HILLS

TITLE:

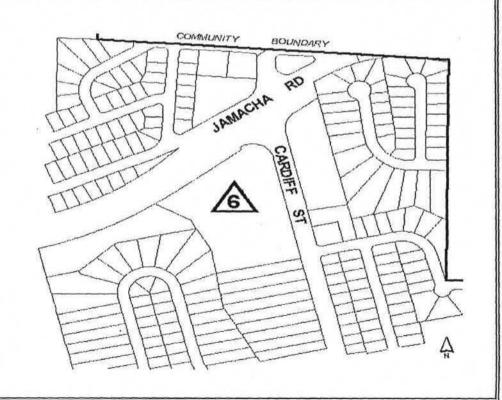
CARDIFF MINI-PARK

DEPARTMENT: PARK AND RECREATION

FUNDING SOURCE EXPEN/ENCUM	CON APPROP	2003 FY 2004	FY 2005	6 FY 2007	FY 2008
775,000 UNIDENTIFIED			ì		
			1		
			1		
775,000 TOTAL 0	o	0 0	0	0 0	0
L=Land Acquisition P=Preli	minary Design D=	Design C=Construction	R=Reimbursement	F=Furnishings	

<u>DESCRIPTION:</u> THIS PROJECT WILL PROVIDE FOR THE ACQUISITION, DESIGN AND CONSTRUCTION OF A ONE (1) ACRE MINI-PARK AT THE SOUTHWEST CORNER OF THE INTERSECTION OF CARDIFF STREET AND JAMACHA ROAD.

JUSTIFICATION: THIS PROJECT WILL PROVIDE NEEDED POPULATION BASED PARK FACILITIES IN THE COMMUNITY.



CITY OF SAN DIEGO FACILITIES FINANCING PROGRAM

PROJECT: S/P-P7

COUNCIL DISTRICT: 4

COMMUNITY: SKYLINE/PARADISE HILLS

TITLE:

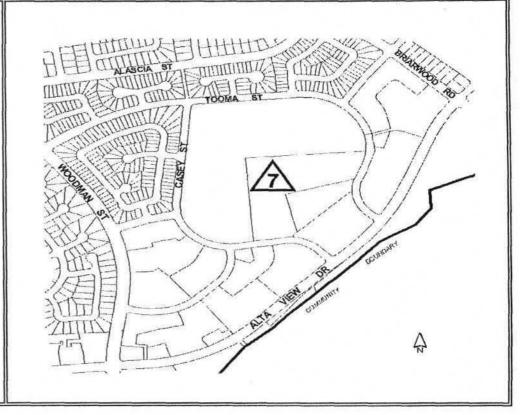
BAY TERRACES COMMUNITY PARK--RECREATION BUILDING

DEPARTMENT: PARK AND RECREATION

FUNDING: SOURCE EXPENSE 5,000,000 UNIDENTIFIED	NCUM CON A	APPROP F	Y 2003 F	Y 2004	FY 2005	Y 2006 FY	2007 F	Y 2008
5,000,000 ONIDENTI IED								
		-						
5,000,000 TOTAL	0	0	0	0	0	0	0	

<u>DESCRIPTION:</u> THIS PROJECT WILL PROVIDE FOR THE DESIGN AND CONSTRUCTION OF A 25,000 SQUARE FOOT RECREATION CENTER AT THE ENLARGED BAY TERRACES COMMUNITY PARK.

JUSTIFICATION: THIS PROJECT WILL PROVIDE NEEDED POPULATION BASED PARK FACILITIES IN THE COMMUNITY.



CITY OF SAN DIEGO FACILITIES FINANCING PROGRAM

PROJECT: S/P-P8

COUNCIL DISTRICT: 4

COMMUNITY: SKYLINE/PARADISE HILLS

TITLE:

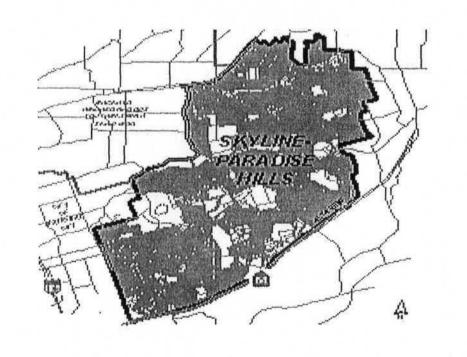
COMMUNITY, NEIGHBORHOOD, MINI-PARK---ACQUISITION

DEPARTMENT: PARK AND RECREATION

FUNDING:	SOURCE	EXPEN/ENCUM	CON APPROP	FY 2003	FY 2004	FY 2005	FY 2006	FY 2007	FY 2008
41,850,000	UNIDENTIFIED								
			1	1	1				
					İ				
		Ì					1		
				1	- 1				
41,850,000	TOTAL	0	0	0	0	0	0	0	0
	L=Land Acqui	sition P=Pref	minary Design	D=Design	C=Construction	n R=Rein	bursement	=Furnishings	Participation of

<u>DESCRIPTION:</u> THIS PROJECT WILL PROVIDE FOR THE ACQUISITION, DESIGN AND CONSTRUCTION OF FIFTY FOUR (54) ACRES OF PARKS THROUGHOUT THE COMMUNITY TO MEET THE POPULATION BASED PARK STANDARDS.

JUSTIFICATION: THE COMMUNITY IS DEFICIENT IN POPULATION BASED PARK ACREAGE, THIS PROJECT WILL PROVIDE NEEDED POPULATION BASED PARKS IN THE COMMUNITY.



CITY OF SAN DIEGO FACILITIES FINANCING PROGRAM

PROJECT: S/P-P9

COUNCIL DISTRICT: 4

COMMUNITY: SKYLINE/PARADISE HILLS

TITLE:

ZAMORANO ELEMENTARY/BAY TERRACES COMMUNITY CENTER

DEPARTMENT: PARK AND RECREATION

965,000 STATE DF 1,035,000 UNIDENTIFIED 193,000 1,035,000	FY 2008
1,035,000 UNIDENTIFIED 1,035,000	
	2
2,000,000 TOTAL 0 193,000 1,807,000 0 0 0	0

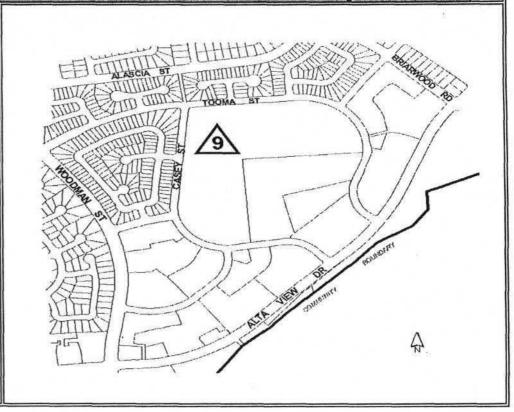
DESCRIPTION: THIS PROJECT PROVIDES FOR THE TURFING OF APPROXIMATELY SIX (6) ACRES OF EXISTING DECOMPOSED GRANITE PLAY FIELDS TO MEET THE SCHOOL AND COMMUNITIES ATHLETIC AND RECREATIONAL NEEDS. A 3,000 SQUARE FOOT COMMUNITY/SENIOR CENTER AND RELATED PARKING IS PROPOSED FOR THE NEIGHBORHOOD SITE.

JUSTIFICATION: THIS PROJECT WILL CONTRIBUTE TO SATISFYING THE POPULATION BASED PARK ACREAGE REQUIREMENTS SET FORTH IN THE CITY'S GENERAL PLAN AND PROGRESS GUIDE.

SCHEDULE: DESIGN IS SCHEDULED IN FISCAL YEAR 2002. PHASE I CONSTRUCTION IS SCHEDULED IN FISCAL YEAR 2003. SUBSEQUENT PHASES WILL BE SCHEDULED AS FUNDS BECOME IDENTIFIED.

CIP NO:

29-665.0



CITY OF SAN DIEGO FACILITIES FINANCING PROGRAM

PROJECT: S/P-P10

COUNCIL DISTRICT: 4

COMMUNITY: SKYLINE/PARADISE HILLS

TITLE:

ADA REQUIREMENTS

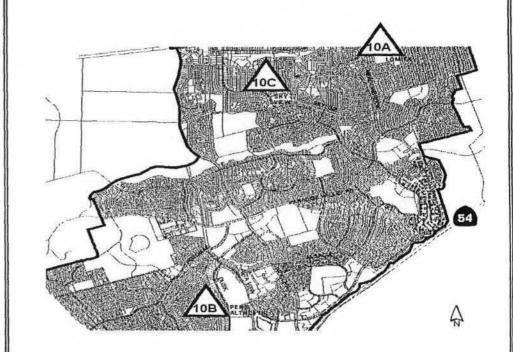
DEPARTMENT: PARK AND RECREATION

FUNDING: SOURCE EXPENDED 450,000 UNIDENTIFIED	ENCUM CON APPRO	P: FY 2003	FY 2004	FY 2005	Y 2006 F	Y 2007 FY 200	08
isvieur dinishinings							1
			14				
							1
450,000 TOTAL	o	0 0	0	0	0	0	0
L=Land Acquisition	P=Preliminary Design	n D≕Design .	C=Constructio	n R=Reimburse	ment F=Furn	nishings	

<u>DESCRIPTION:</u> THIS PROJECT WILL EXPAND THE USE OF EXISTING PARKS IN THE COMMUNITY BY UPGRADING TO ADA STANDARDS. PARKS THAT MAY BE UPGRADED INCLUDE:

- A. LOMITA NEIGHBORHOOD PARK
- B. PENN ATHLETIC AREA
- C. SKYVIEW NEIGHBORHOOD PARK

JUSTIFICATION: THIS PROJECT WILL SATISFY A LONG-STANDING NEED WITHIN THE COMMUNITY TO BRING LOTS INTO CONFORMANCE WITH ADA REGULATIONS, AND ENHANCE THE AVAILABILITY OF TOT LOTS TO A WIDER POPULATION.



CITY OF SAN DIEGO FACILITIES FINANCING PROGRAM

PROJECT: S/P-P11

COUNCIL DISTRICT: 4

COMMUNITY: SKYLINE/PARADISE HILLS

TITLE:

PARADISE HILLS COMMUNITY PARK--SKATEBOARD PARK

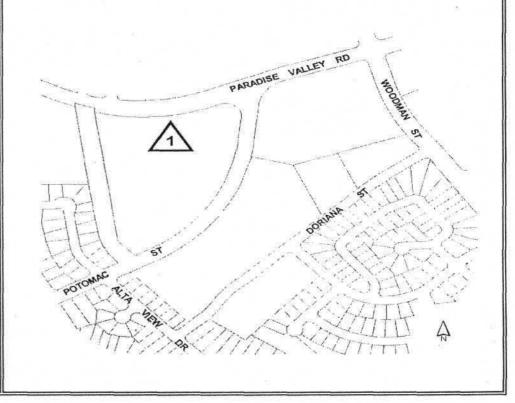
DEPARTMENT: PARK AND RECREATION

FUNDING: SOURCE	EXPEN/ENCUM CON APPROP	FY 2003	FY 2004	FY 2005	FY 2006 FY	2007 FY	2008
32,000 STATE GRANT		32,000					
248,000 STATE GRANT		248,000	ì	1	1	1	
				36		1	
				1			
280,000 TOTAL	0 0	280,000	o	o	o	0	j
L=Land Acqui	sition P=Preliminary Design	D=Design	C=Construction	R=Reimburs	ement F=Furnis	hings	STATE STATE

<u>DESCRIPTION:</u> THIS PROJECT WILL PROVIDE FOR THE DESIGN AND CONSTRUCTION OF A SKATEBOARD PARK ON THE LOWER FIELD OF THE PARADISE HILLS COMMUNITY PARK.

JUSTIFICATION: STATE GRANT FUNDING HAS BEEN RECEIVED IN THE AMOUNT OF \$32,000 AND AN ADDITIONAL \$248,000 IN STATE FUNDS HAVE BEEN IDENTIFIED BUT ARE PRESENTLY ON HOLD. THIS PROJECT WILL PROVIDE ADDITIONAL RECREATIONAL FACILITIES IN A COMMUNITY THAT IS CURRENTLY UNDER STANDARDS.

SCHEDULE: THIS PROJECT IS SCHEDULED FOR DESIGN AND CONSTRUCTION IN 2003. FUNDING FOR THE DESIGN IS AVAILABLE WITH CONSTRUCTION SCHEDULED UPON RELEASE OF THE FUNDS BY THE STATE.



CITY OF SAN DIEGO FACILITIES FINANCING PROGRAM

PROJECT: S/P-P12

COUNCIL DISTRICT: 4

COMMUNITY: SKYLINE/PARADISE HILLS

TITLE:

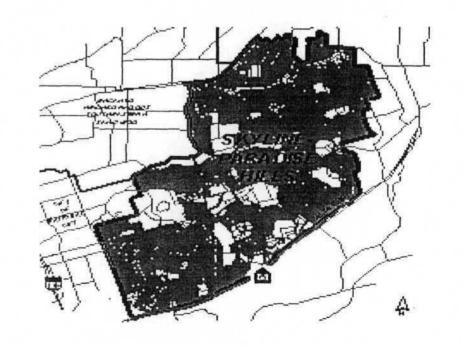
PARK COMFORT STATIONS

DEPARTMENT: PARK AND RECREATION

FUN	IDING:	SOURCE	EXPEN/ENCUM C	CON APPROP	FY 2003	FY 2004	FY 2005	FY 2006	FY 2007	FY 2008
	750,000 t	JNIDENTIFIEI)							
			1			E .				
					Į.					
							1			
	750,000	TOTAL	0	0	0	0	0	0)	0	0
1935		L=Land Acqu	isition P=Prelin	ninary Design	D=Design	C=Constructi	on R=Reim	bursement F	=Furnishings	

<u>DESCRIPTION:</u> THIS PROJECT WILL PROVIDE RESTROOMS FOR PARKS IN THE COMMUNITY. SEVERAL PARKS WILL BE CONSIDERED, INCLUDING BUT NOT LIMITED TO, KEILLER PARK, LOMITA PARK, AND AUDUBON PARK.

JUSTIFICATION: RESTROOM FACILITIES ARE NEEDED IN ALL PARKS, THIS PROJECT WILL PROVIDE NEEDED FACILITIES.



CITY OF SAN DIEGO FACILITIES FINANCING PROGRAM

PROJECT: S/P-L1

COUNCIL DISTRICT: 4

TITLE:

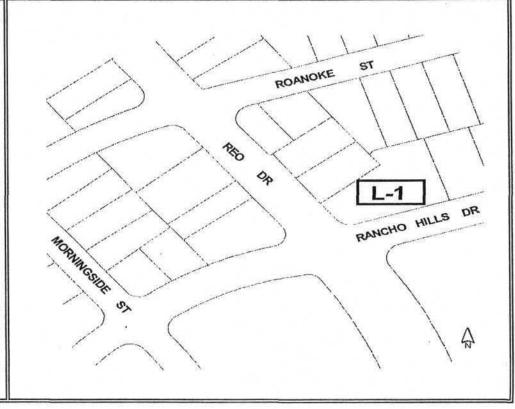
PARADISE HILLS BRANCH LIBRARY

DEPARTMENT: LIBRARY

COMMUNITY: SKYLINE/PARADISE HILLS

<u>DESCRIPTION:</u> THIS PROJECT WILL PROVIDE FOR A NEW 15,000 SQUARE FOOT LIBRARY IN THE COMMUNITY.

JUSTIFICATION: THE EXISTING LIBRARY IS TOO SMALL FOR THE COMMUNITY AND DOESN'T PROVIDE THE NECESSARY MEETING ROOM SPACE OR COMPUTER SERVICES.



CITY OF SAN DIEGO FACILITIES FINANCING PROGRAM

PROJECT: S/P-L2

COUNCIL DISTRICT: 4

COMMUNITY: SKYLINE/PARADISE HILLS

TITLE:

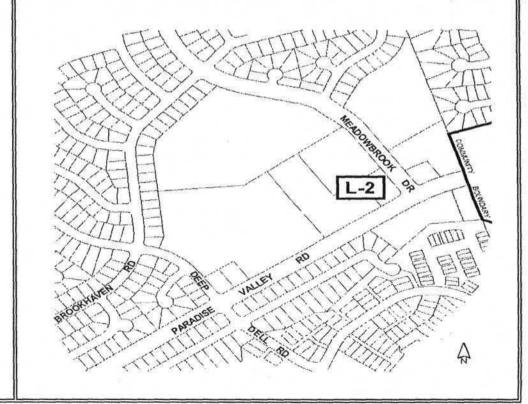
SKYLINE HILLS BRANCH LIBRARY

DEPARTMENT: LIBRARY

FUNDING: SOURCE EXPEN 10,275,000 UNIDENTIFIED	ENCUM CON	APPROP F	Y 2003	Y 2004 F)	(2005 FY	72006 FY	2007 FY	2008
						s.		
							1	
10,275,000 TOTAL	o	o	o	o	0	0	o	,

<u>DESCRIPTION:</u> THIS PROJECT WOULD PROVIDE FOR A NEW 25,000 SQUARE FOOT LIBRARY IN THE COMMUNITY.

JUSTIFICATION: THE EXISTING LIBRARY IS TOO SMALL FOR THE COMMUNITY AND DOESN'T PROVIDE THE NECESSARY MEETING ROOM SPACE OR COMPUTER SERVICES.



CITY OF SAN DIEGO FACILITIES FINANCING PROGRAM

PROJECT: S/P-F1

COUNCIL DISTRICT: 4

COMMUNITY: SKYLINE/PARADISE HILLS

TITLE:

FIRE STATION #32

DEPARTMENT: FIRE

FUNDING	AND DESCRIPTION OF THE PROPERTY OF THE PROPERT	PEN/ENCUM CO		FY 2003	FY 2004	JFY-2005	TY 2006	FY 2007	FY 2008
2,446,278	REVBND FR		392,665	206,131	54,082	1,613,075	176,798	3,527	
2,446,278	TOTAL	0	392,665	206,131	54,082	1,613,075	176,798	3,527	0
《杂世纪》的"欧洲和美国	L-Land Acquisition	on P=Prelimir	ary Design	D=Design	C=Construction	R Reimbu	Isement F=I	turnishings 5 de VII	

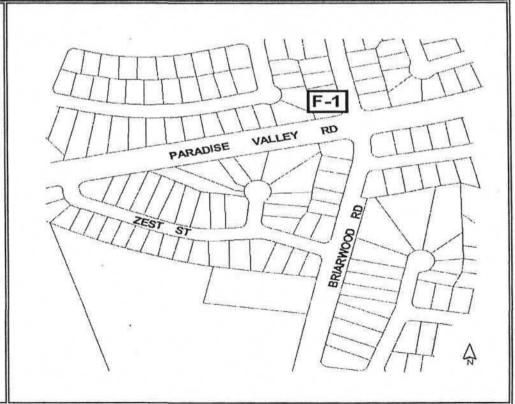
DESCRIPTION: THIS FIRE STATION, LOCATED AT 484 BRIARWOOD ROAD, WILL BE RELOCATED TO AN AREA NORTH OF THE PRESENT SITE TO SERVE THE GROWING COMMUNITY AND TO ACCOMMODATE SIX TO EIGHT PERSONS AND THREE BAYS FOR FIRE APPARATUS. THIS STATION WILL BE CONSTRUCTED IN CONJUNCTION WITH THE CONSTRUCTION OF FIRE STATION #54 IN PARADISE HILLS.

JUSTIFICATION: THIS 39 YEAR OLD FIRE STATION IS TOO SMALL TO ACCOMMODATE THE INCREASED STAFFING LEVELS NEEDED FOR THE GROWING COMMUNITY.

SCHEDULE: LAND ACQUISITION IS SCHEDULED TO BEGIN IN FISCAL YEAR 2003, DESIGN TO BEGIN IN FISCAL YEAR 2003. CONSTRUCTION IS SCHEDULED TO BEGIN IN FISCAL YEAR 2004, AND COMPLETION OF THE PROJECT IS ESTIMATED IN FISCAL YEAR 2005.

CIP NO:

33-089.0



CITY OF SAN DIEGO FACILITIES FINANCING PROGRAM

PROJECT: S/P-F2

COUNCIL DISTRICT: 4

COMMUNITY: SKYLINE/PARADISE HILLS

TITLE:

FIRE STATION #54

DEPARTMENT: FIRE

FUNDING	SOURCE EXPE	NENGUM CON	APPROP	FY 2003	FY 2004	1 TY 2005	FY 2006	FY 2007	FY 2008
2,358,549	REVBND FR		392,665	206,131	57,136	1,680,132	22,485		
			1	1					
		- Y		ľ	5				
			1	ł	*				
			1						
2,358,549	TOTAL	0	392,665	206,131	57,136	1,680,132	22,485	0	0
2000年120日120日	Land Acquisition	P=Prelimina	ry Design	D=Design	(C#Constructi	ion R Reim	Bursement I	Furnishings	至是有限的数据。

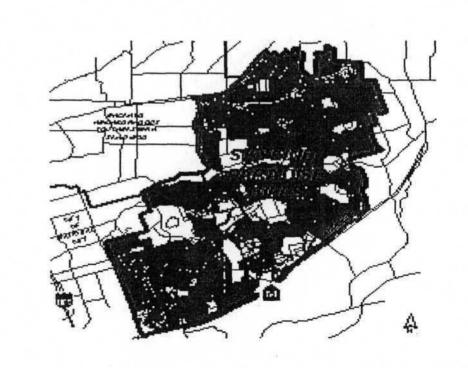
DESCRIPTION: THIS PROJECT WOULD PROVIDE A NEW STATION IN THE PARADISE HILLS AREA TO SERVE THE PARADISE HILLS/SOUTH BAY TERRACE AREA OF SAN DIEGO. THIS STATION WILL BE CONSTRUCTED IN CONJUNCTION WITH THE RELOCATION OF FIRE STATION #32, SKYLINE/PARADISE HILLS.

JUSTIFICATION: THIS STATION WILL SERVE THE GROWING COMMUNITY AND DECREASE RESPONSE TIMES IN THE AREA.

SCHEDULE: LAND ACQUISITION IS SCHEDULED TO BEGIN IN FISCAL YEAR 2003, DESIGN TO BEGIN IN FISCAL YEAR 2003. CONSTRUCTION IS SCHEDULED TO BEGIN IN FISCAL YEAR 2004, AND COMPLETION OF THE PROJECT IN ESTIMATED IN FISCAL YEAR 2005.

CIP NO:

33-091.0



Development Impact Fee Schedule

The resulting impact fees for the Skyline/Paradise Hills community planning area are as follows:

I	RESIDEN	TIAL PR	COMMERCIAL/	INDUSTRIAL		
Transportation	ortation Park & Library Fire Total per Residential Unit				Transportation	Fire
	\$ Per	Residential	Unit		\$/Trip	\$/1000 sq. ft. of Gross Building Area (GBA)
\$861	\$3,701	\$840	\$230	\$5,632	\$123	\$230