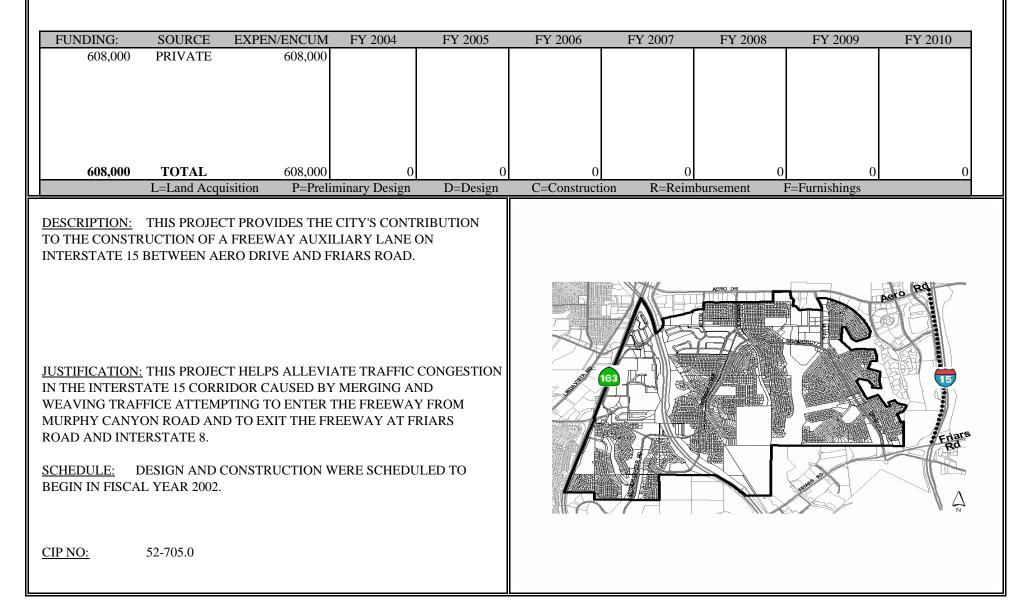
PROJECT: T1 COUNCIL DISTRICT: 6 COMMUNITY: SERRA MESA

TITLE: INTERSTATE 15 AUXILIARY LANE-AERO DR. TO FRIARS RD.



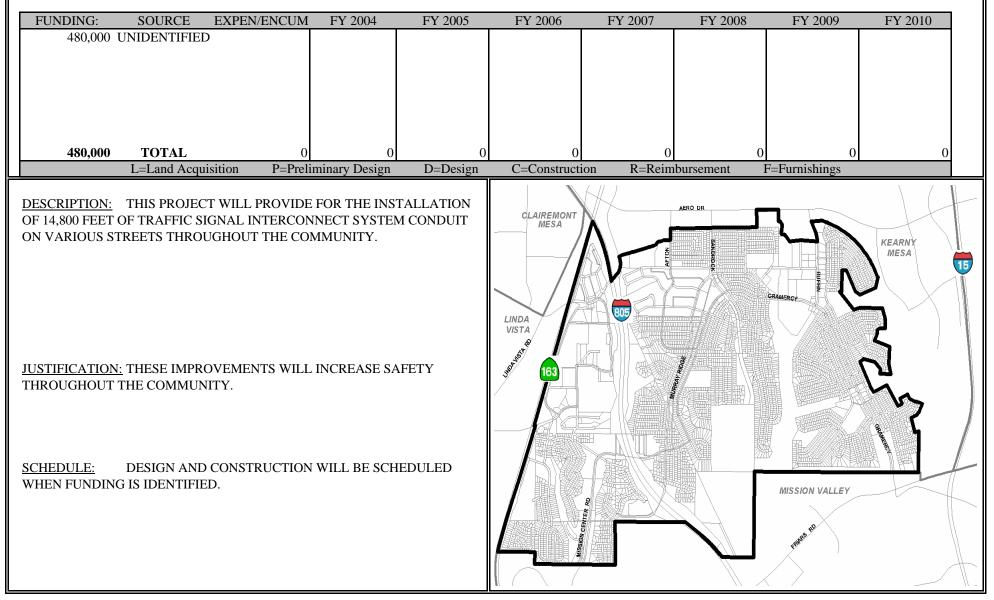
PROJECT: T2 COUNCIL DISTRICT: 6 COMMUNITY: SERRA MESA

TITLE: TRAFFIC SIGNAL INSTALLATION

FUNDING:		KPEN/ENCUM	FY 2004	FY 2005	FY 2006	FY 2007	FY 2008	FY 2009	FY 2010
,	UNIDENTIFIED								
31,800	DIF CREDITS								
591,800	TOTAL	0	0	0	0	0	0	0	0
		on P=Prelim	inary Design	D=Design	C=Constructi	on R=Rein	bursement	F=Furnishings	

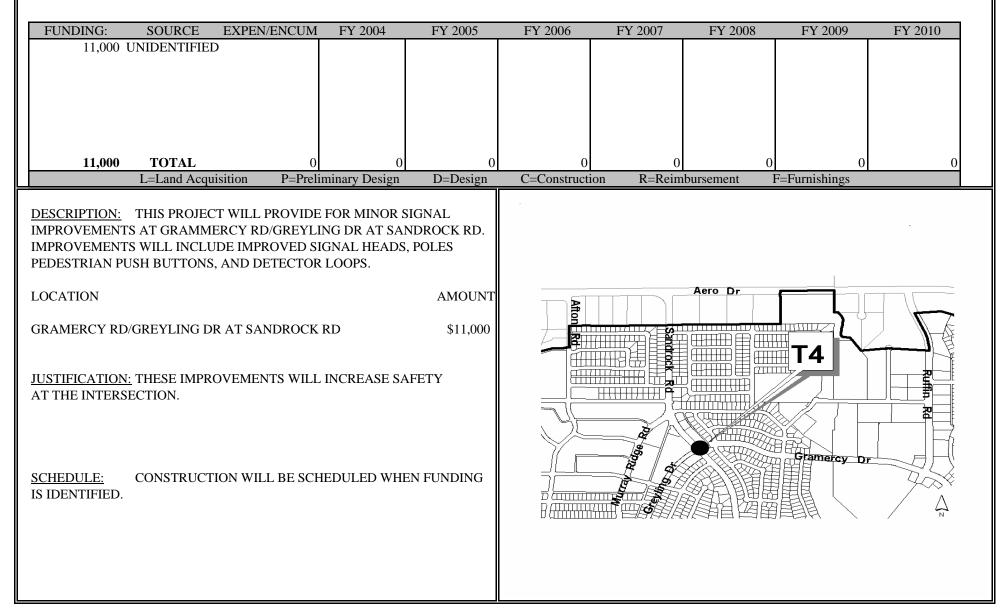
PROJECT: T3 COUNCIL DISTRICT: 6 COMMUNITY: SERRA MESA

TITLE: TRAFFIC SIGNAL INTERCONNECT



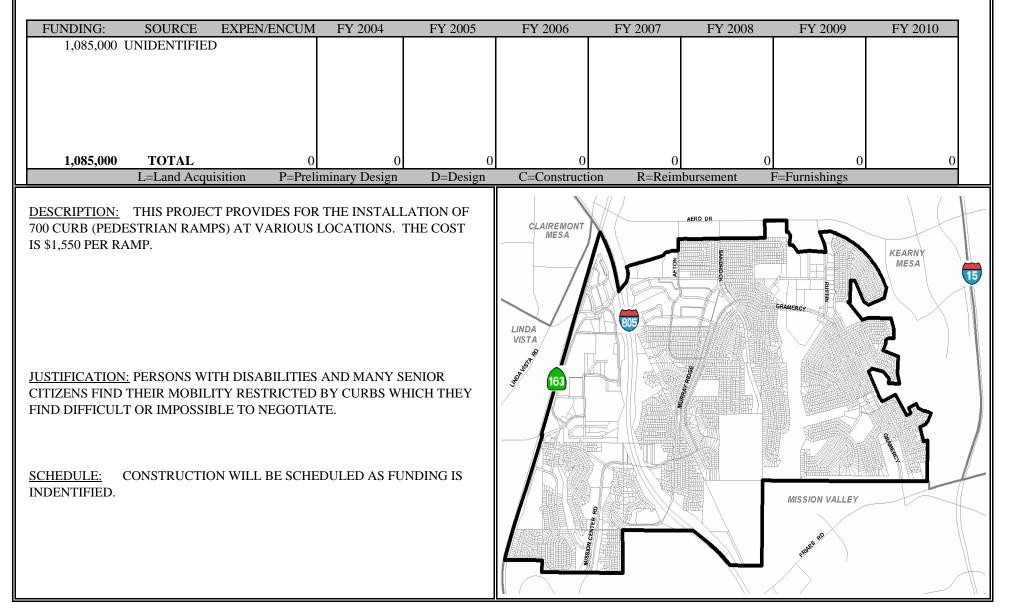
PROJECT: T4 COUNCIL DISTRICT: 6 COMMUNITY: SERRA MESA

TITLE: TRAFFIC SIGNAL IMPROVEMENTS



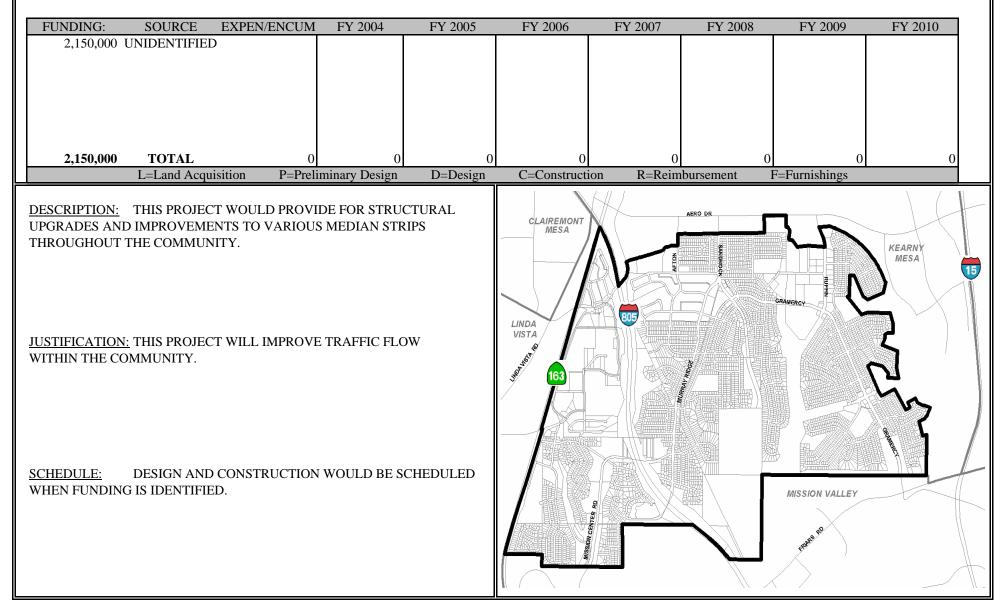
PROJECT: T5 COUNCIL DISTRICT: 6 COMMUNITY: SERRA MESA

TITLE: ARCHITECTURAL BARRIER REMOVAL



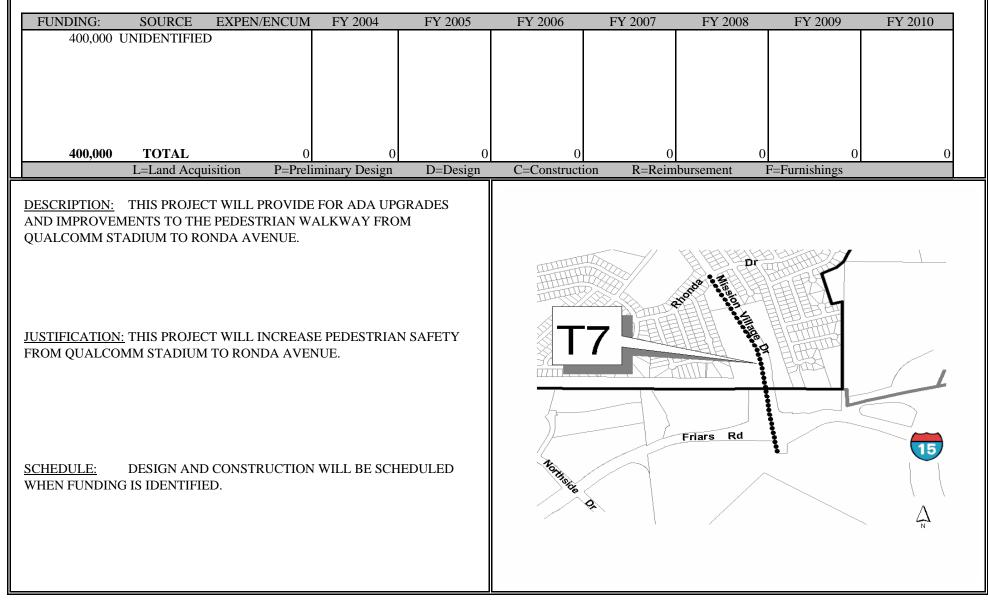
PROJECT: T6 COUNCIL DISTRICT: 6 COMMUNITY: SERRA MESA

TITLE: MEDIAN STRIP IMPROVEMENTS



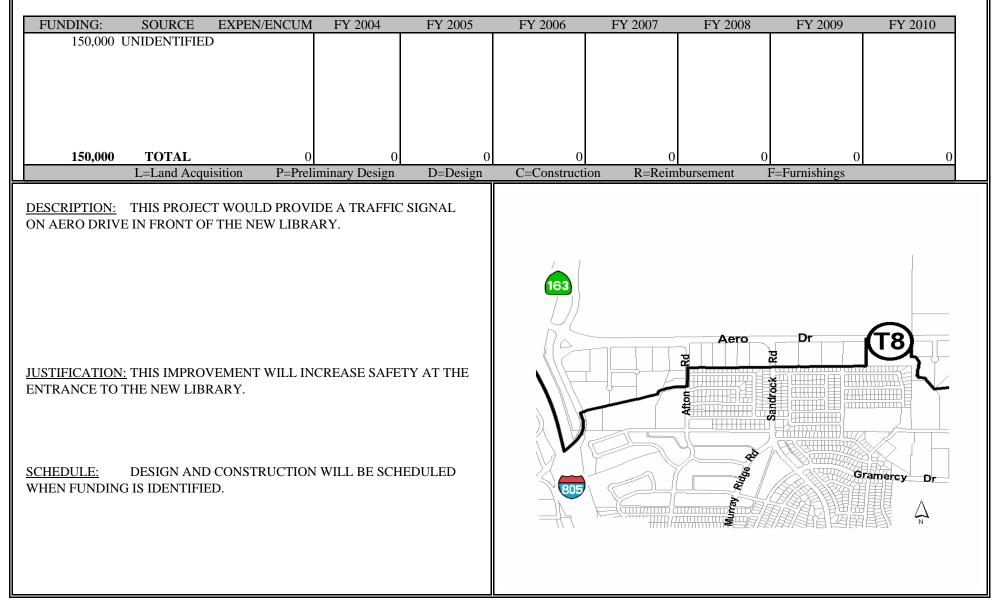
PROJECT: T7 COUNCIL DISTRICT: 6 COMMUNITY: SERRA MESA

TITLE: MISSION VILLAGE DR--SIDEWALKS ADA ACCESSIBLE



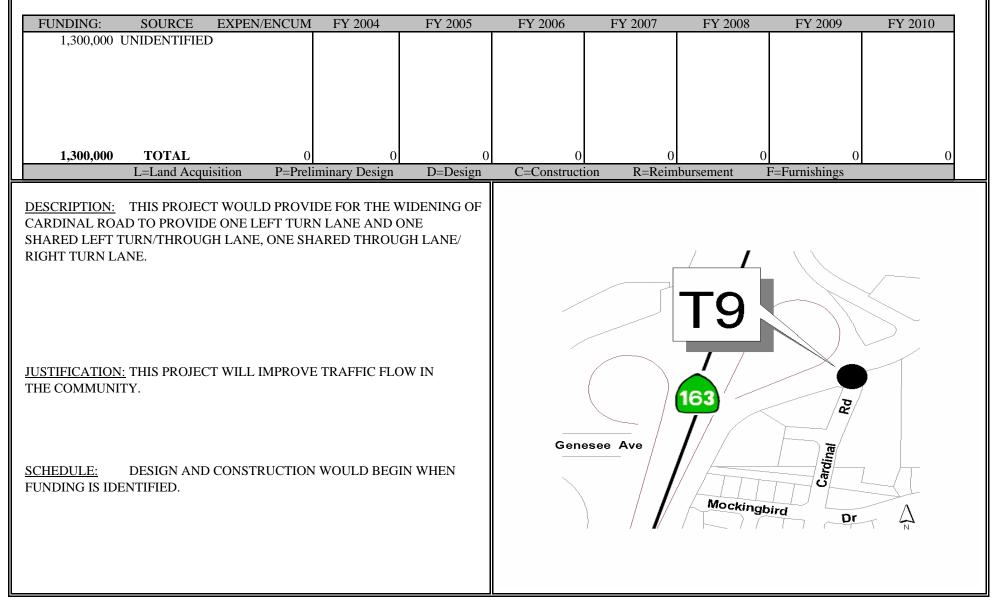
PROJECT: T8 COUNCIL DISTRICT: 6 COMMUNITY: SERRA MESA

TITLE: TRAFFIC SIGNAL ON AERO DRIVE ENTRANCE TO NEW LIBRARY



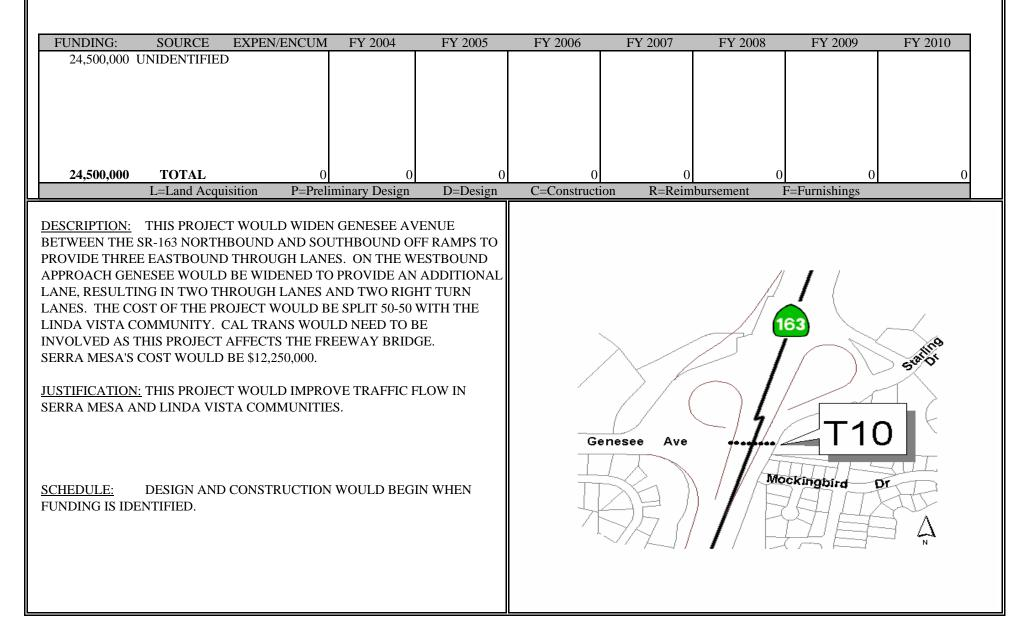
PROJECT: T9 COUNCIL DISTRICT: 6 COMMUNITY: SERRA MESA

TITLE: CARDINAL ROAD WIDENING/IMPROVEMENTS



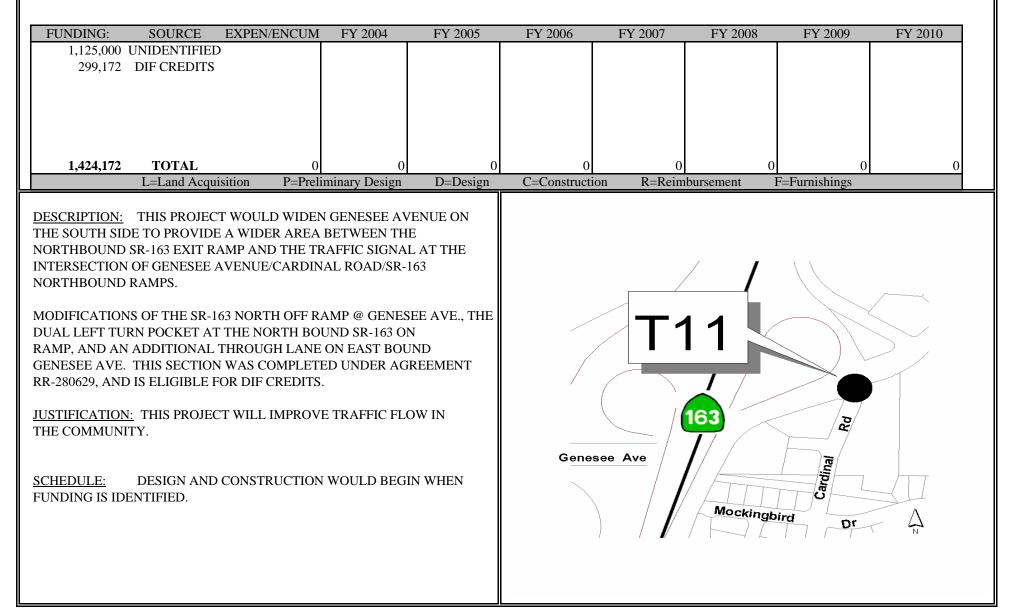
PROJECT: T10 COUNCIL DISTRICT: 6 COMMUNITY: SERRA MESA

TITLE: GENESEE AVENUE WIDENING BETWEEN THE SR-163



PROJECT: T11 COUNCIL DISTRICT: 6 COMMUNITY: SERRA MESA

TITLE: GENESEE AVENUE WIDENING ON SOUTH SIDE



PROJECT: T12 COUNCIL DISTRICT: 6 COMMUNITY: SERRA MESA

TITLE: HEALTH CENTER DRIVE WIDENING

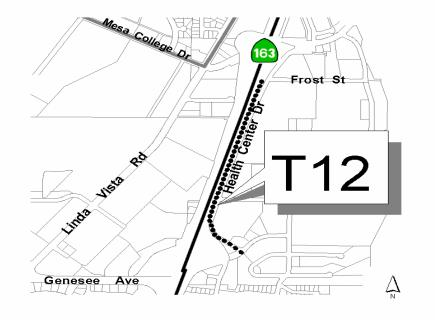
DEPARTMENT: TRANSPORTATION ENGINEERING

FUNDING:	SOURCE	EXPEN/ENCUM	FY 2004	FY 2005	FY 2006	FY 2007	FY 2008	FY 2009	FY 2010
19,000,000	SUBDIVIDER								
	FUNDED								
372,788	DIF CREDITS								
19,372,788	TOTAL	0	0	0	0	0	0	0	0
	L=Land Acqui	isition P=Preli	minary Design	D=Design	C=Constructi	on R=Reim	bursement	F=Furnishings	

DESCRIPTION: THIS PROJECT WOULD WIDEN HEALTH CENTER DRIVE TO PROVIDE FOUR LANES AND A BIKE LANE BETWEEN FROST STREET AND GENESEE AVENUE. THIS PROJECT IS SUBDIVIDER FUNDED. IN ADDITION SUBDIVIDER HAS ALREADY PROVIDED DUAL LEFT TURN LANES ON NORTH BOUND HEALTH CENTER DR @ MESA COLLEGE DR AND WEST BOUND MESA COLLEGE DR @ HEALTH CENTER DR AS IDENTIFIED IN THE AGREEMENT BETWEEN THE CITY OF SAN DIEGO AND SHARP HEALTH CARE, DOCUMENT RR-280667. DEVELOPMENT IMPACT FEE CREDIT IN THE AMOUNT OF \$372,788 WILL BE PROVIDED TO THE SUBDIVIDER PURSUANT TO THE AGREEMENT.

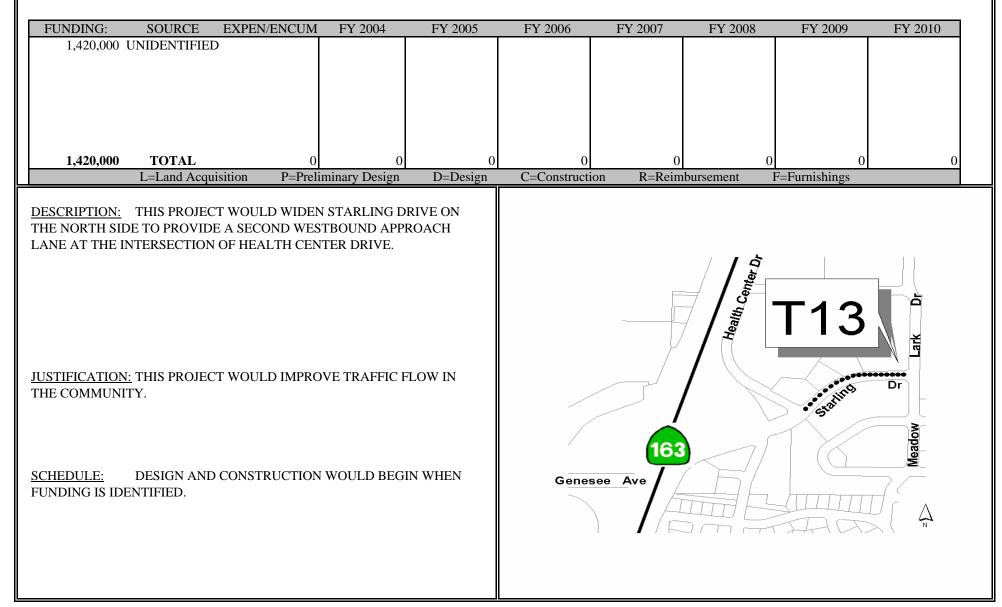
<u>JUSTIFICATION:</u> THIS PROJECT WILL IMPROVE TRAFFIC FLOW IN THE COMMUNITY.

<u>SCHEDULE:</u> DESIGN AND CONSTRUCTION WOULD BEGIN WHEN FUNDING IS IDENTIFIED.



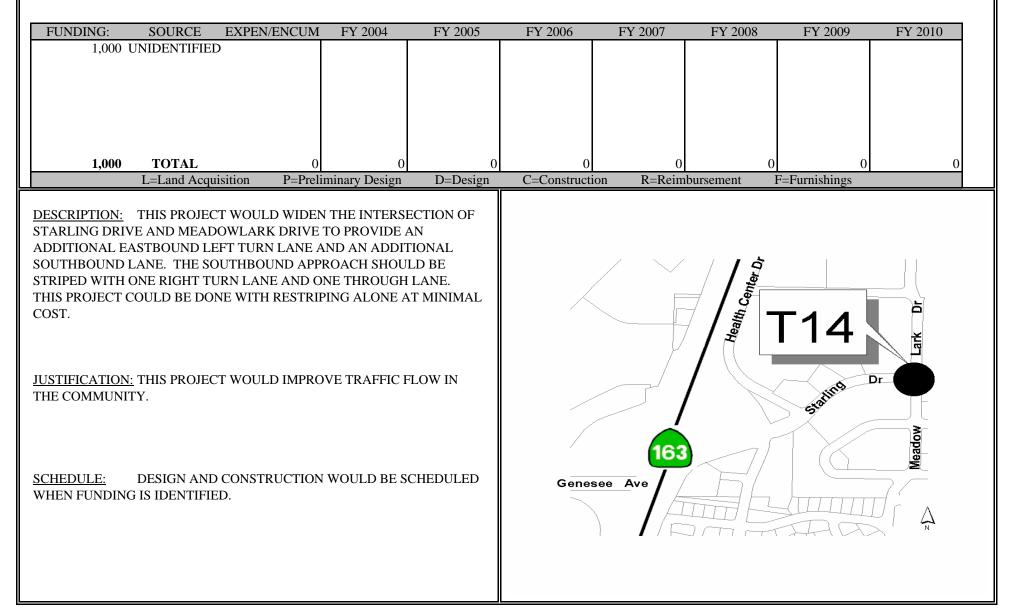
PROJECT: T13 COUNCIL DISTRICT: 6 COMMUNITY: SERRA MESA

TITLE: STARLING DRIVE WIDENING



PROJECT: T14 COUNCIL DISTRICT: 6 COMMUNITY: SERRA MESA

TITLE: STARLING DRIVE & MEADOWLARK DRIVE INTERSECTION



PROJECT: T15 COUNCIL DISTRICT: 6 COMMUNITY: SERRA MESA

TITLE: TRAFFIC SIGNAL IMPROVEMENTS AT RUFFIN RD/AERO DR.

