TITLE:

STONEBRIDGE PARKWAY (4-Lane Collector) (formerly Rancho Encantada Pkwy)

DEPARTMENT: ENGINEERING AND CAPITAL PROJECTS

CIP or WBS#:

PROJECT: T-1

COUNCIL DISTRICT: 7

COMMUNITY PLAN; Rho, Encantada

FUNDING:	SOURCE	EXPEND/ ENCUMB	CONT APPROP				
883,000 0 0 0	FBA SUBDIVIDER SUBDIVIDER / CFD OTHER						
883,000	TOTAL	883,000	0	0	0		0
	POMERADO	STO	OMPLETE ONEBRIDGE RKWAY				

<u>Description:</u> Design and construct Stonebridge Parkway as a modified Four Lane Urban Collector for a distance of 800 lineal feet easterly of Pomerado Road plus transition to a Two Lane Collector for approximately 5,150 lineal feet to the easterly boundary of the Montecito boundary.

Justification: This project provides the primary access to the community.

<u>Schedule</u>: This segment of Stonebridge Parkway was constructed in 2004 concurrent with the first units built in Rancho Encantada.

<u>Funding</u>: This portion of the project was constructed by the developer and was funded by the Poway Unified School District CFD No. 11.

TITLE: STONEBRIDGE PARKWAY (Mod. 2-Lane Collector) (formerly Rancho Encantada Pkwy)


DEPARTMENT: ENGINEERING AND CAPITAL PROJECTS

CIP or WBS#:

PROJECT: T-2
COUNCIL DISTRICT: 7

COMMUNITY PLAN: Rho, Encantada

FUNDING:	SOURCE	EXPEND/ ENCUMB	CONT APPROP					
0	FBA							
2,440,000	SUBDIVIDER	2,440,000	1	1	İ		1	
8,755,000	SUBDIVIDER / CFD	8,755,000				İ		
0	OTHER		i	[
0								
0								
_ 0				<u> </u>			l	
11,195,000	TOTAL	11,195,000	0	4844460	0	0.	0	424110



<u>Description:</u> Design and construct Stonebridge Parkway as a Two Lane Collector for approximately 12,950 lineal feet from the easterly limits of Montecito to the access point for Planning Area 11.

Justification: This project provides the primary access to the precise plan area.

Schedule: Construction of this segment of Stonebridge Parkway was completed.

<u>Funding:</u> The portion of the project from the easterly boundary of Montecito to the school/park site was funded by the Poway Unified School District CFD No. 11.

TITLE: OLD CREEK ROAD (Two Lane Rural Roadway)(Secondary Fire Access Road)

DEPARTMENT: ENGINEERING AND CAPITAL PROJECTS

CIP or WBS#;

PROJECT: T-3
COUNCIL DISTRICT: 7

COMMUNITY PLAN: Rho. Encantada

FUNDING:	SOURCE	EXPEND/ ENCUMB	CONT APPROP					
0	FBA							
1,370,500	SUBDIVIDER	1,370,500	ĺ	l			!	
0	SUBDIVIDER / CFD]]			}]
0	OTHER							! [
0				1]	1
0								ļ
0			1	1				
1,370,500	TOTAL	1,370,500	0	0	0	0	0	0
	Subi	DIVIDER (\$1,370)	0,500.00)	OLD CREEK ROAD		T-3	STONEBRIL	

<u>Description:</u> Design and construct 6,000 lineal feet of Rural Local Roadway to serve as a secondary access and fire service to the precise plan area. Roadway extends from Stonebridge Parkway to the northerly limits of precise plan area.

<u>Justification:</u> This roadway provides for a secondary access to the precise plan area, primarily for fire equipment access and other emergency vehicles.

Schedule: Construction of Old Creek Road was completed.


TITLE: POMERADO ROAD/STONEBRIDGE PKWY (Intersection Improvements)

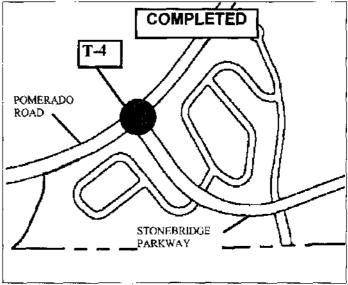
DEPARTMENT: ENGINEERING AND CAPITAL PROJECTS

CIP or WBS#:

PROJECT: T-4
COUNCIL DISTRICT: 7
COMMUNITY PLAN; Rho, Encantada

FUNDING:	SOURCE	EXPEND/ ENCUMB	CONT APPROP_					<u> </u>
0	FBA							
0	SUBDIVIDER		•	†	}	İ	1	
1,808,000	SUBDIVIDER / CFD	1,808,000			ŀ			
0	OTHER		ŀ	ļ	1		1	-
0				ĺ	ļ			
0				ļ	1		ļ	
0		_	Ī		1	1		
1,808,000	TOTAL	1,808,000	0	0	0	0	0	
						COMPL	TED	<u></u>
					T-4			





<u>Description:</u> Design and Construct improvements at the intersection of Stonebridge Parkway and Pomerado Road to accommodate new project entry into planning area. This project shall also include the construction of Pomerado Road from Spring Canyon Road to north of Legacy Road as a Modified Four-Lane Major Street, with appropriate transitions, signal, satisfactory to the City Engineer (approximately 3,800 lineal feet).

<u>Justification</u>: This project addresses the impacts associated with the addition of a new intersection on Pomerado Road.

<u>Schedule:</u> These improvements were constructed in 2004 concurrent with the first residential units in Rancho Encantada, as required by the City Engineer.

<u>Funding</u>: These improvements were funded by the Poway Unified School District CFD No. 11.

TITLE: TRAFFIC SIGNAL - STONEMILL DRIVE AT POMERADO ROAD


DEPARTMENT: ENGINEERING AND CAPITAL PROJECTS

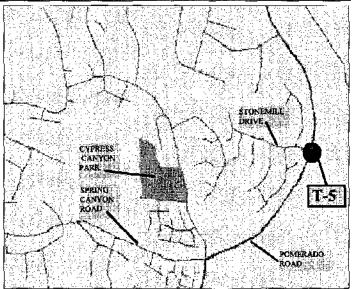
CIP or WBS#;

PROJECT: T-5 COUNCIL DISTRICT: 7

COMMUNITY PLAN: Rho. Encantada

FUNDING:	SOURCE	EXPEND/ ENCUMB	CONT APPROP				
0	FBA				i		
125,000	SUBDIVIDER		125,000		!		
0	SUBDIVIDER / CFD]		
0	OTHER						
0)			'	Ì		
0							
0	<u> </u>	L			<u> </u>		
125,000	TOTAL	0	125,000	0	0	 . 0	0





Description: The installation of a traffic signal at this location.

Justification: Access for Stonemill Drive must be provided while maintaining efficient traffic operations on Pomerado Road. The traffic signals will allow pedestrians to cross at a controlled intersection. This improvement will improve traffic conditions that concern the community.

Schedule: Construction will occur at a later date when the full impact of the traffic created by the Community has been realized.

Funding: Subdivider has provided funds to the City of Poway for this project. This payment satisfies the subdivider's obligation to this project.

TITLE: POMERADO ROAD EASTBOUND AT I-15 NORTHBOUND OFF-RAMP


DEPARTMENT: ENGINEERING AND CAPITAL PROJECTS

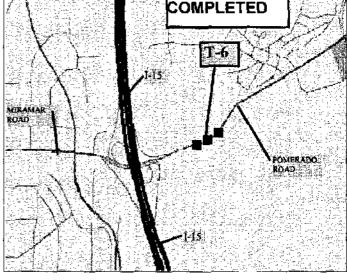
CIP or WBS#:

PROJECT: T-6
COUNCIL DISTRICT: 7

COMMUNITY PLAN: Rho. Encantada

FUNDING:	SOURCE	EXPEND/ ENCUMB	CONT APPROP					
0	FBA							
287,000	SUBDIVIDER	287,000			•			
0	SUBDIVIDER / CFD		İ		\			
0	OTHER				İ	İ		
0	į		!		Į			
0							1	
0		L	<u></u>	L	<u> </u>	L	L	
287,000	TOTAL	287,000	0	0	0	0 - 1	0	
		•				COM	PLETED	





<u>Description</u>: The addition of up to twelve feet of additional paving width between the US Navy/Marine Reserve driveway and the USIU secondary driveway (approximately 600 feet of additional merging distance). The second component of this improvement would reconfigure the merge into two distinct merges. The two lanes of eastbound traffic on Pomerado crossing the overpass over I-15 would merge just after the off-ramp. This newly merged single lane would then merge with the eastbound off-ramp traffic approximately 700 feet further east. Right-of-way currently exists to construct project.

<u>Justification</u>: The improvement would reduce the magnitude and frequency of back-ups onto the I-15 main lanes. The proposed improvement would reduce queues and traffic delays by removing the eastbound merging constraints. This improvement would offset the community's traffic impacts at this location and address impacts from future area growth.

Schedule: These improvements were completed by CALTRANS.

<u>Funding</u>: Subdivider has provided funds to CALTRANS for this project. This payment satisfies the subdivider's obligation to this project.

TITLE: I-15 NORTHBOUND OFF-RAMP TO POMERADO ROAD

DEPARTMENT: ENGINEERING AND CAPITAL PROJECTS PROJECT: T-7

CIP or WBS#: COUNCIL DISTRICT: 7

COMMUNITY PLAN; Rho. Encantada

FUNDING:	SOURCE	EXPEND/ ENCUMB	CONT APPROP					
0 325,000 0 0 0	FBA SUBDIVIDER SUBDIVIDER / CFD OTHER	325,000				:		
0 325,000	TOTAL	325,000			0			· · · · · · · · · · · · · · · · · · ·
	SUBI	DIVIDER (\$325,0	000.00)	MRAMA		COMPL	POSCRADO	

<u>Description</u>: This project addresses the ramp queue storage deficiency. Currently, the off-ramp consists of one lane for approximately 750 feet flaring to two lanes and, finally, to three lanes near the Pomerado Road intersection. This improvement would widen the ramp to accommodate two lanes shortly after exiting the freeway, providing 900 feet of additional storage. Striping and signing improvements would be required in order to designate the right lane for eastbound only traffic and the left lane for westbound only traffic. Right-of-way currently held by Caltrans.

<u>Justification</u>: The improvement will reduce the magnitude and frequency of back-ups onto the I-15 main lanes. The improvement will provide approximately 900 feet of additional lane, providing 1,500 feet of queue storage on the ramp for both the left and the right turning movements at Pomerado Road. This improvement would offset the community's traffic impacts at this location and address impacts from future area growth.

Schedule: These improvements were completed by CALTRANS.

<u>Funding</u>: Subdivider has provided funds to CALTRANS for this project. This payment satisfies the subdivider's obligation to this project.

TITLE: POMERADO ROAD/SCRIPPS POWAY PARKWAY INTERSECTION IMPROVEMENTS


DEPARTMENT: ENGINEERING AND CAPITAL PROJECTS

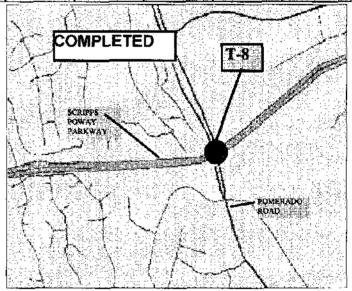
CIP or WBS#:

PROJECT: T-8
COUNCIL DISTRICT: 7

COMMUNITY PLAN: Rho. Encantada

FUNDING:	SOURCE	EXPEND/ ENCUMB	1					
0	FBA							
287,000	SUBDIVIDER	287,000	!	\		,		
0	SUBDIVIDER / CFD							
0	OTHER			Ì				
0								
0						:		
0			1)	<u> </u>]]
287,000	TOTAL	287,000	0	(6.1.1.1.0)	0.0	0	0	





<u>Description</u>: The addition of a second left-turn lane to westbound Scripps Poway Parkway and a second left-turn lane northbound Pomerado Road. The two additional left-turn lanes will be added within the overall existing intersection geometry.

<u>Justification</u>: The improvement will raise the intersection level of service (LOS) to an acceptable LOS "D" by providing additional left-turn storage. This improvement would offset the community's traffic impacts at this location.

Schedule: Construction completed.

Funding: Subdivider has provided funds to the City of Poway for this project. This payment satisfies the subdivider's obligation to this project.


TITLE: SPRING CANYON ROAD BETWEEN SCRIPPS RANCH BLVD AND POMERADO ROAD

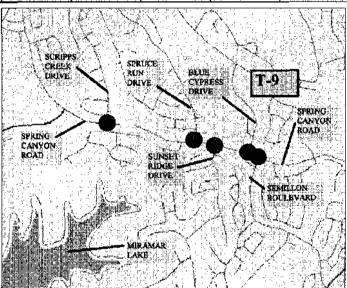
DEPARTMENT: ENGINEERING AND CAPITAL PROJECTS PROJECT: T-9

CIP or WBS#: 52-307.0 COUNCIL DISTRICT: 7

COMMUNITY PLAN: Rho. Encantada

FUNDING:	SOURCE	EXPEND/ ENCUMB	CONT APPROP				
0 785,000 0 141,000 0 0	FBA SUBDIVIDER SUBDIVIDER / CFD OTHER	141,000	785,000				
926,000	TOTAL	141,000	785,000		34,147.0	0	





<u>Description</u>: The installation of traffic signals at three locations and the construction of raised medians at a number of intersections to reduce cut-through traffic on local collector streets. The project includes interconnection of the traffic signals in the segment. The intersections where the improvements are proposed (subject to change based on the results of a traffic study):

- 1. Spring Canyon Road/Spruce Run Drive (Signal and median)
- 2. Spring Canyon Road/Sunset Ridge Drive (Median)
- 3. Spring Canyon Road/Semillon Boulevard (Signal and median)
- 4. Spring Canyon Road/Scripps Creek Drive (Signal and median) completed
- 5. Spring Canyon Road/Blue Cypress (Median)

<u>Justification</u>: The traffic signals would allow pedestrians to cross at controlled intersections. The raised medians at the three intersections would provide additional control of the traffic movements. The additional raised medians at specific intersections would reduce cut-through traffic on local collector streets. Interconnecting the traffic signals would be an effective means of controlling traffic speeds without sacrificing roadway capacity.

<u>Schedule</u>: Subdivider has provided funds. These payments satisfy the subdivider's obligation to the project. Construction of the project will occur at a later date when the full impact of the traffic created by the community has been realized.

Funding: The \$141,000 "Other" funding was paid for the signal at Spring Canyon Drive and Scripps Creek Drive.

TITLE: POMERADO ROAD WEST TO I-15 SOUTHBOUND RAMP

DEPARTMENT: ENGINEERING AND CAPITAL PROJECTS

CIP or WBS#:

PROJECT: T-10
COUNCIL DISTRICT: 7
COMMUNITY PLAN: Rho. Encantada

FUNDING:	SOURCE	EXPEND/ ENCUMB	CONT APPROP				
0 500,000 0 0 0	FBA SUBDIVIDER SUBDIVIDER / CFD OTHER	500,000		Ī			
500,000	TOTAL	500,000		Ó	0	0	
	C SUBIC	DIVIDER (\$500,0	00.00)	MORANAR ROAD		NOMERADO BOMO BOMO BOMO BOMO BOMO BOMO BOMO BO	

<u>Description</u>: Design and construct a second lane to the on-ramp entrance and add a high occupancy vehicle (carpool) bypass lane.

<u>Justification</u>: Future growth in the area is expected to add additional traffic delays and queue length during the morning peak hour to the westbound Pomerado Road to southbound I-15 on-ramp. The improvement would reduce queues and traffic delays by providing more efficient access onto the ramp from Pomerado Road. The improvement would offset the project's projected traffic impacts at this location and address impacts from future area growth.

<u>Schedule:</u> These improvements have been assured by the City Engineer concurrent with the construction of the first residential units in Rancho Encantada.

Funding: Subdivider has previously provided funds to CALTRANS for this project. This payment satisfies the subdivider's obligation to this project.