

TITLE: ESCALA DRIVE (SMOKESIGNAL DRIVE) EXTENSION

DEPARTMENT: TRANSPORTATION & STORM WATER PROJECT: T-1

COUNCIL DISTRICT: 5

CIP NO.: COMMUNITY PLAN: RANCHO BERNARDO

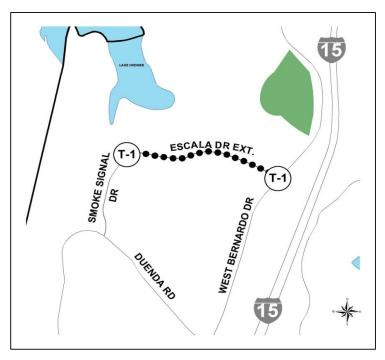
DESCRIPTION: THIS PROJECT WILL PROVIDE FOR THE EXTENSION OF ESCALA DRIVE TO A TWO-LANE COLLECTOR LINKING THE EXISTING ESCALA

DRIVE WITH ALBORADA DRIVE AND WEST BERNARDO DRIVE.

JUSTIFICATION: THIS PROJECT IS CONSISTENT WITH THE RANCHO BERNARDO COMMUNITY PLAN AND GENERAL PLAN GUIDELINES AND IS NEEDED

TO SERVE THE COMMUNITY AT FULL BUILDOUT.

SCHEDULE: DESIGN AND CONSTRUCTION WILL BE SCHEDULED ONCE FUNDING HAS BEEN IDENTIFIED.



| FUNDING: | SOURCE | EXPEN/ENCUM | CONT APPR | FY 2014 | FY 2015 | FY 2016 | FY 2017 | FY 2018 | FY 2019 |
|-------------|--------------|-------------|-----------|---------|---------|---------|---------|---------|---------|
| \$5,912,440 | UNIDENTIFIED | | | | | | | | |
| | | | | | | | | | |
| | | | | | | | | | |
| | | | | | | | | | |
| | | | | | | | | | |
| | | | | | | | | | |
| | | | | | | | | | |
| | | | | | | | | | |
| \$5,912,440 | TOTAL | \$0 | \$0 | \$0 | \$0 | \$0 | \$0 | \$0 | \$0 |

TITLE: TRAFFIC SIGNALS - VARIOUS LOCATIONS

DEPARTMENT: TRANSPORTATION & STORM WATER PROJECT: T-2

COUNCIL DISTRICT:

COMMUNITY PLAN: RANCHO BERNARDO

DESCRIPTION: THIS PROJECT CONSISTS OF THE INSTALLATION OF TRAFFIC SIGNALS AT VARIOUS LOCATIONS:

| LOCATION | COST | CIP NO. | STATUS |
|-------------------------------------|---------------|----------|------------|
| TECHNOLOGY DR. & W. BERNARDO DR. | \$ 270,000 | | INCOMPLETE |
| BERNARDO TRAILS DR. & POMERADO RD. | \$ 270,000 | | INCOMPLETE |
| GRANDEE PL. & POMERADO RD. | \$ 270,000 | | INCOMPLETE |
| RANCHO BERNARDO RD. & VIA DEL CAMPO | \$ 65,978 | 26-963.4 | COMPLETED |
| RANCHO BERNARDO RD. AND MATINAL RD. | \$ 31,308 | 26-963.9 | COMPLETED |
| W. BERNARDO DR. TO MATINAL RD. | \$ 70,064 | 26-964.5 | COMPLETED |
| PASEO DEL VERANO NORTE & POMERADO | \$ 92,327 | 62-922.1 | COMPLETED |
| ESCALA DR. & BERNARDO CENTER DR. | \$ 16,622 | 62-922.2 | COMPLETED |
| ACENA DR. & RANCHO BERNARDO DR. | \$ 65,897 | 62-275.2 | COMPLETED |
| AVENIDA LA VALENCIA & POMERADO ROAD | \$ 193,625 | 62-275.9 | COMPLETED |
| VIA DEL CAMPO & WEST BERNARDO DRIVE | \$ 50,000 | 28-183.7 | COMPLETED |

JUSTIFICATION: THIS PROJECT IS CONSISTENT WITH THE RANCHO BERNARDO COMMUNITY PLAN AND GENERAL PLAN GUIDELINES AND IS NEEDED TO

SERVE THE COMMUNITY AT FULL BUILDOUT.

SCHEDULE: INCOMPLETE PROJECTS WILL BE SCHEDULED ONCE FUNDING HAS BEEN IDENTIFIED.



| FUNDING: | SOURCE | EXPEN/ENCUM | CONT APPR | FY 2014 | FY 2015 | FY 2016 | FY 2017 | FY 2018 | FY 2019 |
|-------------|--------------|-------------|-----------|---------|---------|---------|---------|---------|---------|
| \$810,000 | UNIDENTIFIED | | | | | | | | |
| \$585,821 | DIF* | | | | | | | | |
| | | | | | | | | | |
| | | | | | | | | | |
| | | | | | | | | | |
| | | | | | | | | | |
| \$1,395,821 | TOTAL | \$0 | \$0 | \$0 | \$0 | \$0 | \$0 | \$0 | \$0 |

^{*}DEVELOPMENT IMPACT FEES

TITLE: BERNARDO CENTER DRIVE - CLOUDCREST DRIVE TO WEST BERNARDO DRIVE

DEPARTMENT: TRANSPORTATION & STORM WATER PROJECT: T-3
COUNCIL DISTRICT: 5

CIP NO.: COMMUNITY PLAN: RANCHO BERNARDO

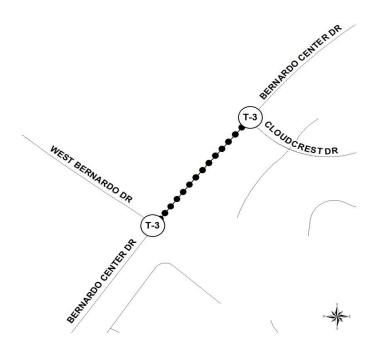
DESCRIPTION: THIS PROJECT WILL PROVIDE FOR THE WIDENING OF BERNARDO CENTER DRIVE TO A SIX-LANE MAJOR STREET FROM CLOUDCREST

DRIVE TO WEST BERNARDO DRIVE, INCLUDING BIKE LANES.

JUSTIFICATION: THIS PROJECT IS CONSISTENT WITH THE RANCHO BERNARDO COMMUNITY PLAN AND GENERAL PLAN GUIDELINES AND IS NEEDED

TO SERVE THE COMMUNITY AT FULL BUILDOUT.

SCHEDULE: DESIGN AND CONSTRUCTION WILL BE SCHEDULED ONCE FUNDING HAS BEEN IDENTIFIED.



| FUNDING: | SOURCE | EXPEN/ENCUM | CONT APPR | FY 2014 | FY 2015 | FY 2016 | FY 2017 | FY 2018 | FY 2019 |
|-------------|--------------|-------------|-----------|---------|---------|---------|---------|---------|---------|
| \$2,360,488 | UNIDENTIFIED | | | | | | | | |
| | | | | | | | | | |
| | | | | | | | | | |
| | | | | | | | | | |
| | | | | | | | | | |
| | | | | | | | | | |
| | | | | | | | | | |
| | | | | | | | | | |
| | | | | | | | | | |
| | | | | | | | | | |
| \$2,360,488 | TOTAL | \$0 | \$0 | \$0 | \$0 | \$0 | \$0 | \$0 | \$0 |

TITLE: BERNARDO CENTER DRIVE AT I-15 RAMP IMPROVEMENTS

DEPARTMENT: TRANSPORTATION & STORM WATER PROJECT: T-4

COUNCIL DISTRICT: 5
COMMUNITY PLAN: RANCHO BERNARDO

DESCRIPTION: THIS PROJECT DESIGNED AND CONSTRUCTED IMPROVEMENTS AT THE INTERCHANGE OF BERNARDO CENTER DRIVE AT I-15

INCLUDING IMPROVEMENTS TO THE NORTHBOUND I-15 RAMPS CONSISTING OF DUAL LEFT TURN LANES FROM EACH APPROACH AND AN EXCLUSIVE RIGHT TURN LANE FOR THE WESTBOUND MOVEMENT. THIS PROJECT ALSO INCLUDED A SOUTHBOUND RIGHT TURN

LANE FROM I-15 TO BERNARDO CENTER DRIVE.

JUSTIFICATION: THIS PROJECT IS CONSISTENT WITH THE RANCHO BERNARDO COMMUNITY PLAN AND GENERAL PLAN GUIDELINES AND IS NEEDED

TO SERVE THE COMMUNITY AT FULL BUILDOUT.

SCHEDULE: THIS PROJECT IS COMPLETE (FY 2013 BLACK MONTAIN RANCH PFFP PROJECT NO. T-46).

<u>FUNDING:</u> \$ 940,000 (CALTRANS)

CIP NO.:

\$ 341,000 (SUBDIVIDER)

\$ 252,000 (BLACK MOUNTAIN RANCH)

\$1,533,000 TOTAL



TITLE: WEST BERNARDO DRIVE - ANDANZA WAY TO I-15

DEPARTMENT: TRANSPORTATION & STORM WATER PROJECT: T-5

COUNCIL DISTRICT: 5
COMMUNITY PLAN: RANCHO BERNARDO

DESCRIPTION: THIS PROJECT PROVIDES FOR THE WIDENING OF WEST BERNARDO DRIVE WHICH WILL BE DONE IN TWO PHASES. PHASE I PROVIDED

FOR THE INSTALLATION OF A TRAFFIC SIGNAL AND STREET WIDENING TO A TWO LANE COLLECTOR AT THE

INTERSECTION/ENTRANCE TO CASA DE LAS CAMPANAS RESIDENTIAL CARE FACILITY. THE ENTRANCE TO THE COMMUNITY PARK WAS ALSO REALIGNED AND CURB AND GUTTERS WERE INSTALLED. PHASE II OF THIS PROJECT WILL WIDEN WEST BERNARDO DRIVE TO A FOUR-LANE MAJOR STREET FROM ANDANZA WAY TO I-15, INCLUDING CURB AND GUTTER, SIDEWALK AND CLASS III BICYCLE

LANES.

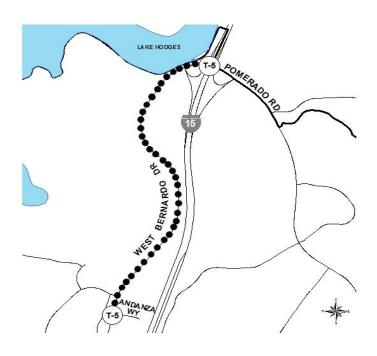
52-489.0

CIP NO.:

JUSTIFICATION: THIS PROJECT IS CONSISTENT WITH THE RANCHO BERNARDO COMMUNITY PLAN AND GENERAL PLAN GUIDELINES AND IS NEEDED

TO SERVE THE COMMUNITY AT FULL BUILDOUT.

SCHEDULE: PHASE I IS COMPLETE. PHASE II WILL BE COMPLETED ONCE FUNDING HAS BEEN IDENTIFIED.



| FUNDING: | SOURCE | EXPEN/ENCUM | CONT APPR | FY 2014 | FY 2015 | FY 2016 | FY 2017 | FY 2018 | FY 2019 |
|--------------|--------------|-------------|-----------|---------|---------|---------|---------|---------|---------|
| \$22,482,924 | UNIDENTIFIED | | | | | | | | |
| \$1,510,000 | TRANSNET | | | | | | | | |
| | | | | | | | | | |
| | | | | | | | | | |
| | | | | | | | | | |
| | | | | | | | | | |
| | | | | | | | | | |
| | | | | | | | | | |
| | | | | | | | | | |
| | | | | | | | | | |
| \$23,992,924 | TOTAL | \$0 | \$0 | \$0 | \$0 | \$0 | \$0 | \$0 | \$0 |

RANCHO BERNARDO ROAD WIDENING (I-15 EAST TO BERNARDO CENTER DRIVE -

TITLE: ADD TWO LANES)

DEPARTMENT: TRANSPORTATION & STORM WATER PROJECT: T-6
COUNCIL DISTRICT: 5

CIP NO.: COMMUNITY PLAN: RANCHO BERNARDO

DESCRIPTION: THIS PROJECT WILL DESIGN AND CONSTRUCT THE ADDITION OF TWO LANES TO THE EXISTING FOUR-LANE PORTION OF RANCHO

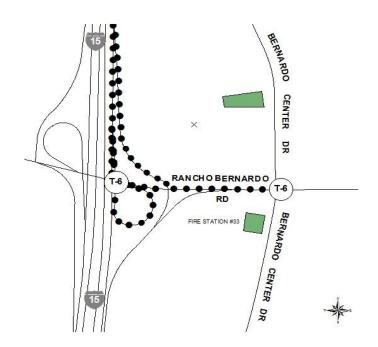
BERNARDO ROAD BETWEEN THE I-15 NORTHBOUND RAMPS AND BERNARDO CENTER DRIVE TO ATTAIN THE SIX LANE MAJOR CROSS

SECTION IDENTIFIED IN THE ADOPTED COMMUNITY PLAN.

JUSTIFICATION: THIS PROJECT IS CONSISTENT WITH THE RANCHO BERNARDO COMMUNITY PLAN AND GENERAL PLAN GUIDELINES AND IS NEEDED

TO SERVE THE COMMUNITY AT FULL BUILDOUT.

SCHEDULE: CONSTRUCTION IS ANTICIPATED IN FY 2014 PER THE FY 2013 BMR PFFP (PROJECT NO. T-40).*



| FUNDING: | SOURCE | EXPEN/ENCUM | CONT APPR | FY 2014 | FY 2015 | FY 2016 | FY 2017 | FY 2018 | FY 2019 |
|-----------------|--------|-------------|-----------|---------|---------|---------|---------|---------|---------|
| \$ 1,327,008 | BMR* | | | | | | | | |
| | | | | | | | | | |
| | | | | | | | | | |
| | | | | | | | | | |
| | | | | | | | | | |
| | | | | | | | | | |
| | | | | | | | | | |
| | | | | | | | | | |
| \$1,327,008 | TOTAL | \$0 | \$0 | \$0 | \$0 | \$0 | \$0 | \$0 | \$0 |

*BLACK MOUNTAIN RANCH PFFP PROJECT T-40

TITLE: WEST BERNARDO DRIVE SPOT IMPROVEMENTS (I-15 SOUTH TO AGUAMIEL ROAD)

DEPARTMENT: TRANSPORTATION & STORM WATER PROJECT: T-7
COUNCIL DISTRICT: 5

CIP NO.: COMMUNITY PLAN: RANCHO BERNARDO

DESCRIPTION: THIS PROJECT WILL DESIGN AND CONSTRUCT SPOT WIDENING TO ALLOW TWO THROUGH LANES, BIKE LANES AND ADDITIONAL

WIDTH AT INTERSECTIONS WITH PARK ENTRANCES TO WEST BERNARDO ROAD BETWEEN THE I-15 SOUTHBOUND RAMPS

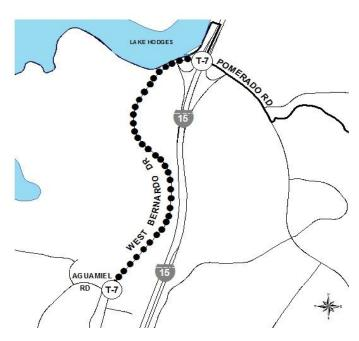
SOUTHWARD TO AGUAMIEL ROAD.

JUSTIFICATION: THIS PROJECT IS CONSISTENT WITH THE RANCHO BERNARDO COMMUNITY PLAN AND GENERAL PLAN GUIDELINES AND IS NEEDED

TO SERVE THE COMMUNITY AT FULL BUILDOUT.

SUBDIVIDER FUNDING SUBJECT TO PRIVATE AGREEMENTS BETWEEN THE DEVELOPERS OF BLACK MOUNTAIN RANCH (BMR) AND

DEVELOPERS IN SANTA FE VALLEY AND 4S RANCH IN THE COUNTY OF SAN DIEGO.



| FUNDING: | SOURCE | EXPEN/ENCUM | CONT APPR | FY 2014 | FY 2015 | FY 2016 | FY 2017 | FY 2018 | FY 2019 |
|-----------------|--------|-------------|-----------|---------|---------|---------|---------|---------|---------|
| \$ 2,786,591 | BMR* | | | | | | | | |
| | | | | | | | | | |
| | | | | | | | | | |
| | | | | | | | | | |
| | | | | | | | | | |
| | | | | | | | | | |
| | | | | | | | | | |
| | | | | | | | | | |
| \$2,786,591 | TOTAL | \$0 | \$0 | \$0 | \$0 | \$0 | \$0 | \$0 | \$0 |

^{*}BLACK MOUNTAIN RANCH PFFP PROJECT NO. T-43

TITLE: STORM DRAIN EXPANSION THROUGHOUT THE COMMUNITY

DEPARTMENT: PUBLIC UTILITIES PROJECT: T-8

COUNCIL DISTRICT: 5
CIP/WBS #: COMMUNITY PLAN: RANCHO BERNARDO

DESCRIPTION: THIS PROJECT WOULD EXPAND STORM DRAINS THROUGHOUT THE COMMUNITY TO ACCOMMODATE THE INCREASE IN DEVELOPMENT.

JUSTIFICATION: THIS PROJECT IS CONSISTENT WITH THE RANCHO BERNARDO COMMUNITY PLAN, THE CITY'S GENERAL PLAN AND IS NEEDED TO

SERVE THE COMMUNITY AT FULL DEVELOPMENT.

SCHEDULE: THIS PROJECT WILL BE SCHEDULED WHEN FUNDING IS IDENTIFIED.



| FUNDING: | SOURCE | EXPEN/ENCUM | CONT APPR | FY 2014 | FY 2015 | FY 2016 | FY 2017 | FY 2018 | FY 2019 |
|-------------|--------------|-------------|-----------|---------|---------|---------|---------|---------|---------|
| \$1,000,000 | UNIDENTIFIED | | | | | | | | |
| | | | | | | | | | |
| | | | | | | | | | |
| | | | | | | | | | |
| | | | | | | | | | |
| | | | | | | | | | |
| | | | | | | | | | |
| | | | | | | | | | |
| ***** | | | | | | ** | ** | *- | ** |
| \$1,000,000 | TOTAL | \$0 | \$0 | \$0 | \$0 | \$0 | \$0 | \$0 | \$0 |

TITLE: ACCESSIBILITY COMPLIANCE

DEPARTMENT: DISABILITY SERVICES PROJECT: T-9

COUNCIL DISTRICT: 5

CIP/WBS #: COMMUNITY PLAN: RANCHO BERNARDO

DESCRIPTION: THIS PROJECT WOULD PROVIDE FUNDING FOR AMERICAN DISABILITIES ACT (ADA) BARRIER REMOVAL AND DISABILITY RELATED

 $\hbox{\it CITIZENS COMPLAINTS IN THE COMMUNITY. PROJECTS MAY INCLUDE CURB RAMPS, AUDIBLE SIGNALS, AND INSTALLATION OF INSTALLATION FROM the complex of the community of the communit$

SIDEWALKS.

JUSTIFICATION: THIS PROJECT IS CONSISTENT WITH THE RANCHO BERNARDO COMMUNITY PLAN, THE CITY'S GENERAL PLAN AND IS NEEDED TO SERVE

THE COMMUNITY AT FULL DEVELOPMENT.

SCHEDULE: THIS PROJECT WILL BE SCHEDULED WHEN FUNDING IS IDENTIFIED.



| FUNDING: | SOURCE | EXPEN/ENCUM | CONT APPR | FY 2014 | FY 2015 | FY 2016 | FY 2017 | FY 2018 | FY 2019 |
|-------------|--------------|-------------|-----------|---------|---------|---------|---------|---------|---------|
| \$1,000,000 | UNIDENTIFIED | | | | | | | | |
| | | | | | | | | | |
| | | | | | | | | | |
| | | | | | | | | | |
| | | | | | | | | | |
| | | | | | | | | | |
| | | | | | | | | | |
| | | | | | | | | | |
| | | | | | | | | | |
| \$1,000,000 | TOTAL | \$0 | \$0 | \$0 | \$0 | \$0 | \$0 | \$0 | \$0 |

TITLE: I-15/HIGHLAND VALLEY ROAD INTERCHANGE

DEPARTMENT: TRANSPORTATION & STORM WATER PROJECT: T-10

COUNCIL DISTRICT: 5

CIP NO.: COMMUNITY PLAN: RANCHO BERNARDO

DESCRIPTION: THIS PROJECT WAS BUILT IN TWO PHASES: FOUR-LANE BRIDGE WITH RAMPS AND ASSOCIATED TRAFFIC SIGNALS ON THE EAST AND WEST ENDS OF THE BRIDGE (PHASE 1). WIDEN POMERADO ROAD FROM EASTERLY RAMP INTERSECTION TO HIGHLAND


VALLEY ROAD (PHASE 2).

JUSTIFICATION: THIS PROJECT IS CONSISTENT WITH THE RANCHO BERNARDO COMMUNITY PLAN AND GENERAL PLAN GUIDELINES AND WAS

NEEDED TO SERVE THE COMMUNITY AT FULL DEVELOPMENT.

SCHEDULED THIS PROJECT IS COMPLETE.

FUNDING: \$ 7,254,600 (CALTRANS)



TITLE: WEST BERNARDO DRIVE AT I-15 RAMP IMPROVEMENTS

DEPARTMENT: TRANSPORTATION & STORM WATER PROJECT: T-11

COUNCIL DISTRICT: 5

CIP NO.: COMMUNITY PLAN: RANCHO BERNARDO

DESCRIPTION: THIS PROJECT PROVIDED IMPROVEMENTS AT THE WEST BERNARDO DRIVE APPROACH TO THE I-15 SOUTHBOUND RAMPS

 $PROVIDED\ SIGNALIZATION\ AND\ PROVIDED\ A\ TRANSITION\ OF\ THE\ IMPROVEMENTS\ ON\ WEST\ BERNARDO\ ROAD\ TO\ THE\ SOUTH.$

JUSTIFICATION: THIS PROJECT IS CONSISTENT WITH THE RANCHO BERNARDO COMMUNITY PLAN AND GENERAL PLAN GUIDELINES AND WAS

NEEDED TO SERVE NEW DEVELOPMENT.

SCHEDULED THIS PROJECT WAS COMPLETED BY SUBDIVIDER.

FUNDING: \$ 220,000 (BLACK MOUNTAIN RANCH PFFP PROJECT NO. T-44)



TITLE: ESCALA DRIVE SIDEWALK

DEPARTMENT: TRANSPORTATION & STORM WATER PROJECT: T-12

COUNCIL DISTRICT: 5
CIP NO.: 52-472.0 COMMUNITY PLAN: RANCHO BERNARDO

DESCRIPTION: THIS PROJECT PROVIDED 750 FEET OF SIDEWALK ON THE EAST SIDE OF ESCALA DRIVE FROM BERNARDO GREENS UNIT 25 AND THE

EASTVIEW UNITS SUBDIVISION.

JUSTIFICATION: THIS PROJECT IS CONSISTENT WITH THE RANCHO BERNARDO COMMUNITY PLAN AND GENERAL PLAN GUIDELINES AND WAS

NEEDED TO SERVE THE COMMUNITY AT FULL DEVELOPMENT.

SCHEDULED THIS PROJECT IS COMPLETE.

FUNDING: \$ 138,652 (DEVELOPMENT IMPACT FEES)



TITLE: BERNARDO CENTER DRIVE RAISED MEDIANS

DEPARTMENT: TRANSPORTATION & STORM WATER PROJECT: T-13

COUNCIL DISTRICT: 5
CIP NO.: 52-651.0 COMMUNITY PLAN: RANCHO BERNARDO

DESCRIPTION: THIS PROJECT PROVIDED THE CONSTRUCTION OF MEDIANS FROM I-15 TO WEST BERNARDO DRIVE.

JUSTIFICATION: THIS PROJECT IS CONSISTENT WITH THE RANCHO BERNARDO COMMUNITY PLAN AND GENERAL PLAN GUIDELINES AND WAS

NEEDED TO SERVE THE COMMUNITY AT FULL DEVELOPMENT.

SCHEDULED THIS PROJECT IS COMPLETE.

FUNDING: \$ 428,527 (TRANSNET)

\$ 170,000 (DEVELOPMENT IMPACT FEES)

\$ 1,473 (GASTAX)

\$ 600,000 TOTAL



TITLE: RANCHO BERNARDO ROAD WIDENING (WEST BERNARDO DRIVE)

DEPARTMENT: TRANSPORTATION & STORM WATER PROJECT: T-14

COUNCIL DISTRICT: 5
CIP NO.: COMMUNITY PLAN: RANCHO BERNARDO

THIS PROJECT ADDED TWO LANES TO RANCHO BERNARDO ROAD AND I-15 SOUTHBOUND RAMPS TO ATTAIN THE SIX-LANE MAJOR

CROSS SECTION IDENTIFIED IN THE ADOPTED COMMUNITY PLAN.

JUSTIFICATION: THIS PROJECT IS CONSISTENT WITH THE RANCHO BERNARDO COMMUNITY PLAN AND GENERAL PLAN GUIDELINES AND WAS

NEEDED TO SERVE NEW DEVELOPMENT.

SCHEDULED THIS PROJECT WAS COMPLETED BY SUBDIVIDER.

DESCRIPTION:

FUNDING: \$ 7,855,622 (BLACK MOUNTAIN RANCH PFFP PROJECT NO. T-39)



CAMINO DEL NORTE AT BERNARDO CENTER DRIVE INTERSECTION

TITLE: IMPROVEMENTS

DEPARTMENT: TRANSPORTATION & STORM WATER PROJECT: T-15
COUNCIL DISTRICT: 5

CIP NO.: COMMUNITY PLAN: RANCHO BERNARDO

DESCRIPTION: THIS PROJECT PROVIDED IMPROVEMENTS AT THE INTERSECTION OF CAMINO DEL NORTE AND BERNARDO CENTER ROAD

INCLUDING DUAL LEFT TURNS FROM EACH APPROACH AND FULL USE OF THE THROUGH LANES. IT ALSO PROVIDED RIGHT TURN

LANE FOR WESTBOUND TO NORTHBOUND MOVEMENT AND PEDESTRIAN BRIDGE OVER CAMINO DEL NORTE.

JUSTIFICATION: THIS PROJECT IS CONSISTENT WITH THE RANCHO BERNARDO COMMUNITY PLAN AND GENERAL PLAN GUIDELINES AND WAS

NEEDED TO SERVE NEW DEVELOPMENT.

SCHEDULED THIS PROJECT WAS COMPLETED BY SUBDIVIDER.

FUNDING: \$ 2,103,708 (BLACK MOUNTAIN RANCH PFFP PROJECT NO. T-37)



TITLE: INTERSTATE 15 - LIGHT RAIL TRANSIT ALIGNMENT STUDY

DEPARTMENT: TRANSPORTATION & STORM WATER PROJECT: T-16

COUNCIL DISTRICT: 5
CIP NO.: 27-717.8 COMMUNITY PLAN: RANCHO BERNARDO

DESCRIPTION: THE STUDY WAS A FEASIBILITY STUDY TO DEFINE THE ALIGNMENT FOR A LIGHT RAIL TRANSIT LINE IN THE I-15 CORRIDOR.

JUSTIFICATION: THIS PROJECT IS CONSISTENT WITH THE RANCHO BERNARDO COMMUNITY PLAN AND GENERAL PLAN GUIDELINES AND WAS

NEEDED TO SERVE THE COMMUNITY AT FULL DEVELOPMENT.

SCHEDULED THIS PROJECT IS COMPLETE.

FUNDING: \$ 10,000 (DEVELOPMENT IMPACT FEES)



BERNARDO CENTER DRIVE (NORTH) TRAFFIC SIGNAL INTERCONNECT TITLE:

TRANSPORTATION & STORM WATER PROJECT: DEPARTMENT:

COUNCIL DISTRICT: COMMUNITY PLAN: CIP NO.:

RANCHO BERNARDO

DESCRIPTION: THIS PROJECT PROVIDED THE INTERCONNECTION OF THE TRAFFIC SIGNALS ON BERNARDO CENTER DRIVE FROM RANCHO BERNARDO ROAD TO BERNARDO PLAZA DRIVE.

THIS PROJECT IS CONSISTENT WITH THE RANCHO BERNARDO COMMUNITY PLAN AND GENERAL PLAN GUIDELINES AND WAS JUSTIFICATION:

NEEDED TO SERVE THE COMMUNITY AT FULL DEVELOPMENT.

SCHEDULED THIS PROJECT IS COMPLETE.

FUNDING: 26,000 (CONGESTION MITIGATION AIR QUALITY)



TITLE: CAMINO DEL NORTE SIDEWALK - PASEO MONTANOSO TO I-15

DEPARTMENT: TRANSPORTATION & STORM WATER PROJECT: T-18

COUNCIL DISTRICT: 5

CIP NO.: COMMUNITY PLAN: RANCHO BERNARDO

DESCRIPTION: THIS PROJECT PROVIDED SIDEWALKS ON THE NORTH SIDE OF CAMINO DEL NORTE FROM PASEO MONTANOSO TO THE I-15


SOUTHBOUND OFF-RAMP.

JUSTIFICATION: THIS PROJECT IS CONSISTENT WITH THE RANCHO BERNARDO COMMUNITY PLAN AND GENERAL PLAN GUIDELINES AND WAS

NEEDED TO SERVE THE COMMUNITY AT FULL DEVELOPMENT.

SCHEDULED THIS PROJECT IS COMPLETE.

FUNDING: \$ 96,300 (CALTRANS)



TITLE: BERNARDO CENTER DRIVE (WEST) TRAFFIC SIGNAL INTERCONNECT

DEPARTMENT: TRANSPORTATION & STORM WATER PROJECT: T-19

COUNCIL DISTRICT: 5
CIP NO.: COMMUNITY PLAN: RANCHO BERNARDO

DESCRIPTION: THIS PROJECT PROVIDED FOR THE INTERCONNECTION OF THE TRAFFIC SIGNALS ALONG BERNARDO CENTER DRIVE FROM


AVENIDA ABEJA TO CLOUDCREST DRIVE.

JUSTIFICATION: THIS PROJECT IS CONSISTENT WITH THE RANCHO BERNARDO COMMUNITY PLAN AND GENERAL PLAN GUIDELINES AND WAS

NEEDED TO SERVE THE COMMUNITY AT FULL DEVELOPMENT.

SCHEDULED THIS PROJECT IS COMPLETE.

FUNDING: \$ 82,390 (CONGESTION MITIGATION AIR QUALITY)



TITLE: TRAFFIC SIGNAL INTERCONNECT AND CENTRAL COMMUNICATIONS

DEPARTMENT: TRANSPORTATION & STORM WATER PROJECT: T-20

COUNCIL DISTRICT: 5
CIP NO.: 62-327.0 COMMUNITY PLAN: RANCHO BERNARDO

DESCRIPTION: THIS PROJECT PROVIDED FOR TRAFFIC SIGNAL INTERCONNECT AND CENTRAL COMMUNICATIONS TO 37 TRAFFIC SIGNALS IN THE

RANCHO BERNARDO COMMUNITY.

JUSTIFICATION: THIS PROJECT IS CONSISTENT WITH THE RANCHO BERNARDO COMMUNITY PLAN AND GENERAL PLAN GUIDELINES AND WAS

NEEDED TO SERVE THE COMMUNITY AT FULL DEVELOPMENT.

SCHEDULED THIS PROJECT IS COMPLETE.

FUNDING: \$ 750,000 (CONGESTION MITIGATION AIR QUALITY)



TITLE: POMERADO ROAD TRAFFIC SIGNAL INTERCONNECT

DEPARTMENT: TRANSPORTATION & STORM WATER PROJECT: T-21

COUNCIL DISTRICT: 5

CIP NO.: 62-275.7 COMMUNITY PLAN: RANCHO BERNARDO

DESCRIPTION: THIS PROJECT PROVIDED FOR AN INTERCONNECT FOR THE TRAFFIC SIGNALS ALONG POMERADO ROAD FROM BERNARDO HEIGHTS

PARKWAY TO HIGHLAND VALLEY ROAD.

JUSTIFICATION: THIS PROJECT IS CONSISTENT WITH THE RANCHO BERNARDO COMMUNITY PLAN AND GENERAL PLAN GUIDELINES AND WAS

NEEDED TO SERVE THE COMMUNITY AT FULL DEVELOPMENT.

SCHEDULED THIS PROJECT IS COMPLETE.

\$ 88,595 (DEVELOPMENT IMPACT FEES)

\$ 538,595 TOTAL



TITLE: CAMINO DEL NORTE AT I-15 RAMP IMPROVEMENTS

DEPARTMENT: TRANSPORTATION & STORM WATER PROJECT: T-22

COUNCIL DISTRICT: 5

CIP NO.: COMMUNITY PLAN: RANCHO BERNARDO

DESCRIPTION: THIS PROJECT PROVIDED IMPROVEMENTS TO THE INTERCHANGE AT I-15 AND CAMINO DEL NORTE TO ACHIEVE DUAL LEFT TURN

LANES FROM CAMINO DEL NORTE ENTERING I-15 AND SELECTED RAMP WIDENINGS.

JUSTIFICATION: THIS PROJECT IS CONSISTENT WITH THE RANCHO BERNARDO COMMUNITY PLAN AND GENERAL PLAN GUIDELINES AND WAS

NEEDED TO SERVE NEW DEVELOPMENT.

SCHEDULED THIS PROJECT WAS COMPLETED BY SUBDIVIDER.

FUNDING: 9,515,000 (SUBDIVIDER)

1,967,000 (BLACK MOUNTAIN RANCH PFFP PROJECT NO.T-38)

\$ 11,482,000 TOTAL



WEST BERNARDO DRIVE AT BERNARDO CENTER DRIVE INTERSECTION

IMPROVEMENTS TITLE:

TRANSPORTATION & STORM WATER DEPARTMENT: PROJECT: T-23

COUNCIL DISTRICT: 5 CIP NO.: COMMUNITY PLAN:

RANCHO BERNARDO

DESCRIPTION: THIS PROJECT PROVIDED INTERSECTION IMPROVEMENTS TO PROVIDE ADDITIONAL RIGHT TURNS FROM BERNARDO CENTER

DRIVE TO WEST BERNARDO DRIVE, INCLUDING WIDENING.

JUSTIFICATION: THIS PROJECT IS CONSISTENT WITH THE RANCHO BERNARDO COMMUNITY PLAN AND GENERAL PLAN GUIDELINES AND WAS

NEEDED TO SERVE NEW DEVELOPMENT.

SCHEDULED THIS PROJECT WAS COMPLETED BY SUBDIVIDER.

FUNDING: \$ 701,450 (BLACK MOUNTAIN RANCH PFFP PROJECT NO. T-45)



TITLE: BERNARDO CENTER DRIVE FROM TOWNE CENTER DRIVE TO I-15

DEPARTMENT: TRANSPORTATION & STORM WATER PROJECT: T-24 COUNCIL DISTRICT: 5

CIP NO.: COMMUNITY PLAN: RANCHO BERNARDO

DESCRIPTION: THIS PROJECT WAS TO PROVIDE FOR RESTRIPING BERNARDO CENTER DRIVE FROM TOWNE CENTER DRIVE TO I-15.

JUSTIFICATION: THIS PROJECT WAS REMOVED DUE TO THE REDUCTION IN SCOPE WHICH IS OPERATIONAL AND, THEREFORE, INCLIGIBLE FOR DIF

FUNDING.

SCHEDULED REMOVED

FUNDING: \$ 20,612 (SUBDIVIDER)

REMOVED