### PROJECT: PB-21 COUNCIL DISTRICT: 6

COMMUNITY: PACIFIC BEACH

TITLE: BAYVIEW CAPEHART SITE – IMPROVEMENTS

DEPARTMENT: PARK AND RECREATION DEPARTMENT – OTHER PARKS COSTS: LAND

ENGR/CONSTR 200,000

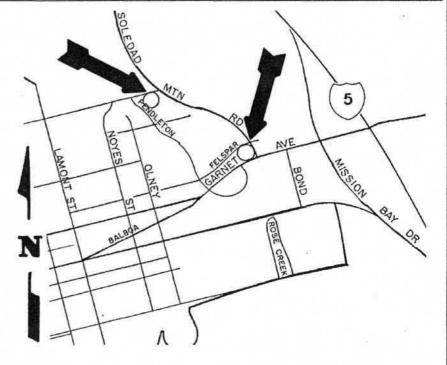
NDING: SOURCE EXPEN/ENG	CONT CONT	APPROP F	1994 F	(1995 FY	(1996 F)	(1997 F)	Y 1998 F	Y 1999
200,000 UNIDENTIFIED								
200,000 TOTAL	0	0	o	0	o	0	o	

DESCRIPTION: THIS PROJECT WILL PROVIDE FOR SOME RECREATIONAL AMENITIES, IRRIGATION, LANDSCAPING, PICNIC FACILITIES AND ACCESS FOR PERSONS WITH DISABILITIES AT THESE TWO OPEN SPACE PARK SITES. IMPROVEMENTS ALSO INCLUDE REVEGETATION WITH NATIVE PLANT MATERIALS.

<u>JUSTIFICATION</u>: THESE SITES AMOUNTING TO APPROXIMATELY SEVEN ACRES CAN ACCOMMODATE SOME PASSIVE RECREATIONAL OPPORTUNITIES IN A COMMUNITY AREA DEFICIENT IN PARKS.

SCHEDULE: DESIGN AND CONSTRUCTION WILL BE SCHEDULED WHEN FUNDING IS IDENTIFIED.

RELATIONSHIP TO GENERAL AND COMMUNITY PLANS: THIS PROJECT IS CONSISTENT WITH THE PACIFIC BEACH COMMUNITY PLAN AND THE CITY'S GENERAL PLAN GUIDELINES.



### PROJECT: PB-22 COUNCIL DISTRICT: 2,6

COMMUNITY: PACIFIC BEACH

## TITLE: ADDITIONAL PARKS (10 ACRES) - ACQUIRE AND DEVELOP

#### DEPARTMENT: PARK AND RECREATION DEPARTMENT - OTHER PARKS

LAND 11,000,000 ENGR/CONSTR 3,700,000

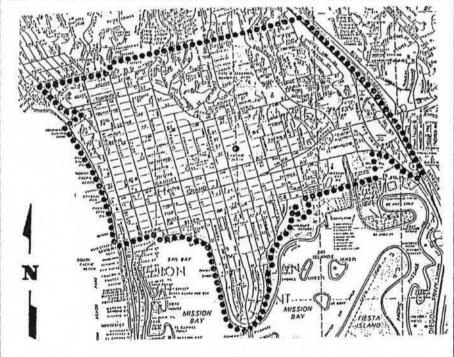
4,700,000 UNI		EXPEN/ENCUM	CONT APPROP	FY 1994	FY 1995	FY 1996	FY 1997	FY 1998	FY 1999
4,700,000 T	OTAL	0			0	0	0	0	

DESCRIPTION: THIS PROJECT WILL PROVIDE FOR THE ACQUISITION AND DEVELOPMENT OF 10 ACRES OF POPULATION BASED PARK LAND IN THE PACIFIC BEACH COMMUNITY PLAN AREA.

JUSTIFICATION: PACIFIC BEACH IS DEFICIENT IN POPULATION BASED PARK ACREAGE, AS INDICATED IN THE GENERAL PLAN GUIDELINES. THIS PROJECT WILL HELP TO REDUCE THAT DEFICIENCY.

SCHEDULE: LAND ACQUISITION, DESIGN, AND CONSTRUCTION WILL BE SCHEDULED WHEN FUNDING IS IDENTIFIED.

RELATIONSHIP TO GENERAL AND COMMUNITY PLANS: THIS PROJECT IS CONSISTENT WITH THE PACIFIC BEACH COMMUNITY PLAN AND THE CITY'S GENERAL PLAN GUIDELINES.



49

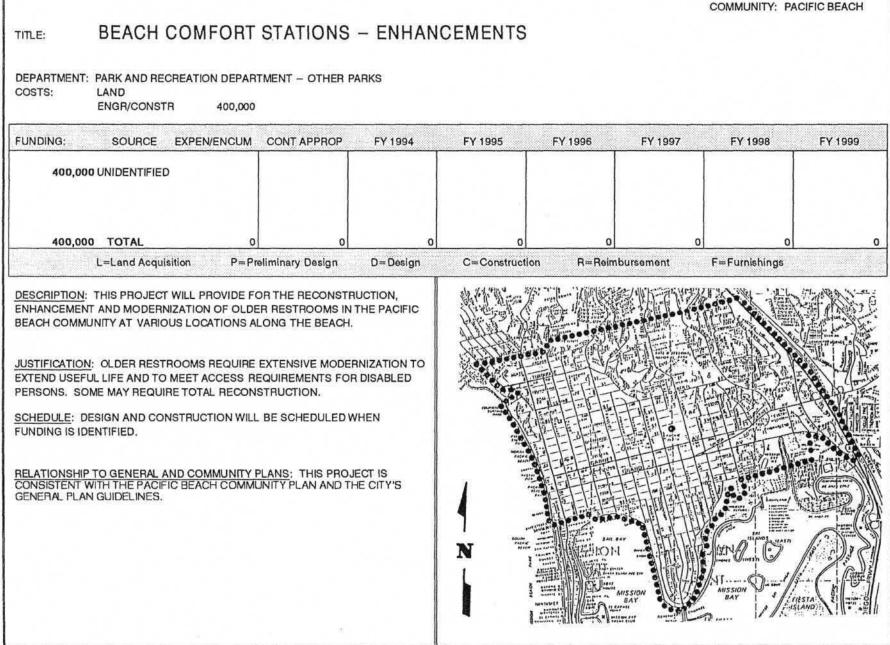
COSTS:

### PROJECT: PB-23 COUNCIL DISTRICT: 2,6

COMMUNITY: PACIFIC BEACH

### EXISTING PARKS - ADDITIONAL IMPROVEMENTS AS REQUIRED TITLE: DEPARTMENT: PARK AND RECREATION DEPARTMENT - OTHER PARKS COSTS: LAND ENGR/CONSTR 600,000 FUNDING: SOURCE EXPEN/ENCUM CONT APPROP FY 1994 FY 1995 FY 1996 FY 1997 FY 1998 FY 1999 600,000 UNIDENTIFIED 600,000 TOTAL 0 0 0 0 L=Land Acquisition P=Preliminary Design D=Design C=Construction R=Reimbursement F=Furnishings DESCRIPTION: THIS PROJECT WILL PROVIDE FOR ADDITIONAL IMPROVEMENTS OF VARIOUS PARKS IN THE PACIFIC BEACH COMMUNITY PLAN AREA WHICH ARE IN NEED OF MODERNIZATION, ENHANCEMENT, AND PROVISION OF ACCESS AND RECREATIONAL OPPORTUNITY FOR PERSONS WITH DISABILITIES. JUSTIFICATION: THIS PROJECT WILL EXTEND THE LIFE OF EXISTING FACILITIES AND WILL PROVIDE COMPLIANCE WITH THE AMERICANS WITH DISABLITIES ACT. SCHEDULE: PROJECTS WILL BE SCHEDULED WHEN FUNDING IS IDENTIFIED. RELATIONSHIP TO GENERAL AND COMMUNITY PLANS: THIS PROJECT IS CONSISTENT WITH THE PACIFIC BEACH COMMUNITY PLAN AND THE CITY'S GENERAL PLAN GUIDELINES. N AUSSION AUSSION

### PROJECT: PB-24 COUNCIL DISTRICT: 2,6 COMMUNITY: PACIFIC BEACH



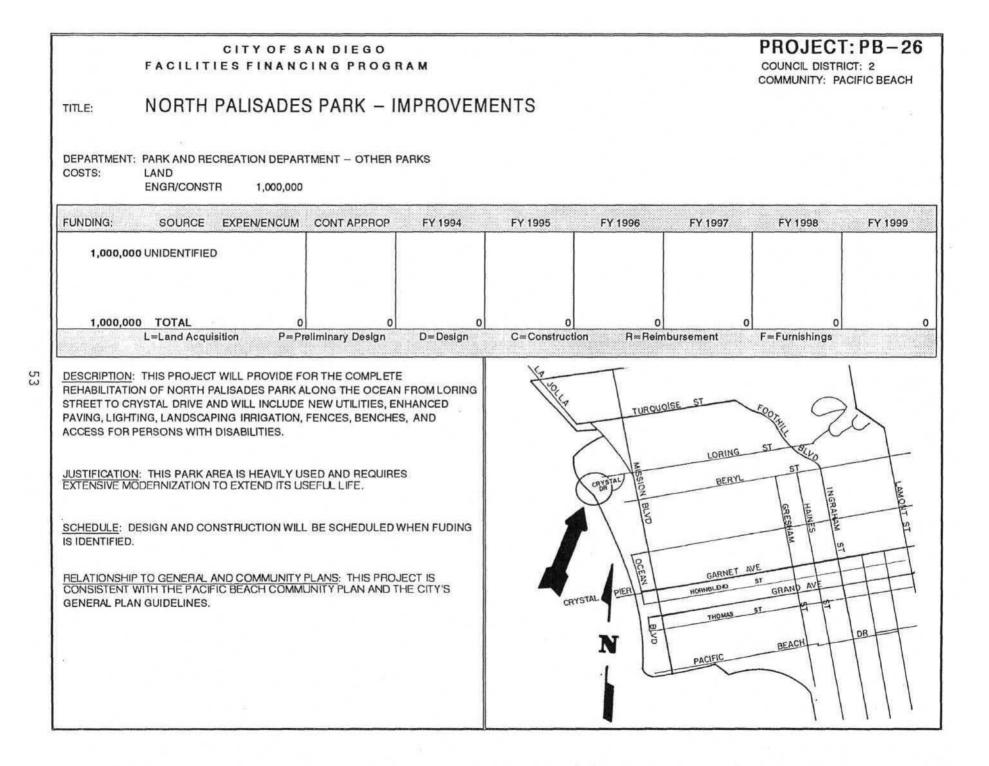
## PROJECT: PB-25

COUNCIL DISTRICT: 2 COMMUNITY: PACIFIC BEACH

#### TITLE:

### COASTAL EROSION PROTECTION – CRYSTAL PIER TO TOURMALINE CANYON PARK

DEPARTMENT: PARK AND RECREATION DEPARTMENT - OTHER PARKS COSTS: LAND ENGR/CONSTR 4,000,000 FUNDING: SOURCE EXPEN/ENCUM CONT APPROP FY 1994 FY 1995 FY 1996 FY 1997 FY 1998 FY 1999 4.000.000 UNIDENTIFIED 4.000.000 TOTAL 0 0 0 0 0 0 0 0 L=Land Acquisition P=Preliminary Design D=Design C=Construction R=Reimbursement F=Furnishings DESCRIPTION: THIS PROJECT WILL PROVIDE FOR COASTAL BLUFF EROSION PROTECTION ALONG THE OCEAN FROM THE NORTH SIDE OF CRYSTAL PIER TO TURQUOISE S TOURMALINE CANYON PARK. JUSTIFICATION: EROSION OF THE BLUFFS DUE TO WIND, RAIN AND PEDESTRIAN TRAFFIC IS A SERIOUS PROBLEM AND THREATENS THE INTEGRITY OF THE TOURMALINE BERYL BLUFF AREAS. SCHEDULE: PROJECT DESIGN AND CONSTRUCTION WILL BE SCHEDULED WHEN FUNDING IS IDENTIFIED. GARNET AVE RELATIONSHIP TO GENERAL AND COMMUNITY PLANS: THIS PROJECT IS CONSISTENT WITH THE PACIFIC BEACH COMMUNITY PLAN AND THE CITY'S st GRAND AV HORNBLEND GENERAL PLAN GUIDELINES. PIER CRYSTAL THOMAS DR BVD BEACH PACIFIL



# PROJECT: PB-27

COUNCIL DISTRICT: 2 COMMUNITY: PACIFIC BEACH

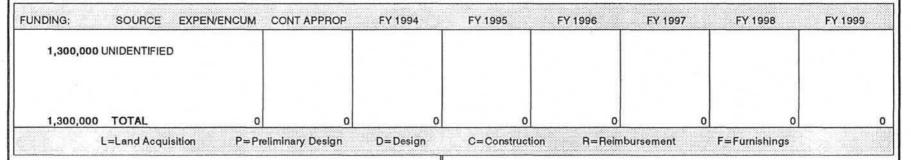
TITLE:

## PACIFIC BEACH MIDDLE SCHOOL – TURF (10 ACRES) AND SPORTSFIELD LIGHTING

#### DEPARTMENT: PARK AND RECREATION DEPARTMENT - OTHER PARKS

COSTS: LAND

ENGR/CONSTR 1,300,000



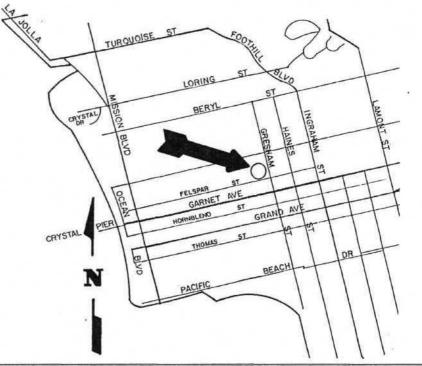
54

DESCRIPTION: THIS PROJECT WILL PROVIDE FOR THE DESIGN AND CONSTRUCTION OF TURFING AND SPORTS FIELD LIGHTING AT THE PACIFIC BEACH MIDDLE SCHOOL AT FELSPAR AND GRESHAM STREETS.

JUSTIFICATION: THIS PROJECT WILL PROVIDE FOR JOINT USE RECREATIONAL FACILITIES WITH SAN DIEGO CITY SCHOOLS IN A COMMUNITY PLAN AREA DEFICIENT IN POPULATION BASED PARK ACREAGE.

SCHEDULE: DESIGN AND CONSTRUCTION WILL BE SCHEDULED WHEN FUNDING IS IDENTIFIED.

RELATIONSHIP TO GENERAL AND COMMUNITY PLANS: THIS PROJECT IS CONSISTENT WITH THE PACIFIC BEACH COMMUNITY PLAN AND THE CITY'S GENERAL PLAN GUIDELINES.



### PROJECT: PB-28 COUNCIL DISTRICT: 6 COMMUNITY: PACIFIC BEACH

TITLE: CAMPLAND PARK – DEVELOPMENT

#### DEPARTMENT: PARK AND RECREATION DEPARTMENT - OTHER PARKS

COSTS: LAND

ENGR/CONSTR 2,000,000

IDING: SOURCE EXPI	EN/ENCUM CONT	APPROP F	Y 1994 F	Y 1995 F	(1996 FY	1997 FY	1998 F	Y 1999
2,000,000 UNIDENTIFIED								
2,000,000 TOTAL	0	0	0	0	o	o	0	
L=Land Acquisition	P=Preliminary	/ Design D=	=Design C	=Construction	R=Reimbursem	ent F≕Fur	nlshings	

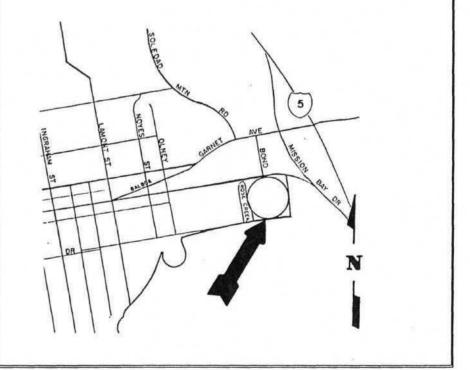
55

DESCRIPTION: THIS PROJECT WILL PROVIDE FOR THE DESIGN AND CONSTRUCTION OF A PUBLIC PARK FACILITY ON THE EXISTING CAMPLAND SITE NORTH OF MISSION BAY PARK ADJACENT TO ROSE CREEK.

JUSTIFICATION: WHEN THE DEANZA CORPORATION LEASE EXPIRES AND A NEW LAND USE PROPOSAL IS APPROVED, THIS AREA WILL RETURN TO PUBLIC PARK USE.

SCHEDULE: DESIGN IS DEPENDENT UPON THE LESSEE AND CITY NEGOTIATIONS. DESIGN AND CONSTRUCTION WILL BE SCHEDULED WHEN FUNDING IS IDENTIFIED.

RELATIONSHIP TO GENERAL AND COMMUNITY PLANS: THIS PROJECT IS CONSISTENT WITH THE PACIFIC BEACH COMMUNITY PLAN AND THE CITY'S GENERAL PLAN GUIDELINES.



### PROJECT: PB-28A

COUNCIL DISTRICT: 6 COMMUNITY: PACIFIC BEACH

TITLE:

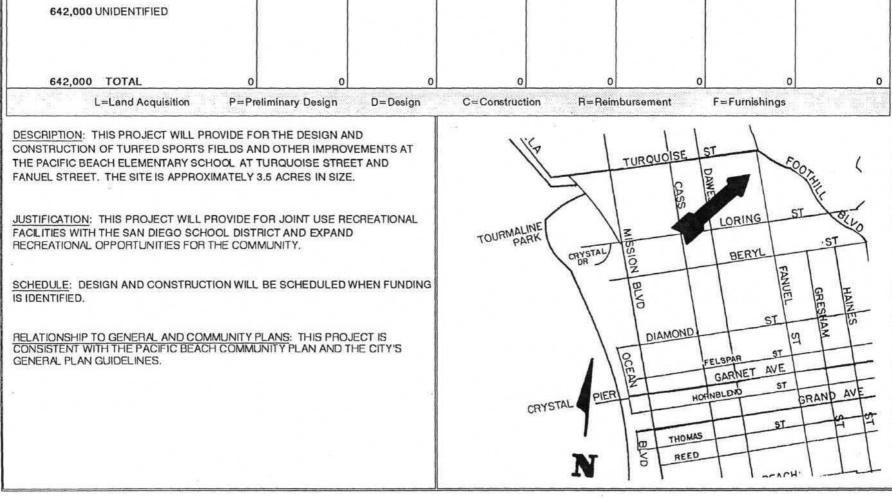
### BAYVIEW TERRACE ELEMENTARY SCHOOL - TURF AND SPORTS FIELD LIGHTING

DEPARTMENT: PARK AND RECREATION DEPARTMENT COSTS: LAND ENGR/CONSTR 1,175,000 FUNDING: SOURCE EXPEN/ENCUM CONT APPROP FY 1994 FY 1995 FY 1996 FY 1997 FY 1998 FY 1999 1.175.000 UNIDENTIFIED 1.175.000 TOTAL 0 0 0 0 0 0 0 F=Furnishings L=Land Acquisition P=Preliminary Design D=Design C=Construction **B**≈Reimbursement DESCRIPTION: THIS PROJECT WILL PROVIDE FOR THE TURFING AND LIGHTING OF APPROXIMATELY 6.2 ACRES OF THE BAYVIEW TERRACE FLEMENTARY SCHOOL LOCATED ON GRAND AVENUE AND CULVER STREET. JUSTIFICATION: THIS PROJECT WILL PROVIDE FOR JOINT USE RECREATIONAL FACILITIES WITH THE SAN DIEGO SCHOOL DISTRICT AND EXPAND RECREATIONAL OPPORTUNITIES FOR THE COMMUNITIES. 5 000 SCHEDULE: DESIGN AND CONSTRUCTION WILL BE SCHEDULED WHEN FUNDING IS IDENTIFIED. RELATIONSHIP TO GENERAL AND COMMUNITY PLANS: THIS PROJECT IS CONSISTENT WITH THE PACIFIC BEACH COMMUNITY PLAN AND THE CITY'S GENERAL PLAN GUIDELINES. ion 

### PROJECT: PB-28B COUNCIL DISTRICT: 2

COMMUNITY: PACIFIC BEACH

#### PACIFIC BEACH ELEMENTARY SCHOOL - TURFING & MISCELLANEOUS IMPROVEMENTS TITLE: DEPARTMENT: PARK AND RECREATION DEPARTMENT - OTHER PARKS COSTS: LAND ENGR/CONSTR 642,000 FUNDING: EXPEN/ENCUM CONT APPROP FY 1994 FY 1995 FY 1996 FY 1997 FY 1998 FY 1999 SOURCE



### PROJECT: PB-28C COUNCIL DISTRICT: 6

FY 1999

0

N

COMMUNITY: PACIFIC BEACH

#### **ROSE CREEK CHANNEL – ENHANCEMENT** TITLE: DEPARTMENT: PARK AND RECREATION DEPARTMENT COSTS: LAND ENGR/CONSTR 355,000 FUNDING: SOURCE EXPEN/ENCUM CONT APPROP FY 1994 FY 1995 FY 1996 FY 1997 FY 1998 355,000 UNIDENTIFIED 355,000 TOTAL 0 0 0 0 0 0 0 L=Land Acquisition C=Construction F=Furnishings P=Preliminary Design D=Design R=Reimbursement DESCRIPTION: THIS PROJECT WILL PROVIDE FOR THE ENHANCEMENT OF THE ROSE CREEK CHANNEL FROM 1-5 ON THE NORTH TO GRAND AVENUE ON THE SOUTH. IMPROVEMENTS WILL INCLUDE TRAIL RECONSTRUCTION, LANDSCAPING, SECURITY LIGHTING, WASTE RECEPTACLES, IRRIGATION, BENCHES (OR STOOLS), TWO INTERPRETIVE CENTERS AND NATIVE VEGETATION ENCHANCEMENT. AN AGREEMENT WITH THE FEDERAL GOVERNMENT MAY BE REQUIRED TO PROVIDE IMPROVEMENTS. PERIO 5 JUSTIFICATION: THIS PROJECT WILL EXPAND RECREATIONAL AND EDUCATIONAL OPPORTUNITIES FOR THE COMMUNITY AND WILL PROVIDE AN OYE ENHANCED AREA FOR PASSIVE ACTIVITY, WALKING, VIEWING AND BICYCLING. AMO 5 BOND SCHEDULE: DESIGN AND CONSTRUCTION WILL BE SCHEDULED WHEN FUNDING IS IDENTIFIED. 102 AVE BALBOA GRAND OP1 RELATIONSHIP TO GENERAL AND COMMUNITY PLANS: THIS PROJECT IS CONSISTENT WITH THE PACIFIC BEACH COMMUNITY PLAN AND THE CITY'S GENERAL PLAN GUIDELINES. л

