

# Public Facilities Financing Plan

# Fiscal Year 2002





THE CITY OF SAN DIEGO

June 2002 Planning Department Facilities Financing

# RESOLUTION NUMBER R- 296625 ADOPTED ON JUN 0 4 2002

RESOLUTION OF THE COUNCIL OF THE CITY OF SAN DIEGO APPROVING THE LA JOLLA PUBLIC FACILITIES FINANCING PLAN.

BE IT RESOLVED, by the Council of the City of San Diego, that it approves the document titled "La Jolla Public Facilities Financing Plan, Fiscal Year 2002, dated April 2002, a copy of which is on file in the office of the City Clerk as Document No. RR-296625

APPROVED: CASEY GWINN, City Attorney

By

Kristin Schenone Deputy City Attorney

KS:mm 04/30/02 Or.Dept:Plann. R-2002-1518 Form=fbaplanr.frm

(R-2004-796)

# RESOLUTION NUMBER R- 298884 ADOPTED ON FEB 0'9 2004

A RESOLUTION OF THE COUNCIL OF THE CITY OF SAN DIEGO APPROVING AN AMENDMENT TO THE LA JOLLA PUBLIC FACILITIES FINANCING PLAN.

BE IT RESOLVED, by the Council of the City of San Diego, that it approves the amended "La Jolla Public Facilities Financing Plan Fiscal Year 2002," dated June 2002, as amended February 2004, a copy of which is on file in the office of the City Clerk as Document No. RR-29884, which amendment adds Project T13, the Bird Rock Traffic Management Plan, at an estimated cost of \$3,792,000.

APPROVED: CASEY GWINN, City Attorney

Deborah Engel-Brodie

Deputy City Attorney

DEB:cdk

01/26/04

Or.Dept:Plan.

R-2004-796

R-2004-795 (comp.)

R-2004-797 (comp.)

# RESOLUTION NUMBER R- 298885 ADOPTED ON FEB 0 9 2004

A RESOLUTION OF THE COUNCIL OF THE CITY OF SAN DIEGO RESCINDING THE EXISTING DEVELOPMENT IMPACT FEE SCHEDULE AND ESTABLISHING A NEW DEVELOPMENT IMPACT FEE SCHEDULE FOR ALL PROPERTIES WITHIN THE LA JOLLA COMMUNITY.

BE IT RESOLVED, by the Council of the City of San Diego, that it rescinds the existing Development Impact Fees [DIF] for the La Jolla Community.

BE IT FURTHER RESOLVED, that the DIF fee schedule contained in the amended La

Jolla Public Facilities Financing Plan, Fiscal Year 2002, as adopted and approved on

FEB 0 9 2004, by Resolution No. R-298884 [R-2004-796], is declared to be an appropriate and applicable development impact fee schedule [DIF] for all properties within the La Jolla Community.

BE IT FURTHER RESOLVED, that the Docket Supporting Information [City Manager's Report No. O4-28], including all exhibits and attachments thereto, and the text contained in the amended La Jolla Public Facilities Financing Plan, a copy of which is on file in the office of the City Clerk as Document No. RR-29884 [R-2004-796] are incorporated by reference into this resolution as support and justification for satisfaction of findings required pursuant to California Government Code sections 66001(a) and 66001(b) for imposition of DIFs. Specifically, it is determined and found that this documentation:

- 1. Identifies the purpose of the DIF;
- 2. Identifies the use to which the DIF is to be put;

- 3. Demonstrates how there is a reasonable relationship between the DIF's use and the type of development project on which the DIF is imposed; and
- 4. Demonstrates how there is a reasonable relationship between the need for the public facility and the type of development project on which the DIF is imposed.

APPROVED: CASEY GWINN, City Attorney

Deborah Engel Brodie

Deputy City Attorney

DEB:cdk

01/26/04

Or.Dept:Planning

R-2004-797

R-2004-795 (comp.)

R-2004-796 (comp.)

#### Mayor

Dick Murphy

#### City Council

Scott Peters, Council District 1
Byron Wear, Council District 2
Toni Atkins, Council District 3
George Stevens, Council District 4

Brian Maienschein, Council District 5 Donna Frye, Council District 6 Jim Madaffer, Council District 7 Ralph Inzunza, Council District 8

#### City Attorney's Office

Casey Gwinn, City Attorney Rick Duvernay, Department Attorney

#### City Manager's Office

Michael Uberuaga, City Manager P. Lamont Ewell, Assistant City Manager

#### Planning Commission

William Anderson, Commissioner

Bruce Brown Patricia Butler Kathleen Garcia Anthony Lettieri Barry Schultz Geralda Stryker

#### Planning Department

Gail Goldberg, A.I.C.P., Planning Director Gary Halbert, Chief Deputy Director

#### Facilities Financing

Charlene M. Gabriel, Program Manager
Pamela Bernasconi, Supervising Project Manager
John Tracanna, Supervising Project Manager
Vicki Burgess, Project Manager
Jennifer Carroll, Project Manager
Leon McDonald, Principal Engineering Aide

#### La Jolla Community Planning Association

Claude Anthony Marengo, President Walt Hall Miriam Kirby, Vice President Doug Holmes Mark Bucon, Secretary Deborah Marengo Gunter Hirsch, Treasurer Marty McGee David Abrams Edward Mracek Simon Andrews Dale Naegle Joost Bende Charles Spitzer Chuck Berke Gerald Starek Tony Crisafi Hal White

## **Table of Contents**

Summary			 	. 1
General				
Development Forecast and Analysis				
Periodic Revision				
Terrodic Revision			 	
Existing Public Facilities & Future Needs			 	. 2
Transportation				
Park and Recreation				
Library				
Fire Protection				
Police Protection				
Summary of Public Facilities Needs			 	3
La Jolla - Public Facilities Financing Plan				5
Financing Strategy				
General Assumptions and Conditions				
Development Impact Fee Determination				
Background				
Distribution of Project Costs and Fee Determination				
Transportation				
Park and Recreation				
Library				
Fire Facilities			 • •	10
Development Impact Fee Schedule	•••		 * 1	11
La Jolla Community Planning Association Priority List			 • •	12
Figure 1 - Capital Improvements Program		٠.,	 	15
Table 1 - La Jolla Facilities Summary				17
Transportation				
Park and Recreation				
Library				
Fire				
A MAN			 	00

# La Jolla Summary

#### General

The PROGRESS GUIDE AND GENERAL PLAN for the City of San Diego recommends division of the City into planning areas which are designated as Urbanized, Planned Urbanizing and Future Urbanizing areas. Urbanized areas include the central portion of San Diego as well as the remaining older sections of the City. Planned Urbanizing areas consist of newly developing communities. Future Urbanizing areas include land which is primarily undeveloped.

The La Jolla community planning area is an Urbanized area. This document is an updated revision of the first La Jolla Public Facilities Financing Plan which was adopted by the City Council in January 1995 and sets forth the major public facilities needs in the areas of transportation (streets, storm drains, traffic signals, etc.), libraries, park and recreation facilities, and fire stations.

The facilities listed in this Financing Plan will be needed over the next approximately twenty years when the ultimate build-out of the community is expected. The La Jolla Public Facilities Financing Plan is a guide for future development within the community and serves to determine the public facility needs reflected in this document. The City Council has previously adopted impact fees to help mitigate the cost of the public facilities necessitated by development in the community. Impact fees for residential development were adopted on August 4, 1987, by Resolution #R-269019, and commercial/industrial development fees were adopted on September 14, 1987, by Resolution #R-269274.

#### **Development Forecast and Analysis**

The La Jolla Community Plan is a comprehensive policy guide for the physical development of the Community. The La Jolla Community is generally bounded on the north by the University of California San Diego (UCSD) and Gilman Drive, on the east by Gilman Drive, on the south by the community of Pacific Beach, and on the west by the Pacific Ocean.

The La Jolla Community, totaling approximately 5,718 acres, is developing in accordance with the La Jolla Community Plan, adopted in 1995. Currently, the La Jolla Community contains approximately 10,733 single family detached units and mobile homes, and 4,286 multiple family dwelling units, with a total population of 31,834.

An analysis of present and projected development, and using the community plan as a guide indicates that, over the next approximate twenty-year period, approximately 209 additional residential dwelling units will be constructed.

#### **Periodic Revision**

To ensure that this program maintains its viability, this plan may be periodically revised to include, but not necessarily limited to, Council changes (amendments) to the Community Plan.

## **Existing Public Facilities & Future Needs**

#### **Transportation**

La Jolla is served by a transportation network which consists of automobile and public transportation systems, a bicycle system, and a pedestrian circulation system. Provision of adequate transportation facilities has been a continuing process of providing those facilities to support the needs of future development.

Transportation improvements in La Jolla are dictated by traffic volume. Improvements will be funded through a combination of Development Impact Fees (DIF), grants and other funding sources yet to be determined.

#### Park and Recreation

The La Jolla community is currently served by one population-based community park, La Jolla Community Park. Neighborhood parks in the community include Bird Rock, Cliffridge, Ellen Browning Scripps, Kellogg Park and La Jolla Athletic Field, and La Jolla's mini-parks include Laureate (Mata), Starkey, Union Place Circle, and Via Del Norte. There are five joint use areas: Bird Rock Elementary, Decatur Athletic Field, La Jolla Elementary, La Jolla High, and Torrey Pines Elementary, and numerous resource parks: Calumet, Charlotte, Coast Boulevard, Hermosa Terrace, La Jolla Hermosa, La Jolla Shores, La Jolla Strand, Marine Street, Nicholson's Point, San Diego-La Jolla Underwater Park, Torrey Pines, Tourmaline Surfing Park and Windansea.

Based on the City of San Diego Progress Guide and General Plan standards for population-based park acreage, with a current population of 31,834, park acreage is deficient.

As additional dwelling units are constructed, the resulting residents will require park or parklike facilities to serve them. The possibility of developing joint-use facilities with the San Diego Unified School District is encouraged. The Park and Recreation Department and the San Diego Unified School District have recently established standards which require that the minimum size of a joint-use area must contain two (2) useable acres to accommodate turf in a configuration acceptable for softball and multi-sports use.

#### Library

Three City of San Diego branch libraries are located within the vicinity of the La Jolla Community (La Jolla, Pacific Beach and North Clairemont). The 10,000 square foot Riford/La Jolla Branch library was built in 1989. It is currently the only library within the community area boundaries.

The La Jolla Community Planning Association (LJCPA) has requested that this branch library be expanded to accommodate the increased population as well as renovated to provide technology capabilities. A private group is coordinating fundraising for this project.

#### **Fire Protection**

Fire Protection for La Jolla is provided by Station No. 9, located on Torrey Pines Road at Ardath Lane, Station No. 13, located on Nautilus Street at Fay Avenue, and Station No. 16, located on Via Casa Alta at La Jolla Scenic Drive South. Station Nos. 21 in Pacific Beach, 27 in North Clairemont and 35 at 4285 Eastgate Mall provide additional support.

#### **Police Protection**

The La Jolla Community is served by the San Diego Police Department's Northern Division, located at 4275 Eastgate Mall. In addition to this police substation, there is one police storefront in the community, located at the La Jolla Recreation Center, 615 Prospect Street.

## **Summary of Public Facilities Needs**

The following Figure and Table summarizes the facility needs of the La Jolla Community. Figure 1 illustrates general locations for the projects described. Table 1 reflects both long range needs and those reflected in the current Council adopted Capital Improvements Program (CIP). These projects are more fully described in Appendix A.

The near term needs listed in Table 1 are subject to annual revisions in conjunction with Council adoption of the Annual Capital Improvements Program Budget. Depending on priorities and availability of resources, substantial changes from year to year are possible.

La Jolla Public Facilities Financing Plan

# La Jolla - Public Facilities Financing Plan

#### **Financing Strategy**

The City of San Diego has a variety of potential funding sources for financing public facilities which will be provided in part by developers as part of the subdivision process. Potential other methods for financing public facilities are listed below:

- A. DEVELOPMENT IMPACT FEES (DIF)
- B. TRANSNET, GAS TAX
- C. ASSESSMENT DISTRICTS
- D. LANDSCAPING AND LIGHTING ACTS
- E. GENERAL OBLIGATION BOND ISSUES
- F. CERTIFICATES OF PARTICIPATION (COP)
- G. LEASE REVENUE BONDS
- H. BUSINESS LICENSE TAX REVENUE\*
- I. CAPITAL OUTLAY (LEASE REVENUE)
- J. COMMUNITY DEVELOPMENT BLOCK GRANT (CDBG)
- K. FRANCHISE FEE REVENUE\*
- L. LOCAL TRANSPORTATION FUND
- M. MOTOR VEHICLE LICENSE FEE (MVLF) REVENUE\*
- N. PARKING VIOLATION REVENUE\*
- O. PARKING METER REVENUE\*
- P. PARK SERVICE DISTRICT FEES (PSD)
- Q. PROPERTY TAX REVENUE\*
- R. TRANSIENT OCCUPANCY TAX (TOT)\*
- S. ANNUAL ALLOCATIONS
- T. PRIVATE CONTRIBUTIONS
- U. UTILITY USERS TAX
- V. SPECIAL TAXES FOR FIRE AND POLICE PROTECTION
- W. SPECIAL TAXES FOR PUBLIC LIBRARIES
- X. PARK AND PLAYGROUND ACT OF 1909
- Y. GRANTS

A. DEVELOPMENT IMPACT FEES (DIF) - Development impact fees are a method whereby the impact of new development upon the infrastructure is assessed, and, a fee system developed and imposed on developers to mitigate the impact of new development. DIF cannot be used for existing development's share. Impact fees are collected at the time of building permit issuance. Funds collected are deposited in a special interest bearing account and can only be used for identified facilities serving the community in which they were collected. As sufficient funds are collected, the City proceeds with a construction program. Use of impact fees is one of the financing methods recommended for La Jolla.

<sup>\*</sup>These funds are currently allocated for general City operations, but may be used for capital improvements.

- B. TRANSNET, GAS TAX, and other programs such as a state-local partnership program may provide funds for community transportation projects. These funds will be allocated annually and may be used to fund a portion of the long-range capital need for future transportation improvements in La Jolla.
- C. ASSESSMENT DISTRICTS Special assessment financing, using 1913/1915 Assessment Acts or a Mello-Roos District could be used as a supplementary or alternative method of financing some facilities. A Mello-Roos District requires a 2/3 approval vote for passage. Other assessment districts generally require the support of the majority of the community. If an assessment is subject to Proposition 218, it would require a 2/3 vote.
- D. LANDSCAPING AND LIGHTING ACTS Funds may be used for parks, recreation, open space, installation/construction of planting and landscaping, street lighting facilities, and maintenance. These ballot measures require 2/3 voter approval for passage.
- E. GENERAL OBLIGATION BOND ISSUES Cities, counties and school districts may issue these bonds to finance land acquisition and capital improvements. The bonds are repaid with the revenues from increased property taxes. Bond issuance require 2/3 voter approval for passage.
- F. CERTIFICATES OF PARTICIPATION (COP) These funds may only be used for land acquisition and capital improvements. City Council approval is required and a funding source for Debt Service must be identified.
- G. LEASE REVENUE BONDS These funds may only be used for capital improvements. City Council approval is required.
- H. BUSINESS LICENSE TAX REVENUE These funds are currently allocated for general City operations; but, may be used for capital improvements. City Council approval is required.
- CAPITAL OUTLAY (LEASE REVENUE) These funds are to be used for capital improvements. City Council approval is required.
- J. COMMUNITY DEVELOPMENT BLOCK GRANT (CDBG) This is a Federal grant that is applied for annually. Applications are reviewed annually; City Council and HUD approval are required.
- K. FRANCHISE FEE REVENUE The City collects franchise funds from San Diego Gas and Electric and cable companies for use of City right of way. These funds are currently allocated for general City operations; but, may be used for capital improvements. City Council approval is required.

- L. LOCAL TRANSPORTATION FUND These funds are applied for and are used only for bikeway projects. City Council and Federal approval are required.
- M. MOTOR VEHICLE LICENSE FEE (MVLF) REVENUE The State allocates a portion of vehicle license fee revenue to local governments. These funds are currently allocated for general City operations; but, may be used for capital projects. City Council approval is required.
- N. PARKING VIOLATION REVENUE These funds are currently allocated for general City operations; but, may be used for capital improvements. City Council approval is required.
- O. PARKING METER REVENUE These funds are currently allocated for general City operations; but, may be used for capital improvements. City Council approval is required.
- P. PARK SERVICE DISTRICT FEE (PSD) This fee is charged at the subdivision level and can only be used for parks and park improvements. City Council approval is required.
- Q. PROPERTY TAX REVENUE Property owners are taxed one percent of the assessed value of the property. The City receives approximately 17 percent of the one percent. These funds are currently allocated for general City operations; but, may be used for capital improvements. City Council approval is required.
- R. TRANSIENT OCCUPANCY TAX (TOT) The City's hotel tax is 10.5 percent and is currently allocated to eligible (tourist related) organizations that request funding annually and to tourist related City activities; but, may be used for capital improvements. City Council approval is required.
- S. ANNUAL ALLOCATIONS In the years prior to the passage of Proposition 13, the City was able to respond to community facility needs by using a portion of sales tax revenue to support the Capital Improvements Program. This has not been possible for some time. However, if other revenues are increased, annual allocations could again be used to fund some capital facilities. This is a recommended method of funding some park and recreation facilities and transportation improvements. City Council approval is required.
- T. PRIVATE CONTRIBUTIONS Any private donations received by the City for capital improvements. City Council approval is required.

Potential methods for financing public facilities are described below:

U. UTILITY USERS TAX - These funds may be used for any general City operation or capital improvement. These require 2/3 voter approval for passage.

- V. SPECIAL TAXES FOR FIRE AND POLICE PROTECTION These funds may only be used for fire and police activities. These require 2/3 voter approval for passage.
- W. SPECIAL TAXES FOR PUBLIC LIBRARIES These funds may only be used for libraries and library improvements. These require 2/3 voter approval for passage.
- X. PARK AND PLAYGROUND ACT OF 1909 These funds may be used for parks, urban open-space land, playground, and library facilities. These require 2/3 voter approval for passage.
- GRANTS Grants are available and applied for to federal government, state and other agencies.

#### **General Assumptions and Conditions**

In connection with the application of the following methods of financing, these general assumptions and conditions would apply:

- Developers will be required to provide facilities normally provided within the subdivision process as a condition of subdivision approval, including but not limited to traffic signals.
- Abutting property owners are responsible for frontage improvements such as sidewalks, curbs and gutters.
- The DEVELOPMENT IMPACT FEE will be paid by the developer at the time of building permit issuance.
- DEVELOPMENT IMPACT FEE funds collected will be placed in a separate trust fund with interest earnings accumulated for use in the community planning area for identified facilities.

# **Development Impact Fee Determination**

#### **Background**

In late 1987, staff developed and recommended impact fees for 28 urbanized communities. The City Council adopted the recommended fees, including those for the La Jolla Community planning area, to mitigate the impact of new development on public facilities. All undeveloped and underdeveloped parcels are subject to development impact fees.

Monies collected are placed in City interest-accruing funds, to be used only for capital improvements in the La Jolla Community.

The La Jolla Community Plan area is almost fully developed. Since the community is near build out, the fees will provide only a small portion of the financing needed for the facilities. Thus, the majority of the required public improvements will have to be provided through special funding mechanisms other than Development Impact Fees.

#### Distribution of Project Costs and Fee Determination

Development of the actual DIF to be imposed is based on the extent or degree to which each type of development generates a demand for, or receives benefit from the various existing public facilities. For example, all development generates vehicular traffic and thus, on an equitable basis, should share in the cost of transportation projects.

Development Impact Fees were determined for the various categories of needed public facilities on the basis of total amount of development at community plan build-out and on the basis of additional public facilities needed at community plan build-out. The impact fee base includes all project needs except those identified as subdivider funded. The fees also include a 5% charge to cover City administrative costs.

#### Transportation

There is a clear relationship between the use of transportation facilities and the generation of vehicular trips based upon land use. In the report "San Diego Traffic Generators," authored by CALTRANS and SANDAG, the traffic generated by various classes of use is detailed. This report summarizes data collected at major regional traffic generators as well as neighborhood and local traffic generators in the San Diego area. Traffic counts taken at each facility are related to various characteristics of the facility such as size, type of use, number of employees, floor area, parking spaces, or number of persons. For impact fee purposes, multi-family residential development is assumed for La Jolla (and all other urbanized communities). The residential portion of the impact fee reflects an average daily trip factor (ADT) of seven as a basis for determining the impact fee. A considerable range has been found for traffic generation in non-residential developments depending on the character and use of the property. Non-residential land uses typically generate between 100 to 900 average daily trips per acre. For non-residential development in the La Jolla Community, average daily trips were used.

Using the approved land use intensity and trip generation rates, the total number of trips at community plan build-out is estimated to be 266,596. An analysis of the DIF eligible street improvements required at community build-out (estimated costs in FY 2002 dollars) totaling \$43,363,111. This amount includes \$14,896,000 for a public parking structure, to be charged to commercial development only. The cost per average daily trip for transportation facilities to be paid by commercial development, including administrative costs, is \$171 per trip. The cost per average daily trip for transportation

facilities to be paid by residential development, including administrative costs, is \$112 per trip, resulting in a per-unit cost of \$784 per dwelling unit. The fee per dwelling unit is calculated using the average daily trip rate factor of seven. These amounts will be paid by all future development.

#### Park and Recreation

Park and Recreation needs are based on population derived from the number of dwelling units in the community. The Park and Recreation Department has identified projects needed in the La Jolla Community at build-out. These are shown in Table 1 and in detail in Appendix A.

Allocating total park and recreation facility costs of \$51,755,085 to the residential development at build-out of 15,228 units, results in an impact fee, including administrative costs, of \$3,569 per unit.

#### Library

Library needs are based on population which is derived from the number of dwelling units estimated at build out. Therefore, only residential developments are charged development impact fee for libraries.

The existing branch library is proposed to be expanded from 10,000 square feet to approximately 25,000 square feet. The existing library parking lot will require expansion to meet current and future needs and is reflected in this plan. Allocating total library requirements only to residential property results in a library impact fee of \$293 per dwelling unit. This was calculated by dividing total library requirements of \$4,243,702 by 15,228 the number of residential dwelling units at build-out.

#### Fire Facilities

The Fire Station portion of the impact fee relates to the cost of providing fire facilities to adequately provide fire protection services to both residential and non-residential development within the community. Residential impact fees are based on an average cost per dwelling unit. The average cost per 1,000 square feet of gross building area is used to determine fees for non-residential development.

The Fire Department has identified one fire station serving the La Jolla area as needing renovation/reconstruction. One station in Pacific Beach is in need of a permanent facility and a new station is needed there to service increasing demands for fire services. Only a portion of the costs of these two stations can be fairly allocated to La Jolla. Using the total amount of development, both residential and non-residential (approximately 21,762,000 square feet), and the La Jolla proportionate share of needed fire facilities (\$3,072,000), the resulting impact fee is \$148 per residential dwelling unit and \$148 per thousand square feet of non-residential development.

# Development Impact Fee Schedule

The resulting impact fees for the La Jolla community planning area are as follows:

R	ESIDEN	TIAL PF	ROPER	ГУ	COMMERÇIAL/INDUSTRIAL			
Transportation	Park& Rec	Library	Fire	Total per Residential Unit	Transportation	Fire		
\$ Per Residential Unit					\$/Trip	1000 sq.ft. of Gross Building Area (GBA)		
\$784	\$3,569	\$293	\$148	\$4,794	\$171	\$148		

# La Jolla Community Planning Association Priority List

#### **Top Priority**

T12 Public Parking Structure
T4 \*Prospect Street Pedestrian Promenade
\*Stop drainage across La Jolla Shores
\*Draper/Eads Ave. Bikeway
\*Widen sidewalks at busy intersections in downtown

#### **High Priority**

\*Install traffic islands in downtown
Beautify entryways into La Jolla

T1 \*Ardath, Torrey Pines, La Jolla Shores Intersection

T8 \*Traffic Signal Improvements/Installations

T9 \*Streets, Gutters, Curbs

P17 \*Coastal Park Improvements

VISTA program

Plant street trees throughout La Jolla

Landscape public property throughout La Jolla

Streetscape improvements throughout La Jolla (benches, newspaper rack enclosures etc.)

#### Standard Priority

T11	*Architectural Barrier Removal
T10	Storm Drains
	Install medians with landscape on significant streets
P10	*Beach Showers
P12	*Tourmaline Surfing Park Comfort Station
P13	*Coast Boulevard Park Acquisition
P15	Coast Boulevard Walkway Improvements
P16	Ellen Browning Scripps Park Improvements
P18	Nautilus Neighborhood Park Development
P19	Nautilus Neighborhood Park - New Swimming Pool
P20	Neighborhood/Mini-Park Acquisition
P22	La Jolla Cove Comfort Station Improvements
P23	Children's Pool - Lifeguard Station and Restroom Improvements
P24	Soledad Park Comfort Station
L1	Florence Riford/La Jolla Branch Library Expansion
L2	Library Parking Lot (community does not support use of DIF here)

#### Standard Priority (continued)

\*All Proposed Bikeways
Decorative Paving in Crosswalks in Commercial Districts
Relocate sewage pump away from Children's Pool
\*Install bus shelters without advertising
Install energy dissipating devices on outfalls

#### Lower Priority

Pl	Cliffridge Park -Ballfield Lighting
P3	*Kellogg Park Improvements
P4	*Kellogg Park Phase II Development
P6	La Jolla Elementary School -Ball Field Lighting
P7	Decatur Athletic Field Improvements
P9	Fay Avenue Enhancements
P11	*Soledad Park Improvements
F1	Fire Station #13
F3	Fire Station #21
F4	Fire Station #45

<sup>\*</sup>Facilities identified by the community needed due in part to La Jolla's significance as a visitor destination.

**Note 1:** Capital Facilities identified by numbers, Non-Capital Facilities not identified by numbers.

Note 2: The La Jolla community does not recommend use of DIF funds for standard or lower priority projects.

La Jolla Public Facilities Financing Plan

# Figure 1 LA JOLLA LEGEND Transportation Park & Rec Fire Library PACIFIC OCEAN CAPITAL IMPROVEMENTS PROGRAM

La Jolla Public Facilities Financing Plan

#### TABLE 1 LA JOLLA - FACILITIES SUMMARY FISCAL YEAR 2002 PROJECT PAGE **ESTIMATED** BASIS FOR IDENTIFID FUNDING POTENTIAL NO PROJECT DESCRIPTION NO COST D.I.F. FUNDING SOURCE(S) SOURCES TRANSPORTATION PROJECTS T1 Ardath Road/Torrey Pines Road and La Jolla Shores Drive/Torrey CAPOTH, DIF. A,B,E-K,M-O, 21 \$4,216,017 \$4,216,017 \$4,086,017 Pines Road Intersection - Realign intersection. CMPR. TRANS O-U,Y La Jolla Blvd Drainage - Replaced curbs and gutters. 22 \$246,198 DIF, TRANS COMPLETED \$246,198 \$246,198 Torrey Pines Road Bikeway - Provided a Class II bikeway along 2.0 23 \$65,996 \$65,996 LTF, TRANS COMPLETED \$65,996 miles of Torrev Pines Road. Prospect Street Pedestrian Promenade - Realign Prospect Street A.B.E-K.M-O. 24 \$1,000,000 \$1,000,000 \$3,422 DIF O-U.Y Soledad Mountain Road Median - Construct a landscaped A,B,E-K,M-O, 25 \$465,000 \$465,000 \$0 median from Ridgegate Row to Palm Canvon Drive. O-U.Y Girard Avenue and Torrey Pines Road-Traffic Signal Modernization 26 \$43,000 \$43,000 \$43,000 TRANS COMPLETED La Jolla Scenic Drive and Soledad Mountain Road - Traffic signal. 27 \$179,020 \$179,020 \$179,020 DIF, TRANS COMPLETED A,B,D-K,M-O, Traffic Signal Improvements/Installations. 28 \$179,880 \$179,880 \$41,280 DIF T8 O-U.Y Streets, Gutters, Curbs - Install, reconstruct and upgrade streets, A.B.E-K.M-O. 29 \$5,200,000 \$5,200,000 \$0 gutters, and curbs. Q-U,Y, A,B,E-K,M-O, T10 Storm Drains - Install, reconstruct, and upgrade storm drains. 30 \$11,910,000 \$11.910,000 \$294,649 DIF O-U.Y T11 Architectural Barrier Removal - Install architectural barriers at A,B,E-K,M-O, 31 \$1,170,000 \$1,170,000 \$0 900 locations in the community. Q-U.Y T12 Public Parking Structure - Cost applied to commercial development 32 \$14,896,000 \$14,896,000 \$0 **UNDER STUDY** only A,B,E-K,M-O,Q-T13 Bird Rock Coastal Traffic Flow Improvements 32B \$3,792,000 \$3,792,000 \$250,000 DIF U,Y SUBTOTAL - TRANSPORTATION PROJECTS \$43,363,111 \$43,363,111 \$5,209,582 APPLICABLE TO COMMERCIAL SUBTOTAL - TRANSPORTATION PROJECTS \$28,467,111 \$28,467,111 APPLICABLE TO RESIDENTIAL DEVELOPMENT

#### TABLE 1

## LA JOLLA - FACILITIES SUMMARY

#### FISCAL YEAR 2002

PROJECT NO.	PROJECT DESCRIPTION	PAGE NO.	ESTIMATED COST	BASIS FOR D.I.F.	IDENTIFIED FUNDING	FUNDING SOURCE(S)	POTENTIAL FUNDING SOURCES
1.0.	PROJECT BESCRI TION	110.	COST	D.1.1.	TONDANG	BOOKEL(B)	JOOKELS
PARK A	ND RECREATION PROJECTS						
P1	Cliffridge Park Ballfield Lighting - Design and installation of ballfield lighting system.	33	\$200,000	\$200,000	\$0		A,C,E-K,M-R,T,
P2	Kellogg Park Comfort Stations - Upgrade two existing comfort stations, including irrigation, walkways and landscaping.	34	\$396,000	\$396,000	\$196,000	PARK FEES, DIF	A,C,E-K,M-R,T,
Р3	Kellogg ParkAdditional Improvements. Includes design and construction of landscaping, paving at the north end of the park.	35	\$75,000	\$75,000	\$0		A,C,E-K,M-R,T,
P4	Kellogg ParkPhase II Development. Includes upgrade of seawall, boardwalk, and utilities in the park, and ADA access.	36	\$1,000,000	\$1,000,000	\$0		A,C,E-K,M-R,T
P5	La Jolla Athletic Area Expansion - Development of ten acres adjacent to the existing athletic area.	37	\$10,000,000	\$0	\$0		CANCELLED
P6	La Jolla Elementary School Ballfield Lighting - Design and installation of ballfield lighting system.	38	\$200,000	\$200,000	\$0		A,C,E-K,M-R,T
P7	Decatur Athletic Field - Provides turfing and other improvements on six acres of joint-use area.	39	\$1,500,000	\$1,500,000	\$0		A,C,E-K,M-R,T
P8	La Jolla Community ParkGymnasium. Design and construction of approximately 12,000 square foot gymnasium.	40	\$2,500,000	\$2,500,000	\$0		A,C,E-K,M-R,T
P9	Fay Avenue Enhancement - Provides for an enhanced bikeway, walkway, and jogging trail.	41	\$1,000,000	\$1,000,000	\$0		A,C,E-R,T,U, X
P10	Beach Showers - Installation of showers to approximately five existing comfort stations.	42	\$50,000	\$50,000	\$0		A,C,E-K,M-R,T
P11	Soledad Park-Passive Improvements. Provides for design and construction of passive improvements and limited public facilities.	43	\$400,000	\$400,000	\$0		A,C,E-K,M-R,T
P12	Tourmaline Surfing ParkComfort Station Expansion. Provides for an upgraded facility.	44	\$500,000	\$500,000	\$0		۸,C,E-K,M-R,T ,X,Y
P13	Coast Boulevard Park-Acquisition. Provides for the acquisition of eight acres.	45	\$8,000,000	\$8,000,000	\$0		A,C,E-K,M-R,7

#### TABLE 1

# LA JOLLA - FACILITIES SUMMARY

#### FISCAL YEAR 2002

PROJECT NO.	PROJECT DESCRIPTION	PAGE NO.	ESTIMATED COST	BASIS FOR D.I.F.	IDENTIFIED FUNDING	FUNDING SOURCE(S)	POTENTIAL FUNDING SOURCES
P14	Coast Blvd Park-Requirements. Provides for landscaping, irrigation systems, stairways, walks, seating etc.	46	\$584,158	\$584,158	\$584,158	CAPOUT, CAPOTH, PRIV	COMPLETED
P15	Coast BlvdWalkway Improvements. Provides for increased parking, barriers for slope protection, wider walkways.	47	\$445,000	\$445,000	\$445,000	DIF, TRANS, TOT	
P16	Ellen Browning Scripps Park - Design and construction of cove and adjacent coastal bluffs.	48	\$1,000,000	\$1,000,000	\$0		A,C,E-K,M-R,T,U ,X,Y
P17	Coastal Park Improvements-Shelters, improved walkways, other improvements.	49	\$1,000,000	\$1,000,000	\$0		A,C,E-K,M-R,T,U ,X,Y
P18	Nautilus Neighborhood Park -Development of four acre neighborhood park south of Nautilus St.	50	\$1,000,000	\$1,000,000	\$0		A,C,E-K,M-R,T,U ,X,Y
P19	La Jolla Swimming Pool - A swimming pool at the proposed Nautilus Neighborhood Park.	51	\$4,000,000	\$4,000,000	\$0		A,C,E-K,M-R,T,U ,X,Y
P20	Neighborhood/Mini-Park Acquisition - Design & construction of approximately eleven (11) useable acres.	52	\$26,000,000	\$26,000,000	\$0		A,C,E-K,M-R,T,U ,X,Y
P21	Windansea Erosion Control Plan - Erosion control, improvement, expansion, and protection of cliffs and beaches.	53	\$575,000	\$0	\$250,000	STATE, TOT	J,T,X,Y
P22	La Jolla Cove Comfort station Improvements. Provides for a new family restroom.	54	\$115,000	\$115,000	\$115,000	тот	
P23	Children's Pool - Lifeguard Station and Restroom Improvements. Provides for a new lifeguard station, ADA and family restrooms.	55	\$1,109,927	\$1,109,927	\$120,000	тот	A,C,E-K,M-R,T,U ,X,Y
P24	Soledad Park - Comfort station. Design and construct of new comfort station.	56	\$680,000	\$680,000	\$0		
	SUBTOTAL - PARK AND RECREATION		\$62,330,085	\$51,755,085	\$1,710,158		
							24

### TABLE 1 LA JOLLA - FACILITIES SUMMARY FISCAL YEAR 2002

ROJEC	CT	PAGE	<b>ESTIMATED</b>	BASIS FOR	<b>IDENTIFIED</b>	<b>FUNDING</b>	FUNDING
IBRA	ARY PROJECTS						
LI	Florence Riford/La Jolla Branch Library - Provides for a 15,700 square foot expansion of the Library.	57	\$4,232,000	\$4,232,000	\$4,232,000	PRIV	
L2	Florence Riford/La Jolla Branch Library, Parking lot expansion. Provides for additional parking at lot next to library.	58	\$11,702	\$11,702	\$11,702	DIP	CANCELLED
	SUBTOTAL - LIBRARY PROJECTS		\$4,243,702	\$4,243,702	\$4,243,702		
IRE F	PROJECTS						
Fl	Fire Station #13 Ventilation Improvements - Provides for vehicle exhaust of apparatus areas and power exhaust fan systems.	59	\$12,000	\$12,000	\$12,000	DIP	COMPLETED
F2	Fire Station #13 -Permanent Facility. Provides for a permanent facility to replace the temporary facility.	60	\$2,300,000	\$2,300,000	\$0		A,C,E-K,M-0, Q-V,Y
F3	Fire Station #21- Provides renovation of station.	61	\$200,000	\$200,000	\$0		
F4	Fire Station #45 (Formerly Fire Station #48). Provides for a new fire station.	62	\$560,000	\$560,000	\$0		
	SUBTOTAL - FIRE PROJECTS		\$3,072,000	\$3,072,000	\$12,000		
	GRAND TOTAL		\$113,008,898	\$102,433,898	\$11,175,442		

PROJECT: LJ-T1

COUNCIL DISTRICT: 1 COMMUNITY: LA JOLLA

TITLE:

# ARDATH ROAD/TORREY PINES ROAD AND LA JOLLA SHORES DRIVE/TORREY PINES ROAD INTERSECTION

DEPARTMENT:

TRANSPORTATION - STREETS

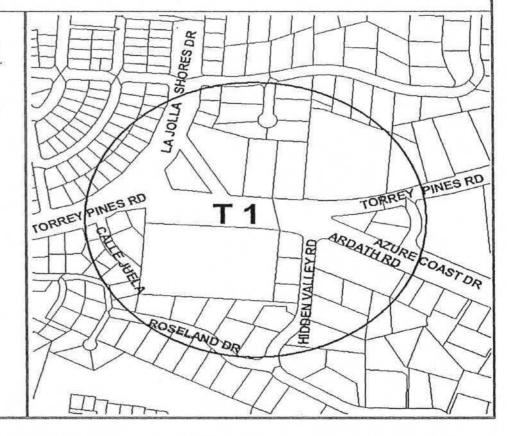
NDING: SOU	RCE EXPEN/ENCUM	CONT APPROP	FY 2002	FY 2003	FY 2004	FY 2005	FY 2006	FY 2007
550,000 CAPOTH	550,000							
1,313,908 CMPR	1,313,908	1						
1,122,109 DIF	672,109		450,000	1			1	
1,100,000 TRANSNET	r	750,000	350,000	1			1	
130,000 UNIDENTI	FIED	97022300000	NESSONATO-6003	130,000				
4,216,017 TOTAL	2,536,017	750,000	800,000	130,000	0	0	0	

DESCRIPTION: THIS PROJECT PROVIDES FOR REALIGNING THE LA JOLLA SHORES DRIVE/TORREY PINES ROAD AND ARDATH ROAD INTERSECTION BY CONSTRUCTING MEDIANS ON TORREY PINES ROAD AND ARDATH ROAD, AND BY CLOSING THE ARDATH ROAD ACCESS ROAD. HIDDEN VALLEY ROAD WILL ALSO BE REALIGNED WITH THE NEW INTERSECTION.

JUSTIFICATION: THIS PROJECT WILL IMPROVE TRAFFIC FLOW ON TORREY PINES ROAD AND ARDATH ROAD.

SCHEDULE: DESIGN BEGAN IN FISCAL YEAR 1999, AND IS SCHEDULED TO CONTINUE THROUGH FISCAL YEAR 2002. LAND ACQUISITION BEGAN IN FISCAL YEAR 2001 AND WILL THROUGH FISCAL YEAR 2003. CONSTRUCTION IS SCHEDULED TO BEGIN IN FISCAL YEAR 2002 AND CONTINUE IN FISCAL YEAR 2003.

RELATIONSHIP TO GENERAL AND COMMUNITY PLANS: THIS PROJECT IS CONSISTENT WITH THE LA JOLLA COMMUNITY PLAN, AND IS IN CONFORMANCE WITH THE CITY'S PROGRESS GUIDE AND GENERAL PLAN.



CIP:

52-583.0

PROJECT: LJ-T2

COUNCIL DISTRICT: 1 COMMUNITY: LA JOLLA

TITLE:

#### LA JOLLA BOULEVARD DRAINAGE

DEPARTMENT:

TRANSPORTATION - STREETS

FUNDING:	SOURCE	EXPEN/ENCUM	CONT APPROP	FY 2002	FY 2003	FY 2004	FY 2005	FY 2006	FY 2007
76,198 170,000	DIF TRANSNET	76,198 170,000							
246,198	TOTAL	246,198							

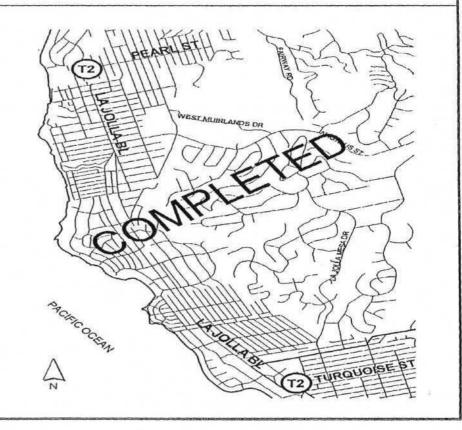
<u>DESCRIPTION:</u> THIS PROJECT REPLACED CURBS AND GUTTERS, CROSS GUTTERS AND PAVEMENT SECTIONS AT SELECTED LOCATIONS ALONG LA JOLLA BOULEVARD BETWEEN PEARL AND TURQUOISE STREETS.

JUSTIFICATION: THIS PROJECT WAS NEEDED TO PROVIDE EXTENSIVE IMPROVEMENTS AND INCREASE THE DRAINAGE CAPACITY IN THE RIGHT-OF-WAY.

SCHEDULE:

PROJECT COMPLETED.

RELATIONSHIP TO GENERAL AND COMMUNITY PLANS: THIS PROJECT IS CONSISTENT WITH THE LA JOLLA COMMUNITY PLAN, AND IS IN CONFORMANCE WITH THE CITY'S PROGRESS GUIDE AND GENERAL PLAN.



CIP:

11-292.0

PROJECT: LJ-T3

COUNCIL DISTRICT: 1 COMMUNITY: LA JOLLA

TITLE:

#### TORREY PINES ROAD BIKEWAY

DEPARTMENT:

**ENGINEERING & CAPITAL PROJECTS** 

UNDING:	SOURCE	EXPEN/ENCUM	CONT APPROP	FY 2002	FY 2003	FY 2004	FY 2005	FY 2006	FY 2007
24,2 41,7	235 LTF 761 TRANS	24,235 41,761							
65,9	96 TOTAL	65,996							

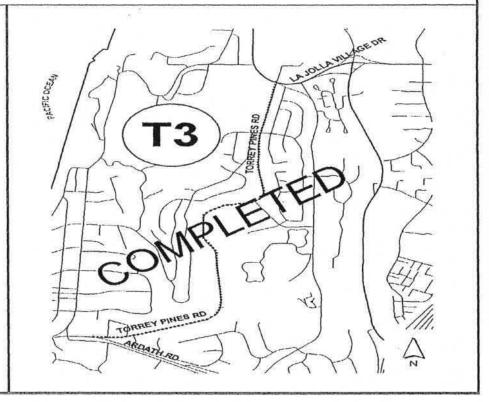
DESCRIPTION: THIS PROJECT PROVIDED A CLASS II BIKEWAY ALONG 2.0 MILES OF TORREY PINES ROAD BETWEEN ARDATH ROAD AND LA JOLLA VILLAGE DRIVE.

JUSTIFICATION: THIS PROJECT SERVES AS A TRAFFIC CONGESTION AND AIR POLLUTION MITIGATION MEASURE BY ENCOURAGING BICYCLE TRANSPORTATION. IT PROVIDES BICYCLISTS WITH AN ALTERNATIVE ROUTE BETWEEN THE UNIVERSITYOF CALIFORNIA, SAN DIEGO CAMPUS AND DOWNTOWN LA JOLLA.

SCHEDULE:

PROJECT COMPLETED.

RELATIONSHIP TO GENERAL AND COMMUNITY PLANS: THIS PROJECT IS CONSISTENT WITH THE LA JOLLA COMMUNITY PLAN, AND IS IN CONFORMANCE WITH THE CITY'S PROGRESS GUIDE AND GENERAL PLAN.



CIP:

58-076.0

PROJECT: LJ-T4

COUNCIL DISTRICT: 1 COMMUNITY: LA JOLLA

TITLE:

#### PROSPECT STREET PEDESTRIAN PROMENADE

DEPARTMENT:

ENGINEERING

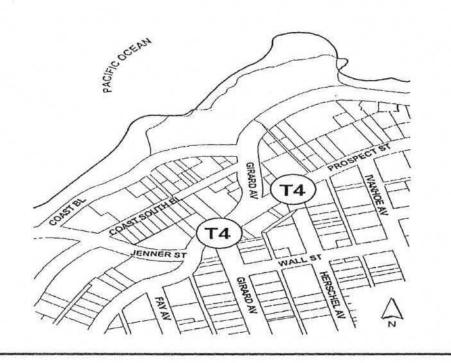
FUNDING:	SOURCE	EXPEN/ENCUM	CONT APPROP	FY 2002	FY 2003	FY 2004	FY 2005	FY 2006	FY 2007
3,422 I 996,578 U	DIF UNIDENTIFIED	3,422							
1,000,000	TOTAL	3,422							

DESCRIPTION: THIS PROJECT WOULD REALIGN PROSPECT STREET BETWEEN HERSCHEL AVENUE AND GIRARD AVENUE TO ALLOW BOTH DIRECTIONS OF TRAFFIC TO BE AT THE SAME GRADE. IT ALSO CREATES AN ENLARGED PEDESTRIAN PROMENADE ON THE UPPER LEVEL WHICH IS CURRENTLY USED AS A TRAFFIC LANE.

JUSTIFICATION: THIS PROJECT IS NEEDED TO ELIMINATE CONGESTION ANTICIPATED TO RESULT FROM DEVELOPMENT PROJECTIONS IN THE COMMUNITY.

SCHEDULE: IDENTIFIED. DESIGN AND CONSTRUCTION WILL BE SCHEDULED WHEN FUNDING IS

RELATIONSHIP TO GENERAL AND COMMUNITY PLANS: THIS PROJECT IS CONSISTENT WITH THE LA JOLLA COMMUNITY PLAN, AND IS IN CONFORMANCE WITH THE CITY'S PROGRESS GUIDE AND GENERAL PLAN.



CIP:

52-648.0

PROJECT: LJ-T5

COUNCIL DISTRICT: I COMMUNITY: LA JOLLA

TITLE:

#### SOLEDAD MOUNTAIN ROAD MEDIAN

DEPARTMENT:

**ENGINEERING - STREETS** 

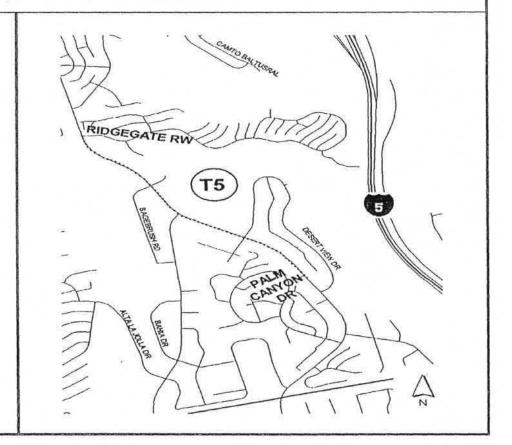
UNDING:	SOURCE	EXPEN/ENCUM	CONT APPROP	FY 2002	FY 2003	FY 2004	FY 2005	FY 2006	FY 2007
465,000	UNIDENTIFIED								
465,000	TOTAL								

DESCRIPTION: THIS PROJECT PROVIDES FOR THE CONSTRUCTION OF A LANDSCAPED MEDIAN ON SOLEDAD MOUNTAIN ROAD FROM RIDGEGATE ROW TO PALM CANYON DRIVE.

JUSTIFICATION: THIS PROJECT WILL RELIEVE TRAFFIC CONGESTION, INCREASE PEDESTRIAN SAFETY AND PROVIDE STREET ENHANCEMENTS.

SCHEDULE: IDENTIFIED. DESIGN AND CONSTRUCTION WILL BE SCHEDULED WHEN FUNDING IS

RELATIONSHIP TO GENERAL AND COMMUNITY PLANS: THIS PROJECT IS CONSISTENT WITH THE LA JOLLA COMMUNITY PLAN, AND IS IN CONFORMANCE WITH THE CITY'S PROGRESS GUIDE AND GENERAL PLAN.



PROJECT: LJ-T6

COUNCIL DISTRICT: 1 COMMUNITY: LA JOLLA

TITLE:

#### GIRARD AVENUE AND TORREY PINES ROAD - TRAFFIC SIGNAL MODERNIZATION

DEPARTMENT: ENGINEERING

FUNDING:	SOURCE	EXPEN/ENCUM	CONT APPROP	FY 2002	FY 2003	FY 2004	FY 2005	FY 2006	FY 2007
43,000	TRANS	43,000							
43,000	TOTAL	43,000							

DESCRIPTION: THIS PROJECT PROVIDED A LEFT TURN SIGNAL AND OTHER IMPROVEMENTS ON GIRARD AVENUE AT TORREY PINES ROAD.

JUSTIFICATION: THIS PROJECT IMPROVES TRAFFIC FLOW AND RELIEVES CONGESTION AT THIS INTERSECTION.

SCHEDULE:

PROJECT COMPLETED.

RELATIONSHIP TO GENERAL AND COMMUNITY PLANS: THIS PROJECT IS CONSISTENT WITH THE LA JOLLA COMMUNITY PLAN, AND IS IN CONFORMANCE WITH THE CITY'S PROGRESS GUIDE AND GENERAL PLAN.



68-011.0

PROJECT: LJ-T7

COUNCIL DISTRICT: 1 COMMUNITY: LA JOLLA

TITLE:

#### LA JOLLA SCENIC DRIVE AND SOLEDAD MOUNTAIN ROAD - TRAFFIC SIGNAL

DEPARTMENT:

**ENGINEERING - STREETS** 

FUNDING:	SOURCE	EXPEN/ENCUM	CONT APPROP	FY 2002	FY 2003	FY 2004	FY 2005	FY 2006	FY 2007
29,020 150,000	DIF TRANS	29,020 150,000							
179,020	TOTAL	179,020							

DESCRIPTION: THIS PROJECT PROVIDED FOR THE INSTALLATION OF A TRAFFIC SIGNAL AT THE INTERSECTION OF LA JOLLA SCENIC DRIVE AND SOLEDAD MOUNTAIN ROAD.

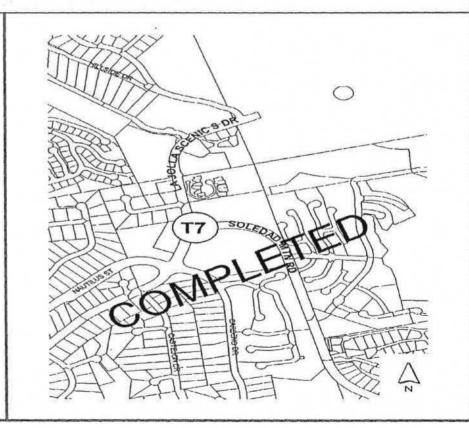
JUSTIFICATION:

A NEW SIGNAL WAS NEEDED TO IMPROVE TRAFFIC FLOW AND PROMOTE SAFETY.

SCHEDULE:

PROJECT COMPLETED.

RELATIONSHIP TO GENERAL AND COMMUNITY PLANS: THIS PROJECT IS CONSISTENT WITH THE LA JOLLA COMMUNITY PLAN, AND IS IN CONFORMANCE WITH THE CITY'S PROGRESS GUIDE AND GENERAL PLAN.



<u>CIP:</u> 62-292.4

PROJECT: LJ-T8

COUNCIL DISTRICT: 1 COMMUNITY: LA JOLLA

TITLE:

#### TRAFFIC SIGNAL IMPROVEMENTS/INSTALLATIONS

DEPARTMENT:

TRANSPORTATION - STREETS

DING: SOURCE	EXPEN/ENCUM	CONT APPROP	FY 2002	FY 2003	FY 2004	FY 2005	FY 2006	FY 2007
41,280 DIF 138,600 UNIDENTIFIED	20,280	21,000				-		
179,880 TOTAL	20,280	21,000						

DESCRIPTION: THIS PROJECT WILL PROVIDE FOR MINOR SIGNAL IMPROVEMENTS AND NEW SIGNALS AT SELECTED LOCATIONS, TO INCLUDE PEDESTRIAN SIGNAL INDICATIONS, IMPROVED VEHICULAR SIGNAL INDICATION OR OTHER MISSING SIGNAL IMPROVEMENTS.

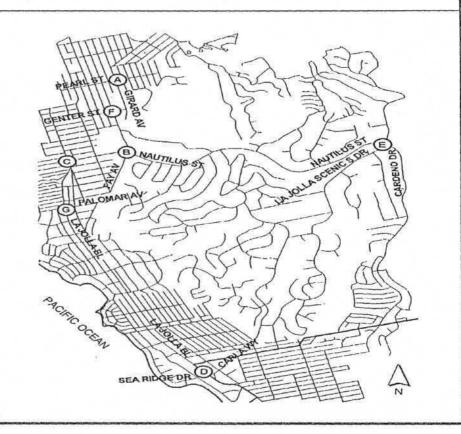
LOCATIONS	AMOUNT	CIP	STATUS
A. PEARL STREET AND GIRARD AVENUE	\$9,300		
B. NAUTILUS STREET AND FAY AVENUE	\$9,300		
C. LA JOLLA BOULEVARD AND NAUTILUS STREET	\$6,000	62-290.0	
D. LA JOLLA BLVD. AND SEA RIDGE DRIVE/CARLA WAY	\$5,000	62-290.0	
E. CARDENO DR./NAUTILUS ST. AND LA JOLLA SCENIC DR	\$10,000	62-290.0	
F. FAY AVENUE AND GENTER STREET	\$20,280	62-292.5	COMPLETED
G. LA JOLLA BOULEVARD AND PALOMAR AVENUE	\$120,000		

JUSTIFICATION: INCREASING TRAFFIC VOLUMES AND CHANGING TRAFFIC PATTERNS REQUIRE UPGRADING SIGNALS AT THESE LOCATIONS.

SCHEDULE: IDENTIFIED. DESIGN AND CONSTRUCTION WILL BE SCHEDULED WHEN FUNDING IS

RELATIONSHIP TO GENERAL AND COMMUNITY PLANS: THIS PROJECT IS CONSISTENT WITH THE LA JOLLA COMMUNITY PLAN, AND IS IN CONFORMANCE WITH THE CITY'S PROGRESS GUIDE

AND GENERAL PLAN.



PROJECT: LJ-T9

COUNCIL DISTRICT: I COMMUNITY: LA JOLLA

TITLE:

#### STREETS, GUTTERS, CURBS

DEPARTMENT: ENGINEERING - STREETS

UNDING:	SOURCE	EXPEN/ENCUM	CONT APPROP	FY 2002	FY 2003	FY 2004	FY 2005	FY 2006	FY 2007
5,200,000	UNIDENTIFIED								
5,200,000	TOTAL								

DESCRIPTION: INSTALL, RECONSTRUCT AND UPGRADE STREETS, GUTTERS, AND CURBS AT VARIOUS LOCATIONS WITHIN THE LA JOLLA COMMUNITY.

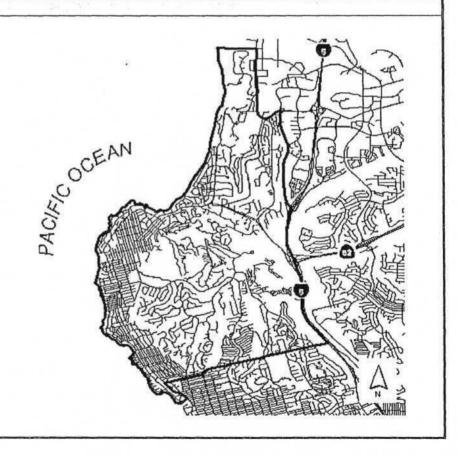
JUSTIFICATION: THESE IMPROVEMENTS ARE EITHER MISSING OR ARE INADEQUATE TO MEET THE REQUIREMENTS OF INCREASED DEVELOPMENT.

SCHEDULE:

DESIGN AND CONSTRUCTION WILL BE SCHEDULED WHEN FUNDING IS

IDENTIFIED.

RELATIONSHIP TO GENERAL AND COMMUNITY PLANS: THIS PROJECT IS CONSISTENT WITH THE LA JOLLA COMMUNITY PLAN, AND IS IN CONFORMANCE WITH THE CITY'S PROGRESS GUIDE CITY'S PROGRESS GUIDE AND GENERAL PLAN.



PROJECT: LJ-T10

COUNCIL DISTRICT: 1 COMMUNITY: LA JOLLA

TITLE:

### STORM DRAINS

DEPARTMENT:

ENGINEERING - STORM DRAINS/FLOOD CONTROL

JNDING:	SOURCE	EXPEN/ENCUM	CONT APPROP	FY 2002	FY 2003	FY 2004	FY 2005	FY 2006	FY 2007
11,615,351 294,649	UNIDENTIFIED DIF	184,649		110,000					
11,910,000	TOTAL	184,649		110,000		£ .			

DESCRIPTION: INSTALL, RECONSTRUCT, AND UPGRADE STORM DRAINS AT VARIOUS LOCATIONS THROUGHOUT THE COMMUNITY.

JUSTIFICATION:

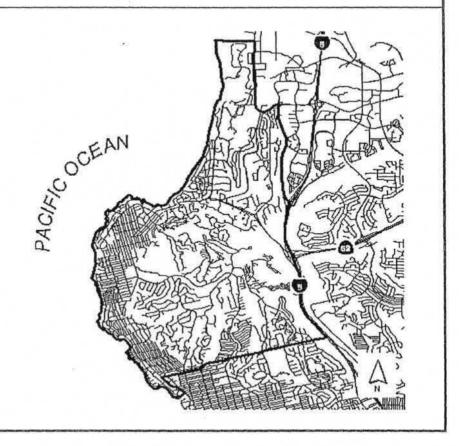
IMPROVED DRAINAGE AT VARIOUS LOCATIONS IS REQUIRED.

SCHEDULE:

DESIGN AND CONSTRUCTION WILL BE SCHEDULED WHEN FUNDING IS

IDENTIFIED.

RELATIONSHIP TO GENERAL AND COMMUNITY PLANS: THIS PROJECT IS CONSISTENT WITH THE LA JOLLA COMMUNITY PLAN, AND IS IN CONFORMANCE WITH THE CITY'S PROGRESS GUIDE AND GENERAL PLAN.



11-301.0

PROJECT: LJ-T11

COUNCIL DISTRICT: 1 COMMUNITY: LA JOLLA

TITLE:

### ARCHITECTURAL BARRIER REMOVAL

DEPARTMENT:

TRANSPORTATION - STREETS

UNDING:	SOURCE	EXPEN/ENCUM	CONT APPROP	FY 2002	FY 2003	FY 2004	FY 2005	FY 2006	FY 2007
1,170,000	UNIDENTIFIED								
1,170,000	TOTAL			•					

DESCRIPTION: THIS PROJECT PROVIDES FOR THE INSTALLATION OF ARCHITECTURAL BARRIERS AT 900 LOCATIONS THROUGHOUT THE LA JOLLA COMMUNITY.

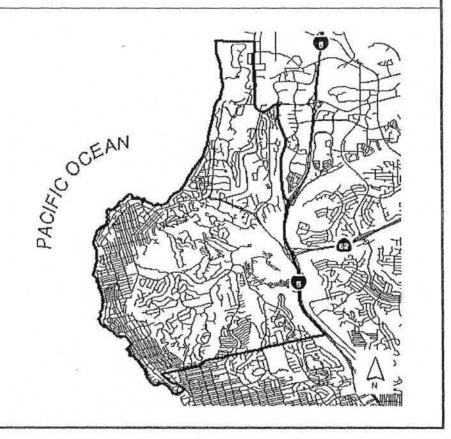
JUSTIFICATION: PERSONS WITH DISABILITIES AND MANY SENIOR CITIZENS FIND THEIR MOBILITY RESTRICTED BY CURBS WHICH THEY FIND DIFFICULT OR IMPOSSIBLE TO NEGOTIATE.

SCHEDULE:

DESIGN AND CONSTRUCTION WILL BE SCHEDULED WHEN FUNDING IS

IDENTIFIED.

RELATIONSHIP TO GENERAL AND COMMUNITY PLANS: THIS PROJECT IS CONSISTENT WITH THE LA JOLLA COMMUNITY PLAN, AND IS IN CONFORMANCE WITH THE CITY'S PROGRESS GUIDE AND GENERAL PLAN.



CIP:

52-461.0

PROJECT: LJ-T12

COUNCIL DISTRICT: 1 COMMUNITY: LA JOLLA

TITLE:

### PUBLIC PARKING STRUCTURE

DEPARTMENT:

TRANSPORTATION

UNDING:	SOURCE	EXPEN/ENCUM	CONT APPROP	FY 2002	FY 2003	FY 2004	FY 2005	FY 2006	FY 2007
14,896,000	UNIDENTIFIED								
14,896,000	TOTAL								

DESCRIPTION: THIS PROJECT WILL PROVIDE FOR THE DESIGN AND CONSTRUCTION OF A FIVE-LEVEL PARKING STRUCTURE. PRELIMINARY STUDIES RECOMMEND A STRUCTURE WITH TWO LEVELS UNDERGROUND AND THREE LEVELS ABOVE GROUND, WITH A RANGE OF 150-355 PARKING SPACES AND A STRUCTURE SIZE OF 73,000 TO 137,900 SQUARE FEET.

JUSTIFICATION: THERE IS A SIGNIFICANT SHORTAGE OF PARKING SPACES IN THE LA JOLLA COMMUNITY AND THIS FACILITY WILL ASSIST IN ACCOMMODATING PROJECTED GROWTH.

SCHEDULE: IDENTIFIED. DESIGN AND CONSTRUCTION WILL BE SCHEDULED WHEN FUNDING IS



# 32

### CITY OF SAN DIEGO FACILITIES FINANCING PROGRAM

PROJECT: T13

COUNCIL DISTRICT: 1&2 COMMUNITY: La Jolla

TITLE:

BIRD ROCK COASTAL TRAFFIC FLOW IMPROVEMENTS

DEPARTMENT: ENGINEERING AND CAPITAL PROJECTS

250,000 DIF 3,542,000 UNIDENTIFIED		250,000	7						
eutroman de comput de productionemen (filologic Prisides)			3:						
				*****	ē				
3,792,000 TOTAL	0	250,000	0	0	100	0	0	0	

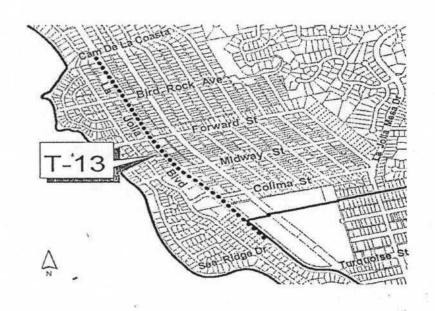
DESCRIPTION: THIS PROJECT IS A COMPREHENSIVE PLAN WHICH INCLUDES TRAFFIC CALMING MEASURES TO REDUCE SPEED, IMPROVE SAFETY AND WALKABILITY ON LA JOLLA BLVD. THE PROJECT INCLUDES 5 MODERN ROUNDABOUTS ON LA JOLLA BLVD AND 3 MINI ROUND ABOUTS ON CONNECTING RESIDENTIAL STREETS. LA JOLLA BLVD WILL BE REDUCED FROM 4 LANES TO 2 LANES, THE PLAN ALSO INCLUDES 20 ADDITIONAL TRAFFIC CALMING MEASURES ON CONNECTING RESIDENTIAL STREETS.

JUSTIFICATION: THIS PROJECT WILL REDUCE TRAFFIC SPEED, IMPROVE TRAFFIC FLOW AND SAFETY ON LA JOLLA BLVD. THIS PROJECT REDUCES SPEED AND MINIMIZES CUT-THROUGH TRAFFIC ON SURROUNDING AREA STREETS.

SCHEDULE: DESIGN AND CONSTRUCTION WILL BE SCHEDULED IN FY2004 AND CONTINUE IN FY2005.

CIP NO:

52-717.0



PROJECT: LJ-P1

COUNCIL DISTRICT: 1 COMMUNITY: LA JOLLA

TITLE:

### **CLIFFRIDGE PARK - BALLFIELD LIGHTING**

DEPARTMENT:

PARK AND RECREATION

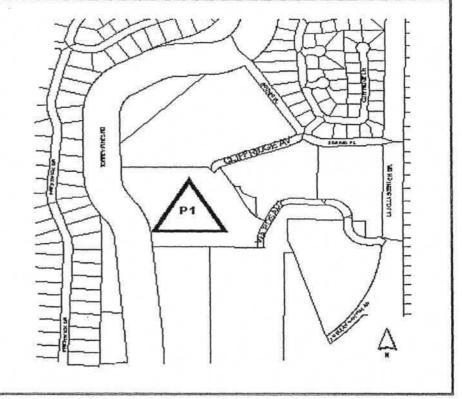
FUNDING:	SOURCE	EXPEN/ENCUM	CONT APPROP	FY 2002	FY 2003	FY 2004	FY 2005	FY 2006	FY 2007
200.000	UNIDENTIFIED	*							
200,000	UNIDENTIFIED								
200,000	TOTAL								

DESCRIPTION: THIS PROJECT WILL PROVIDE FOR THE DESIGN AND INSTALLATION OF BALLFIELD LIGHTING AT CLIFFRIDGE PARK, LOCATED ON CLIFFRIDGE AVENUE NEAR VIA POSADA IN LA JOLLA SHORES.

JUSTIFICATION: THIS PROJECT WILL PROVIDE FOR INCREASED USAGE OF THIS PARK SITE, A LIGHTING SYSTEM WILL ENABLE THE COMMUNITY TO UTILIZE THE PARK FOR NIGHT SOFTBALL, SOCCER AND OTHER ACTIVITIES.

SCHEDULE: IDENTIFIED. DESIGN AND CONSTRUCTION WILL BE SCHEDULED WHEN FUNDING IS

RELATIONSHIP TO GENERAL AND COMMUNITY PLANS: THIS PROJECT IS CONSISTENT WITH THE LA JOLLA COMMUNITY PLAN, AND IS IN CONFORMANCE WITH THE CITY'S PROGRESS GUIDE AND GENERAL PLAN.



CIP:

29-678.0

PROJECT: LJ-P2

COUNCIL DISTRICT: I COMMUNITY: LA JOLLA

TITLE:

### **KELLOGG PARK - COMFORT STATIONS**

DEPARTMENT:

PARK AND RECREATION

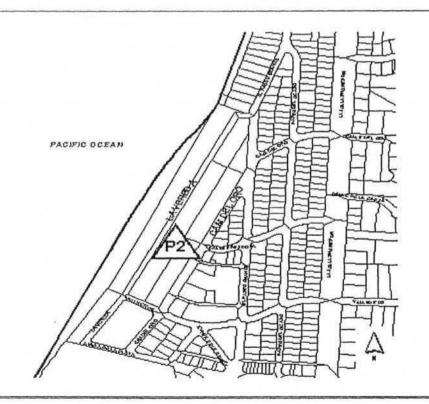
JNDING:	SOURCE	EXPEN/ENCUM	CONT APPROP	FY 2002	FY 2003	FY 2004	FY 2005	FY 2006	FY 2007
164,00	D DIF D PARK FEES D UNIDENTIFIED	32,000 164,000							
396,00	0 TOTAL	196,000							

DESCRIPTION: THIS PROJECT WILL PROVIDE FOR THE UPGRADING OF TWO EXISTING COMFORT STATIONS, INCLUDING IRRIGATION, WALKWAYS, AND LANDSCAPING IN THE PARK.

JUSTIFICATION: THIS PROJECT WILL PROVIDE NEEDED FACILITY UPGRADES AT A HEAVILY USED SHORELINE PARK.

SCHEDULE: THE COMFORT STATION AT THE NORTH END IS COMPLETED AND THE OTHER WILL BE UPGRADED WHEN FUNDING IS IDENTIFIED.

RELATIONSHIP TO GENERAL AND COMMUNITY PLANS: THIS PROJECT IS CONSISTENT WITH THE LA JOLLA COMMUNITY PLAN, AND IS IN CONFORMANCE WITH THE CITY'S PROGRESS GUIDE AND GENERAL PLAN.



CIP:

29-693.0 29-595.0

PROJECT: LJ-P3

COUNCIL DISTRICT: 1 COMMUNITY: LA JOLLA

TITLE:

### **KELLOGG PARK - ADDITIONAL IMPROVEMENTS**

DEPARTMENT:

PARK AND RECREATION

UNDING:	SOURCE	EXPEN/ENCUM	CONT APPROP	FY 2002	FY 2003	FY 2004	FY 2005	FY 2006	FY 2007
75,000	UNIDENTIFIED								
75,000	TOTAL								

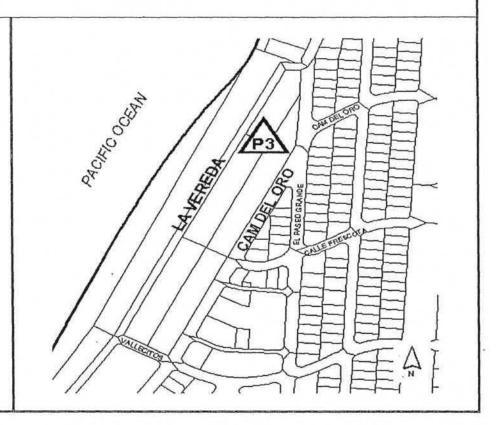
DESCRIPTION: THIS PROJECT WILL PROVIDE FOR THE DESIGN AND CONSTRUCTION OF 1/4 ACRE OF ENHANCED LANDSCAPING, REMOVAL OF PAVING AND OTHER IMPROVEMENTS AT THE NORTH END OF THIS PARK AREA.

JUSTIFICATION: THIS PROJECT WILL COMPLETE THE LANDSCAPE DEVELOPMENT OF THIS HIGHLY USED SHORELINE PARK.

SCHEDULE:

DESIGN AND CONSTRUCTION WILL BE SCHEDULED WHEN FUNDING

IS IDENTIFIED.



PROJECT: LJ-P4

COUNCIL DISTRICT: I COMMUNITY: LA JOLLA

TITLE:

## **KELLOGG PARK - PHASE II DEVELOPMENT**

DEPARTMENT.

PARK AND RECREATION

	CONT APPROP	FY 2002	FY 2003	FY 2004	FY 2005	FY 2006	FY 2007
1,000,000 UNIDENTIFIED							
1,000,000 TOTAL							
DESCRIPTION: THIS PROJECT WILL PROVIDE FOR THE ENIL	ANCEMENT AND UPGRADE	OF THE		6			1 2
EAWALL, BOARDWALK AND UTILITIES IN THE PARK, FOR A DI PLAY AREA, LANDSCAPING, LIGHTING AND OTHER IMPROVEN					15	当自	目
USTIFICATION: THIS PROJECT WILL PROVIDE NEEDED UPGI A HEAVILY USED SHORELINE PARK.	RADES AND NEW IMPROVE	MENTS IN		Nego Oign	// //	A BORNEY	日
				0 /		1 on F	一



PROJECT: LJ-P5

COUNCIL DISTRICT: 1 COMMUNITY: LA JOLLA

TITLE:

### LA JOLLA ATHLETIC AREA EXPANSION

DEPARTMENT:

PARK AND RECREATION

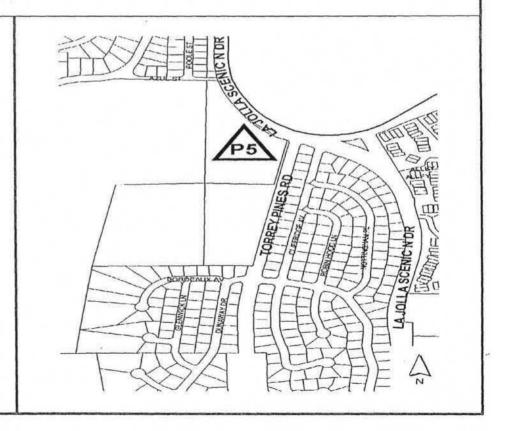
FUNDING:	SOURCE	EXPEN/ENCUM	CONT APPROP	FY 2002	FY 2003	FY 2004	FY 2005	FY 2006	FY 2007
10,000,000	UNIDENTIFIED								
10,000,000	TOTAL								

DESCRIPTION: THIS PROJECT WILL PROVIDE FOR THE ACQUISITION AND DEVELOPMENT OF APPROXIMATELY 10 ACRES OF UNDEVELOPED PROPERTY ADJACENT TO THE EXISTING ATHLETIC AREA OR ELSWHERE IN THE COMMUNITY, INCLUDING TURFED FIELDS, A LARGE MULTI-PURPOSE BUILDING, PARKING, LIGHTING, AND OTHER AMENITIES.

JUSTIFICATION: THIS PROJECT WILL PROVIDE NEEDED POPULATION BASED PARK FACILITIES IN THE LA JOLLA AREA.

SCHEDULE:

PROJECT CANCELLED.



PROJECT: LJ-P6

COUNCIL DISTRICT: 1 COMMUNITY: LA JOLLA

TITLE:

### LA JOLLA ELEMENTARY SCHOOL - BALLFIELD LIGHTING

DEPARTMENT:

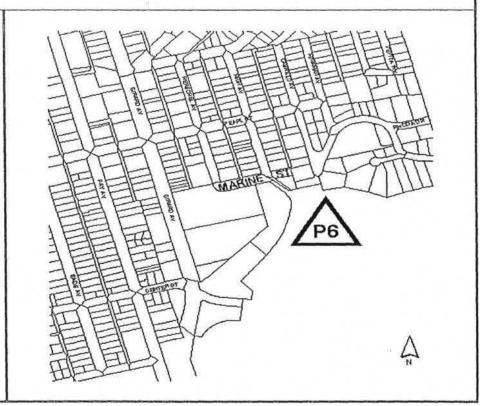
PARK AND RECREATION

UNDING:	SOURCE	EXPEN/ENCUM	CONT APPROP	FY 2002	FY 2003	FY 2004	FY 2005	FY 2006	FY 2007
200,000	UNIDENTIFIED								
200,000	TOTAL								

DESCRIPTION: THIS PROJECT WILL PROVIDE FOR THE DESIGN AND INSTALLATION OF A BALLFIELD LIGHTING SYSTEM AT THE LA JOLLA ELEMENTARY SCHOOL.

JUSTIFICATION: THIS PROJECT WILL PROVIDE FOR INCREASED USAGE OF THE JOINT-USE BALLFIELD. THIS PROJECT WILL ENABLE THE COMMUNITY TO UTILIZE THE PARK FOR NIGHT SOFTBALL, SOCCER AND OTHER ACTIVITIES.

SCHEDULE: IDENTIFIED. DESIGN AND CONSTRUCTION WILL BE SCHEDULED WHEN FUNDING IS



PROJECT: LJ-P7

COUNCIL DISTRICT: 1 COMMUNITY: LA JOLLA

TITLE:

### DECATUR ATHLETIC FIELD

DEPARTMENT:

PARK AND RECREATION

UNDING:	SOURCE	EXPEN/ENCUM	CONT APPROP	FY 2002	FY 2003	FY 2004	FY 2005	FY 2006	FY 2007
1,500,000	UNIDENTIFIED								
1,500,000	TOTAL								

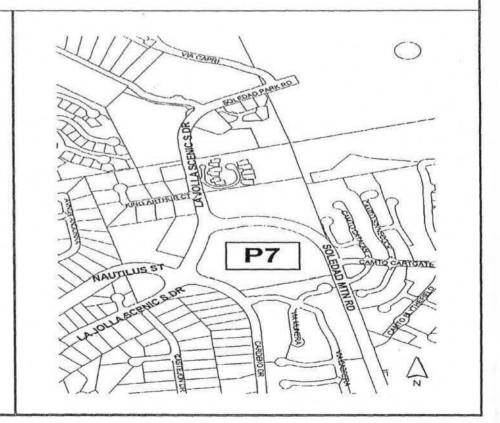
DESCRIPTION: THIS PROJECT WILL PROVIDE TURFING AND OTHER IMPROVEMENTS TO AN ADDITIONAL 6 ACRES OF JOINT-USE AREA OF THE SPRINGALL ACADEMY SITE. IMPROVEMENTS INCLUDE IRRIGATION, DRINKING FOUNTAINS, BACKSTOPS, PICNIC TABLES AND BLEACHERS.

JUSTIFICATION: THIS PROJECT WILL PROVIDE NEEDED POPULATION BASED PARK FACILITIES IN THE LA JOLLA AREA.

SCHEDULE:

DESIGN AND CONSTRUCTION WILL BE SCHEDULED WHEN FUNDING IS

IDENTIFIED.



PROJECT: LJ-P8

COUNCIL DISTRICT: 1 COMMUNITY: LA JOLLA

TITLE:

### LA JOLLA COMMUNITY PARK - GYMNASIUM

DEPARTMENT:

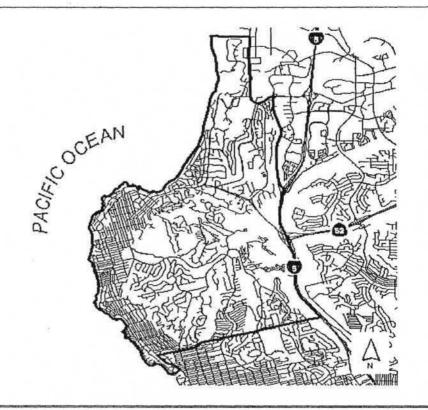
PARK AND RECREATION

FUNDING:	SOURCE	EXPEN/ENCUM	CONT APPROP	FY 2002	FY 2003	FY 2004	FY 2005	FY 2006	FY 2007
2,500,000	UNIDENTIFIED								
2,500,000	TOTAL					4			

DESCRIPTION: THIS PROJECT WILL PROVIDE FOR THE DESIGN AND CONSTRUCTION OF AN APPROXIMATELY 12,000 SQUARE FOOT GYMNASIUM TO ALLOW FOR ATHLETIC AND RECREATIONAL USES. NEEDS AND LOCATION TO BE DETERMINED.

JUSTIFICATION: THE EXISTING RECREATION BUILDING DOES NOT MEET THE RECREATIONAL NEEDS AT COMMUNITY BUILD-OUT.

SCHEDULE: DESIGN AND CONSTRUCTION WILL BE SCHEDULED WHEN FUNDING IS IDENTIFIED.



PROJECT: LJ-P9

COUNCIL DISTRICT: 1 COMMUNITY: LA JOLLA

TITLE:

### **FAY AVENUE ENHANCEMENT**

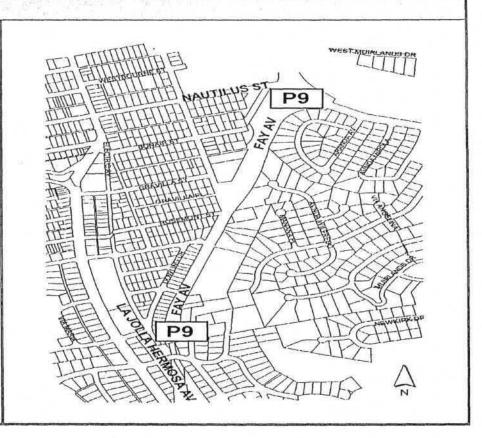
DEPARTMENT: PARK AND RECREATION

NDING:	SOURCE	EXPEN/ENCUM	CONT APPROP	FY 2002	FY 2003	FY 2004	FY 2005	FY 2006	FY 2007
1,000,000	UNIDENTIFIED								
1,000,000	TOTAL								

THIS PROJECT WILL PROVIDE FOR THE DESIGN AND CONSTRUCTION OF AN ENHANCED BIKEWAY, WALKWAY, AND JOGGING TRAIL ALONG THE FAY AVENUE RIGHT-OF-WAY. IMPROVEMENTS WILL INCLUDE THE TRAIL, LANDSCAPING, SLOPE ENHANCEMENT, BENCHES, REST AREAS AND SIGNAGE. ACQUISITION OF PORTIONS OF THE RIGHT-OF-WAY MAY BE REQUIRED.

JUSTIFICATION: THIS PROJECT WILL PROVIDE A NEEDED BIKEWAY/WALKWAY IN THIS AREA IN ACCORDANCE WITH THE ADOPTED FAY AVENUE PRECISE PLAN.

SCHEDULE: IDENTIFIED. DESIGN AND CONSTRUCTION WILL BE SCHEDULED WHEN FUNDING IS



PROJECT: LJ-P10

COUNCIL DISTRICT: I COMMUNITY: LA JOLLA

TITLE:

### **BEACH SHOWERS**

DEPARTMENT:

PARK AND RECREATION

UNDING:	SOURCE	EXPEN/ENCUM	CONT APPROP	FY 2002	FY 2003	FY 2004	FY 2005	FY 2006	FY 2007
50,000	UNIDENTIFIED								
50,000	TOTAL								

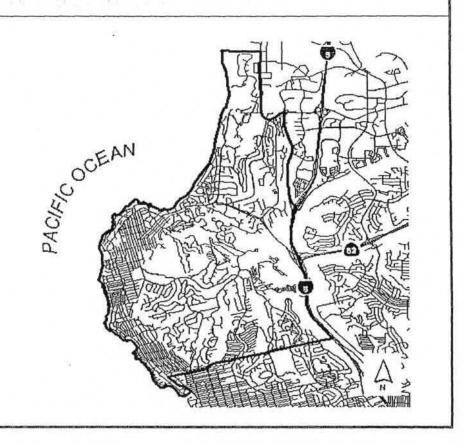
DESCRIPTION: THIS PROJECT PROVIDES FOR INSTALLATION OF SHOWERS TO APPROXIMATELY FIVE (5) EXISTING COMFORT STATIONS THROUGHOUT THE LA JOLLA COMMUNITY.

JUSTIFICATION: SHOWERS WILL PROVIDE A PUBLIC CONVENIENCE FOR RINSING SAND AND SALT WATER AND WILL HELP TO RETAIN SAND ON BEACHES AND NOT IN DRAINAGE SYSTEMS OR ON TURFED AREAS.

SCHEDULE:

DESIGN AND CONSTRUCTION WILL BE SCHEDULED WHEN FUNDING IS

IDENTIFIED.



PROJECT: LJ-P11

COUNCIL DISTRICT: 1 COMMUNITY: LA JOLLA

TITLE:

### **SOLEDAD PARK - PASSIVE IMPROVEMENTS**

DEPARTMENT:

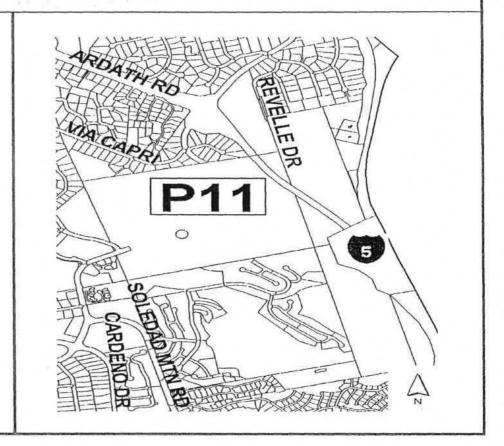
PARK AND RECREATION

UNDING:	SOURCE	EXPEN/ENCUM	CONT APPROP	FY 2002	FY 2003	FY 2004	FY 2005	FY 2006	FY 2007
400,000	UNIDENTIFIED								
400,000	TOTAL								

DESCRIPTION: THIS PROJECT WILL PROVIDE FOR THE DESIGN AND CONSTRUCTION OF PASSIVE PARK IMPROVEMENTS, TRAILS, AND LIMITED PUBLIC FACILITIES AT SOLEDAD PARK.

JUSTIFICATION: AMENITIES IN THIS HEAVILY USED PARK WILL NOT BE ADEQUATE TO MEET THE DEMANDS OF PROJECTED GROWTH IN THE COMMUNITY.

SCHEDULE: IDENTIFIED. DESIGN AND CONSTRUCTION WILL BE SCHEDULED WHEN FUNDING IS



PROJECT: LJ-P12

COUNCIL DISTRICT: 1 COMMUNITY: LA JOLLA

TITLE:

### TOURMALINE SURFING PARK - COMFORT STATION EXPANSION

DEPARTMENT: PARK AND RECREATION

UNDING:	SOURCE	EXPEN/ENCUM	CONT APPROP	FY 2002	FY 2003	FY 2004	FY 2005	FY 2006	FY 2007
500,00	00 UNIDENTIFIED								
500.00									
500,00	00 TOTAL						+ -		le de la constante de la const
ESCRIPTION:	THIS PROJECT V	VILL PROVIDE FOR THE UPG	DADE AND EVRANCION OF	COMEONE					
	URMALINE SURFING		RADE AND EXPANSION OF A	COMPORT					1
USTIFICATION:	THIS DROIGHT V	VILL PROVIDE A NEEDED FA	CH ITV AT A HEAVILY HEEF			-5:5			117
HORELINE PAR		VILL PROVIDE A NEEDED PA	CILITY AT A HEAVILY USEL	,	1	1 Sales	Letter Land		St
CHEDULE:	DESIGN AND CO	INSTRUCTION WILL BE SCH	EDULED WHEN FUNDING IS			ilia e	A HEARCS A.		1=
DENTIFIED.	DESIGN AND CC	MSTRUCTION WILL BE SCH	EDUCED WHEN FUNDING IS			A L CAR			//
		COMMUNITY PLANS: THE AND IS IN CONFORMANCE				A STATE OF THE STA	, /		/
ND GENERAL I		AND IS IN CONFORMANCE	WITH THE CITTS PROOKESS	GOIDE	) 58th	$\langle \times \rangle \rangle$		//	
						$\times$	7//	//	\_
						CHETSERS	$\times\!\!\!/\!\!\!>$	$\geq$	TURQUOISE BT
						100	<b>!</b>	TITT	7/1
					PACIFIC	00.	$\times$	DR	D,
						CEAN		CRYSTAL DR	7,5
							M	XX	T S S S S S S S S S S S S S S S S S S S
						D.	12	$\lambda \langle \rangle$	13
							12		/ -
							/		$\Delta$
					1				N

PROJECT: LJ-P13

COUNCIL DISTRICT: 1 COMMUNITY: LA JOLLA

TITLE:

# COAST BOULEVARD PARK - ACQUISITION

DEPARTMENT:

PARK AND RECREATION

UNDING:	SOURCE	EXPEN/ENCUM	CONT APPROP	FY 2002	FY 2003	FY 2004	FY 2005	FY 2006	FY 2007
8,000,00	00 UNIDENTIFIED								
8,000,00	00 TOTAL				11	N N			
	THIS PROJECT WILL		ISITION OF APPROXIMATELY					1%	A CAD
8+ ACRES OF TH	IE PARK WESTERLY	OF THE WEST CURB LINE T	O BE INCLUDED AS PARKL/	AND.	- 35	SELECT.	$\sim$	7	
USTIFICATION: STREET RIGHT-0		ARK FACILITY NEEDS ADD E DEDICATED FOR PARK US	ITIONAL PROTECTION AND E UNTIL ACQUIRED.	THE		akelik elikat	55	TO STENIA	En so
SCHEDULE: AVAILABLE.	THE RIGHT-OF-W	VAY WILL BE ACQUIRED AS	SOON AS FUNDING BECOM	ES					
THE LA JOLLA C	COMMUNITY PLAN,	OMMUNITY PLANS: THE	S PROJECT IS CONSISTENT V	WITH GUIDE			5	SILVERADOS.	首
AND GENERAL	PLAN.				P13				温声
								工厂目息	
						1 1		H	
					1 /				1/=
						月月	Cast 15		
						P		PEARL	
						11	THE		= "

PROJECT: LJ-P14

COUNCIL DISTRICT: 1 COMMUNITY: LA JOLLA

TITLE:

## COAST BOULEVARD PARK - REQUIREMENTS

DEPARTMENT:

PARK AND RECREATION

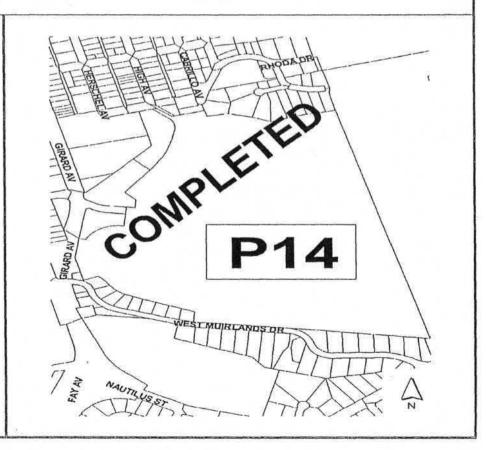
UNDING:	SOURCE	EXPEN/ENCUM	CONT APPROP	FY 2002	FY 2003	FY 2004	FY 2005	FY 2006	FY 2007
342,500	CAPOTII CAPOUT PRIV	142,500 342,500 99,158							
584,158	TOTAL	584,158							

DESCRIPTION: THIS PROJECT PROVIDED FOR THE DESIGN AND IMPROVEMENT OF COAST BOULEVARD PARK, INCLUDING LANDSCAPING, IRRIGATION SYSTEMS, STAIRWAYS, WALKS, SEATING AREAS, PLANTER AREAS, AND OTHER IMPROVEMENTS.

JUSTIFICATION: THIS PROJECT PROVIDED RENOVATION AND NECESSARY IMPROVEMENTS.

SCHEDULE: COMPLETED IN 1996.

RELATIONSHIP TO GENERAL AND COMMUNITY PLANS: THIS PROJECT IS CONSISTENT WITH THE LA JOLLA COMMUNITY PLAN, AND IS IN CONFORMANCE WITH THE CITY'S PROGRESS GUIDE AND GENERAL PLAN.



CIP:

29-563.0

PROJECT: LJ-P15

COUNCIL DISTRICT: 1 COMMUNITY: LA JOLLA

TITLE:

### COAST BOULEVARD - WALKWAY IMPROVEMENTS

DEPARTMENT:

PARK AND RECREATION

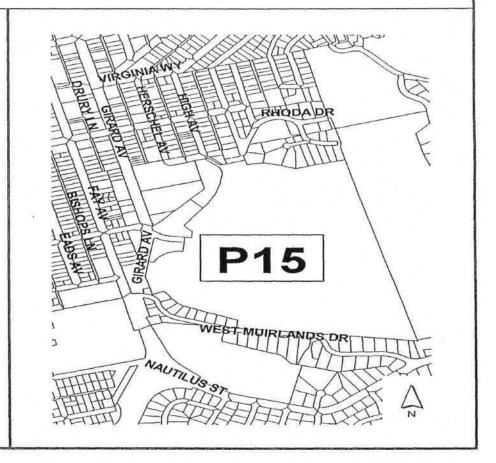
NDING:	SOURCE	EXPEN/ENCUM	CONT APPROP	FY 2002	FY 2003	FY 2004	FY 2005	FY 2006	FY 2007
70,000 325,000 50,000		12,737	312,263 50,000	70,000 40,000					
445,000	TOTAL	12,737	362,263	110,000	0	0	0	0	

DESCRIPTION: THIS PROJECT PROVIDES FOR IMPROVEMENTS TO COAST BOULEVARD BETWEEN THE LIFEGUARD STATION AND THE PEOPLE'S WALL TO INCREASE PARKING, REDUCE STREET WIDTH TO PROVIDE A WIDER WALKWAY AND LANDSCAPED AREA, AND ERECT BARRIERS FOR SLOPE PROTECTION.

JUSTIFICATION: THIS PROJECT IS A PRIORITY FOR THE COMMUNITY AND EXPANDS THE USE OF THE AREA FOR EXISTING AND FUTURE RESIDENTS.

SCHEDULE: DESIGN WAS SCHEDULED IN FY2000, AND IS SCHEDULED TO CONTINUE THROUGH FY2002. CONSTRUCTION IS SCHEDULED IN FY 2002.

RELATIONSHIP TO GENERAL AND COMMUNITY PLANS: THIS PROJECT IS CONSISTENT WITH THE LA JOLLA COMMUNITY PLAN, AND IS IN CONFORMANCE WITH THE CITY'S PROGRESS GUIDE AND GENERAL PLAN.



CIP:

29-486.0

PROJECT: LJ-P16

COUNCIL DISTRICT: 1 COMMUNITY: LA JOLLA

TITLE:

### ELLEN BROWNING SCRIPPS PARK

DEPARTMENT:

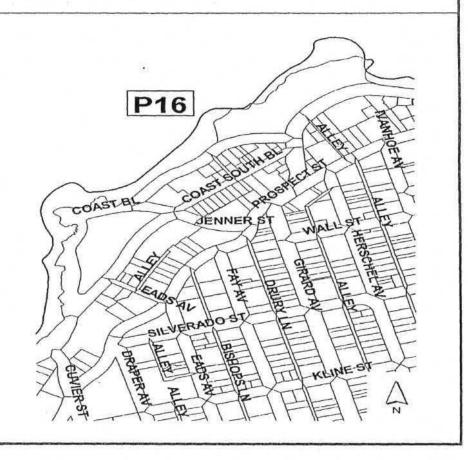
PARK AND RECREATION

UNDING:	SOURCE	EXPEN/ENCUM	CONT APPROP	FY 2002	FY 2003	FY 2004	FY 2005	FY 2006	FY 2007
1,000,000	UNIDENTIFIED				1				
				1	1				
1,000,000	TOTAL					1			

<u>DESCRIPTION:</u> THIS PROJECT WILL PROVIDE FOR THE DESIGN AND CONSTRUCTION OF THE COVE AND ADJACENT COASTAL BLUFFS. IMPROVEMENTS MAY INCLUDE ADA ACCESS TO THE COVE, IMPROVED TRAILS AND VIEW POINTS OVERLOOKING THE OCEAN.

<u>JUSTIFICATION:</u> THESE ADDITIONAL FACILITIES WILL ENHANCE THIS HEAVILY USED OCEANFRONT PARK.

SCHEDULE: IDENTIFIED. DESIGN AND CONSTRUCTION WILL BE SCHEDULED WHEN FUNDING IS



PROJECT: LJ-P17

COUNCIL DISTRICT: 1 COMMUNITY: LA JOLLA

TITLE:

### COASTAL PARK IMPROVEMENTS

DEPARTMENT:

PARK AND RECREATION

UNDING:	SOURCE	EXPEN/ENCUM	CONT APPROP	FY 2002	FY 2003	FY 2004	FY 2005	FY 2006	FY 2007
1,000,000	UNIDENTIFIED								
		}							
1,000,000	TOTAL								

DESCRIPTION: THIS PROJECT WILL PROVIDE FOR SHELTERS, IMPROVED WALKWAYS, COASTAL PROTECTION DEVICES AND IMPROVEMENTS SUCIL AS BENCHES, TABLES AND ADDITIONAL PARKING AT VARIOUS COASTAL PARKS.

JUSTIFICATION: THESE ADDITIONAL FACILITIES WILL ENHANCE THE HEAVILY USED COASTAL PARKS.

SCHEDULE: IDENTIFIED. DESIGN AND CONSTRUCTION WILL BE SCHEDULED WHEN FUNDING IS



PROJECT: LJ-P18

COUNCIL DISTRICT: 1 COMMUNITY: LA JOLLA

TITLE:

### NAUTILUS NEIGHBORHOOD PARK

DEPARTMENT:

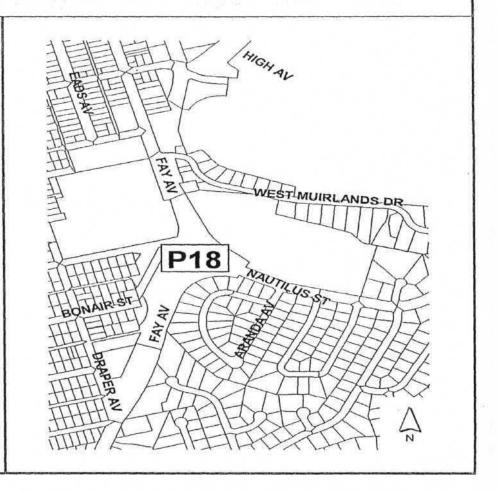
PARK AND RECREATION

UNDING:	SOURCE	EXPEN/ENCUM	CONT APPROP	FY 2002	FY 2003	FY 2004	FY 2005	FY 2006	FY 2007
1,000,000	UNIDENTIFIED								
		=							
1,000,000	TOTAL							1	

DESCRIPTION: THIS PROJECT WILL PROVIDE FOR THE DEVELOPMENT OF A FOUR ACRE
NEIGHBORHOOD PARK AT THE AREA SOUTH OF NAUTILUS STREET ON THE FAY AVENUE RIGHT-OF-WAY.

JUSTIFICATION: THIS PROJECT WILL PROVIDE NEEDED POPULATION BASED PARK FACILITIES IN THE LA JOLLA AREA.

SCHEDULE: LAND ACQUISITION, DESIGN AND CONSTRUCTION WILL BE SCHEDULED WHEN FUNDING IS IDENTIFIED.



PROJECT: LJ-P19

COUNCIL DISTRICT: 1 COMMUNITY: LA JOLLA

TITLE:

### LA JOLLA SWIMMING POOL

DEPARTMENT:

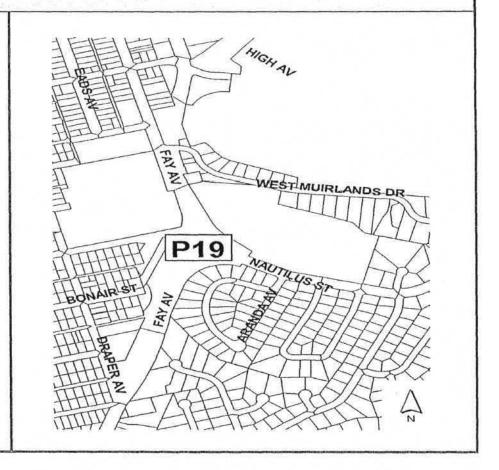
PARK AND RECREATION

UNDING:	SOURCE	EXPEN/ENCUM	CONT APPROP	FY 2002	FY 2003	FY 2004	FY 2005	FY 2006	FY 2007
4,000,000	UNIDENTIFIED								
					1				
4,000,000	TOTAL								

DESCRIPTION: THIS PROJECT WILL PROVIDE FOR A SWIMMING POOL AT THE PROPOSED NAUTILUS NEIGHBORHOOD PARK, LOCATED AT THE AREA SOUTH OF NAUTILUS STREET ON THE FAY AVENUE RIGHT-OF-WAY.

JUSTIFICATION: THE LA JOLLA COMMUNITY PLAN AREA IS DEFICIENT IN POPULATION-BASED PARK ACRES AND FACILITIES. THE GENERAL PLAN RECOMMENDS THAT SERVICES BE PROVIDED IF FACILITIES AND/OR LAND ARE NOT AVAILABLE.

SCHEDULE: LAND ACQUISITION, DESIGN AND CONSTRUCTION WILL BE SCHEDULED WHEN FUNDING IS IDENTIFIED.



PROJECT: LJ-P20

COUNCIL DISTRICT: 1 COMMUNITY: LA JOLLA

TITLE:

## NEIGHBORHOOD/MINI-PARK ACQUISITION, DESIGN AND CONSTRUCTION

DEPARTMENT:

PARK AND RECREATION

FUNDING:	SOURCE	EXPEN/ENCUM	CONT APPROP	FY 2002	IFY 2003	FY 2004	FY 2005	FY 2006	FY 2007
26,000,000	UNIDENTIFIED								
26,000,000	TOTAL								

DESCRIPTION: THIS PROJECT WILL PROVIDE FOR THE ACQUISITION, DESIGN, MITIGATION, AND CONSTRUCTION OF APPROXIMATELY ELEVEN (11) USEABLE ACRES LOCATED THROUGHOUT THE COMMUNITY.

JUSTIFICATION: THE LA JOLLA COMMUNITY PLAN AREA IS DEFICIENT IN POPULATION-BASED PARK ACRES AND FACILITIES. THE GENERAL PLAN RECOMMENDS THAT SERVICES BE PROVIDED IF FACILITIES AND/OR LAND ARE NOT AVAILABLE.

SCHEDULE: LAND ACQUISITION, DESIGN AND CONSTRUCTION WILL BE SCHEDULED WHEN FUNDING IS IDENTIFIED.



PROJECT: LJ-P21

COUNCIL DISTRICT: 1 COMMUNITY: LA JOLLA

TITLE:

### WINDANSEA EROSION CONTROL PLAN

DEPARTMENT:

PARK AND RECREATION

INDING:	SOURCE	EXPEN/ENCUM	CONT APPROP	FY 2002	FY 2003	FY 2004	FY 2005	FY 2006	FY 2007
100,000	STATE TOT UNIDENTIFIED	150,000		100,000	325,000				
575,000	TOTAL	150,000		100,000	325,000				

DESCRIPTION: THIS PROJECT PROVIDES FOR THE EROSION CONTROL, IMPROVEMENT, EXPANSION, AND PROTECTION OF CLIFFS AND BEACHES.

JUSTIFICATION: THIS PROJECT WILL PROVIDE COASTAL BLUFF STABILITY WITH ADDITIONAL EROSION CONTROL PLANTING AND IMPROVE STORM WATER PROTECTION THROUGH UPGRADES TO THE EXISTING STORM DRAIN SYSTEMS.

SCHEDULE: DESIGN IS SCHEDULED TO BEGIN IN FISCAL YEAR 2001 AND CONSTRUCTION IS SCHEDULED TO BEGIN IN FISCAL YEAR 2003.



PROJECT: LJ-P22

COUNCIL DISTRICT: 1 COMMUNITY: LA JOLLA

TITLE:

### LA JOLLA COVE - COMFORT STATION IMPROVEMENTS

DEPARTMENT:

PARK AND RECREATION

UNDING:	SOURCE	EXPEN/ENCUM	CONT APPROP	FY 2002	FY 2003	FY 2004	FY 2005	FY 2006	FY 2007
115,000	тот		100,000	15,000					
115,000	TOTAL		100,000	15,000					

DESCRIPTION:

THIS PROJECT PROVIDES FOR A NEW FAMILY RESTROOM.

JUSTIFICATION: THE EXISTING STRUCTURE IS DETERIORATING. A FAMILY RESTROOM ALLOWS A CHILD TO BE ACCOMPANIED BY A FAMILY MEMBER OF THE OPPOSITE SEX TO ASSURE THE CHILD'S SAFETY.

SCHEDULE: IS IDENTIFIED. DESIGN IS COMPLETE. CONSTRUCTION WILL BE SCHEDULED WHEN FUNDING

RELATIONSHIP TO GENERAL AND COMMUNITY PLANS: THIS PROJECT IS CONSISTENT WITH THE LA JOLLA COMMUNITY PLAN, AND IS IN CONFORMANCE WITH THE CITY'S PROGRESS GUIDE AND GENERAL PLAN.



CIP:

29-495.0

PROJECT: LJ-P23

COUNCIL DISTRICT: 1 COMMUNITY: LA JOLLA

TITLE:

### CHILDREN'S POOL - LIFEGUARD STATION AND RESTROOM IMPROVEMENTS

DEPARTMENT:

PARK AND RECREATION

INDING:	SOURCE	EXPEN/ENCUM	CONT APPROP	FY 2002	FY 2003	FY 2004	FY 2005	FY 2006	FY 2007
120,000 989,927	TOT UNIDENTIFIED		120,000		989,927				
1,109,927	TOTAL		120,000		989,927				

DESCRIPTION: THIS PROJECT PROVIDES FOR A NEW LIFEGUARD STATION, RESTROOMS THAT COMPLY WITH ADA REQUIREMENTS, AND A FAMILY RESTROOM.

JUSTIFICATION: THE EXISTING STRUCTURE IS DETERIORATING. A FAMILY RESTROOM ALLOWS A CHILD TO BE ACCOMPANIED BY A FAMILY MEMBER OF THE OPPOSITE SEX TO ASSURE THE CHILD'S SAFETY.

SCHEDULE: DESIGN IS COMPLETE. CONSTRUCTION WILL BE SCHEDULED WHEN FUNDING IS IDENTIFIED.

RELATIONSHIP TO GENERAL AND COMMUNITY PLANS: THIS PROJECT IS CONSISTENT WITH THE LA JOLLA COMMUNITY PLAN, AND IS IN CONFORMANCE WITH THE CITY'S PROGRESS GUIDE AND GENERAL PLAN.



CIP:

29-494.0

PROJECT: LJ-P24

COUNCIL DISTRICT: 1 COMMUNITY: LA JOLLA

TITLE:

## **SOLEDAD PARK - COMFORT STATION**

PARK AND RECREATION

NDING: SOURCE EXPEN/ENCUM	CONT APPROP	FY 2002	FY 2003	FY 2004	FY 2005	FY 2006	FY 2007
680,000 UNIDENTIFIED							
680,000 TOTAL		· a representation	Carlo Tal Carlos	of antiquest opposit		L	
	THE T						
SCRIPTION: THIS PROJECT WILL PROVIDE FOR THE DESI COMFORT STATION AT SOLEDAD PARK.	GN AND CONSTRUCTION O	F	77	际数	EME	( &	=====
STIFICATION: AMENITIES IN THIS HEAVILY USED PARK W	LL NOT BE ADEQUATE TO	MEET THE	- XX	出		CHITO COROMANOSE.	1
MANDS OF PROJECTED GROWTH IN THE COMMUNITY.		Marriero De Milliotte	1 3/5	出世	ZHA		, /
HEDULE: DESIGN AND CONSTRUCTION WILL BE SCHE	DULED WHEN FUNDING IS		XXX	17751	AZZ	WE TO	-
ENTIFIED.				- SVI		The state of the s	18
LATIONSHIP TO GENERAL AND COMMUNITY PLANS: THIS IE LA JOLLA COMMUNITY PLAN, AND IS IN CONFORMANCE W			与		^	\	14
ND GENERAL PLAN.			/		P2	4	1
			VIACAP	m	$\circ$		
			=	SOTEONO SWEET WO			
				201			CH
			一点	個	FAMTO	LAMETUON	35
			早	0	多層	5	^ ^
			7 591	EDAD MININD	11 171 11		N

PROJECT: LJ-L1

COUNCIL DISTRICT: 1 COMMUNITY: LA JOLLA

TITLE:

### FLORENCE RIFORD/LA JOLLA BRANCH LIBRARY

DEPARTMENT:

LIBRARY

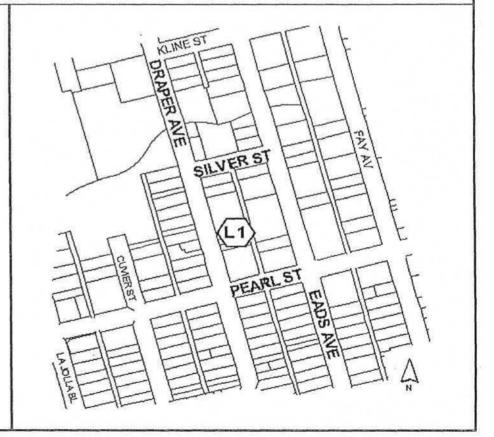
UNDING:	SOURCE	EXPEN/ENCUM	CONT APPROP	FY 2002	FY 2003	FY 2004	FY 2005	FY 2006	FY 2007
4,232,000 I	PRIV	60,000		447,840	3,724,160				
4,232,000	TOTAL	60,000	0	447,840	3,724,160				

DESCRIPTION: THIS PROJECT PROVIDES FOR A 15,700 SQUARE FOOT EXPANSION OF THE LA JOLLA/RIFORD LIBRARY ON A LOT ADJOINING THE EXISTING BUILDING. THE FRIENDS OF THE LIBRARY GROUP FUNDRAISING CAMPAIGN TO RAISE THE FUNDS NECESSARY FOR EXPANSION.

JUSTIFICATION: THE CURRENT LIBRARY IS TOO SMALL TO PROVIDE ADEQUATE SPACE FOR LIBRARY AND COMPUTER SERVICES THAT ARE IN HIGH DEMAND IN THIS COMMUNITY.

SCHEDULE: DESIGN BEGAN IN FY 1999. CONSTRUCTION IS SCHEDULED TO BEGIN IN MAY 2002 AND BE COMPLETED BY FALL 2002.

RELATIONSHIP TO GENERAL AND COMMUNITY PLANS: THIS PROJECT IS CONSISTENT WITH THE LA JOLLA COMMUNITY PLAN, AND IS IN CONFORMANCE WITH THE CITY'S PROGRESS GUIDE AND GENERAL PLAN.



CIP:

35-094.0

PROJECT: LJ-L2

COUNCIL DISTRICT: 1 COMMUNITY: LA JOLLA

TITLE:

### FLORENCE RIFORD/LA JOLLA BRANCH LIBRARY - PARKING LOT EXPANSION

DEPARTMENT:

LIBRARY

UNDING:	SOURCE	EXPEN/ENCUM	CONT APPROP	FY 2002	FY 2003	FY 2004	FY 2005	FY 2006	FY 2007
11,702	DIF	11,702							
11,702	TOTAL	11,702							

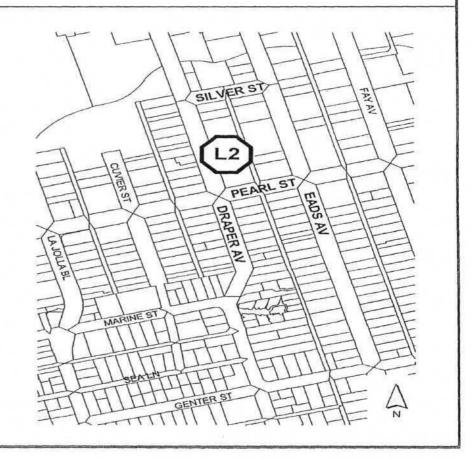
DESCRIPTION: THIS PROJECT WILL CREATE ADDITIONAL PARKING AT THE FLORENCE RIFORD/ LA JOLLA BRANCH LIBRARY ON A LOT ADJOINING THE LIBRARY. A MATERIALS THEFT DETECTION SYSTEM WILL ALSO BE ADDED TO THE FACILITY.

JUSTIFICATION: THE EXISTING 10,000 SQUARE FOOT BRANCH LIBRARY IS HEAVILY USED AND HAS ONLY 23 PARKING SPACES. CURRENT LIBRARY STANDARDS SUGGEST 1 SPACE FOR EVERY 200 SQUARE FEET OF BUILDING AREA. THIS EXPANSION WILL PROVIDE MORE ADEQUATE PARKING FOR THIS FACILITY, AND THE THEFT DETECTION SYSTEM WILL PROVIDE ENHANCED SECURITY FOR LIBRARY COLLECTIONS.

SCHEDULE:

PROJECT CANCELLED.

RELATIONSHIP TO GENERAL AND COMMUNITY PLANS: THIS PROJECT IS CONSISTENT WITH THE LA JOLLA COMMUNITY PLAN, AND IS IN CONFORMANCE WITH THE CITY'S PROGRESS GUIDE AND GENERAL PLAN.



CIP:

35-083.0

PROJECT: LJ-F1

COUNCIL DISTRICT: 1 COMMUNITY: LA JOLLA

TITLE:

### FIRE STATION #13 VENTILATION IMPROVEMENTS

DEPARTMENT:

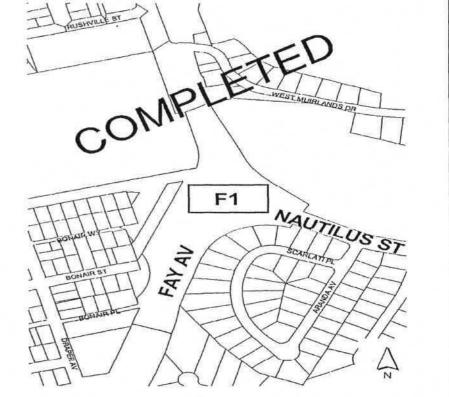
FIRE

UNDING: SOURCE EXPEN/ENCUM	CONT APPROP	FY 2002	FY 2003	FY 2004	FY 2005	FY 2006	FY 2007
12,000 DIF 12,000							
12,000 TOTAL 12,000							
			10 2. 1 9.0			P	
DESCRIPTION: THIS PROJECT PROVIDED FOR VEHICLE E	XHAUST OF APPARATUS ARE	AS.		111 1	i		
THE INSTALLATION OF POWER EXHAUST FAN SYSTEMS AT 3 PENTILATION OF THE APPARATUS AREAS. MINOR STRUCTU			I I	JEHVILLE ST			
CONJUNCTION WITH INSTALLATION.	,				LAN	10	
			1		ETE	CEL	
USTIFICATION; THIS PROJECT PROVIDED FOR VEHICLE E IN FIRE STATIONS. DIESEL EXHAUST FROM FIRE APPARATU				\	-I-F		7
THIS PROJECT PROVIDED FOR DIRECT EXHAUST OF ALL APP			1	. 1	DL	-WEST MURLANDS DI	

SCHEDULE:

PROJECT COMPLETED.

RELATIONSHIP TO GENERAL AND COMMUNITY PLANS: THIS PROJECT IS CONSISTENT WITH THE LA JOLLA COMMUNITY PLAN, AND IS IN CONFORMANCE WITH THE CITY'S PROGRESS GUIDE AND GENERAL PLAN.



CIP:

33-079.6

PROJECT: LJ-F2

COUNCIL DISTRICT: 1 COMMUNITY: LA JOLLA

TITLE:

### FIRE STATION # 13 - PERMANENT FACILITY

DEPARTMENT:

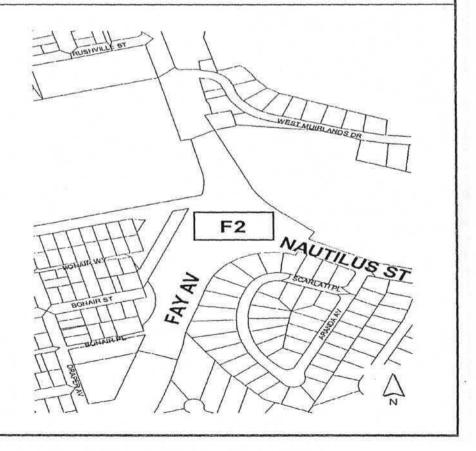
FIRE

FUNDING:	SOURCE	EXPEN/ENCUM	CONT APPROP	FY 2002	FY 2003	FY 2004	FY 2005	FY 2006	FY 2007
2,300,000	UNIDENTIFIED	1							
2,300,000	TOTAL								

DESCRIPTION: THIS PROJECT WILL PROVIDE FOR A PERMANENT FACILITY TO REPLACE THE TEMPORARY FACILITY NOW SERVING THE LA JOLLA COMMUNITY. A FULL-SIZE AND FULLY FUNCTIONAL FIRE STATION IS NEEDED TO ACCOMMODATE ADDITIONAL APPARATUS AND FIREFIGHTERS REQUIRED TO MAINTAIN THE EXISTING LEVEL OF SERVICE.

JUSTIFICATION; THE EXISTING FACILITY IS A TEMPORARY FACILITY. THIS PROJECT IS REQUIRED TO MAINTAIN ADEQUATE COVERAGE OF THE SERVICE AREA.

SCHEDULE: IS IDENTIFIED. DESIGN AND CONSTRUCTION WILL BE SCHEDULED WHEN FUNDING



PROJECT: LJ-F3

COUNCIL DISTRICT: 1 COMMUNITY: LA JOLLA

TITLE:

### **FIRE STATION #21**

DEPARTMENT:

FIRE

UNDING:	SOURCE	EXPEN/ENCUM	CONT APPROP	FY 2002	FY 2003	FY 2004	FY 2005	FY 2006	FY 2007
200,000	UNIDENTIFIED								
		*							
200,000	TOTAL								

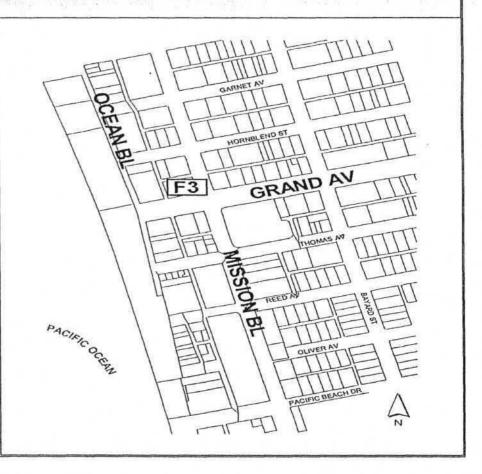
DESCRIPTION: THIS EXISTING FIRE STATION HAS BEEN IN CONTINUOUS SERVICE SINCE 1979
AND IS IN NEED OF RENOVATION TO MAINTAIN ITS CURRENT LEVEL OF SERVICE TO THE COMMUNITY,
10% OF THE TOTAL PROJECT COST IS CONSIDERED TO BE THE APPROPRIATE SHARE FOR LA JOLLA
WITH PACIFIC BEACH AND MISSION BEACH CONTRIBUTING A TOTAL OF 90% OF THE COSTS.

JUSTIFICATION: SERVICE AREA. THIS PROJECT IS REQUIRED TO MAINTAIN ADEQUATE COVERAGE OF THE

SCHEDULE:

DESIGN AND CONSTRUCTION WILL BE SCHEDULED WHEN FUNDING IS

IDENTIFIED.



PROJECT: LJ-F4

COUNCIL DISTRICT: 1 COMMUNITY: LA JOLLA

TITLE:

**FIRE STATION #45** 

[FORMERLY FIRE STATION #48]

DEPARTMENT:

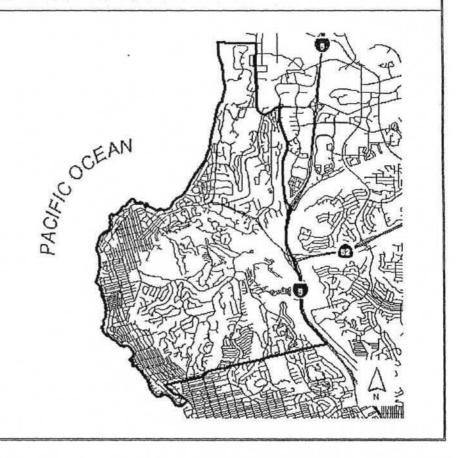
FIRE

UNDING:	SOURCE	EXPEN/ENCUM	CONT APPROP	FY 2002	FY 2003	FY 2004	FY 2005	FY 2006	FY 2007
560,000	UNIDENTIFIED								
560,000	TOTAL								d

DESCRIPTION: THIS PROJECT WILL PROVIDE A NEW FIRE FACILITY TO SUPPORT THE NEEDS OF THE COMMUNITY. 10% OF THE TOTAL PROJECT COST IS CONSIDERED TO BE THE APPROPRIATE SHARE FOR LA JOLLA, WITH PACIFIC BEACH, MISSION BEACH AND CLAIREMONT MESA CONTRIBUTING A TOTAL OF 90% OF THE PROJECT COST.

JUSTIFICATION: THIS PROJECT IS REQUIRED TO MAINTAIN ADEQUATE COVERAGE OF THE SERVICE AREA.

SCHEDULE: LAND ACQUISITION, DESIGN AND CONSTRUCTION WILL BE SCHEDULED WHEN FUNDING IS IDENTIFIED.



# **Development Impact Fee Schedule**

The resulting impact fees for the La Jolla community planning area are as follows:

R	ESIDEN	TIAL PR	OPER'	ТҮ	COMMERCIAL	INDUSTRIAL
Transportation	Transportation Park& Library Fire Total per Residential Unit  \$ Per Residential Unit					Fire
	\$ Per I	Residentia	\$/Trip	\$1000 sq.ft. of Gross Building Area (GBA)		
\$784	\$3,569	\$293	\$148	\$4,794	\$171	\$148