

TITLE: OCEAN BEACH STORM DRAINS

DEPARTMENT: TRANSPORTATION & STORM WATER PROJECT: T-1 COUNCIL DISTRICT: 2

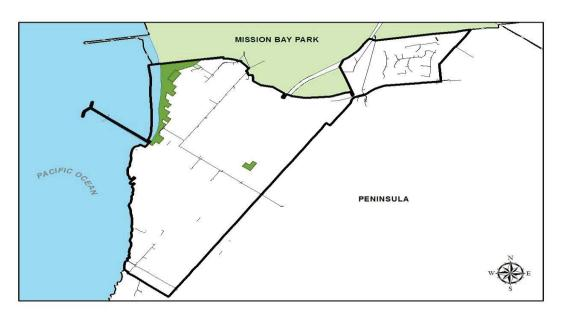
CIP NO.: COMMUNITY PLAN: OCEAN BEACH

DESCRIPTION: THIS PROJECT WILL IMPLEMENT BEST MANAGEMENT PRACTICES AS PART OF PROJECTS FOR THE CONSTRUCTION, ENHANCEMENT,

EXPANSION, OR EXTENSION OF STORM WATER CONVEYANCE SYSTEMS.

JUSTIFICATION: THIS PROJECT IS CONSISTENT WITH THE OCEAN BEACH COMMUNITY PLAN AND GENERAL PLAN GUIDELINES AND IS NEEDED TO

SERVE THE COMMUNITY AT FULL BUILDOUT.



FUNDING:	SOURCE	EXPEN/ENCUM	CONT APPR	FY 2014	FY 2015	FY 2016	FY 2017	FY 2018	FY 2019
\$9,644,200	UNIDENTIFIED								
\$9,644,200	TOTAL	\$0	\$0	\$0	\$0	\$0	\$0	\$0	\$0

TITLE: OCEAN BEACH TRAFFIC SIGNAL UPGRADES

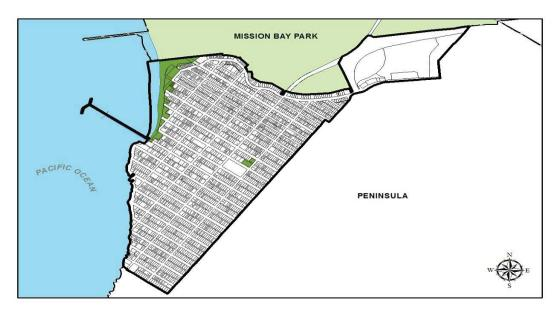
DEPARTMENT: TRANSPORTATION & STORM WATER PROJECT: T-2 COUNCIL DISTRICT: 2

CIP NO.: COMMUNITY PLAN: OCEAN BEACH

DESCRIPTION: THIS PROJECT WILL PROVIDE FOR THE MODIFICATION OF EXISTING TRAFFIC SIGNALS AT VARIOUS LOCATIONS.

JUSTIFICATION: THIS PROJECT IS CONSISTENT WITH THE OCEAN BEACH COMMUNITY PLAN AND GENERAL PLAN GUIDELINES AND IS NEEDED TO

SERVE THE COMMUNITY AT FULL BUILDOUT.



FUNDING:	SOURCE	EXPEN/ENCUM	CONT APPR	FY 2014	FY 2015	FY 2016	FY 2017	FY 2018	FY 2019
\$270,000	UNIDENTIFIED								
\$270,000	TOTAL	\$0	\$0	\$0	\$0	\$0	\$0	\$0	\$0

TITLE: NORTH OCEAN BEACH GATEWAY PHASE II

DEPARTMENT: PARK & RECREATION PROJECT: T-3

COUNCIL DISTRICT: 2
CIP NO.: S-12041 COMMUNITY PLAN: OCEAN BEACH

DESCRIPTION: THIS PROJECT WILL PROVIDE FOR THE DESIGN AND CONSTRUCTION OF DISABLED ACCESSIBLE WALKWAY WITH LANDINGS TO COMPLY

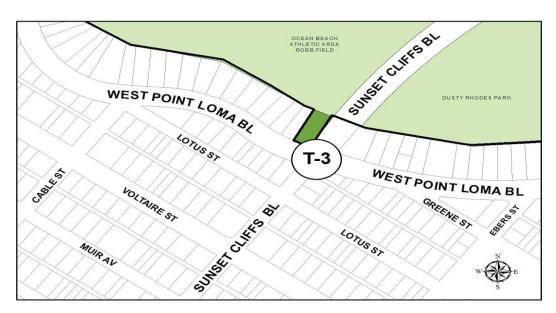
WITH CURRENT AMERICAN WITH DISABILITY ACT REQUIREMENTS. THIS PROJECT WILL ALSO CONNECT THE EXISTING ENTRY PLAZA TO

THE NORTH END OF THE PROJECT SITE WHICH IS ADJACENT TO ROBB FIELD.

JUSTIFICATION: THIS PROJECT IS CONSISTENT WITH THE OCEAN BEACH COMMUNITY PLAN AND GENERAL PLAN GUIDELINES AND IS NEEDED TO SERVE

THE COMMUNITY AT FULL BUILDOUT.

SCHEDULE: CONSTRUCTION IS ANTICIPATED TO BE COMPLETED IN FISCAL YEAR 2014.



FUNDING:	SOURCE	EXPEN/ENCUM	CONT APPR	FY 2014	FY 2015	FY 2016	FY 2017	FY 2018	FY 2019
	OCEAN BEACH								
	DEVELOPMENT								
\$200,000	IMPACT FEES								
	TOT COSTAL								
\$198,000 I	INFRASTRUCTURE								
\$100,000	GRANT FUND								
\$498,000	TOTAL	\$0	\$0	\$0	\$0	\$0	\$0	\$0	\$0

TITLE: TRAFFIC SIGNAL AT BACON STREET AND WEST POINT LOMA AVENUE

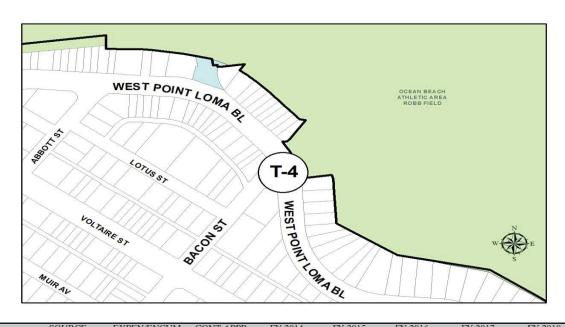
DEPARTMENT: TRANSPORTATION & STORM WATER **PROJECT:** T-4 COUNCIL DISTRICT: 2

CIP NO.: COMMUNITY PLAN: OCEAN BEACH

DESCRIPTION: THIS PROJECT WILL INSTALL A TRAFFIC SIGNAL AT THE INTERSECTION OF BACON STREET AND WEST POINT LOMA AVENUE.

JUSTIFICATION: THIS PROJECT IS CONSISTENT WITH THE OCEAN BEACH COMMUNITY PLAN AND GENERAL PLAN GUIDELINES AND IS NEEDED TO

SERVE THE COMMUNITY AT FULL BUILDOUT.



FUNDING:	SOURCE	EXPEN/ENCUM	CONT APPR	FY 2014	FY 2015	FY 2016	FY 2017	FY 2018	FY 2019
\$ 275,000	UNIDENTIFIED								
\$255 000	TOTAL	¢Ω	ΦΩ.	\$0	\$0	ф О	C O	ΦΩ.	ΦΩ.
\$275,000	TOTAL	\$0	\$0	\$0	\$0	\$0	\$0	\$0	\$0

TITLE: OCEAN BEACH COUNTDOWN TIMERS

DEPARTMENT: TRANSPORTATION & STORM WATER PROJECT: T-5
COUNCIL DISTRICT: 2

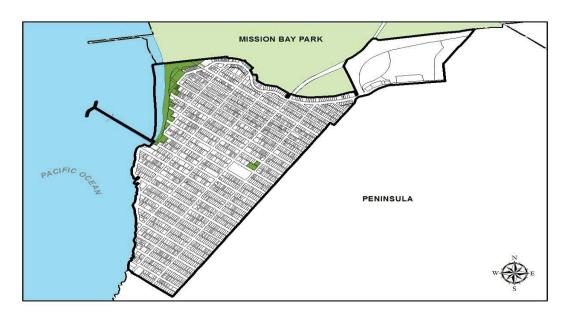
CIP NO.: COMMUNITY PLAN: OCEAN BEACH

DESCRIPTION: THIS PROJECT PROVIDES FOR THE INSTALLATION OF PEDESTRIAN COUNTDOWN TIMERS AT 8 TRAFFIC SIGNALS WITHIN THE

COMMUNITY.

JUSTIFICATION: THIS PROJECT IS CONSISTENT WITH THE OCEAN BEACH COMMUNITY PLAN AND GENERAL PLAN GUIDELINES AND IS NEEDED TO

SERVE THE COMMUNITY AT FULL BUILDOUT.



FUNDING:	SOURCE	EXPEN/ENCUM	CONT APPR	FY 2014	FY 2015	FY 2016	FY 2017	FY 2018	FY 2019
\$40,000	UNIDENTIFIED								
\$40,000	TOTAL	0.2	\$0	\$0	\$0	\$0	\$0	\$0	\$0
\$40,000	IOIAL	\$0	\$0	\$0	\$0	\$0	\$0	20	\$0

TITLE: TRAFFIC SIGNAL AT BRIGHTON AVENUE AND SUNSET CLIFFS BOULEVARD

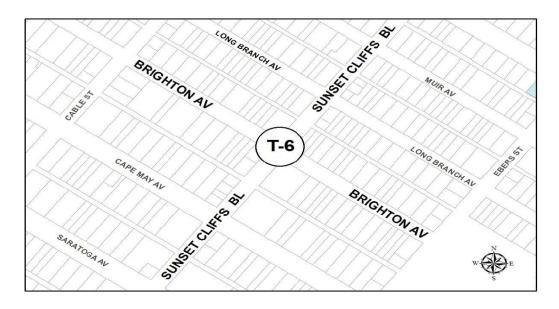
DEPARTMENT: TRANSPORTATION & STORM WATER PROJECT: T-6
COUNCIL DISTRICT: 2

CIP NO.: COMMUNITY PLAN: OCEAN BEACH

DESCRIPTION: THIS PROJECT WILL INSTALL A TRAFFIC SIGNAL AT THE INTERSECTION OF BRIGHTON AVENUE AND SUNSET CLIFFS BOULEVARD.

JUSTIFICATION: THIS PROJECT IS CONSISTENT WITH THE OCEAN BEACH COMMUNITY PLAN AND GENERAL PLAN GUIDELINES AND IS NEEDED TO

SERVE THE COMMUNITY AT FULL BUILDOUT.



FUNDING:	SOURCE	EXPEN/ENCUM	CONT APPR	FY 2014	FY 2015	FY 2016	FY 2017	FY 2018	FY 2019
\$ 275,000	UNIDENTIFIED								
,									
\$275,000	TOTAL	\$0	\$0	\$0	\$0	\$0	\$0	\$0	\$0
\$273,000	TOTAL	Φ0	Φ0	ΦΟ	ΦU	ΦU	\$0	φU	\$0

TITLE: TRAFFIC SIGNAL AT ORCHARD AVENUE AND SUNSET CLIFFS BOULEVARD

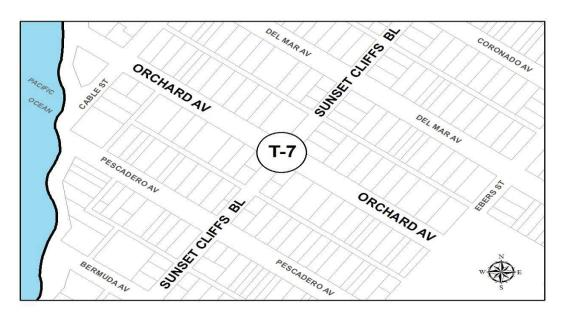
DEPARTMENT: TRANSPORTATION & STORM WATER PROJECT: T-7
COUNCIL DISTRICT: 2

CIP NO.: COMMUNITY PLAN: OCEAN BEACH

DESCRIPTION: THIS PROJECT WILL INSTALL A TRAFFIC SIGNAL AT THE INTERSECTION OF ORCHARD AVENUE AND SUNSET CLIFFS BOULEVARD.

JUSTIFICATION: THIS PROJECT IS CONSISTENT WITH THE OCEAN BEACH COMMUNITY PLAN AND GENERAL PLAN GUIDELINES AND IS NEEDED TO

SERVE THE COMMUNITY AT FULL BUILDOUT.



FUNDING:	SOURCE	EXPEN/ENCUM	CONT APPR	FY 2014	FY 2015	FY 2016	FY 2017	FY 2018	FY 2019
\$ 275,000	UNIDENTIFIED								
\$275,000	TOTAL	\$0	\$0	\$0	\$0	\$0	\$0	\$0	\$0

PEDESTRIAN INDICATORS AND ADA PEDESTRIAN RAMPS AT NARRAGANSETT

TITLE: AVENUE AND SUNSET CLIFFS BOULEVARD

DEPARTMENT: TRANSPORTATION & STORM WATER PROJECT: T-8
COUNCIL DISTRICT: 2

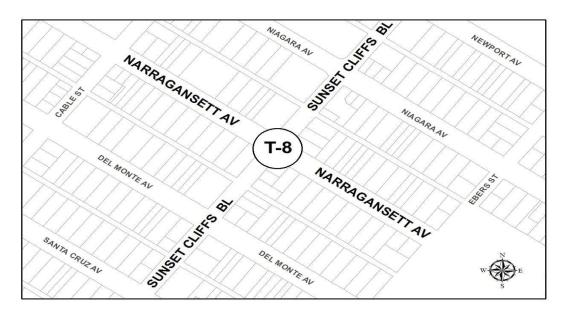
CIP NO.: COMMUNITY PLAN: OCEAN BEACH

DESCRIPTION: THIS PROJECT WILL INSTALL PEDESTRIAN INDICATORS AND ADA PEDESTRIAN RAMPS AT THE INTERSECTION OF NARRAGANSETT

AVENUE AND SUNSET CLIFFS BOULEVARD.

JUSTIFICATION: THIS PROJECT IS CONSISTENT WITH THE OCEAN BEACH COMMUNITY PLAN AND GENERAL PLAN GUIDELINES AND IS NEEDED TO

SERVE THE COMMUNITY AT FULL BUILDOUT.



FUNDING:	SOURCE	EXPEN/ENCUM	CONT APPR	FY 2014	FY 2015	FY 2016	FY 2017	FY 2018	FY 2019
\$ 53,000	UNIDENTIFIED								
\$53,000	TOTAL	\$0	\$0	\$0	\$0	\$0	\$0	\$0	\$0

SIDEWALK AND CURB RAMPS AT WEST POINT LOMA BOULEVARD AND BACON

TITLE: STREET

DEPARTMENT: TRANSPORTATION & STORM WATER PROJECT: T-9
COUNCIL DISTRICT: 2

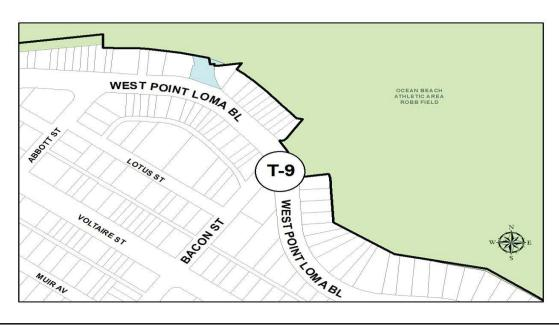
CIP NO.: COMMUNITY PLAN: OCEAN BEACH

DESCRIPTION: THIS PROJECT WILL INSTALL SIDEWALK AND CURB RAMPS AT THE INTERSECTION OF WEST POINT LOMA BOULEVARD AND SUNSET

CLIFFS BOULEVARD.

JUSTIFICATION: THIS PROJECT IS CONSISTENT WITH THE OCEAN BEACH COMMUNITY PLAN AND GENERAL PLAN GUIDELINES AND IS NEEDED TO

SERVE THE COMMUNITY AT FULL BUILDOUT.



FUNDING:	SOURCE	EXPEN/ENCUM	CONT APPR	FY 2014	FY 2015	FY 2016	FY 2017	FY 2018	FY 2019
\$ 115,000	UNIDENTIFIED								
\$115,000	TOTAL	\$0	\$0	\$0	\$0	\$0	\$0	\$0	\$0

PEDESTRIAN CONNECTIONS ON WEST POINT LOMA BOULEVARD AT NIMITZ

TITLE: BOULEVARD

DEPARTMENT: TRANSPORTATION & STORM WATER PROJECT: T-10 COUNCIL DISTRICT: 2

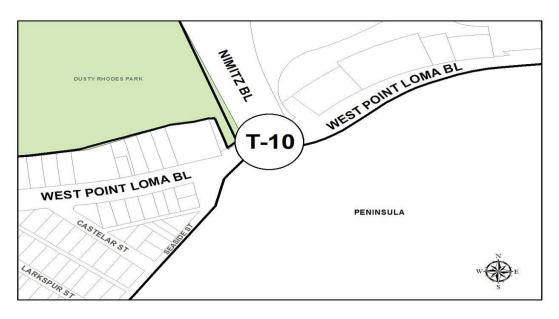
CIP NO.: COMMUNITY PLAN: OCEAN BEACH

DESCRIPTION: THIS PROJECT WILL INSTALL ACCESSIBLE PEDESTRIAN SIGNALS AND PEDESTRIAN COUNTDOWN TIMERS AND UPGRADE CURB RAMPS

ON THE SOUTH SIDE OF WEST POINT LOMA BOULEVARD AT NIMITZ BOULEVARD.

JUSTIFICATION: THIS PROJECT IS CONSISTENT WITH THE OCEAN BEACH COMMUNITY PLAN AND GENERAL PLAN GUIDELINES AND IS NEEDED TO

SERVE THE COMMUNITY AT FULL BUILDOUT.



FUNDING:	SOURCE	EXPEN/ENCUM	CONT APPR	FY 2014	FY 2015	FY 2016	FY 2017	FY 2018	FY 2019
\$ 110,000	UNIDENTIFIED								
,									
\$110,000	TOTAL	\$0	\$0	\$0	\$0	\$0	\$0	\$0	\$0

WIDEN NIMITZ BOULEVARD FROM SUNSET CLIFFS BOULEVARD TO WEST POINT

TITLE: LOMA BOULEVARD

DEPARTMENT: TRANSPORTATION & STORM WATER PROJECT: T-11 COUNCIL DISTRICT: 2

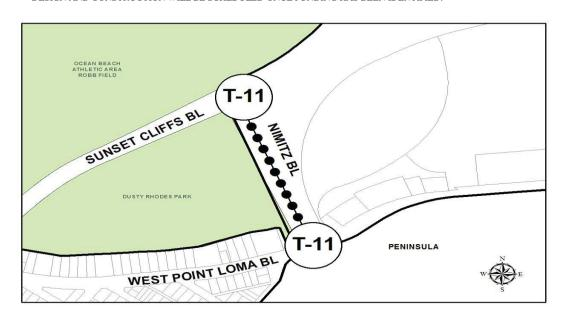
CIP NO.: COMMUNITY PLAN: OCEAN BEACH

DESCRIPTION: THIS PROJECT WILL WIDEN NIMITZ BOULEVARD TO A SIX LANE PRIMARY ARTERIAL FROM SUNSET CLIFFS BOULEVARD TO WEST

POINT LOMA BOULEVARD.

JUSTIFICATION: THIS PROJECT IS CONSISTENT WITH THE OCEAN BEACH COMMUNITY PLAN AND GENERAL PLAN GUIDELINES AND IS NEEDED TO

SERVE THE COMMUNITY AT FULL BUILDOUT.



	FUNDING:	SOURCE	EXPEN/ENCUM	CONT APPR	FY 2014	FY 2015	FY 2016	FY 2017	FY 2018	FY 2019
\$	1,150,000	UNIDENTIFIED								
<u> </u>	44.450.000	momit	0.0	40	40		40	40	4.0	40
	\$1,150,000	TOTAL	\$0	\$0	\$0	\$0	\$0	\$0	\$0	\$

TITLE: ARCHITECURAL BARRIER REMOVAL ON BACON STREET AND CABLE STREET

DEPARTMENT: TRANSPORTATION & STORM WATER PROJECT: T-12 COUNCIL DISTRICT: 2

CIP NO.: COMMUNITY PLAN: OCEAN BEACH

DESCRIPTION: THIS PROJECT REMOVED ARCHITECURAL BARRIERS ON BACON STREET FROM VOLTAIRE STREET TO NEWPORT AVENUE AND

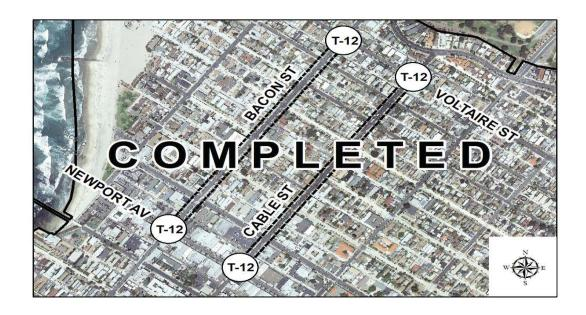
CABLE STREET FROM VOLTAIRE STREET TO NEWPORT AVENUE.

JUSTIFICATION: THIS PROJECT IS CONSISTENT WITH THE OCEAN BEACH COMMUNITY PLAN AND GENERAL PLAN GUIDELINES AND WAS NEEDED TO

SERVE NEW AND EXISTING DEVELOPMENT.

SCHEDULED THIS PROJECT IS COMPLETE.

FUNDING: \$ 125,662 (OCEAN BEACH DEVELOPMENT IMPACT FEES)



WEST POINT LOMA BOULEVARD IMPROVEMENTS TITLE:

DEPARTMENT: TRANSPORTATION & STORM WATER PROJECT: T-13 COUNCIL DISTRICT:

CIP NO.: COMMUNITY PLAN: OCEAN BEACH

DESCRIPTION: THIS PROJECT WIDENED WEST POINT LOMA BOULEVARD FROM SUNSET CLIFFS BOULEVARD TO NIMITZ BOULEVARD TO A FOUR-

LANE MAJOR ROAD. THIS PROJECT ALSO PROVIDED A CLASS III BIKE LANE.

THIS PROJECT IS CONSISTENT WITH THE OCEAN BEACH COMMUNITY PLAN AND GENERAL PLAN GUIDELINES AND WAS NEEDED TO JUSTIFICATION:

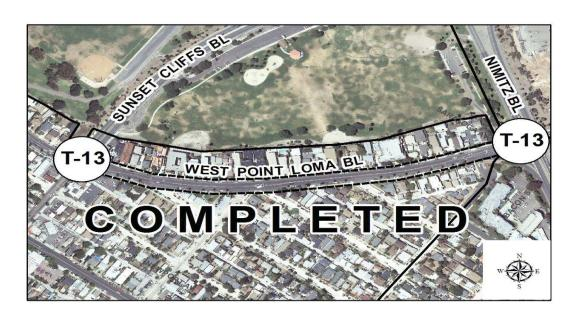
SERVE NEW AND EXISTING DEVELOPMENT.

SCHEDULED THIS PROJECT WAS COMPLETED IN FY 2004.

FUNDING: \$ 1,192,346 (TRANSNET)

89,850 (TRANSIT OCCUPANY TAX)

30,000 (OCEAN BEACH DEVELOPMENT IMPACT FEES)
1,312,196 TOTAL



TRAFFIC SIGNAL INTERCONNECT SYSTEMS ON SUNSET CLIFFS BOULEVARD AND

TITLE: NEWPORT AVENUE

DEPARTMENT: TRANSPORTATION & STORM WATER PROJECT: T-14 COUNCIL DISTRICT: 2

CIP NO.: COMMUNITY PLAN: OCEAN BEACH

DESCRIPTION: THIS PROJECT INSTALLED TRAFFIC SIGNAL INTERCONNECT SYSTEMS AT THE FOLLOWING LOCATIONS: (1) SUNSET CLIFFS

BOULEVARD BETWEEN SANTA MONICA AVENUE AND NARRAGANSETT AVENUE AND (2) NEWPORT AVENUE BETWEEN SUNSET

CLIFFS BOULEVARD AND CABLE STREET.

JUSTIFICATION: THIS PROJECT IS CONSISTENT WITH THE OCEAN BEACH COMMUNITY PLAN AND GENERAL PLAN GUIDELINES AND WAS NEEDED TO

SERVE NEW AND EXISTING DEVELOPMENT.

SCHEDULED THIS PROJECT IS COMPLETE.

FUNDING: \$ 60,000 (OCEAN BEACH DEVELOPMENT IMPACT FEES)

