Secretally for greated Protection

California Regional Water Quality Control Board

San Diego Region

Over 50 Years Serving San Diego, Orange, and Riverside Counties Recipient of the 2004 Environmental Award for Outstanding Achievement from USEPA



9174 Sky Park Court, Suite 100, San Diego, California 92123-4353 (858) 467-2952 • Fax (858) 571-6972 CHIP! OF SAN DIEGO

July 8, 2010

In reply refer to: CIWQS 272102:AGROVE

Mr. Stephen Greaty ENVIRONMENTAL SERVICES City of San Diego **Environmental Services** 9601 Ridgehaven Court, Suite 310 San Diego, CA 92123

Dear Mr. Grealy:

SUBJECT: JUNE 2010 SITE INSPECTION: WEST MIRAMAR LANDFILL, SAN DIEGO COUNTY

Enclosed is a copy of the Inspection Report for the West Miramar Landfill, completed by the California Regional Water Quality Control Board, San Diego Region (San Diego Water Board) on June 15, 2010.

The heading portion of this letter includes a San Diego Water Board code noted after "In reply refer to." In order to assist us in the processing of your correspondence. please include the code in the heading or subject line portion of all correspondence and reports to the San Diego Water Board pertaining to this matter.

If you have any questions or require further information, please contact Ms. Amy Grove at (858) 637-7136, or via e-mail at agrove@waterboards.ca.gov.

Sincerely,

Robert Morris

Senior Water Resources Control Engineer

Groundwater Basins Branch

Kaluti Marry

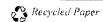
Attachments: Inspection report with photos

CC: Ms. Rebecca Lafreniere, County of San Diego Local Enforcement Agency, 9325 Hazard Way,

San Diego, CA 92123

Mr. John Howard, City of San Diego, Landfill Operations Program Manager, Environmental Services, 9601 Ridgehaven Court, Ste 310, San Diego, CA 92123

California Environmental Protection Agency





Landfill Inspection Report



Name of Facility:West Miramar LandfillDate:6/22/2010Owner:MCAS MiramarWDR No.:93-86/8754

Operator: City of San Diego Inspection Type:

Facility Address: 5180 Convoy Street, S.D. Mgr./Sup. Of Site: John Howard

RB Inspector: Amy Grove

	RB Inspector: Amy Grove	
Checked? (Yes/No)	Description	Comments
	WDR/File Review	
Yes	RB File Review	All Files
Yes	WDR Status	Operating
	Permitted Waste: Hazardous, Nonhazardous,	
	Designated, Inert, Sewage Sludge, Ash, Auto	
Yes	Shredder, Liquids, Condensate, Other	
Yes	Are Self Monitoring Reports Submitted On Time?	Yes
No	Have Past Violations Been Corrected?*	Yes
	*If no, identify violation(s):	
	Field Inspection	
Yes	Site Activity	Operating
Yes	WDR Reflects Current Discharge?*	Yes
	*If no, identify: WDR Not Current, Type or Rate	
	Changed, Monitoring Reporting Program Changed,	
	Inadequate Load Checking, Other	
	Cover Material, Site Conditions/Maintenance	
Yes	Type of Cover	Daily
Unknown	Does Cover Provide Adequate Protection?*	Yes
	*If no, identify: Exposed Waste, Litter Off-site,	
	Seeps, Leachate, Ponding, Poor Drainage, Odors,	
	Other Nuisance Condition	
	Precipitation/Drainage Controls	
Yes	Is Drainage System Adequate?*	Yes
	*If no, identify: Erosion, Downcutting, Flooding,	
	Ponding, Does Not Control Peak Flows	
	Water Quality Monitoring Program	
	Type of Monitoring Program: Surface Water,	
	Groundwater, Unsaturated Zone, Condensate,	
Yes	Leachate, Other	Groundwater, landfill gas
No	Is Monitoring Program Adequate?*	Yes
	*If no, identify: Construction Problem, Broken, Could Not Find, Unknown	
	Samples Collected? (sample no. & location)	



Received by Manager/Supervisor:

Attachments:

Marrie

Landfill Inspection Report



ditional Comments: identify each violation and/or correction				
AREAS OF CONCERN: None				
The Itams listed or sireled above are a violation of the	Wasta Discharge Paguiroments for this site			
The Items listed or circled above are a violation of the Waste Discharge Requirements for this site. Please take steps to correct these violations as soon as possible, but no later than				
riease take steps to correct these violations as soon	as possible, but no later than			
Other Device at Deput to see Acres	0/00/0040			
ned by Regional Board Inspector	6/22/2010			

Date:

8/2010

Site Name: West Miramar Landfill

Date: June 22, 2010




Photo 1: Photo is overlooking the newest lined cell at the landfill. Approximately 20 feet of waste has already been placed in the bottom of the cell. The sideslopes have a sacrificial layer to protect the liner components from the weather.



Photo 2: This area is used for composting green waste. The site uses wind rows for drying and maintaining the area.



Photo 3: Photo of the main desiltation basin. The City will perform a clean out of the earthen basin prior to the start of the rainy season, if needed.

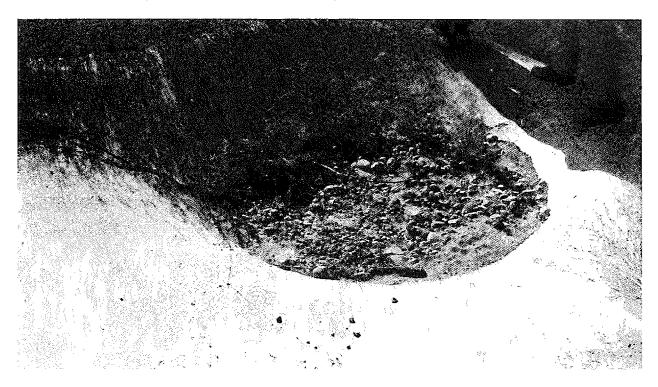


Photo 4: Photo of a perimeter drain culvert. The culvert drains to the main desiltation basin. The City will perform a clean-out of the drain prior to the start of the rainy season.




Photo 5: Photo of upper deck where currently landfilling operations are taking place. According to the City of San Diego, operations will continue in this area until final elevations are reached.