

THE CITY OF SAN DIEGO

REPORT TO THE HEARING OFFICER

HEARING DATE:

April 22, 2015

REPORT NO. HO-15-047

ATTENTION:

Hearing Officer

SUBJECT:

SAN DIEGO HEALTH & WELLNESS MMCC

PROJECT NUMBER: 369478

LOCATION:

5125 Convoy Street

APPLICANT:

Rakesh Goyal, San Diego Health & Wellness

SUMMARY

<u>Issue:</u> Should the Hearing Officer approve a Conditional Use Permit to allow a Medical Marijuana Consumer Cooperative (MMCC) to operate in two tenant spaces totaling 2,366 square feet within an existing 22,274 square foot building within the Kearny Mesa Community Plan area?

Staff Recommendation: DENY Conditional Use Permit No. 1291580.

Community Planning Group Recommendation: On March 18, 2015, the Kearny Mesa Community Planning Group voted 7-2-0 to approve the project with conditions (attachment 10).

Environmental Review: This project was determined to be categorically exempt from the California Environmental Quality Act (CEQA) pursuant to Article 19 Section 15303, New Construction or Conversion of Small Structures on November 18, 2014 (Attachment 8). An appeal of the CEQA determination was previously made and the City Council denied the CEQA appeal on March 3, 2015. The scope of the Hearing Officer's decision only includes the project, and not the environmental determination.

BACKGROUND

In 1996 the people of the State of California passed Proposition 215, the Compassionate Use Act, which allows the use of marijuana for medical purposes when recommended by a physician and excludes the patient and the primary caregiver from criminal prosecution. In 2004, Senate

Bill 420, the Medical Marijuana Program Act (MMP) became law. The MMP requires the California Department of Public Health (DPH) to establish and maintain a program for the voluntary registration of qualified medical marijuana patients and their primary caregivers through a statewide identification card system, sets possession guidelines for cardholders, and recognizes a qualified right to collective and cooperative cultivation of medical marijuana. In 2008 the California Attorney General established guidelines for Medical Marijuana Collective Operations and allowed cities to adopt and enforce laws consistent with the MMP.

On March 25, 2014 the City of San Diego adopted Ordinance No. O-20356, to implement zoning regulations for Medical Marijuana Consumer Cooperatives (MMCC). MMCC's are allowed with a Conditional Use Permit, Process 3, Hearing Officer Decision. A limit of four MMCC's per Council District (36 city-wide) was adopted in order to minimize the impact on the City and residential neighborhoods.

This proposed project is a request for a Conditional Use Permit (CUP) to operate a MMCC in two tenant spaces (Suites 200 & 202) totaling 2,366 square feet within an existing 22,274 square foot building on a 0.55-acre site. The site is located at 5125 Convoy Street in the IL-3-1 Zone, Airport Land Use Compatibility Overlay Zone, and the 60-65 and the 65-70 dB CNEL for MCAS Miramar, the Transition Safety Zone for Miramar, and Safety Zone 6 for Montgomery within the Kearny Mesa Community Plan Area. The site was developed in 1980 per Building Permit No. E75545.

The proposed 2,366 square foot MMCC requires 12 off-street parking spaces, a rate of 5 spaces per 1,000 square feet. The entire 0.55-acre site requires a total of 55 off-street parking spaces. In order to meet the parking requirement, the applicant is leasing an additional 2,970 square feet within the building; Suites 205 (940 square feet), 206 (940 square feet) and 209 (1,090 square feet), an average of two spaces per suite. Suites 205, 206 & 209 must be retained as vacant space and not to be occupied at any time during the entire term, for any use whatsoever, including storage space.

The site is designated Industrial by the Kearny Mesa Community Plan. The Industrial designation is intended for manufacturing, assembling, processing, warehousing or transporting goods or products. The Kearny Mesa Community Plan encourages continued development of Kearny Mesa as a regional employment center, containing a mix of industrial, office, retail and compatible housing land uses. The proposed MMCC was reviewed by MCAS Miramar and determined to be consistent with the Air Installation Compatible Use Zone (AICUZ) noise and safety compatibility guidelines. All of the surrounding parcels are in the IL-3-1 Zone and the existing uses are consistent with the Industrial designation of the community plan. The proposed MMCC, classified as commercial services, is a compatible use for this location with a Conditional Use Permit within this community plan.

DISCUSSION

The MMCC would be located in two tenant spaces (Suites 200 & 202) totaling 2,366 square feet.

The San Diego Municipal Code (SDMC) allows the operation of MMCCs only in limited areas of the City, and only when it can be demonstrated that the proposed MMCC will not be detrimental to neighboring properties or the public's health, safety and welfare. The Code provides criteria in the form of minimum separation requirements between certain uses in order to minimize detrimental effects on the community. SDMC section 141.0614(a) regulates the locations of MMCC's throughout the City, and specifically prohibits MMCC's from operating within 1,000 feet of a church. SDMC, Section 113.0225 requires that the distance be measured between property lines in a horizontal straight line. In this case the proposed MMCC is located within 1,000 feet of the existing Sarang Church located at 7595 Convoy Court (attachment 11), and therefore is in direct violation of the SDMC.

CONCLUSION

Staff is recommending denial of the project as the proposed project fails to meet the SDMC's minimum separation requirements prohibiting MMCC's from operating within 1,000 feet of a church. The proposed MMCC is not consistent with the SDMC's purpose and intent to protect public safety, does not comply with the regulations of the Land Development Code and is not located at an appropriate location.

ALTERNATIVE

- 1. Approve Conditional Use Permit No. 1291580, with modifications.
- 2. Deny Conditional Use Permit No. 1291580, if the findings required to approve the project cannot be affirmed.

Respectfully submitted,

Edith Gutierrez, Development Project Manager

Attachments:

- 1. Aerial Photograph
- 2. Project Location Map
- 3. Community Plan Land Use Map
- 4. Draft Permit with Conditions
- 5. Draft Permit Resolution with Findings

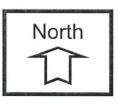
- 6. 1000 Foot Radius Map
- 7.
- 8.
- 9.
- 1000 Foot Radius Map
 1000 Foot Radius Map Spreadsheet
 Notice of Right to Appeal
 Project Site Plan(s)
 Community Planning Group Recommendation
 Ownership Disclosure Statement
 Map identifying Sarang Church 10.
- 11.
- 12.





Location Aerial Photo


SAN DIEGO HEALTH & WELLNESS MMCC-5125 Convoy Street PROJECT NO. 369478

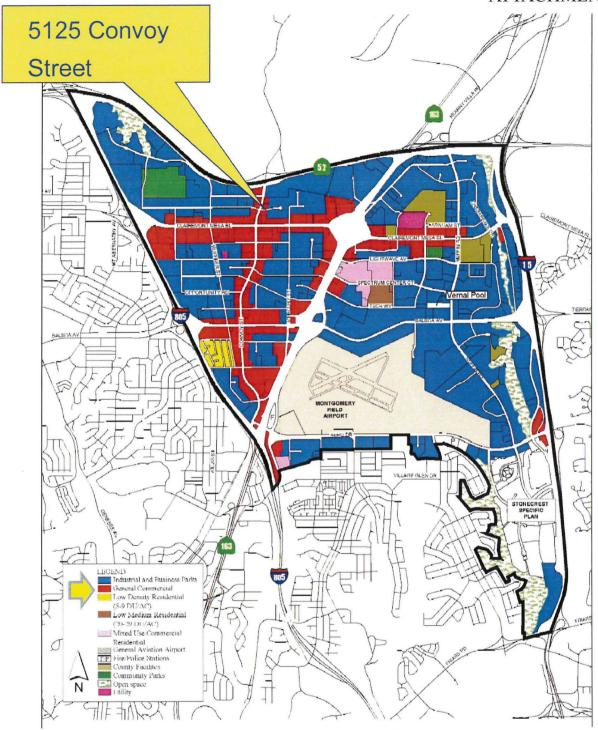




Project Location Map

SAN DIEGO HEALTH & WELLNESS MMCC-5125 CONVOY ST PROJECT NO. 369478






Kearny Mesa Community Plan



Land Use Map

SAN DIEGO HEALTH & WELLNESS MMCC-5125 CONVOY ST PROJECT NO. 369478



RECORDING REQUESTED BY

CITY OF SAN DIEGO DEVELOPMENT SERVICES PERMIT INTAKE, MAIL STATION 501

PROJECT MANAGEMENT PERMIT CLERK MAIL STATION 501

SPACE ABOVE THIS LINE FOR RECORDER'S USE

INTERNAL ORDER NUMBER: 24004690

CONDITIONAL USE PERMIT NO. 1291580 SAN DIEGO HEALTH & WELLNESS MMCC - PROJECT NO. 369478 HEARING OFFICER

This Conditional Use Permit No. 1291580 is denied by the Hearing Officer of the City of San Diego to P2 PROPERTIES, LLC, Owner and SAN DIEGO HEALTH & WELLNESS, Permittee, pursuant to San Diego Municipal Code [SDMC] section 126.0305. The 0.55-acre site is located at 5125 Convoy Street in the IL-3-1 Zone, Airport Land Use Compatibility Overlay Zone, and the 60-65 and the 65-70 dB CNEL for Miramar, the Transition Safety Zone for MCAS Miramar, and Safety Zone 6 for Montgomery within the Kearny Mesa Community Plan Area. The project site is legally described as Parcel 2 of Parcel Map No. 6223, August 1, 1977, said Parcel Map being a division of Lot 21 of Kearny Industrial Park, Unit No. 2, Map No. 6241, Lot 47 of Kearny Industrial Park Unit No. 5, Map 6964.

Subject to the terms and conditions set forth in this Permit, permission is denied to Owner/Permittee to operate a Medical Marijuana Consumer Cooperative (MMCC) and subject to the City's land use regulations described and identified by size, dimension, quantity, type, and location on the approved exhibits [Exhibit "A"] dated April 22, 2015, on file in the Development Services Department.

The project shall include:

- a. Operation of a Medical Marijuana Consumer Cooperative (MMCC) in two tenant spaces (Suites 200 & 202) totaling 2,366 square feet within an existing 22,274 square foot building on a 0.55-acre site;
- b. Suites 205 (940 square feet), 206 (940 square feet) and 209 (1,090 square feet) totaling 2,970 square feet to be maintained vacant, unoccupied for any use whatsoever, including storage space;

- c. Existing landscaping (planting, irrigation and landscape related improvements);
- d. Existing off-street parking;
- e. Public and private accessory improvements determined by the Development Services Department to be consistent with the land use and development standards for this site in accordance with the adopted community plan, the California Environmental Quality Act [CEQA] and the CEQA Guidelines, the City Engineer's requirements, zoning regulations, conditions of this Permit, and any other applicable regulations of the SDMC.

STANDARD REQUIREMENTS:

- 1. This permit must be utilized within thirty-six (36) months after the date on which all rights of appeal have expired. If this permit is not utilized in accordance with Chapter 12, Article 6, Division 1 of the SDMC within the 36 month period, this permit shall be void unless an Extension of Time has been granted. Any such Extension of Time must meet all SDMC requirements and applicable guidelines in effect at the time the extension is considered by the appropriate decision maker. This permit must be utilized by May 7, 2018.
- 2. This Conditional Use Permit [CUP] and corresponding use of this MMCC shall expire on May 7, 2020.
- 3. In addition to the provisions of the law, the MMCC must comply with; Chapter 4, Article 2, Division 15 and Chapter 14, Article 1, Division 6 of the San Diego Municipal Code.
- 4. No construction, occupancy, or operation of any facility or improvement described herein shall commence, nor shall any activity authorized by this Permit be conducted on the premises until:
 - a. The Owner/Permittee signs and returns the Permit to the Development Services Department.
 - b. The Permit is recorded in the Office of the San Diego County Recorder.
 - c. A MMCC Permit issued by the Development Services Department is approved for all responsible persons in accordance with SDMC, Section 42.1504.
- 5. While this Permit is in effect, the MMCC shall be used only for the purposes and under the terms and conditions set forth in this Permit unless otherwise authorized by the appropriate City decision maker.
- 6. This Permit is a covenant running with the MMCC and all of the requirements and conditions of this Permit and related documents shall be binding upon the Owner/Permittee and any successor(s) in interest.

- 7. The continued use of this Permit shall be subject to the regulations of this and any other applicable governmental agency.
- 8. Issuance of this Permit by the City of San Diego does not authorize the Owner/Permittee for this Permit to violate any Federal, State or City laws, ordinances, regulations or policies including, but not limited to, the Endangered Species Act of 1973 [ESA] and any amendments thereto (16 U.S.C. § 1531 et seq.).
- 9. The Owner/Permittee shall secure all necessary building permits. The Owner/Permittee is informed that to secure these permits, substantial building modifications and site improvements may be required to comply with applicable building, fire, mechanical, and plumbing codes, and State and Federal disability access laws.
- 10. Construction plans shall be in substantial conformity to Exhibit "A." Changes, modifications, or alterations to the construction plans are prohibited unless appropriate application(s) or amendment(s) to this Permit have been granted.
- 11. All of the conditions contained in this Permit have been considered and were determined-necessary to make the findings required for approval of this Permit. The Permit holder is required to comply with each and every condition in order to maintain the entitlements that are granted by this Permit.

If any condition of this Permit, on a legal challenge by the Owner/Permittee of this Permit, is found or held by a court of competent jurisdiction to be invalid, unenforceable, or unreasonable, this Permit shall be void. However, in such an event, the Owner/Permittee shall have the right, by paying applicable processing fees, to bring a request for a new permit without the "invalid" conditions(s) back to the discretionary body which approved the Permit for a determination by that body as to whether all of the findings necessary for the issuance of the proposed permit can still be made in the absence of the "invalid" condition(s). Such hearing shall be a hearing de novo, and the discretionary body shall have the absolute right to approve, disapprove, or modify the proposed permit and the condition(s) contained therein.

12. The Owner/Permittee shall defend, indemnify, and hold harmless the City, its agents, officers, and employees from any and all claims, actions, proceedings, damages, judgments, or costs, including attorney's fees, against the City or its agents, officers, or employees, relating to the issuance of this permit including, but not limited to, any action to attack, set aside, void, challenge, or annul this development approval and any environmental document or decision. The City will promptly notify Owner/Permittee of any claim, action, or proceeding and, if the City should fail to cooperate fully in the defense, the Owner/Permittee shall not thereafter be responsible to defend, indemnify, and hold harmless the City or its agents, officers, and employees. The City may elect to conduct its own defense, participate in its own defense, or obtain independent legal counsel in defense of any claim related to this indemnification. In the event of such election, Owner/Permittee shall pay all of the costs related thereto, including without limitation reasonable attorney's fees and costs. In the event of a disagreement between the City and Owner/Permittee regarding litigation issues, the City shall have the authority to control the litigation and make litigation related decisions, including, but not limited to,

settlement or other disposition of the matter. However, the Owner/Permittee shall not be required to pay or perform any settlement unless such settlement is approved by Owner/Permittee.

PLANNING/DESIGN REQUIREMENTS:

- 13. The use within the 2,366 square foot tenant spaces shall be limited to the MMCC and any use permitted in the IL-3-1 Zone.
- 14. Consultations by medical professionals shall not be a permitted accessory use at the MMCC.
- 15. Lighting shall be provided to illuminate the interior of the MMCC, facade, and the immediate surrounding area, including any accessory uses, parking lots, and adjoining sidewalks. Lighting shall be hooded or oriented so as to deflect light away from adjacent properties.
- 16. Security shall include operable cameras, alarms, and a security guard. The security guard shall be licensed by the State of California and be present on the premises during business hours. The security guard should only be engaged in activities related to providing security for the facility, except on an incidental basis.
- 17. The name and emergency contact phone number of an operator or manager shall be posted in a location visible from outside of the MMCC in character size at least two inches in height.
- 18. The MMCC shall operate only between the hours of 7:00 a.m. and 9:00 p.m., seven days a week.
- 19. The use of vending machines which allow access to medical marijuana except by a responsible person, as defined in San Diego Municipal Code Section 42.1502, is prohibited. For purposes of this section and condition, a vending machine is any device which allows access to medical marijuana without a human intermediary.
- 20. The Owner/Permittee or operator shall maintain the MMCC, adjacent public sidewalks, and areas under the control of the owner or operator, free of litter and graffiti at all times. The owner or operator shall provide for daily removal of trash, litter, and debris. Graffiti shall be removed within 48 hours.
- 21. Medical marijuana shall not be consumed anywhere within the 0.55-acre site.
- 22. The Owner/Permittee or operator shall post anti-loitering signs near all entrances of the MMCC.
- 23. All signs associated with this development shall be consistent with sign criteria established by City-wide sign regulations and shall further be restricted by this permit. Sign colors and typefaces are limited to two. Ground signs shall not be pole signs. A sign is required to be posted on the outside of the MMCC and shall only contain the name of the business.

24. Interior spaces exposed to exterior aircraft noise sources shall be attenuated to achieve an indoor noise level of 50 dB CNEL.

ENGINEERING REQUIREMENTS:

25. Prior to the issuance of any building occupancy, the Owner/Permittee shall assure by permit and bond the replacement of the existing driveway with a City standard driveway on Convoy Street per Standard Drawing SDG-159, satisfactory to the City Engineer.

TRANSPORTATION REQUIREMENTS:

- 26. No fewer than 55 parking spaces, including 3 accessible spaces, (with 55 off-street parking spaces provided) shall be permanently maintained on the property within the approximate locations shown on the project's Exhibit "A". All on-site parking stalls and aisle widths shall be in compliance with requirements of the City's land Development Code, and shall not be converted for any other use unless otherwise authorized by the appropriate City decision maker in accordance with the SDMC.
- 27. The proposed 2,366 square foot San Diego Health & Wellness MMCC shall lease an additional 2,970 square feet within the 22,274 square foot building and retain it as vacant space. The lease shall specifically state that the additional 2,970 square feet leased space is to be kept vacant and not to be occupied at any time during the entire term, for any use whatsoever, including storage space. The lease shall provide for the exclusive use of 12 parking spaces that shall be clearly labeled and designated for the 2,366 square foot MMCC and 2,970 square foot vacant space.

POLICE DEPARTMENT RECOMMENDATION:

28. The San Diego Police Department recommends that a Crime Prevention Through Environmental Design (CPTED) review be requested by their department and implemented for the MMCC.

INFORMATION ONLY:

- The issuance of this discretionary use permit alone does not allow the immediate commencement or continued operation of the proposed use on site. The operation allowed by this discretionary use permit may only begin or recommence after all conditions listed on this permit are fully completed and all required ministerial permits have been issued and received final inspection.
- Any party on whom fees, dedications, reservations, or other exactions have been imposed as conditions of approval of this Permit, may protest the imposition within ninety days of the approval of this development permit by filing a written protest with the City Clerk pursuant to California Government Code-section 66020.

• This development may be subject to impact fees at the time of construction permit issuance.

DENIED by the Hearing Officer of the City of San Diego on April 22, 2015 and Resolution No. HO-XXXX.

Conditional Use Permit No.1291580/PTS No. 369478 Date of Denial: April 22, 2015

AUTHENTICATED BY THE CITY OF SAN DIEGO DEVELOPMENT SERVICES DEPARTMENT		
Edith Gutierrez Development Project Manager		
NOTE: Notary acknowledgment must be attached per Civil Code section 1189 et seq.		
The undersigned Owner/Permittee, by execution this Permit and promises to perform each and even		
	P2 PROPERTIES, LLC Owner	
	By Sonny Patidar Member	
	SAN DIEGO HEALTH & WELLNESS, Permittee	
	By Rakesh Goyal Officer	

NOTE: Notary acknowledgments must be attached per Civil Code section 1189 et seq.

HEARING OFFICER RESOLUTION NO. HOCONDITIONAL USE PERMIT NO. 1291580 SAN DIEGO HEALTH & WELLNESS MMCC - PROJECT NO. 369478

WHEREAS, P2 PROPERTIES, LLC, Owner and SAN DIEGO HEALTH & WELLNESS, filed an application with the City of San Diego for a permit to operate a Medical Marijuana Consumer Cooperative (MMCC) in two tenant spaces (Suites 200 & 202) totaling 2,366 square feet within an existing 22,274 square foot building (as described in and by reference to the approved Exhibits "A" and corresponding conditions of approval for the associated Permit No. 1291580), on portions of a 0.55-acre site;

WHEREAS, the project site is located at 5125 Convoy Street in the IL-3-1 Zone, Airport Land Use Compatibility Overlay Zone, and the 60-65 and the 65-70 dB CNEL for Miramar, the Transition Safety Zone for Miramar, and Safety Zone 6 for Montgomery within the Kearny Mesa Community Plan Area;

WHEREAS, the project site is legally described as Parcel 2 of Parcel Map No. 6223, August 1, 1977, said Parcel Map being a division of Lot 21 of Kearny Industrial Park, Unit No. 2, Map No. 6241, Lot 47 of Kearny Industrial Park Unit No. 5, Map 6964;

WHEREAS, on April 22, 2015, the Hearing Officer of the City of San Diego considered Conditional Use Permit No. 1291580 pursuant to the Land Development Code of the City of San Diego;

WHEREAS, on November 18, 2014, the City of San Diego, as Lead Agency, through the Development Services Department, made and issued an Environmental Determination that the project is exempt from the California Environmental Quality Act (CEQA) (Public Resources Code section 21000 et. seq.) under CEQA Guidelines Section 15303 (New Construction or Conversion of Small Structures); and the Environmental Determination was appealed to City Council, which heard and denied the appeal on March 3, 2015 pursuant to Resolution No. 309532;

NOW, THEREFORE, BE IT RESOLVED by the Hearing Officer of the City of San Diego as follows:

That the Hearing Officer adopts the following written Findings, dated April 22, 2015.

FINDINGS:

Conditional Use Permit Approval – Section §126.0305

1. The proposed development will not adversely affect the applicable land use plan.

The proposed project is a request for a Conditional Use Permit to operate a MMCC in two tenant spaces totaling 2,366 square feet within an existing 22,274 square foot building. The 0.55-acre site is located at 5125 Convoy Street in the IL-3-1 Zone, Airport Land Use Compatibility Overlay Zone, and the 60-65 and the 65-70 dB CNEL for Miramar, the Transition Safety Zone for Miramar, and Safety Zone 6 for Montgomery within the Kearny Mesa Community Plan Area.

The site is designated Industrial by the Kearny Mesa Community Plan. The Industrial designation is intended for manufacturing, assembling, processing, warehousing or transporting goods or products. The Kearny Mesa Community Plan encourages continued development of Kearny Mesa as a regional employment center, containing a mix of industrial, office, retail and compatible housing land uses. The proposed MMCC was reviewed by MCAS Miramar and determined to be consistent with the Air Installation Compatible Use Zone (AICUZ) noise and safety compatibility guidelines.

All of the surrounding parcels are in the IL-3-1 Zone and the existing uses are consistent with the Industrial designation of the community plan. The proposed MMCC, classified as commercial services, is a compatible use for this location with a Conditional Use Permit and is consistent with the community plan, therefore will not adversely affect the applicable land use plan.

2. The proposed development will not be detrimental to the public health, safety, and welfare.

The proposed project is a request for a Conditional Use Permit to operate an MMCC in two tenant spaces totaling 2,366 square feet within an existing 22,274 square foot building located at 5125 Convoy Street. This proposed MMCC is located within 1,000 feet of an existing church (Sarang) located at 7595 Convoy Court.

The San Diego Municipal Code (SDMC) allows the operation of MMCC's only in limited areas of the City, and only when it can be demonstrated that the proposed MMCC will not be detrimental to neighboring properties or the community. The Code provides criteria in the form of minimum separation requirements between certain uses in order to minimize detrimental effects on the public's health, safety and welfare. SDMC section 141.0614(a) regulates the locations of MMCC's throughout the City, and specifically prohibits MMCC's from operating within 1,000 feet of a church. SDMC, Section 113.0225 requires that the distance be measured between property lines in a horizontal straight line. In this case the proposed MMCC is proposed to be located within 1,000 feet of the existing Sarang church located at 7595 Convoy Court, and therefore is in direct violation of the SDMC.

The proposed project fails to meet the SDMC's minimum separation requirements prohibiting MMCC's from operating within 1,000 feet of a church, and is not consistent with the SDMC's purpose and intent to protect public safety. Therefore, the proposed project will be detrimental to the public's health safety and welfare.

3. The proposed development will comply with the regulations of the Land Development Code including any allowable deviations pursuant to the Land Development Code.

The proposed project is a request for a Conditional Use Permit to operate an MMCC in two tenant spaces totaling 2,366 square feet within an existing 22,274 square foot building located at 5125 Convoy Street. This proposed MMCC is located within 1,000 feet of an existing church (Sarang) located at 7595 Convoy Court.

The Land Development Code regulates the operation of MMCC's City wide, and provides a variety of limitations and restrictions in an effort to minimize detrimental effects to neighboring properties or incompatibility with the other permitted uses of the base zone. One of the limitations included in the Code includes minimum separation requirements between certain uses. SDMC section 141.0614(a) specifically prohibits MMCC's from operating within 1,000 feet of a church. SDMC, Section 113.0225

requires that the distance be measured between property lines in a horizontal straight line. In this case the proposed MMCC is proposed to be located within 1,000 feet of the existing Sarang Church located at 7595 Convoy Court, and therefore is in direct violation of the SDMC. Therefore, the proposed project does not comply with the regulations of the Land Development Code.

4. The proposed use is appropriate at the proposed location.

The proposed project is a request for a Conditional Use Permit to operate an MMCC in two tenant spaces totaling 2,366 square feet within an existing 22,274 square foot building located at 5125 Convoy Street. This proposed MMCC is located within 1,000 feet of an existing church (Sarang) located at 7595 Convoy Court.

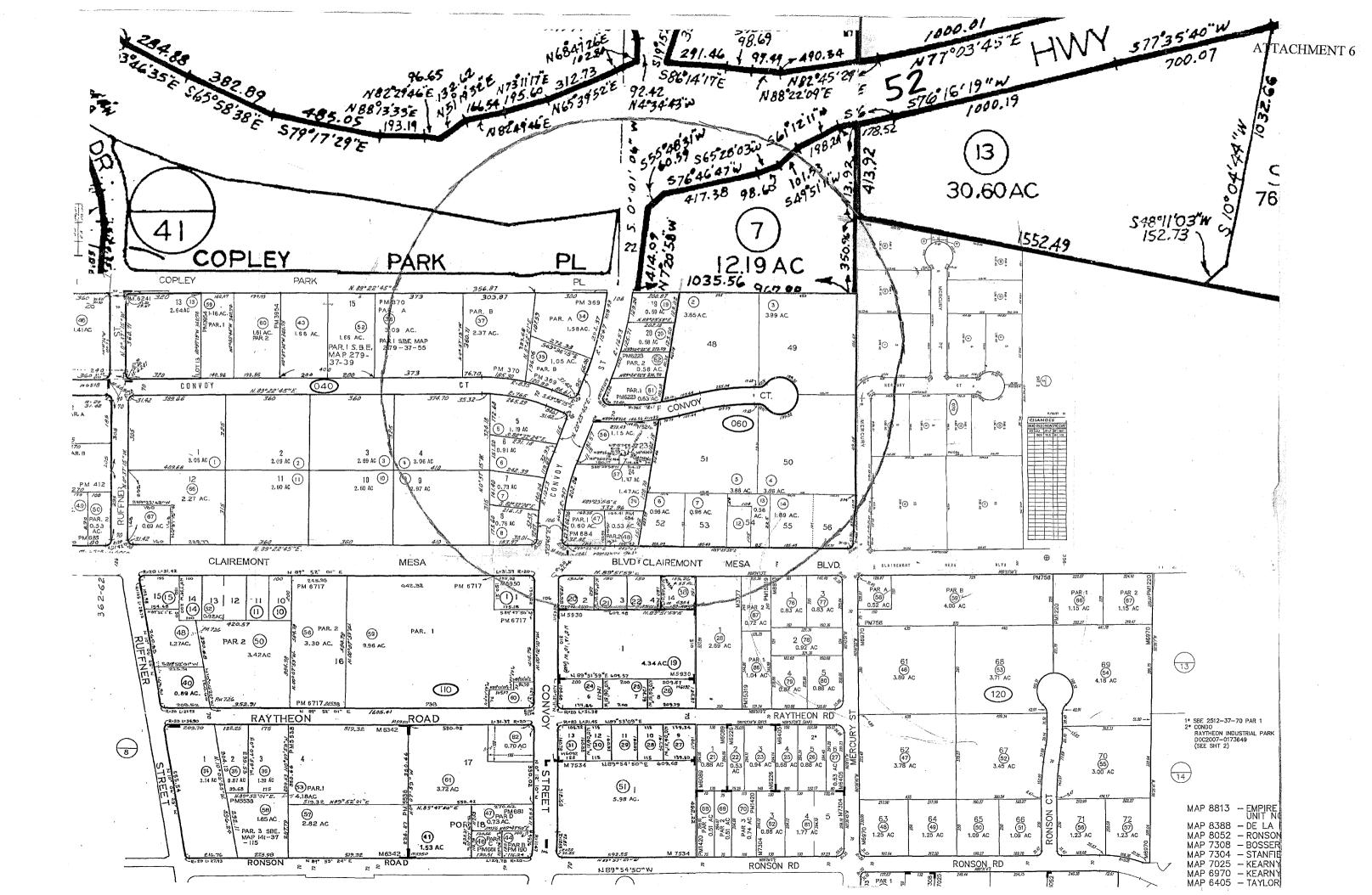
The San Diego Municipal Code (SDMC) allows the operation of MMCC's only in limited locations of the City, and only when it can be demonstrated that the location of the proposed MMCC will not be detrimental to neighboring properties or the community. The Code provides criteria in the form of minimum separation requirements between certain uses in order to minimize detrimental effects on public safety. SDMC section 141.0614(a) regulates the locations of MMCC's throughout the City, and specifically prohibits MMCC's from operating within 1,000 feet of a church. SDMC, Section 113.0225 requires that the distance be measured between property lines in a horizontal straight line. In this case the proposed MMCC is proposed to be located within 1,000 feet of the existing Sarang church located at 7595 Convoy Court, and therefore is in direct violation of the SDMC. Therefore, the proposed MMCC in not appropriate at this proposed location.

BE IT FURTHER RESOLVED that, based on the findings hereinbefore adopted by the Hearing Officer, Conditional Use Permit No. 1291580 is hereby DENIED by the Hearing Officer to the referenced Owner/Permittee, in the form, exhibits, terms and conditions as set forth in Permit No. 1291580, a copy of which is attached hereto and made a part hereof.

Edith Gutierrez
Development Project Manager
Development Services

Adopted on: April 22, 2015

Job Order No. 24004690



	1000-Foot	Radius Map Spr	eadsheet
Project Name:			
Address:			
Date:			
Use	Address	Assessor Parcel No.	Business Name
Auto Sales	5155 Convoy	356-040-19	Kearny Mesa Fiat
Auto Sales	5135 Convoy	356-040-20	Kearny Mesa Fiat
Office	5125 Convoy	356-040-62	200 Native Nations
Office	5125 Convoy	356-040-62	201 Hospitality Consultants
Office	5125 Convoy	356-040-62	202 empty
Office ·	5125 Convoy	356-040-62	203 Pay Net
Office	5125 Convoy	356-040-62	204 empty
Office	5125 Convoy	356-040-62	
Office	5125 Convoy		206 Northwest
Office	5125 Convoy	356-040-62	207 Print n press
Office	5125 Convoy	356-040-62	208 John Chan
Office	5125 Convoy	356-040-62	209 empty
Office	5125 Convoy		210 Koz Events
Office	5125 Convoy	356-040-62	211 empty
Office	5125 Convoy		212 Aras Consulting
Office	5125 Convoy	356-040-62	301 empty
Office	5125 Convoy		302 Transamerfica
Office	5125 Convoy	356-040-62	303 SNAP productions
Office	5125 Convoy	356-040-62	
Office	5125 Convoy	356-040-62	305 The Crowfund Mafia
Office	5125 Convoy	356-040-62	306 The Crowfund Mafia
Office	5125 Convoy	356-040-62	307 Quality Managment
Office	5125 Convoy	356-040-62	308 YUKEEP
Office	5125 Convoy	356-040-62	309 Cosmic Courier
Office	5125 Convoy	356-040-62	310 Bridge Hospice
Office	5125 Convoy	356-040-62	311 poc
Office	5125 Convoy		312 Pacific Financial
Adult/Retail	5101 Convoy	356-040-81	Adult Emporium
Office/warehouse	7742 Convoy	356-040-56	
Retai	7878 Clairemont Mesa	356-040-24	Laptop Repair # A
Spa	7830 Clairemont Mesa	356-040-48	Clairemont Mesa Medical Arts
	7808 Clairemont Mesa	356-040-47	Empty
Bank	4930 Convoy Street	356-040-08	Union Bank
Retail	5040 Convoy Street	356-040-07	Golf Shop-A
Vetrinary	5040 Convoy Street	356-040-07	Eye Care for Animals-B
Auto Parts	5060 Convoy Street	356-040-06	Northside Imports
Auto Sales	7770 Convoy Ct	356-040-05	JJO Auto Sales
Vetrinary	7742 Convoy	356-040-09	The Portable Store
	7740 Convoy	356-040-09	Vetrinary Care
	7736 Convoy	356-040-09	Empty
	7730 Convoy	356-040-09	Empty
Auto	7726 Convoy	356-040-09	Pacific Rim Mechanical

Office	7722 Convoy	356-040-09	Traffic Safety
Retail	7720 Convoy	356-040-09	Read Deal Mattress
Office	7718 Convoy	356-040-09	Fairview Golf
	7717 Convoy	356-040-04	Empty
Office/warehouse	7719 Convoy	356-040-04	Ignition Interlock
Office	7723-7725 Convoy	356-040-04	Pacific Rim Mechanical
Restaurant	7701 Convoy Ct	356-040-04	Grab n go
Office	7703 Convoy Ct	356-040-04	5 day remodel
	7705 Convoy Ct	356-040-04	Empty
Office	7709-7711 Convoy Ct	356-040-04	Smart Cremation
Retail	7603 Convoy Ct	356-040-03	WIG USA
	7605 Convoy Ct	356-040-03	empty
Auto	7611-7617 Convoy Ct	356-040-03	Pacific Rim Mechanical
warehouse	7790 Convoy Ct	356-040-35	Wesco
Warehouse	7750 Convoy Ct	356-040-37	Calply
	7740 Convoy Ct	356-040-36	empty
Laundry	5750 Convoy Ct	356-040-34	Margaret's cleaners

Project Name:
Address:
Date:

Use	se Address Assessor Parcel No.		Businenees Name	
Bike Shop	7928 Convoy Ct.	356-060-03	Holland Cycles	
office	7916 Convoy Ct	356-060-03	EMSL	
office	7875 Convoy Ct., Ste. 1	356-060-04	Western Cabinets	
office	Ste 2	356-060-04	vacant	
office	Ste 3	356-060-04	Public Safety Training Assoc.	
office	Ste 4	356-060-04	Smith Studios	
office	Ste 5	356-060-04	Paradise Printing	
office	Ste. A1	356-060-04	Papa Johns Pizza	
office	Ste. A2	356-060-04	Vacant	
office	Ste. A3	356-060-04	V	
office	Ste. A4	356-060-04	San Diego Shores Water Polo Club	
office	Ste. 19	356-060-04	Papa Johns Pizza	
office	7895 Convoy Ct., Ste. 7	356-060-04	Foremost Printing & Graphics	
Manufacturing	Ste. 8	356-060-04	Unique Die Cutting	
Storage	Ste. 9-10-11	356-060-04	Mobility Solutions, Inc	
office	Ste. 12	356-060-04	Glass Works by Choice	
storage	Ste. 13	356-060-04	Solar City	
office	Ste. 14	356-060-04	Victor Gallardo	
office	Ste. 15-18	356-060-04	Testing Engineers	
office	7827 Convoy Ct., 400	356-060-05	Wellness Works	
office	Ste. 403	356-060-05	Consultax	
office	Ste. 406	356-060-05	Structural Technology	
Office	Ste. 408	356-060-05	The Automotive training Group	
Office	Ste 410	356-060-05	ExamOne	
Office	7837 Convoy Ct., 100	356-060-05	Sunrise Mgmt	
Office	7847 Convoy Ct., 101	356-060-05	Hudson Mgmt Services	
Office	Ste. 102	356-060-05	Richard Heath and Assoc.	
Office	7857 Convoy Ct.,211	356-060-05	Allegis Residential Svcs	
	Ste. 209	356-060-05	Vacant	

Project Name:

Address:

Date:

Use	Address	Assessor Parcel No.	Businenees Name
office	7867 Convoy Ct., 302	356-060-05	McAlister Institute
office	Ste 304	356-060-05	Golden State Graphics
office	Ste 305	356-060-05	Osteo West Surgical
office	Ste. 306	356-060-05	Capacity Construction
Retail/storage	7946 Clairemont Mesa Blvd	356-060-07	SD Marble and Tile
Auto Sales	7950 Clairemont Mesa Bld	356-060-012,13	Siry Auto Group
Retail	8006 Clairemon Mesa Blvd	356-060-14	ATT
Restaurant	8010 Clairemont Mesa Blvd	356-060-14	Chaba Thai Kitchen
Office	8014 Clairemont Mesa Blvd	356-060-14	Freeway Insurance
Dentist	8018 Clairemon Mesa Blvd	356-060-14	Smile Creations
Optometry	8022 Clairemont Mesa Blvd	356-060-14	Eye Care +
Spa	8028 Clairemont Mesa Blvd	356-060-14	AART Massage
Restaurant	8038 Clairemont Mesa Blvd	356-060-14	Pho Fusion
Restaurant	8046 Clairemont Mesa Blvd	356-060-14	Mercury Grill
Restaurant	8042 Clairemont Mesa Blvd	356-060-14	Gualbertos Mexican
Retail	8050 Clairemont Mesa Blvd	356-060-14	Fan Diego
Restaurant	8058 Clairemont Mesa Blvd	356-060-14	Sushi Hut
Salon	8062 Clairemont Mesa Blvd	356-060-14	Dianne Artist salon
Retail	8068 Clairemont Mesa Blvd	356-060-14	Industrial Shoe Co.
	8072 Clairemont Mesa Blvd	356-060-14	vacant
Salon	8078 Clairemont Mesa Blvd	356-060-14	Euronails
Restaurant	8080 Clairemont Mesa Blvd	356-060-14	Subway
Salon	7878 Clairemon Mesa Blvd, B	356-060-06	Salon Mia
Retail	C	356-060-06	American Trophy & Awards
Salon	D	356-060-06	Bella Nails
Dentist	Е	356-060-06	Family Dentistry
Office	F	356-060-06	ASAP Insurance
Restaurant	G	356-060-06	Godfather
Laundry	J	356-060-06	H&R Cleaners
Retail	K	356-060-06	Ritz Design and Build
	H,I	356-060-06	vacant

Project Name:
Address:
Date:

Use	Address	Assessor Parcel No.	Businenees Name
Storage	8000 Raytheon	356-120-28	Public Storage
Auto rental	8025 Clairemont Mesa Blvd	356-120-87	Renty Car Rentals
Auto Repair	8025 Clairemont Mesa Blvd	356-120-87	California Motor Works & Tires
Office	8025 Clairemont Mesa Blvd, 2800	356-120-87	SMS Auto Sales
Office	1200	356-120-87	Mission Auto Club
Office	700	356-120-87	San Diego Auto Group
Office	600	356-120-87	Z Motor Group
Office	800A	356-120-87	The Auto Deals Connection
Office	2750	356-120-87	Atlantic Automotive
Office	2000	356-120-87	Bullet Motor Sports
Office	2006	356-120-87	Amigo Auto Market
Office	1500	356-120-87	Image Motors
Office	800	356-120-87	Pacific Cars
Office	400	356-120-87	DG Quality Cars
Office	500	356-120-87	Cars For you
Office	2300	356-120-87	All in Motors
Office	2500	356-120-87	Lightspeed Motors
Retail	8055 Clairemont Mesa Blvd, 101	356-120-76	Comfort Touch Mattress
Spa	102	356-120-76	Hana Spa
Salon	103B	356-120-76	Jennifer Salon and Spa
Office	104/105	356-120-76	Labor Finders
Tattoo shop	106	356-120-76	Absolute Tattoos
Lounge	108A	356-120-76	Nara Ultra Lounge
Retail	108	356-120-76	Vape Aura
Restaurant	8065 Clairemont Mesa Blvd	356-120-76	Burger King
Gas Station	7785 Clairemont Mesa Blvd	356-110-01	Shell
Gas station	7801 Clairemont Mesa Bv.d	356-110-20	Seven Eleven
Office/Retail	7893 Clairemont Mesa Blvd	356-110-22	Custom Logos
Office/Printing	7825-37 Clairemont Mesa Blvd	356-110-38	Futura Color

Project Name:
Address:

Date:

Use	Address	Assessor Parcel No.	Businenees Name
Bike Shop	7843 Clairemont Mesa Blvd	356-110-21	Clairemont Cycle Supply
Electronics shop	7845	356-110-21	V-V
Auto Supply	7847	356-110-21	Kearny Mesa Auto Paint & Supply
Retail	7849-51	356-110-21	BBQ Depot
Auto Sales	8118 Clairemont Mesa Blvd	356-070-10	Nissan
	8155 Mercury Ct.	356-070-09	Vacant
unknown	8108,8128,8148B	356-070-01	Unlisted/no signage
Retail	5160 Mercury Pt., B	356-070-14	Classic Hardwood Floors
Office	С	356-070-14	Fitness Armory
Office	D	356-070-14	DMS Facility Services
Raw land		356-011-07	Raw land
Raw land		356-010-08	Raw Land



THE CITY OF SAN DIEGO

Date of Notice: November 18, 2014

NOTICE OF RIGHT TO APPEAL ENVIRONMENTAL DETERMINATION

DEVELOPMENT SERVICES DEPARTMENT SAP No. 24004690

PROJECT NAME/NUMBER: San Diego Health and Wellness MMCC/369478

COMMUNITY PLAN AREA: Kearny Mesa Community Plan

COUNCIL DISTRICT: 6

LOCATION: The project is located at 5125 Convoy Street, San Diego, CA 92111.

PROJECT DESCRIPTION: The proposed project is a request for a Conditional Use Permit (CUP) for a Medical Marijuana Consumer Cooperative (MMCC). The facility is proposing to operate within two suites totaling 2,366 square feet within an existing 22,274-square-foot building on a 0.50-acre site located at 5125 Convoy Street within the Kearny Mesa Community Plan Area; it is designated for Industrial use. Additionally, as a condition of approval, the project includes a lease for an additional 2,900-square-foot suite to be retained as vacant space to provide for the exclusive use of 12 parking spaces for the project. The CUP for the MMCC does not apply to the 2,900-square-foot suite.

ENTITY CONSIDERING PROJECT APPROVAL: City of San Diego Designated Staff

ENVIRONMENTAL DETERMINATION: CEQA Exemption 15303 (New Construction or Conversion of Small Structures)

ENTITY MAKING ENVIRONMENTAL DETERMINATION: City of San Diego

STATEMENT SUPPORTING REASON FOR ENVIRONMENTAL DETERMINATION: The City of San Diego conducted an environmental review that determined the project would not have the potential for causing a significant effect on the environment. The project meets the criteria set forth in CEQA Section 15303 which allows for the conversion of existing small structures from one use to another where only minor modifications are made in the exterior of the structure. The exceptions listed in CEQA Section 15300.2 would not apply.

DEVELOPMENT PROJECT MANAGER:

MAILING ADDRESS:

Edith Gutierrez

1222 First Avenue, MS 501

San Diego, CA 92101

(619) 446-5147

PHONE NUMBER:

On November 18, 2014, the City of San Diego made the above-referenced environmental determination pursuant to the California Environmental Quality Act (CEQA). This determination is appealable to the City Council. If you have any questions about this determination, contact the City Development Project Manager listed above.

Applications to appeal CEQA determination made by staff (including the City Manager) to the City Council must be filed in the office of the City Clerk within 10 business days from the date of the posting of this Notice (December 4, 2014). The appeal application can be obtained from the City Clerk, 202 'C' Street, Second Floor, San Diego, CA 92101.

This information will be made available in alternative formats upon request.

POSTED IN THE OFFICE OF DSD
Posted NOV 1 8 2014 mc
Removed DEC 0 4 2014
Posted by Myralee

FULL RE-SUBMITTAL PLANS FOR MEDICAL MARIJUANA CONSUMER COOPERATIVE

5125 CONVOY STREET, SUITES 200-202, SAN DIEGO, CA 92111



WEST ELEVATION



SOUTH ELEVATION



SOUTH ELEVATION



PLACEMENT OF A MEDICAL MARIJUANA CONSUMER COOPERATIVE IN SUITES 200 AND 202 WITHIN AN EXISTING 3-STORY OFFICE BUILDING. NO DEMOLITION; NO NEW SQUARE FOOTAGE; NO EXTERIOR BUILDING ALTERATIONS; NO WORK IN THE RIGHT-OF-

CONDITIONAL USE PERMIT FOR MMCC

PROJECT REQUEST:



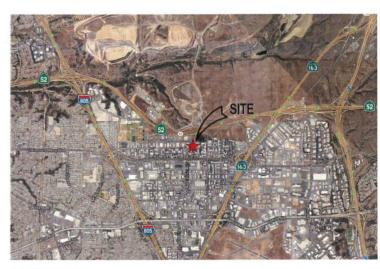
EAST ELEVATION



NORTH ELEVATION



NORTH ELEVATION



VICINITY MAP

PROJECT INFORMATION

ASSESSOR PARCEL NUMBER: 356.040.62

OWNER'S NAME AND ADDRESS: P2 PROPERTIES P.O. BOX 722908, SAN DIEGO, CA 92172

TYPE OF CONSTRUCTION: TYPE V - 1 HOUR

OCCUPANCY CLASSIFICATION: "B", PER THE CALIFORNIA BUILDING CODE

ZONING: IL-3-1

SITE AREA: 24,393 SF

FLOOR AREA: 22,274 SF

EXISTING USE: PROFESSIONAL OFFICES

PROPOSED USE: PROFESSIONAL OFFICES & MARIJUANA CONSUMER COOPERATIVE

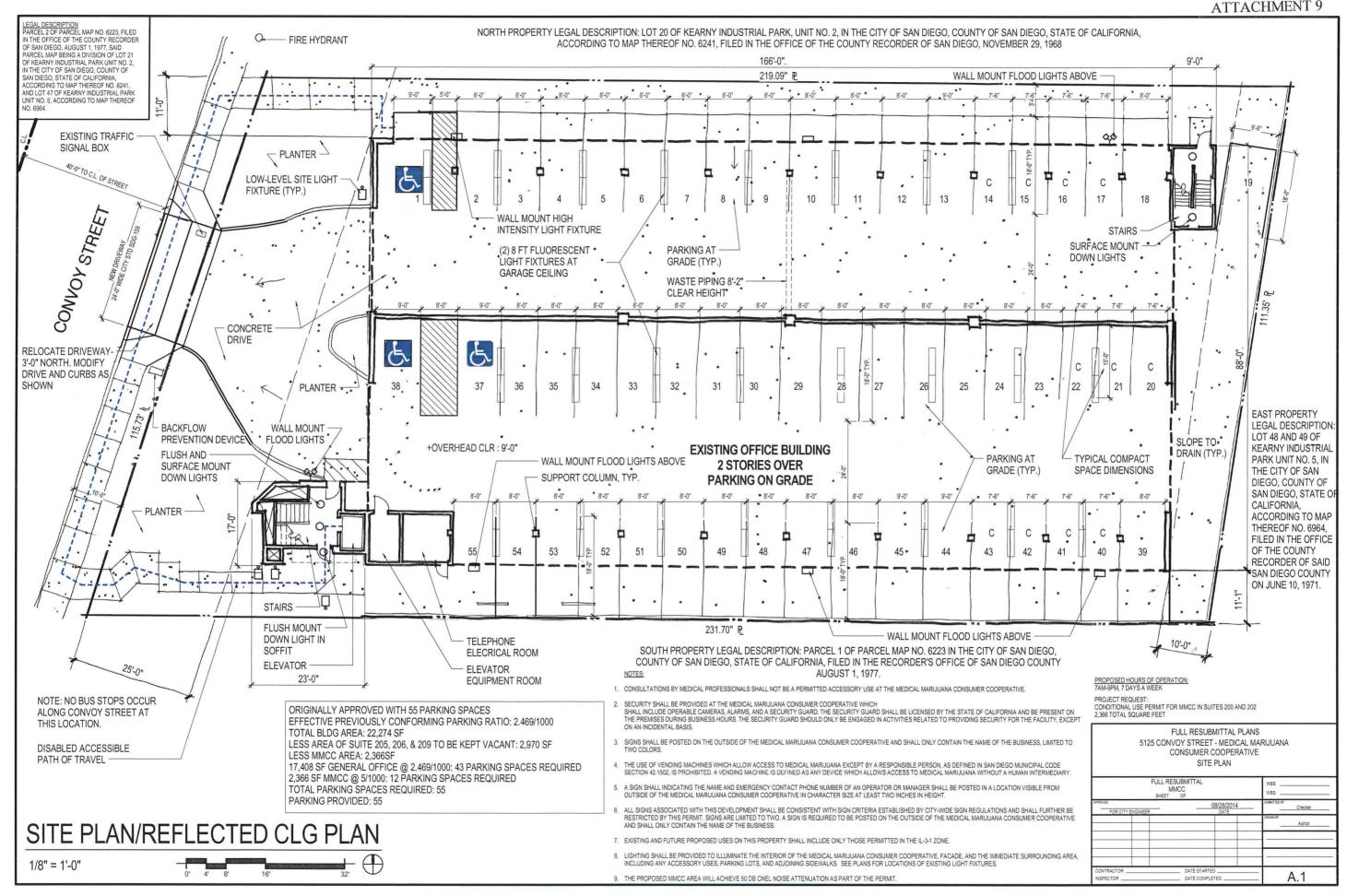
YEAR OF ORIGINAL BUILDING CONSTRUCTION:

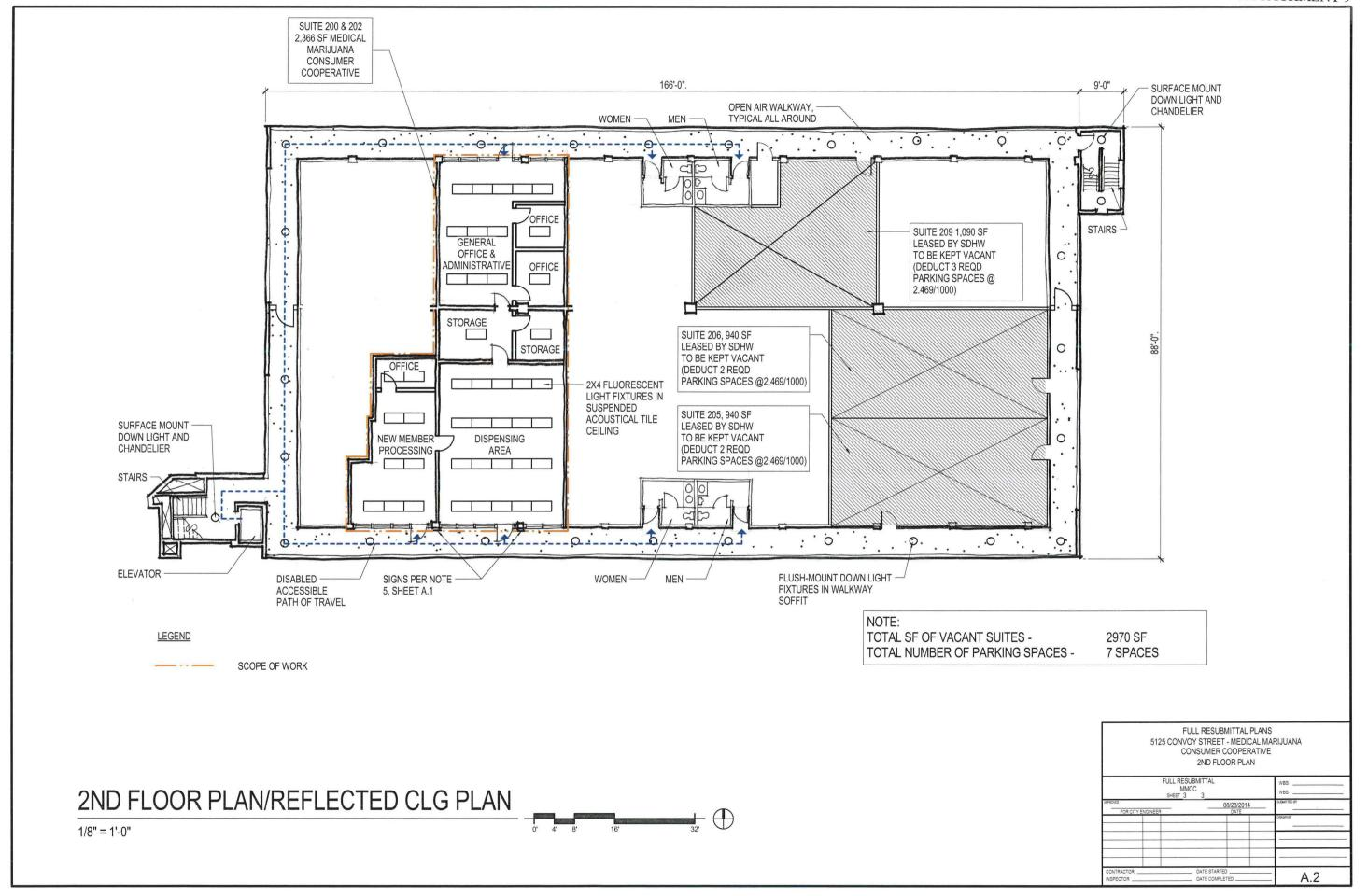
SHEET INDEX

TS TITLE SHEET A.1 SITE PLAN A.2 2ND FLOOR PLAN

FULL RESUBMITTAL PLANS 5125 CONVOY STREET - MEDICAL MARIJUANA CONSUMER COOPERATIVE TITLE SHEET

FULL I	RESUBMITTAL MMCC t 1 3	WBS
APPROVED	08/28/2014	SUBMITTED BY
FOR CITY ENGINEER	DATE	
		DRAWN BY
CONTRACTOR	DATE STARTED	TS







City of San Diego Development Services 1222 First Ave., MS-302 San Diego, CA 92101

Community Planning Committee Distribution Form Part 2

THE CITY OF SAN DIEGO

	and the second second	Control of the Contro				
Project Name:			Project Number:		Number:	Distribution Date:
SD Health & Wellness MMCC			369478		69478	5/20/2014
Project Scope/Location:						
KEARNY MESA Conditional Use Permit (Process 3) for a Medical Marijuana Consumer Cooperative (MMCC) to operate in two suites totaling 2,366 square feet within an existing 24,180 square foot building located at 5125 Convoy Street. The 0.55-acre site is located in the IL-3-1 Zone and Airport Influence Area (MCAS Miramar) within the Kearny Mesa Community Plan Area. Council District 6.						
Applicant Name:					Applicant P	hone Number:
Michael Rollins					619-993-60	03
Project Manager:	Pho	ne Numbe	r:	Fax	Number:	E-mail Address:
Edith Gutierrez	(619) 446-514	7	(619	9) 321-3200	EGutierrez@sandiego.gov
Committee Recommendations (To be completed for	Initi	al Review)	:			
☐ Vote to Approve		Members	Yes	M	embers No	Members Abstain
Vote to Approve With Conditions Listed Below Member		Members 7	Yes	s Members No M		Members Abstain
☐ Vote to Approve With Non-Binding Recommendations Listed Belo	ow	Members	Yes	M	embers No	Members Abstain
☐ Vote to Deny		Members	Yes	M	embers No	Members Abstain
☐ No Action (Please specify, e.g., Need further information, Split vote, Lack of quorum, etc.) ☐ Continued						
CONDITIONS: the Planning grow? wishes to allow the CUP on a Two TRIAL BASIS NOT the STANDARD FIVE YEAR.						
NAME: TEFFREY SALLEN TITLE: CHAIR			AIR			
, , , , ,			DATE: 3 , 18 = 15			
Attach Additional Pages If Necessary. Please return to: Project Management Division City of San Diego Development Services Department 1222 First Avenue, MS 302 San Diego, CA 92101 Printed on recycled paper. Visit our web site at www.sandiego.gov/development-services.			-services			
Upon request, this information is ava						

Project Title: 50 Health Hilliness CU	Project No. (For City Use Only) 369478			
Part II - To be completed when property is held by a corporati	on or partnership			
Legal Status (please check):				
Corporation Limited Liability -or- General) What State? Corporate Identification No				
By signing the Ownership Disclosure Statement, the owner(s) acknowledge that an application for a permit, map or other matter, as identified above, will be filed with the City of San Diego on the subject property with the intent to record an encumbrance against the property. Please list below the names, titles and addresses of all persons who have an interest in the property, recorded or otherwise, and state the type of property interest (e.g., tenants who will benefit from the permit, all corporate officers, and all partners in a partnership who own the property). A signature is required of at least one of the corporate officers or partners who own the property. Attach additional pages if needed. Note: The applicant is responsible for notifying the Project Manager of any changes in ownership during the time the application is being processed or considered. Changes in ownership are to be given to the Project Manager at least thirty days prior to any public hearing on the subject property. Failure to provide accurate and current ownership information could result in a delay in the hearing process. Additional pages attached Yes No				
Corporate/Partnership Name (type or print):	Corporate/Partnership Name (type or print):			
Cowner Tenant/Lessee	Owner Tenant/Lessee			
Street Address: 13039 Sandown Way	Street Address:			
City/State/Zip: San Dieso, CA 92130	City/State/Zip:			
Phone No: SONON PATIDAE Fax No:	Phone No: Fax No:			
Name of Corporate Officer/Partner (type or print):	Name of Corporate Officer/Partner (type or print):			
Title (type or pfint): Corporate Manager	Title (type or print):			
Signature Date: 4/29/14	Signature: Date:			
Corporate/Partnership Name (type or print):	Corporate/Partnership Name (type or print):			
Owner Tenant/Lessee	Owner Tenant/Lessee			
Street Address:	Street Address:			
City/State/Zip:	City/State/Zip:			
Phone No: Fax No:	Phone No: Fax No:			
Name of Corporate Officer/Partner (type or print):	Name of Corporate Officer/Partner (type or print):			
Title (type or print):	Title (type or print):			
Signature : Date:	Signature : Date:			
Corporate/Partnership Name (type or print):	Corporate/Partnership Name (type or print):			
, Owner Tenant/Lessee	Owner Tenant/Lessee			
Street Address:	Street Address:			
City/State/Zip:	City/State/Zip:			
Phone No: Fax No:	Phone No: Fax No:			
Name of Corporate Officer/Partner (type or print):	Name of Corporate Officer/Partner (type or print):			
Title (type or print):	Title (type or print):			
Signature : Date:	Signature : Date:			

N 89° 54'50"W

MAP 6970 - KEARNY