

THE CITY OF SAN DIEGO

REPORT TO THE HEARING OFFICER

HEARING DATE: March 25, 2015

REPORT NO. HO-15-035

ATTENTION: Hearing Officer

SUBJECT: 3385 SUNRISE STREET MMCC PROJECT NUMBER: 368337

LOCATION: 3385 Sunrise Street

APPLICANT: Jacqueline Stein

SUMMARY

<u>Issue(s)</u>: Should the Hearing Officer approve a Conditional Use Permit and Site Development Permit to allow a Medical Marijuana Consumer Cooperative (MMCC) to operate in a 4,412 square foot building within the Southeastern San Diego Community Plan Area?

<u>Staff Recommendation</u>: APPROVE Conditional Use Permit No. 1298376 and Site Development Permit No. 1319996. (NOTE: There are two competing MMCCs within 1,000 feet of each other on today's docket. The Hearing Officer can approve only one of these MMCC's pursuant to the San Diego Municipal Code's 1,000 foot minimum distance separation requirement).

<u>Community Planning Group Recommendation</u>: On February 10, 2015, the Southeastern San Diego Community Planning Group voted 7-2-0 to approve the project with conditions (attachment 10).

<u>Environmental Review</u>: This project was determined to be categorically exempt from the California Environmental Quality Act (CEQA) pursuant to Article 19 Section 15303, New Construction or Conversion of Small Structures on October 8, 2014 (Attachment 8). An appeal of the CEQA determination was previously made and the City Council denied the CEQA appeal on January 13, 2015. The scope of the Hearing Officer's decision only includes the project, and not the environmental determination.

BACKGROUND

In 1996 the people of the State of California passed Proposition 215, the Compassionate Use Act, which allows the use of marijuana for medical purposes when recommended by a physician and excludes the patient and the primary caregiver from criminal prosecution. In 2004, Senate Bill 420, the Medical Marijuana Program Act (MMP) became law. The MMP requires the California Department of Public Health (DPH) to establish and maintain a program for the voluntary registration of qualified medical marijuana patients and their primary caregivers through a statewide identification card system, sets possession guidelines for cardholders, and recognizes a qualified right to collective and cooperative cultivation of medical marijuana. In 2008 the California Attorney General established guidelines for Medical Marijuana Collective Operations and allowed cities to adopt and enforce laws consistent with the MMP.

On March 25, 2014 the City of San Diego adopted Ordinance No. O-20356, to implement zoning regulations for Medical Marijuana Consumer Cooperatives (MMCC). MMCC's are allowed with a Conditional Use Permit, Process 3, Hearing Officer Decision. A limit of four MMCC's per Council District (36 city-wide) was adopted in order to minimize the impact on the City and residential neighborhoods.

This proposed project is a request for a Conditional Use Permit (CUP) and Site Development Permit (SDP) to operate a MMCC in a 4,412 square foot building on a 0.16-acre site. The site was developed with a one-story building in 1959 per Building Permit No. A18066. The site is located at 3385 Sunrise, north of Market Street, south of Highway 94, and west of Interstate 15 (Attachment 2). The site is in the I-1 Zone of the Southeastern San Diego Planned District Ordinance within the Southeastern San Diego Community Plan Area. The Southeastern San Diego Planned District Ordinance requires a SDP for any use that requires a CUP. The Light Industrial I-1 zone is intended to provide for a wide range of manufacturing, light industrial uses, certain "heavy" commercial uses and maximum employment opportunities.

The site is designated Industrial within the Gateway Center West and Stockton neighborhood of the Southeastern San Diego Community Plan. Gateway Center West is one of four adopted redevelopment project areas which encourages new and relocated industries that provide employment opportunities for community residents. The Industrial development in Stockton has played a major role in the history of this neighborhood as private developers have purchased this land for a variety of industrial uses. The adjacent parcels to the MMCC are in the I-1 zone and the existing uses are consistent with the Industrial designation of the community plan. The proposed MMCC, classified as commercial services, is a compatible use for this location with a CDP and SDP within this community plan.

DISCUSSION

The project site located at 3385 Sunrise Street is a 0.16-acre site developed with a 4,412 square foot one-story building which is currently being used as an office (R & T Auto Sales). The

project proposes interior improvements that include a reception area, dispensary, offices, restrooms, and storage. Also minor exterior façade improvements are proposed. The proposed improvements will require a ministerial building permit. The tenant improvement building permit will require compliance with the California Building Code, Plumbing Code, Mechanical Code, Electrical Code, Fire Code and all adopted referenced standards. No public improvements are required for this site.

MMCC's must comply with San Diego Municipal Code (SDMC), Section 141.0614 which requires a 1,000 foot separation, measured between property lines, from; public parks, churches, child care centers, playgrounds, libraries, minor-oriented facilities, other medical marijuana consumer cooperatives, residential care facilities, and schools. There is also a minimum distance requirement of 100 feet from a residential zone. In addition to minimum distance requirements, MMCC's prohibit consultations by medical professionals on site and do not allow certain types of vending machines. Security requirements include interior and exterior lighting, security cameras, alarms and a security guard for the tenant/facility space and directly adjacent area. The security guard must be licensed by the State of California and be present on the premises during business hours. Hours of operation are limited from 7:00 a.m. to 9:00 p.m. seven days a week. MMCC Conditional Use Permits expire five years from date of issuance. MMCC's must also comply with Chapter 4, Article 2, Division 15 which provides guidelines for lawful operation.

The City of San Diego, Development Services staff has reviewed the 1,000 foot radius map (Attachment 6) and 1,000 foot spreadsheet exhibit (Attachment 7) provided by the applicant identifying all the existing uses. Staff has determined that the proposed MMCC meets all applicable development regulations, including the minimum distance requirements. The permit has been conditioned to include all development restrictions and the applicant has willingly proposed additional conditions in order to avoid adverse impacts upon the health, safety and general welfare of persons patronizing, residing or working within the surrounding area.

CONCLUSION

The Conditional Use Permit and Site Development Permit for the proposed MMCC may be approved if the Hearing Officer finds that the MMCC meets all applicable regulations. Staff has reviewed the proposed MMCC and has determined that it meets all applicable sections of the San Diego Municipal Code, the Southeastern San Diego Community Plan and the General Plan. Additionally, the required findings can be made and therefore, staff is recommending approval of the project as proposed.

ALTERNATIVE

- 1. Approve Conditional Use Permit No. 1298376 and Site Development Permit No. 1319996, with modifications.
- 2. Deny Conditional Use Permit No. 1298376 and Site Development Permit No. 1319996, if the findings required to approve the project cannot be affirmed.

Respectfully submitted,

Ell M

Edith Gutierrez, Development Project Manager

Attachments:

- Aerial Photograph 1.
- 2.
- Project Location Map Community Plan Land Use Map 3.
- Draft Permit with Conditions 4.
- Draft Permit Resolution with Findings 5.
- 1000 Foot Radius Map 6.
- 1000 Foot Radius Map Spreadsheet 7.
- Notice of Right to Appeal 8.
- Project Site Plan(s) 9.
- Community Planning Group Recommendation 10.
- Ownership Disclosure Statement 11.
- Crime Prevention Through Environmental Design recommendations 12.

RECORDING REQUESTED BY CITY OF SAN DIEGO DEVELOPMENT SERVICES PERMIT INTAKE, MAIL STATION 501

PROJECT MANAGEMENT PERMIT CLERK MAIL STATION 501

INTERNAL ORDER NUMBER: 24004647

SPACE ABOVE THIS LINE FOR RECORDER'S USE


CONDITIONAL USE PERMIT NO. 1298376 AND SITE DEVELOPMENT PERMIT NO. 1319996 3385 SUNRISE STREET MMCC - PROJECT NO. 368337 HEARING OFFICER

This Conditional Use Permit No. 1298376 and Site Development Permit No. 1319996 are granted by the Hearing Officer of the City of San Diego to SAM J. CECI AND SUSAN L. CECI, Owners and, ALTERNATIVE HEALTH COOPERATIVE, INC. Permittee, pursuant to San Diego Municipal Code [SDMC] section 126.0305 & 126.0504. The 0.16-acre site is located at 3385 Sunrise Street is in the I-1 Zone of the Southeastern San Diego Planned District Ordinance within the Southeastern San Diego Community Plan Area. The project site is legally described as: Lots 22-24, Block 6 of Haffenden's Sunnydale, Map No. 419, November 17, 1887.

Subject to the terms and conditions set forth in this Permit, permission is granted to Owner/Permittee to operate a Medical Marijuana Consumer Cooperative (MMCC) and subject to the City's land use regulations described and identified by size, dimension, quantity, type, and location on the approved exhibits [Exhibit "A"] dated March 25, 2015, on file in the Development Services Department.

The project shall include:

- a. Operation of a Medical Marijuana Consumer Cooperative (MMCC) within an existing 4,412 square foot building on a 0.16- acre site;
- b. Existing landscaping (planting, irrigation and landscape related improvements);
- c. Public and private accessory improvements determined by the Development Services Department to be consistent with the land use and development standards for this site in accordance with the adopted community plan, the California Environmental Quality Act [CEQA] and the CEQA Guidelines, the City Engineer's requirements, zoning



regulations, conditions of this Permit, and any other applicable regulations of the SDMC.

STANDARD REQUIREMENTS:

1. This permit must be utilized within thirty-six (36) months after the date on which all rights of appeal have expired. If this permit is not utilized in accordance with Chapter 12, Article 6, Division 1 of the SDMC within the 36 month period, this permit shall be void unless an Extension of Time has been granted. Any such Extension of Time must meet all SDMC requirements and applicable guidelines in effect at the time the extension is considered by the appropriate decision maker. This permit must be utilized by April 10, 2018.

2. This Conditional Use Permit [CUP] and corresponding use of this MMCC shall expire on April 10, 2020.

3. In addition to the provisions of the law, the MMCC must comply with; Chapter 4, Article 2, Division 15 and Chapter 14, Article 1, Division 6 of the San Diego Municipal Code.

4. No construction, occupancy, or operation of any facility or improvement described herein shall commence, nor shall any activity authorized by this Permit be conducted on the premises until:

- a. The Owner/Permittee signs and returns the Permit to the Development Services Department.
- b. The Permit is recorded in the Office of the San Diego County Recorder.
- c. A MMCC Permit issued by the Development Services Department is approved for all responsible persons in accordance with SDMC, Section 42.1504.

5. While this Permit is in effect, the MMCC shall be used only for the purposes and under the terms and conditions set forth in this Permit unless otherwise authorized by the appropriate City decision maker.

6. This Permit is a covenant running with the MMCC and all of the requirements and conditions of this Permit and related documents shall be binding upon the Owner/Permittee and any successor(s) in interest.

7. The continued use of this Permit shall be subject to the regulations of this and any other applicable governmental agency.

8. Issuance of this Permit by the City of San Diego does not authorize the Owner/Permittee for this Permit to violate any Federal, State or City laws, ordinances, regulations or policies including, but not limited to, the Endangered Species Act of 1973 [ESA] and any amendments thereto (16 U.S.C. § 1531 et seq.).

9. The Owner/Permittee shall secure all necessary building permits. The Owner/Permittee is informed that to secure these permits, substantial building modifications and site improvements may be required to comply with applicable building, fire, mechanical, and plumbing codes, and State and Federal disability access laws.

10. Construction plans shall be in substantial conformity to Exhibit "A." Changes, modifications, or alterations to the construction plans are prohibited unless appropriate application(s) or amendment(s) to this Permit have been granted.

11. All of the conditions contained in this Permit have been considered and were determinednecessary to make the findings required for approval of this Permit. The Permit holder is required to comply with each and every condition in order to maintain the entitlements that are granted by this Permit.

If any condition of this Permit, on a legal challenge by the Owner/Permittee of this Permit, is found or held by a court of competent jurisdiction to be invalid, unenforceable, or unreasonable, this Permit shall be void. However, in such an event, the Owner/Permittee shall have the right, by paying applicable processing fees, to bring a request for a new permit without the "invalid" conditions(s) back to the discretionary body which approved the Permit for a determination by that body as to whether all of the findings necessary for the issuance of the proposed permit can still be made in the absence of the "invalid" condition(s). Such hearing shall be a hearing de novo, and the discretionary body shall have the absolute right to approve, disapprove, or modify the proposed permit and the condition(s) contained therein.

12. The Owner/Permittee shall defend, indemnify, and hold harmless the City, its agents, officers, and employees from any and all claims, actions, proceedings, damages, judgments, or costs, including attorney's fees, against the City or its agents, officers, or employees, relating to the issuance of this permit including, but not limited to, any action to attack, set aside, void, challenge, or annul this development approval and any environmental document or decision. The City will promptly notify Owner/Permittee of any claim, action, or proceeding and, if the City should fail to cooperate fully in the defense, the Owner/Permittee shall not thereafter be responsible to defend, indemnify, and hold harmless the City or its agents, officers, and employees. The City may elect to conduct its own defense, participate in its own defense, or obtain independent legal counsel in defense of any claim related to this indemnification. In the event of such election, Owner/Permittee shall pay all of the costs related thereto, including without limitation reasonable attorney's fees and costs. In the event of a disagreement between the City and Owner/Permittee regarding litigation issues, the City shall have the authority to control the litigation and make litigation related decisions, including, but not limited to, settlement or other disposition of the matter. However, the Owner/Permittee shall not be required to pay or perform any settlement unless such settlement is approved by Owner/Permittee.

PLANNING/DESIGN REQUIREMENTS:

13. The use within the 4,412 square foot building shall be limited to the MMCC and any use permitted in the I-1 Zone.

14. Consultations by medical professionals shall not be a permitted accessory use at the MMCC.

15. Lighting shall be provided to illuminate the interior of the MMCC, facade, and the immediate surrounding area, including any accessory uses, parking lots, and adjoining sidewalks. Lighting shall be hooded or oriented so as to deflect light away from adjacent properties.

16. Security shall include operable cameras, alarms, and a security guard. The security guard shall be licensed by the State of California and be present on the premises during business hours. The security guard should only be engaged in activities related to providing security for the facility, except on an incidental basis.

17. The name and emergency contact phone number of an operator or manager shall be posted in a location visible from outside of the MMCC in character size at least two inches in height.

18. The MMCC shall operate only between the hours of 7:00 a.m. and 9:00 p.m., seven days a week.

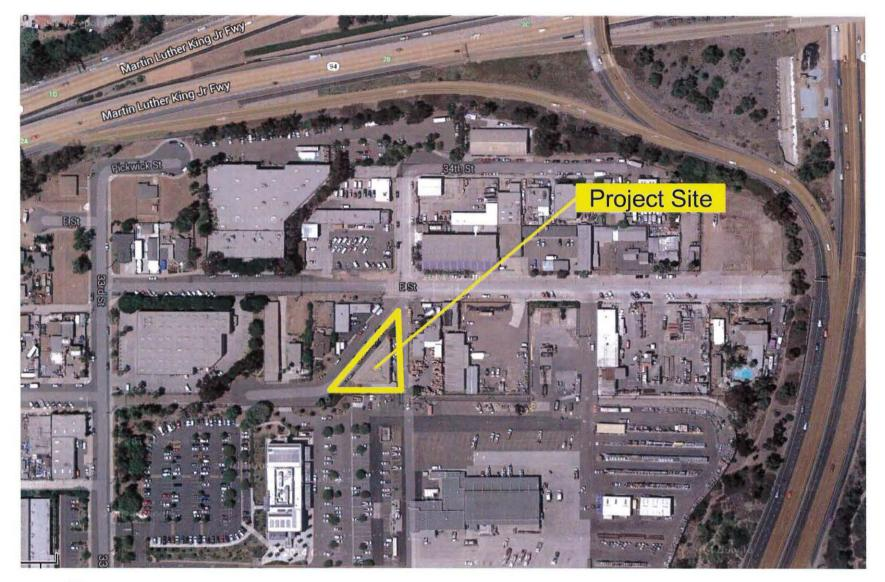
19. The use of vending machines which allow access to medical marijuana except by a responsible person, as defined in San Diego Municipal Code Section 42.1502, is prohibited. For purposes of this section and condition, a vending machine is any device which allows access to medical marijuana without a human intermediary.

20. The Owner/Permittee or operator shall maintain the MMCC, adjacent public sidewalks, and areas under the control of the owner or operator, free of litter and graffiti at all times. The owner or operator shall provide for daily removal of trash, litter, and debris. Graffiti shall be removed within 48 hours.

21. Medical marijuana shall not be consumed anywhere within the 0.16-acre site.

22. The Owner/Permittee or operator shall post anti-loitering signs near all entrances of the MMCC.

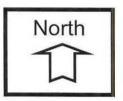
23. All signs associated with this development shall be consistent with sign criteria established by City-wide sign regulations and shall further be restricted by this permit. Sign colors and typefaces are limited to two. Ground signs shall not be pole signs. A sign is required to be posted on the outside of the MMCC and shall only contain the name of the business.

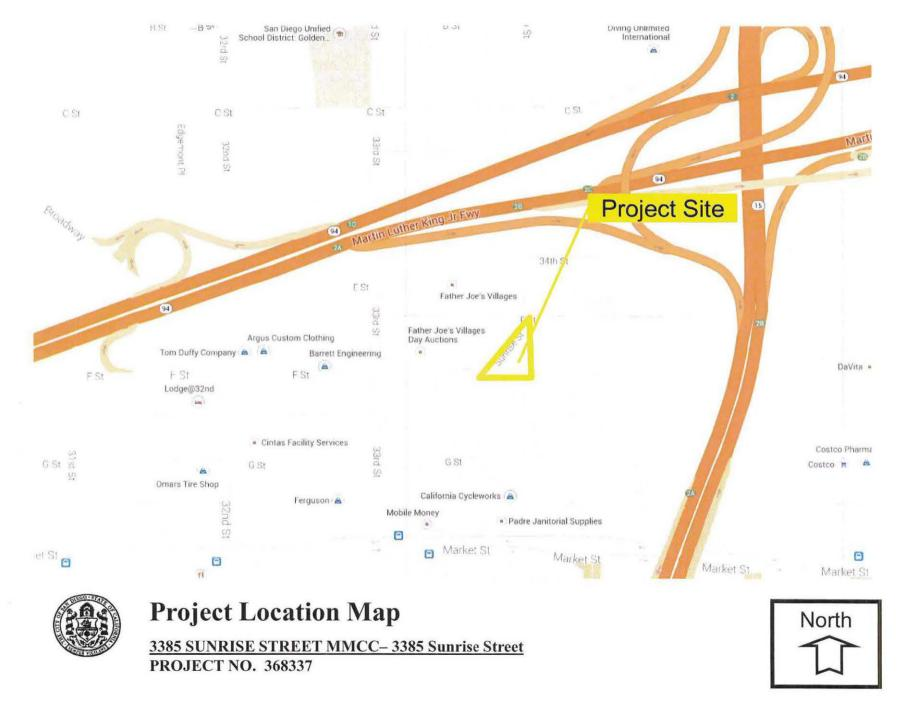


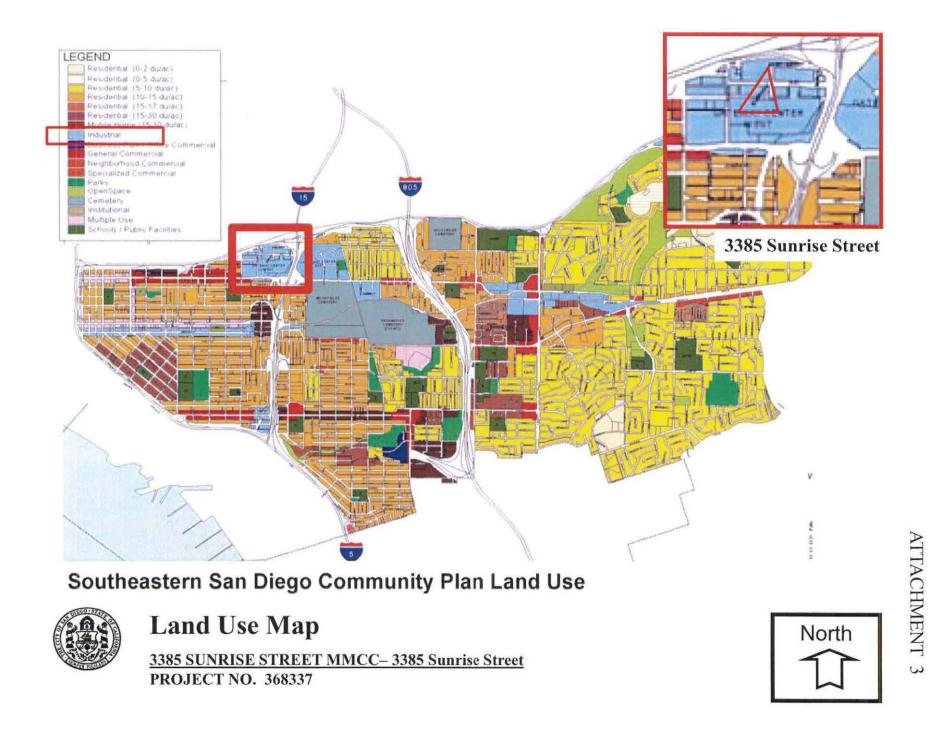


Location Aerial Photo

<u>3385 SUNRISE STREET MMCC– 3385 Sunrise Street</u> PROJECT NO. 368337







ENGINEERING REQUIREMENTS:

24. Prior to the issuance of any building permit, the Owner/Permittee shall remove a portion of the existing loading dock from 34th Street right-of-way, satisfactory to the City Engineer.

25. Prior to the issuance of any building permit, the Owner/Permittee shall assure by permit and bond the replacement and construction of City standard sidewalk, located at the southwest corner of the project site on Sunrise Street, satisfactory to the City Engineer.

26. Prior to the issuance of any building permit, the Owner/Permittee shall remove trees, scrubs, etc. taller than 3 feet in height located at the northeast corner of the project site, satisfactory to the City Engineer.

27. Prior to the issuance of any building permit, the Owner/Permittee shall reconstruct all building doors so they will not swing onto Sunrise Street right-of-way, satisfactory to the City Engineer.

TRANSPORTATION REQUIREMENTS:

28. Per SDMC Section 142.0540(a) and Table 142-05H no parking is required for commercial uses on lots less than 10,000 square feet in size.

POLICE DEPARTMENT RECOMMENDATION:

29. The San Diego Police Department recommends that a Crime Prevention Through Environmental Design (CPTED) review be requested by their department and implemented for the MMCC.

INFORMATION ONLY:

- The issuance of this discretionary use permit alone does not allow the immediate commencement or continued operation of the proposed use on site. The operation allowed by this discretionary use permit may only begin or recommence after all conditions listed on this permit are fully completed and all required ministerial permits have been issued and received final inspection.
- Any party on whom fees, dedications, reservations, or other exactions have been imposed as conditions of approval of this Permit, may protest the imposition within ninety days of the approval of this development permit by filing a written protest with the City Clerk pursuant to California Government Code-section 66020.
- This development may be subject to impact fees at the time of construction permit issuance.

APPROVED by the Hearing Officer of the City of San Diego on March 25, 2015 and Resolution No. HO-XXXX.

Conditional Use Permit No.1298376 & Site Development Permit No. 1319996/PTS No. 368337 Date of Approval: March 25, 2015

AUTHENTICATED BY THE CITY OF SAN DIEGO DEVELOPMENT SERVICES DEPARTMENT

Edith Gutierrez Development Project Manager

NOTE: Notary acknowledgment must be attached per Civil Code section 1189 et seq.

The undersigned Owner/Permittee, by execution hereof, agrees to each and every condition of this Permit and promises to perform each and every obligation of Owner/Permittee hereunder.

SAM J. CECI Owner

By

Sam J. Ceci Owner

SUSAN L. CECI Owner

By

Susan L. Ceci Owner

ALTERNATIVE HEALTH COOPERATIVE, INC Permittee

By ______ Jacqueline Stein CEO

NOTE: Notary acknowledgments must be attached per Civil Code section 1189 et seq.

HEARING OFFICER RESOLUTION NO. HO-CONDITIONAL USE PERMIT NO. 1298376 AND SITE DEVELOPMENT PERMIT NO. 1319996 3385 SUNRISE STREET MMCC - PROJECT NO. 368337

WHEREAS, to SAM J. CECI AND SUSAN L. CECI, Owners and, ALTERNATIVE HEALTH COOPERATIVE, INC Permittee, filed an application with the City of San Diego for a permit to operate a Medical Marijuana Consumer Cooperative (MMCC) in a 4,412 square foot building (as described in and by reference to the approved Exhibits "A" and corresponding conditions of approval for the associated Permit Nos. 1298376 and 1319996), on portions of a 0.16-acre site;

WHEREAS, the project site is located at 3385 Sunrise Street in the I-1 Zone in the Southeastern San Diego Planned District Ordinance within the Southeastern San Diego Community Plan Area;

WHEREAS, the project site is legally described as Lots 22-24, Block 6 of Haffenden's Sunnydale, Map No. 419, November 17, 1887;

WHEREAS, on March 25, 2015, the Hearing Officer of the City of San Diego considered Conditional Use Permit No. 1298376 and Site Development Permit No. 1319996 pursuant to the Land Development Code of the City of San Diego;

WHEREAS, on October 8, 2014, the City of San Diego, as Lead Agency, through the Development Services Department, made and issued an Environmental Determination that the project is exempt from the California Environmental Quality Act (CEQA) (Public Resources Code section 21000 et. seq.) under CEQA Guidelines Section 15303 (New Construction or Conversion of Small Structures); and the Environmental Determination was appealed to City Council, which heard and denied the appeal on January 13, 2015 pursuant to Resolution No. 309476;

NOW, THEREFORE, BE IT RESOLVED by the Hearing Officer of the City of San Diego as follows:

That the Hearing Officer adopts the following written Findings, dated March 25, 2015.

FINDINGS:

Conditional Use Permit Approval - Section §126.0305

1. The proposed development will not adversely affect the applicable land use plan.

The proposed project is a request for a Conditional Use Permit and a Site Development Permit to operate a MMCC in a 4,412 square foot building. The 0.16-acre site is located at 3385 Sunrise Street in the I-1 Zone of the Southeastern San Diego Planned District Ordinance within the Southeastern San Diego Community Plan Area. The Light Industrial I-1 zone is intended to provide for a wide range of manufacturing, light industrial uses, certain "heavy" commercial uses and maximum employment opportunities.

The site is designated Industrial within the Gateway Center West and Stockton neighborhood of the Southeastern San Diego Community Plan. Gateway Center West is one of four adopted redevelopment project areas which encourages new and relocated industries that provide employment opportunities for community residents. The Industrial development in Stockton has played a major role in the history of this neighborhood as private developers have purchased this land for a variety of industrial uses. All of the surrounding parcels are in the I-1 zone and the existing uses are consistent with the Industrial designation of the community plan. The proposed MMCC, classified as commercial services, is a compatible use for this location with a Conditional Use Permit and Site Development Permit, is consistent with the community plan, and therefore will not adversely affect the applicable land use plan.

2. The proposed development will not be detrimental to the public health, safety, and welfare.

The proposed 4,412 square foot MMCC located at 3385 Sunrise Street is within an existing one-story building. The building is currently being used as an office (R & T Auto Sales). The project proposes interior improvements that include a reception area, dispensary, offices, restrooms, and storage. Also minor exterior façade improvements are proposed. The proposed improvements will require a ministerial building permit. The tenant improvement building permit will require compliance with the California Building Code, Plumbing Code, Mechanical Code, Electrical Code, Fire Code and all adopted referenced standards. No public improvements are required for this site.

The City of San Diego conducted an environmental review of this site in accordance with the California Environmental Quality Act (CEQA) guidelines. The project was determined to be categorically exempt from CEQA pursuant to Section 15303 (New Construction or Conversion of Small Structures).

MMCCs are restricted to four per Council District, 36 city-wide, within commercial and industrial zones in order to minimize the impact on the City and residential neighborhoods. MMCCs require compliance with San Diego Municipal Code (SDMC), section 141.0614 which require a 1,000 foot separation, measured between property lines, from: public parks, churches, child care centers, playgrounds, libraries, minor-oriented facilities, other medical marijuana consumer cooperatives, residential care facilities, and schools. There is also a minimum distance requirement of 100 feet from a residential zone. In addition to minimum distance requirements, MMCCs prohibit consultations by medical professionals on site and do not allow certain types of vending machines. Security requirements include interior and exterior lighting, security cameras, alarms and a security guard. The security guard must be licensed by the State of California and be present on the premises during business hours. Hours of operation are limited from 7:00 a.m. to 9:00 p.m. seven days a week. MMCCs must also comply with Chapter 4, Article 2, Division 15 which provides guidelines for lawful operation.

The project requires compliance with the development conditions in effect for the subject property as described in Conditional Use Permit No. 1298376 and Site Development Permit No. 1319996. The Conditional Use Permit and Site Development Permit are valid for five years, however may be revoked if the use violates the terms, conditions, lawful requirements, or provisions of the permit.

The referenced regulations and conditions have been determined as necessary to avoid adverse impact upon the health, safety and general welfare of persons patronizing, residing or working within the surrounding area and therefore, the proposed MMCC will not be detrimental to the public health, safety and welfare.

3. The proposed development will comply with the regulations of the Land Development Code including any allowable deviations pursuant to the Land Development Code.

The proposed 4,412 square foot building located at 3385 Sunrise Street is within an existing one-story building on a 0.16-acre site. The site is in the I-1 Zone of the Southeastern San Diego Planned District Ordinance and was developed in 1959 per Building Permit No. A18066. The building is currently being used as an office (R & T Auto Sales). The project proposes interior improvements that include a reception area, dispensary, offices, restrooms, AND storage. Also minor exterior façade improvements are proposed. The proposed improvements will require a ministerial building permit. The tenant improvement building permit will require compliance with the California Building Code, Plumbing Code, Mechanical Code, Electrical Code, Fire Code and all adopted referenced standards. No public improvements are required for this site.

MMCCs are allowed in the I-1 Zone of the Southeastern San Diego Planned District Ordinance with a Conditional Use Permit (CUP) and Site Development Permit (SDP). The CUP requires MMCCs to comply with SDMC, section 141.0614 which requires a 1,000 foot separation, measured between property lines, from: public parks, churches, child care centers, playgrounds, libraries, minor-oriented facilities, other medical marijuana consumer cooperatives, residential care facilities, and schools. There is also a minimum distance requirement of 100 feet from a residential zone. In addition to minimum distance requirements, MMCCs prohibit consultations by medical professionals on site and do not allow certain types of vending machines. Security requirements include interior and exterior lighting, security cameras, alarms and a security guard. The security guard must be licensed by the State of California and be present on the premises during business hours. Hours of operation are limited from 7:00 a.m. to 9:00 p.m. seven days a week. MMCCs must also comply with Chapter 4, Article 2, Division 15 which provides guidelines for lawful operation.

The proposed MMCC is consistent with the land use designation Industrial. The proposed MMCC meets all development regulations, no deviations are requested, and the permit as conditioned assures compliance with all the development regulations of the San Diego Municipal Code. The proposed MMCC therefore complies with the regulations of the Land Development Code.

4. The proposed use is appropriate at the proposed location.

The proposed 4,412 square foot MMCC located at 3385 Sunrise Street is within an existing one-story building on a 0.16-acre site. The site is in the I-1 Zone of the Southeastern San Diego Planned District Ordinance and designated Industrial within the Southeastern San Diego Community Plan Area. The Light Industrial I-1 zone is intended to provide for a wide range of manufacturing, light industrial uses, certain "heavy" commercial uses and maximum employment opportunities. The site is designated Industrial within the Gateway Center West and Stockton neighborhood of the Southeastern San Diego Community Plan. Gateway Center West is one of four adopted redevelopment project areas which encourages new and relocated industries that provide employment opportunities for community residents. The Industrial development in Stockton has played a major role in the history of this neighborhood as private developers have purchased this land for a variety of industrial uses. The proposed MMCC, classified as commercial services, is consistent with the community plan.

MMCCs are allowed in the I-1 Zone of the Southeastern San Diego Planned District Ordinance with a Conditional Use Permit and Site Development Permit. The CUP requires MMCCs to comply with

SDMC, section 141.0614 which requires a 1,000 foot separation, measured between property lines, from: public parks, churches, child care centers, playgrounds, libraries, minor-oriented facilities, other medical marijuana consumer cooperatives, residential care facilities, and schools. There is also a minimum distance requirement of 100 feet from a residential zone. In addition to minimum distance requirements, MMCCs prohibit consultations by medical professionals on site and do not allow certain types of vending machines. Security requirements include interior and exterior lighting, security cameras, alarms and a security guard. The security guard must be licensed by the State of California and be present on the premises during business hours. Hours of operation are limited from 7:00 a.m. to 9:00 p.m. seven days a week. MMCCs must also comply with Chapter 4, Article 2, Division 15 which provides guidelines for lawful operation.

The San Diego Municipal code limits MMCCs to commercial and industrial zones and the number of MMCCs to only four per Council District, 36 city-wide, in order to minimize the impact on the City and residential neighborhoods. All of the surrounding parcels are in the I-1- zone and the existing uses are consistent with the Industrial designation of the community plan. The proposed MMCC, classified as commercial services, is a compatible use for this location with a Conditional Use Permit and Site Development Permit. Therefore, the proposed MMCC is an appropriate use at the proposed location.

Site Development Permit - Section §1519.0202

1. The proposed use and project design meet the purpose and intent of the Southeastern San Diego Planned District Ordinance, comply with the recommendations of the Southeastern San Diego Community Plan and will not adversely affect the General Plan or other applicable plans adopted by the City Council.

The proposed project is a request for a Conditional Use Permit and a Site Development Permit to operate a MMCC in a 4,412 square foot building. The 0.16-acre site is located at 3385 Sunrise Street in the I-1 Zone of the Southeastern San Diego Planned District Ordinance within the Southeastern San Diego Community Plan Area. The existing one-story building was constructed in 1959 per Building Permit No. A18066. The Light Industrial I-1 zone is intended to provide for a wide range of manufacturing, light industrial uses, certain "heavy" commercial uses and maximum employment opportunities.

The site is designated Industrial within the Gateway Center West and Stockton neighborhood of the Southeastern San Diego Community Plan. Gateway Center West is one of four adopted redevelopment project areas which encourages new and relocated industries that provide employment opportunities for community residents. The Industrial development in Stockton has played a major role in the history of this neighborhood as private developers have purchased this land for a variety of industrial uses. All of the surrounding parcels are in the I-1 zone and the existing uses are consistent with the Industrial designation of the community plan. The proposed MMCC, classified as commercial services, is a compatible use for this location with a Conditional Use Permit and Site Development Permit, is consistent with the community plan, general plan and therefore will not adversely affect the applicable planned district ordinance or land use plan.

2. The proposed development shall be compatible with existing and planned land use on adjoining properties and shall not constitute a disruptive element to the neighborhood and community. In addition, architectural harmony with the surrounding neighborhood and community shall be achieved as far as practicable.

The proposed 4,412 square foot MMCC located at 3385 Sunrise Street is within an existing one-story building. The building is currently being used as an office (R & T Auto Sales). The project proposes interior improvements that include a reception area, dispensary, offices, restrooms, storage and warehouse. Also minor exterior façade improvements are proposed. The proposed improvements will require a ministerial building permit. The tenant improvement building permit will require compliance with the California Building Code, Plumbing Code, Mechanical Code, Electrical Code, Fire Code and all adopted referenced standards. No public improvements are required for this site. All of the surrounding parcels are in the I-1 zone and the existing uses are consistent with the Industrial designation of the community plan. The proposed MMCC, classified as commercial services, is a compatible use for this location with a Conditional Use Permit and Site Development Permit, is consistent with the community plan and will be in harmony with the surrounding neighborhood.

The project requires compliance with the development conditions in effect for the subject property as described in Conditional Use Permit No. 1298376 and Site Development Permit No. 1319996 in order to not constitute a disruptive element to the neighborhood and community. The Conditional Use Permit and Site Development Permit are valid for five years, however may be revoked if the use violates the terms, conditions, lawful requirements, or provisions of the permit.

3. The proposed use, because of conditions that have been applied to it, will not be detrimental to the health, safety and general welfare of persons residing or working in the area, and will not adversely affect other property in the vicinity.

The proposed 4,412 square foot building located at 3385 Sunrise Street is within an existing one-story building on a 0.16-acre site. The site is in the I-1 Zone of the Southeastern San Diego Planned District Ordinance and was developed in 1959 per Building Permit No. A18066. The building is currently being used as an office (R & T Auto Sales). The project proposes interior improvements that include a reception area, dispensary, offices, restrooms, and storage. Also minor exterior façade improvements are proposed. The proposed improvements will require a ministerial building permit. The tenant improvement building permit will require compliance with the California Building Code, Plumbing Code, Mechanical Code, Electrical Code, Fire Code and all adopted referenced standards. No public are required for this site.

MMCCs are allowed in the I-1 Zone of the Southeastern San Diego Planned District Ordinance with a Conditional Use Permit (CUP) and Site Development Permit (SDP). The CUP requires MMCCs to comply with SDMC, section 141.0614 which requires a 1,000 foot separation, measured between property lines, from: public parks, churches, child care centers, playgrounds, libraries, minor-oriented facilities, other medical marijuana consumer cooperatives, residential care facilities, and schools. There is also a minimum distance requirement of 100 feet from a residential zone. In addition to minimum distance requirements, MMCCs prohibit consultations by medical professionals on site and do not allow certain types of vending machines. Security requirements include interior and exterior lighting, security cameras, alarms and a security guard. The security guard must be licensed by the State of California and be present on the premises during business hours. Hours of operation are limited from 7:00 a.m. to 9:00 p.m. seven days a week. MMCCs must also comply with Chapter 4, Article 2, Division 15 which provides guidelines for lawful operation.

The referenced regulations and conditions have been determined as necessary to avoid adverse impact upon the health, safety and general welfare of persons residing or working in the area, and will not adversely affect other property in the vicinity.

4. The proposed use will comply with the relevant regulations of the Municipal Code.

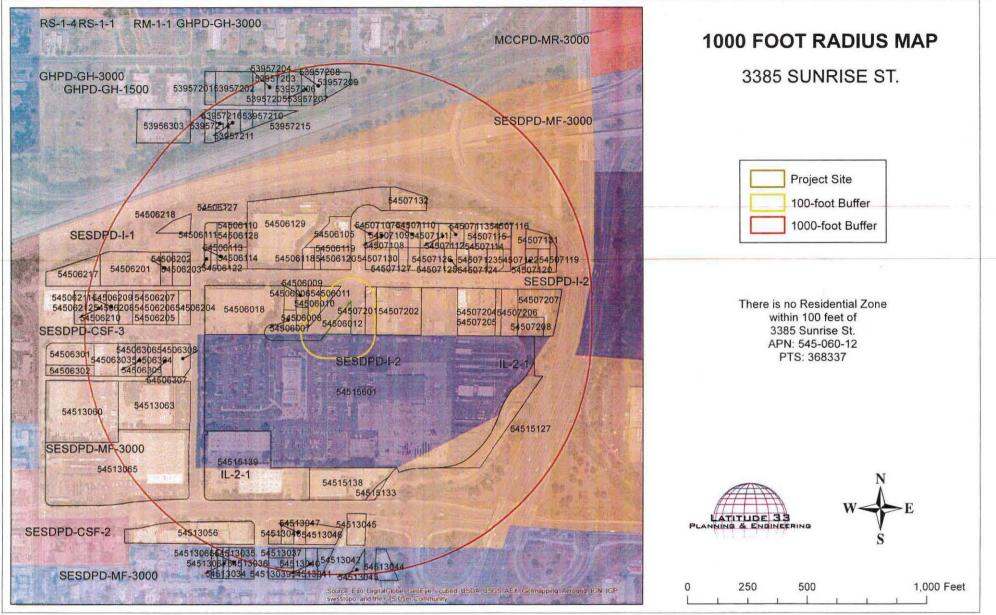
The proposed MMCC is consistent with the I-1 Zone which is intended to provide for a wide range of manufacturing, light industrial uses, certain "heavy" commercial uses and maximum employment opportunities. It proposed use is consistent with the land use designation of Industrial within the Gateway Center West and Stockton neighborhood of the Southeastern San Diego Community Plan. The proposed MMCC meets all development regulations, no deviations are requested, and the permit as conditioned assures compliance with all the development regulations of the San Diego Municipal Code, therefore the proposed MMCC therefore complies with the relevant regulations of the Municipal Code.

BE IT FURTHER RESOLVED that, based on the findings hereinbefore adopted by the Hearing Officer, Conditional Use Permit No. 1298376 and Site Development Permit No. 1319996 are hereby GRANTED by the Hearing Officer to the referenced Owner/Permittee, in the form, exhibits, terms and conditions as set forth in Permit No. 1298376 & 1319996, a copy of which is attached hereto and made a part hereof.

Edith Gutierrez Development Project Manager Development Services

Adopted on: March 25, 2015

Job Order No. : 24004647



1000-Foot Radius Map Spreadsheet Project Name: 3385 Sunrise Street - MMCC-CUP Address: 3385 Sunrise Street, San Diego, CA, 92102 Date:

Use	Address	Assessor Parcel No.	Business Name
16 - 60 UNITS GENERIC	1010 33RD ST 92102-5217	5395630300	AMG DEL SOL APARTMENTS LP
2 - 4 UNITS - GENERIC	1025 33RD ST 92102-2404	5395720100	N/A
2 - 4 UNITS - GENERIC	3329 C ST 92102-2433	5395720200	N/A
2 - 4 UNITS - GENERIC	3335 C ST 92102-2433	5395720300	N/A
2 - 4 UNITS - GENERIC	3341 C ST 92102-2433	5395720400	N/A
2 - 4 UNITS - GENERIC	3353 C ST 92102-2433	5395720500	N/A
- 4 UNITS - GENERIC	3363 C ST 92102-2433	5395720600	N/A
INGLE FAMILY RESIDENCE	3369 C ST 92102-2433	5395720700	N/A
- 4 UNITS - GENERIC	3373 C ST 92102-2401	5395720800	N/A
OUPLEX - GENERIC	3389 C ST 92102-2433	5395720900	N/A
ACANT RESIDENTIAL - GENERIC	1015 33RD ST 92102-2404	5395721000	N/A
SINGLE FAMILY RESIDENCE - GENERIC	3320 E BROADWAY 92102-2460	5395721100	N/A
- 15 UNITS GENERIC	1005 33RD ST 92102-2477	5395721400	N/A
- 4 UNITS - GENERIC	1017 33RD ST 92102-2404	5395721500	N/A
- 15 UNITS GENERIC	1007 33RD ST 92102-2478	5395721600	N/A
ACTORY/LIGHT MANUFACTURING	E ST 92102	5450600600	INFORMATION NOT AVAILABLE
ACTORY/LIGHT MANUFACTURING	3358 F ST 92102-3333	5450600700	INFORMATION NOT AVAILABLE
INGLE FAMILY RESIDENCE - GENERIC	3364 F ST 92102-3333	5450600800	N/A
ACANT INDUSTIAL	E ST 92102	5450600900	INFORMATION NOT AVAILABLE
INGLE FAMILY RESIDENCE - GENERIC	3372 SUNRISE ST 92102-3326	5450601000	N/A
ACTORY/LIGHT MANUFACTURING	3386 SUNRISE ST 92102-3326	5450601100	INFORMATION NOT AVAILABLE
ACTORY/LIGHT MANUFACTURING	3386 SUNRISE ST 92102-3326	5450601100	MOHR TRUST/LR
ACTORY/LIGHT MANUFACTURING	3386 SUNRISE ST 92102-3326	5450601100	MOHR MFG
SENERIC COMMERCIAL OFFICE/RETAIL 1-3			
STORIES GENERIC COMMERCIAL OFFICE/RETAIL 1-3	3385 SUNRISE ST 92102-3325	5450601200	INFORMATION NOT AVAILABLE
STORIES	3385 SUNRISE ST 92102-3325	5450601200	R&T AUTO SALES
GENERIC COMMERCIAL OFFICE/RETAIL 1-3 STORIES	3385 SUNRISE ST 92102-3325	5450601200	TREND MARKETING
GENERIC COMMERCIAL OFFICE/RETAIL 1-3	3385 SUNRISE ST 92102-3325	5450601200	NEXTEL COMMUNICATIONS #147
WAREHOUSE-	5585 SUNNISE ST 52102-5525	5450001200	
PROCESSING/STORAGE/DISTRIBUTION	815 33RD ST 92102-3307	5450601800	INFORMATION NOT AVAILABLE
PROCESSING/STORAGE/DISTRIBUTION	815 33RD ST 92102-3307	5450601800	S V D P MANAGEMENT INC
SENERIC COMMERCIAL OFFICE/RETAIL 1-3	864 34TH ST 92102-3310	5450610500	INFORMATION NOT AVAILABLE
SENERIC COMMERCIAL OFFICE/RETAIL 1-3	864 34TH ST 92102-3310	5450610500	SAN DIEGO MEDICAL TRANSPORT INC
		5450611000	2
INGLE FAMILY RESIDENCE - GENERIC	3311 PICKWICK AVE 92102-3322		
JNZONED/OTHER	857 33RD ST 92113-2607	5450611100	
DUPLEX - GENERIC	3314 E ST 92102-3314	5450611300	N/A
SINGLE FAMILY RESIDENCE - GENERIC	3326 E ST 92102-3314	5450611400	N/A
ACANT INDUSTIAL	INFORMATION NOT AVAILABLE	5450611800	INFORMATION NOT AVAILABLE
ACANT INDUSTIAL	INFORMATION NOT AVAILABLE	5450611900	INFORMATION NOT AVAILABLE

		-	
VACANT INDUSTIAL	3392 E ST 92102-3332	5450612000	INFORMATION NOT AVAILABLE
SINGLE FAMILY RESIDENCE	3304 E ST 92102-3314	5450612200	N/A
SINGLE FAMILY RESIDENCE - GENERIC	3306 E ST 92102-3314	5450612300	N/A
UNZONED/OTHER	INFORMATION NOT AVAILABLE	5450612700	INFORMATION NOT AVAILABLE
UNZONED/OTHER	INFORMATION NOT AVAILABLE	5450612800	INFORMATION NOT AVAILABLE
FACTORY/LIGHT MANUFACTURING	3350 E ST 92102-3332	5450612900	INFORMATION NOT AVAILABLE
FACTORY/LIGHT MANUFACTURING	3350 E ST 92102-3332	5450612900	S V D P MANAGEMENT INC
MISC PROFESSIONAL	3319 E ST 92102-3332	5450612900	VERDE RECYCLING LLC
SINGLE FAMILY RESIDENCE - GENERIC	3269 E ST 92102-3312	5450620100	N/A
SINGLE FAMILY RESIDENCE - GENERIC	3277 E ST 92102-3312	5450620200	N/A
UNZONED/OTHER	INFORMATION NOT AVAILABLE	5450620300	INFORMATION NOT AVAILABLE
VACANT RESIDENTIAL - GENERIC	3292 F ST 92102-3316	5450620400	INFORMATION NOT AVAILABLE
GENERIC COMMERCIAL OFFICE/RETAIL 1-3 STORIES	3286 F ST 92102-3316		
STORIES	3286 F 31 92102-3316	5450620500	INFORMATION NOT AVAILABLE
FACTORY/LIGHT MANUFACTURING GENERIC COMMERCIAL OFFICE/RETAIL 1-3	3272 F ST 92102-3316	5450620600	INFORMATION NOT AVAILABLE
STORIES GENERIC COMMERCIAL OFFICE/RETAIL 1-3	3262 F ST 92102-3316	5450620700	INFORMATION NOT AVAILABLE
STORIES	3250 F ST 92102-3316	5450620800	INFORMATION NOT AVAILABLE
GENERIC COMMERCIAL OFFICE/RETAIL 1-3 STORIES	3260 FST 92102-3316	5450620800	RL HOWARD CONSTRUCTION INC
GENERIC COMMERCIAL OFFICE/RETAIL 1-3		F 450530900	
STORIES GENERIC COMMERCIAL OFFICE/RETAIL 1-3	3272 F ST 92102-3316	5450620800	WESTERN TRANSPORT
STORIES	3250 F ST 92102-3316	5450620800	ROAD RUNNER CARD CO
GARAGE PARKING LOT/USED CAR	3246 F ST 92102-3316	5450620900	INFORMATION NOT AVAILABLE
MISC CONTRACTOR GENERIC COMMERCIAL OFFICE/RETAIL 1-3	3246 F ST 92102-3316	5450620900	R L P COMPANY
STORIES	3240 F ST 92102-3316	5450621000	INFORMATION NOT AVAILABLE
HEATING&AIR CONDITIO	3240 F ST 92102-3316	5450621000	TIERRASANTA HEATING AIR CONDITIONING REFRIGERATION
SINGLE FAMILY RESIDENCE - GENERIC	3232 F ST 92102-3316	5450621100	N/A
2 - 4 UNITS - GENERIC	3224 F ST 92102-3346	5450621200	N/A
GENERIC COMMERCIAL OFFICE/RETAIL 1-3 STORIES	855 32ND ST 92102-3339	5450621700	INFORMATION NOT AVAILABLE
SPECIALTY/HARD GOODS	857 N 32ND ST 92102-3339	5450621700	HANDY EQUIPMENT CO
UNZONED/OTHER	INFORMATION NOT AVAILABLE	5450621800	INFORMATION NOT AVAILABLE
WAREHOUSE-			
PROCESSING/STORAGE/DISTRIBUTION	3201 F ST 92102-3315	5450630100	INFORMATION NOT AVAILABLE
SPECIALTY STORE-SOFT	3201 F ST 92102-3315	5450630100	ACME MOTORSPORT SALES
HARDWARE&ELECTRICAL	3207 F ST 92102-3315	5450630100	NATIONAL VENTILATING&EQUIPMENT CO INC NATIONAL VENTILATING & EQUIPMENT CO
PLUMBING WHOLESALE	3205 F ST 92102-3315	5450630100	INC
BUSINESS-MISCELLANEO	3203 F ST 92102-3315	5450630100	NATIONAL VENTILATING & EQUIPMENT CO
SINGLE FAMILY RESIDENCE	729 32ND ST 92102-3303	5450630200	N/A
GENERIC COMMERCIAL OFFICE/RETAIL 1-3			
STORIES GENERIC COMMERCIAL OFFICE/RETAIL 1-3	3235 F ST 92102-3315	5450630300	INFORMATION NOT AVAILABLE
STORIES	3235 F ST 92102-3315	5450630300	WESTERN PUMP INC
2 - 4 UNITS - GENERIC	3253 F ST 92102-3315	5450630400	N/A
2 - 4 UNITS - GENERIC	3265 F ST 92102-3315	5450630500	N/A
VACANT RESIDENTIAL - GENERIC	3273 F ST 92102-3315	5450630600	N/A

GENERIC COMMERCIAL OFFICE/RETAIL 1-3 STORIES	3279 F ST 92102-3315	5450630700	INFORMATION NOT AVAILABLE
APPLIANCE REPAIR/SERVICE	3279 F ST 92102-3315	5450630700	APPLIANCE RECYCLING NETWORK LLC
WAREHOUSE- PROCESSING/STORAGE/DISTRIBUTION	3287 F ST 92102-3327	5450630800	INFORMATION NOT AVAILABLE
AUTO REPAIR SHOP	3287 F ST 92102-3327	5450630800	C&R ENTERPRISES
DOCTOR/OSTEOPA/CHIRO	3292 F ST 92102-3327	5450630800	STORAGE ONLY
UPHOLSTERY	3287 F ST 92102-3327	5450630800	CRAIGS CUSTOM UPHOLSTERY
MISC & TECHNICAL LAB	3287 F ST 92102-3327	5450630800	DISH DOCTOR
CARS - USED	3287 F ST 92102-3327	5450630800	MOTORING INVESTMENTS
AUTOMOTIVE REPAIR GARAGES	875 34TH ST 92102-3331	5450710700	INFORMATION NOT AVAILABLE
ROOFING	875 34TH ST 92102-3331	5450710700	R C YOUNG ROOFING CO INC
AUTOMOTIVE REPAIR GARAGES	INFORMATION NOT AVAILABLE	5450710800	INFORMATION NOT AVAILABLE
AUTOMOTIVE REPAIR GARAGES	INFORMATION NOT AVAILABLE	5450710900	INFORMATION NOT AVAILABLE
WAREHOUSE- PROCESSING/STORAGE/DISTRIBUTION	3433 PICKWICK ST 92102-3323	5450711000	INFORMATION NOT AVAILABLE
COMM LAUND/DRY CLN	3433 PICKWICK ST 92102-3323	5450711000	ZION LAUNDRY II
WAREHOUSE-			*
PROCESSING/STORAGE/DISTRIBUTION	3443 PICKWICK AVE 92102-3323	5450711100	INFORMATION NOT AVAILABLE
MISC INDUSTRY/SPECIAL	3451 PICKWICK AVE 92102-3323	5450711200	INFORMATION NOT AVAILABLE
MISC INDUSTRY/SPECIAL	3451 PICKWICK ST 92102-3323	5450711200	VIC ROSS MASONRY INC
WAREHOUSE- PROCESSING/STORAGE/DISTRIBUTION	PICKWICK AVE 92102	5450711300	INFORMATION NOT AVAILABLE
WAREHOUSE- PROCESSING/STORAGE/DISTRIBUTION	3471 PICKWICK ST 92102-3323	5450711400	INFORMATION NOT AVAILABLE
AUTO BODY/FENDER	3443 PICKWICK ST 92102-3323	5450711400	NEW IMAGE AUTO BODY MOBILE
PRINTERS - GRAPHICS	3443 PICKWICK ST 92102-3323	5450711400	DIRECTIONAL GRAPHICS
MISC & TECHNICAL LAB	3471 PICKWICK ST 92102-3323	5450711400	WRIGHT WAY
MISC INDUSTRY/SPECIAL	3485 PICKWICK ST 92102-3323	5450711500	INFORMATION NOT AVAILABLE
PLUMBING	3485 PICKWICK ST 92102-3323	5450711500	SOS ROOTER INC
VACANT INDUSTIAL	35TH ST 92102	5450711600	INFORMATION NOT AVAILABLE
ACANT INDUSTIAL	35TH ST 92102	5450711700	INFORMATION NOT AVAILABLE
JNZONED/OTHER	INFORMATION NOT AVAILABLE	5450711800	INFORMATION NOT AVAILABLE
JNZONED/OTHER	INFORMATION NOT AVAILABLE	5450711900	INFORMATION NOT AVAILABLE
ACANT INDUSTIAL	3504 E ST 92102-3337	5450712000	INFORMATION NOT AVAILABLE
SENERIC COMMERCIAL OFFICE/RETAIL 1-3			
STORIES	3496 E ST 92102-3336	5450712100	INFORMATION NOT AVAILABLE
SINGLE FAMILY RESIDENCE - GENERIC	3488 E ST 92102-3336	5450712200	N/A
BODY CULTURE/MASSAGE WAREHOUSE-	3517 E ST 92102-3336	5450712200	THADS
PROCESSING/STORAGE/DISTRIBUTION	3474 E ST 92102-3336	5450712300	INFORMATION NOT AVAILABLE
WAREHOUSE- PROCESSING/STORAGE/DISTRIBUTION	3462 E ST 92102-3336	5450712400	INFORMATION NOT AVAILABLE
NAREHOUSE- PROCESSING/STORAGE/DISTRIBUTION	3454 E ST 92102-3336	5450712500	INFORMATION NOT AVAILABLE
BUSINESS-MISCELLANEO	3454 E ST 92102-3336	5450712500	K&S ASSOCIATES
BUSINESS-MISCELLANEO			MYRIAD INDUSTRIES INC
WAREHOUSE- PROCESSING/STORAGE/DISTRIBUTION	3454 E ST 92102-3336	5450712500	
ZRUCENSING/STORAGE/DISTRIBUTION	3442 E ST 92102-3336	5450712600	INFORMATION NOT AVAILABLE

CHEMICALS&FERTILIZER	3432 E ST 92102-3336	5450712700	MYRIAD INDUSTRIES INC
AUTOMOTIVE REPAIR GARAGES	E ST 92102	5450712800	INFORMATION NOT AVAILABLE
AUTOMOTIVE REPAIR GARAGES	E ST 92102	5450712900	INFORMATION NOT AVAILABLE
AUTOMOTIVE REPAIR GARAGES	3410 E ST 92102-3336	5450713000	INFORMATION NOT AVAILABLE
METAL-LIGHT MFG	3420 E ST 92102-3336	5450713000	WESTECH METAL FABRICATION INC
UNZONED/OTHER	INFORMATION NOT AVAILABLE	5450713100	INFORMATION NOT AVAILABLE
WAREHOUSE- PROCESSING/STORAGE/DISTRIBUTION GENERIC COMMERCIAL OFFICE/RETAIL 1-3	3428 PICKWICK AVE 92102-3324	5450713200	INFORMATION NOT AVAILABLE
STORIES	3407 E ST 92102-3335	5450720100	INFORMATION NOT AVAILABLE
GENERIC COMMERCIAL OFFICE/RETAIL 1-3 STORIES	3411 E ST 92102-3335	5450720200	INFORMATION NOT AVAILABLE
			WESTERN ENVIRONMENTAL SYSTEMS
HEATING&AIR CONDITIO	3411 E ST 92102-3335	5450720200	COMPANY
PLASTERING WAREHOUSE-	3411 E ST 92102-3335	5450720200	MIRSTONE PLASTERING INC
PROCESSING/STORAGE/DISTRIBUTION	3475 E ST 92102-3335	5450720400	INFORMATION NOT AVAILABLE
MISC CONTRACTOR	3475 E ST 92102-3335	5450720400	NCI
MISC CONTRACTOR	3475 E ST 92102-3335	5450720400	ZARCON INC
WAREHOUSE- PROCESSING/STORAGE/DISTRIBUTION	E ST 92102	5450720500	INFORMATION NOT AVAILABLE
WAREHOUSE- PROCESSING/STORAGE/DISTRIBUTION	E ST 92102	5450720600	INFORMATION NOT AVAILABLE
SINGLE FAMILY RESIDENCE - GENERIC	3517 E ST 92102-3337	5450720700	N/A
SINGLE FAMILY RESIDENCE - GENERIC	3515 E ST 92102-3337	5450720800	N/A
120 - DUPLEX - GENERIC	3286 ISLAND AVE 92102-4230	5451303400	N/A
2 - 4 UNITS - GENERIC	3290 ISLAND AVE 92102-4230	5451303500	N/A
SINGLE FAMILY RESIDENCE - GENERIC	3296 ISLAND AVE 92102-4230	5451303600	N/A
SINGLE FAMILY RESIDENCE - GENERIC	519 33RD ST 92102-4209	5451303700	N/A
SINGLE FAMILY RESIDENCE - GENERIC	513 33RD ST 92102-4209	5451303800	N/A
SINGLE FAMILY RESIDENCE - GENERIC	505 N 33RD ST 92102-4209	5451303900	N/A
SINGLE FAMILY RESIDENCE - GENERIC	3320 ISLAND AVE 92102-4221	5451304000	N/A
2 - 4 UNITS - GENERIC	3340 ISLAND AVE 92102-4261	5451304100	N/A
2 - 4 UNITS - GENERIC	3330 ISLAND 92102	5451304200	N/A
VACANT RESIDENTIAL - GENERIC	508 34TH ST 92102	5451304300	N/A
16 - 60 UNITS GENERIC	475 34TH ST 92102-4252	5451304400	GARDEN VIEW APTS NO 1 L P
	475 34TH ST SAN DIEGO	5451304400	GARDEN VIEW APTS NO 1 L P
UNZONED/OTHER	INFORMATION NOT AVAILABLE	5451304500	INFORMATION NOT AVAILABLE
VACANT LAND COMMERCIAL	MARKET ST 92102	5451304600	INFORMATION NOT AVAILABLE
2 - 4 UNITS - GENERIC	3319 MARKET ST 92102-3320	5451304700	N/A
SINGLE FAMILY RESIDENCE - GENERIC	3311 MARKET ST 92102-3320	5451304800	N/A
SINGLE FAMILY RESIDENCE - GENERIC	529 N 33RD ST 92102-4209	5451304900	N/A
AUTOMOTIVE REPAIR GARAGES	3275 MARKET ST 92102-3345	5451305600	INFORMATION NOT AVAILABLE
PUBLIC AGENCY	3275 MARKET ST 92102-3345	5451305600	VILLAGE OF PROMISE
MISCELLANEOUS ASSOC	3275 MARKET ST 92102-3345	5451305600	AMERICAN FRIENDS SERVICE COMMITTEE
RELIGIOUS ORGANIZATION	3295 MARKET ST 92102-3345	5451305600	CITY CHRISTIAN CENTER
AUTO REPAIR SHOP	2222 MININET 31 22102*3343	5451305600	INTERNATIONAL CONDITIONING ENTERPRISES

HEATING&AIR CONDITIO	3285 MARKET ST 92102-3345	5451305600	ENE CONTROLS DISTRIBUTION
MISC CONTRACTOR	3275 MARKET ST 92102-3345	5451305600	FLOOD MASTERS
WAREHOUSE-			
PROCESSING/STORAGE/DISTRIBUTION	675 32ND ST 92102-3301	5451306000	INFORMATION NOT AVAILABLE
RENTAL LINENS	675 N 32ND ST 92102-3301	5451306000	CINTAS CORPORATION
WAREHOUSE- PROCESSING/STORAGE/DISTRIBUTION	722 33RD ST 92102-3338	5451306300	INFORMATION NOT AVAILABLE
MISCELLANEOUS ASSOC	722 33RD ST 92102-3338	5451306300	HOUSE OF METAMORPHOSIS INC
WAREHOUSE-			
PROCESSING/STORAGE/DISTRIBUTION	3280 MARKET ST 92102-3334	5451306500	INFORMATION NOT AVAILABLE
PLUMBING WHOLESALE&D	3280 MARKET ST 92102-3334	5451306500	FERGUSON ENTERPRISES INC
SINGLE FAMILY RESIDENCE - GENERIC	3280 ISLAND AVE 92102-4230	5451306600	INFORMATION NOT AVAILABLE
SINGLE FAMILY RESIDENCE - GENERIC	3284 ISLAND AVE 92102-4230	5451306700	INFORMATION NOT AVAILABLE
UNZONED/OTHER	INFORMATION NOT AVAILABLE	5451512700	INFORMATION NOT AVAILABLE
VACANT LAND COMMERCIAL	MARKET ST 92102	5451513300	INFORMATION NOT AVAILABLE
WAREHOUSE- PROCESSING/STORAGE/DISTRIBUTION	3380 MARKET ST 92102-3321	5451513800	INFORMATION NOT AVAILABLE
BUSINESS-MISCELLANEO	3380 MARKET ST 92102-3321	5451513800	PADRE JANITORIAL SUPPLIES INC
WAREHOUSE-			
PROCESSING/STORAGE/DISTRIBUTION	3330 MARKET ST 92102-3321	5451513900	INFORMATION NOT AVAILABLE
VISC PROFESSIONAL	3350 MARKET ST 92102-3321	5451513900	PACIFIC PULMONARY SERVICES
MISC SCHOOL	3350 MARKET ST 92102-3321	5451513900	CAREER COLLEGE OF SAN DIEGO INC
MISC & TECHNICAL LAB	3330 MARKET ST 92102-3321	5451513900	SECTRAN ARMORED TRUCK SERVICES
JNZONED/OTHER	735 33RD ST 92102-3341	5451560100	INFORMATION NOT AVAILABLE
MISC CONTRACTOR	663 33RD ST 92102-3341	5451560100	CRYSTAL PACIFIC WINDOW&DOOR SYSTEMS
SILK SCREENING	722 S 33RD ST 92102-3341	5451560100	REID&CLARK SILK SCREEN
L-WAY PAGING EQUIP	663 33RD ST 92102-3341	5451560100	CALIFORNIA CYCLEWORKS INC



THE CITY OF SAN DIEGO

Date of Notice: October 8, 2014 NOTICE OF RIGHT TO APPEAL ENVIRONMENTAL DETERMINATION DEVELOPMENT SERVICES DEPARTMENT

SAP No. 24004647

PROJECT NAME/NUMBER: 3385 Sunrise Street MMCC/368337 COMMUNITY PLAN AREA: Southeastern San Diego Community Plan COUNCIL DISTRICT: 8 LOCATION: The project is located at 3385 Sunrise Street, San Diego, CA 92102.

PROJECT DESCRIPTION: The proposed project is a request for a Conditional Use Permit (CUP) for a Medical Marijuana Consumer Cooperative (MMCC). The facility is proposing to operate within an existing 4,412-square-foot building located at 3385 Sunrise Street. The 0.16-acre site is located within the Southeastern San Diego Plan Area, I-1 Zone in the Southeastern San Diego Planned District, Airport Influence Area for San Diego International Airport, the Part 77 Noticing Area, the Airport Approach Overlay Zone, and the Transit Area Overlay Zone.

ENTITY CONSIDERING PROJECT APPROVAL: City of San Diego Designated Staff

ENVIRONMENTAL DETERMINATION: CEQA Exemption 15303 (New Construction or Conversion of Small Structures)

ENTITY MAKING ENVIRONMENTAL DETERMINATION: City of San Diego

STATEMENT SUPPORTING REASON FOR ENVIRONMENTAL DETERMINATION: The City of San Diego conducted an environmental review that determined the project would not have the potential for causing a significant effect on the environment. The project meets the criteria set forth in CEQA Section 15303 which allows for the conversion of existing small structures from one use to another where only minor modifications are made in the exterior of the structure. The exceptions listed in CEQA Section 15300.2 would not apply.

DEVELOPMENT	PROJECT	MANAGER:
MAILING ADDR	ESS:	

Edith Gutierrez 1222 First Avenue, MS 501 San Diego, CA 92101 (619) 446-5147

PHONE NUMBER:

On October 8, 2014, the City of San Diego made the above-referenced environmental determination pursuant to the California Environmental Quality Act (CEQA). This determination is appealable to

the City Council. If you have any questions about this determination, contact the City Development Project Manager listed above.

Applications to appeal CEQA determination made by staff (including the City Manager) to the City Council must be filed in the office of the City Clerk within 10 business days from the date of the posting of this Notice (October 22, 2014). The appeal application can be obtained from the City Clerk, 202 'C' Street, Second Floor, San Diego, CA 92101.

This information will be made available in alternative formats upon request.

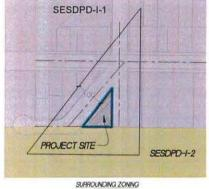
MEDICAL MARIJUANA CONSUMER COOPERATIVE (MMCC) 3385 SUNRISE STREET SAN DIEGO, CA 92102 **CONDITIONAL USE PERMIT #** SITE DEVELOPMENT PERMIT

LEGEND: FRISTAR FIRE WEIGHT ENSTING BUS STOP+ PROJECT SITE 1º

-0-

1

KEY MAP (600' RADIUS) * THERE ARE NO BUS STOPS MDAN THE VICINITY OF THE N.7.5



1" - 100

H \1200\1238.00 - MEDBOX\ENGNEERING\PLANS\WPHOVEMENT\3385 SUMMEE STMEET\1238.00 SUMMEE CUP - SHEET LONG 3/16/2015 4:22.10 PM

PROJECT SUMAMRY

I SUMMARY OF REQUEST CONDITIONAL USE PERMIT TO ALLOW FOR THE USE OF A MEDICAL MARIJUANA CONSIDER COOPERATIVE THAT MAL UNLIFE THE EXISTING BUILDING ING EXTERIOR MIGHTCATIONS ARE PROPOSED.

2 PROJECT TEAM

LABBAR IT PLANNING AND ENGINEERING MILLIAM JENKINS ARCHITECTURE 619-500-6393

J LEGAL DESCRIPTION

Instants of 1012 P 22.23 and 24 m galaxy 6 of minimum control control of the distribution of the distr distribution of the distribution of the

4. OWNER

DED SAW J & SUSAN L 1385 SUMRISE ST SAN DEGD CA 92102

3 APPLICANT

ALTERNATIVE HEALTH COOPERATIVE, INC. 8439 MEST SUNSET BOULEWARD HEST HOLLYWOOD, CA 90069

6. OCCUPANCY CLASSIFICATION: M. B. S-1

7. TYPE OF CONSTRUCTION: N/A

8 ZONING CLASSIFICATIONS SESDID-1-1, SAN DIEGO INT'L ARPORT INFLUENCE REVIEW AREA 1

9 SITE AREA

TOTAL SITE AREA: 169 ACRES 7,361 S.F. FLOOR AREA: 4,412 ST

TO EXISTING USAGE INDUSTRIAL SUBCATEGORY: STORE (R & T AUTO SALES)

11 PROPOSED USAGE INDUSTRIAL SEPARATELY REGULATED COMMERCIAL SERVICE USE MEDICAL MARIAJANA CONSUMER COOPERATIVE

12 YEAR CONSTRUCTED: 1959

13. GEOLOGIC HAZARD CATEGORY: 52. OTHER TERRAIN, OTHER LEVEL AREAS, GENTLY SCOPING TO STEEP TERRAIN, TAVORABLE GEOLOGIC STRUCTURE, LOW RISK

14 LANDSCAPE AREA SOLARE FOOTAGE (CAISTING) APPROXIMATELY 708 7 SF

15 PARKING REDURED: 0, PER 142 0540/SEVEN EXISTING ON-STREET PARKING SPACES AVAILABLE ALONG FRONTAGE ON SUMPLIES STREET APPLICANT TO STRPE T ACCESSBLE SPACE FROM THE SEVEN EXISTING SPACES.

16 ALL PATHS DEEMED TO BE ACCESSIBLE SHALL COMPLY WITH TITLE 24 AND APPLICABLE ADA ACCESS CODES

NOTES

1 MULTING WOMPTER STORS SHOWD NOT PROJECT AND/A THE ROOTINE AND THIT STANDING STORS SHOWD RE NO WORF THAN THE FETT IN HEROTINE 2 CONSULTATIONS BY MEDICAL PROFESSIONALS SHALL NOT BE A PERMITTED ACCESSORY USE AT THE MEDICAL MARIAJANA CONSUMER COOPERATIVE

I URITING SHALL BE PROVOED TO ULUMINATE. THE INTERIOR OF THE MEDICAL MARIJAMA CONSUMER COOPERATINE, FACADE, AND THE MANUBARE SUPRIAMING MELA, INCLUDING MAY AUCISSIENT USES PARANCE COTS, AND AGADAMIG SOBEMALKS. URITING SHALL BE HOODED OR OPENIED SO AS TO BUTCH COLI TANK FROM ADJURCH THOUGHT AS

4 SCUNTY SHAL BE PROMOD AT THE MIDICAL MANULAMA CONSUMER CODERVITUE MACH SHALL INCLUDE OPERATE CAMERA, ALAMIS, AND A SCUNTY CAMED. THE SCUNTY CAME SHALL BE LICENSED BY THE STATE OF CAREDNNIA AND BE PRESENT ON THE PREMISE STANDER IN SCUNTY CAMED STADLE ONLY THE CAVARED AN EXTINCT SEATER OF DEPONDING SCUNTY TO THE FLOATING, TARET ON AN MODERVILL BASS. 5 SIDES SHILL BE POSTED ON THE DUTSUE OF THE MEDICAL MARIDIANA CONSUMER COOPERATIVE AND SHALL ONLY CONTAIN THE NAME OF THE RECEIVES LIMITED TO THE SCORES.

6 THE NAME AND EMEMBERCY CONTACT PHONE NUMBER OF AN SPERATOR OR MANAGER SHALL BE FOSTED IN A LOCATION VSIDIE TROM THE DUISDE OF THE MEDICAL MARILIANIA CONSIDER CODIENTIATIVE IN CHARACTER SZE AT LEAST TWO INCHES IN HEIGHT.

7. THE USE OF WHRDING WARNING WARNING ALLOW ACCESS TO MEDICAL WARNAMA EXCEPT BY A RESPONSIBLE PERSON, AS DETINED IN SAN DEGO WARNINGAL CODE SECTION 42 1522, IS PROVIDED. TON PURPOSES OF THIS SECTION, A VENDING MACHINE IS ANY DEVICE WHICH ALLOWS ACCESS TO WEDICAL WARNAMA WHICH A HANNING REMULTION FOR MULTICAL WARNAMA EXCEPTION.

Prepared By: Nome: LATINE ST PLANNING & ENGREERING Revision Revision 13: ACCIVESS 9968 MIRERI STREET IND FLOOR Revision 12: SAN DEDU. CA 92131 Revelop 1 no #: (858) /51-0633 Revision Fox # (658) 751-0634 Revision Revision Project Address J385 SUNRISE STREET Revision Revision SAN DEGO, CA 92102 Revision Revision MARCH 16, 2015 Revision 3 Project Name: Revision 2: SPIENSER 12. 2014 MMCC Revision AUGUST 11, 2014 3385 SUNRISE STREET Original Destas ARE 24, 2014 1 Speet CONDITIONAL USE PERMIT

DEP#

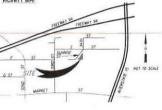


PREPARED IN THE OFFICE OF:

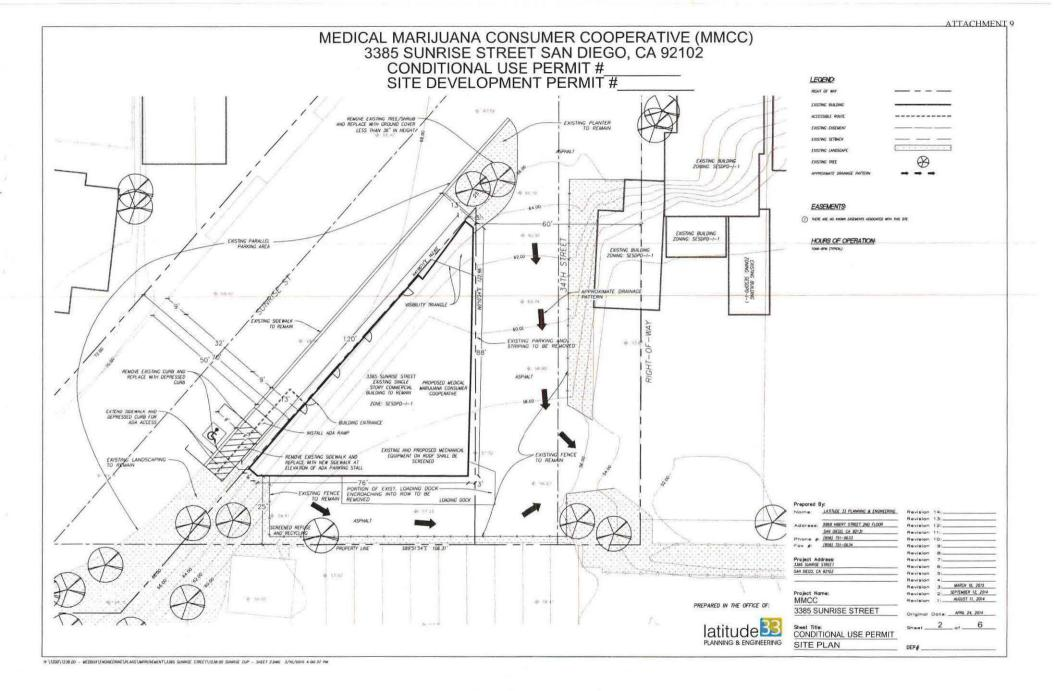


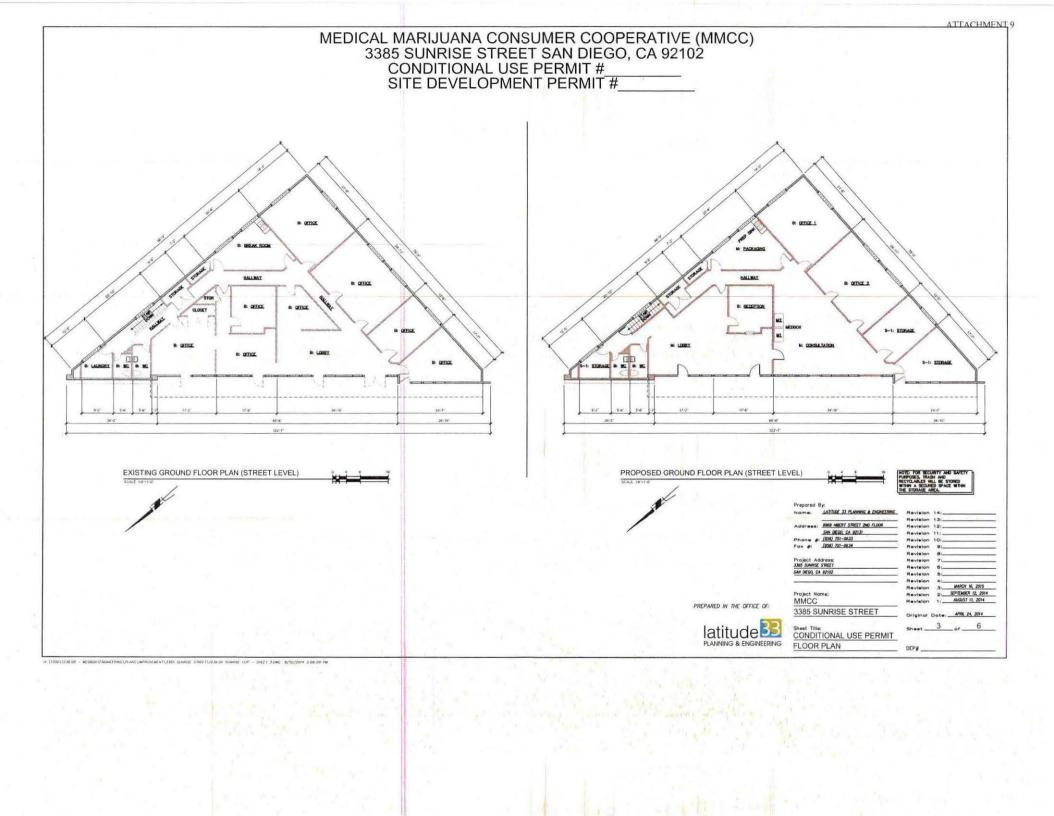
SHEET INDEX CONTR PAGE NOTES & DETALS STE PLAN ARDITECTURAL FLOOR PLANS ARCHITECTURAL ROOF PLANS 1.0 2.0 3.0 4.0

VICINITY MAP



COVER SHEET





MEDICAL MARIJUANA CONSUMER COOPERATIVE (MMCC) 3385 SUNRISE STREET SAN DIEGO, CA 92102 CONDITIONAL USE PERMIT #_____ SITE DEVELOPMENT PERMIT #_____




PROPOSED ELEVATION

IN 1120011238.00 - MCDECK (FROMETRING OF ANS UMPROVEMENTS STREET 1238.00 SUMPLIESE COP - SHEET 4 DWG 1276/2015 3-23-22 PM

Prepared By					
	ADDUCE JJ PLANNING & ENGINEERING	Revision	14		
		Revision	13		
Address: 1	1968 HIBERT STREET IND TLOOR	Revision	12:_		
1	SAN DEDG, CA 92731	Revision	11 -		
Phone # 1	858) 751-0633	Revision	10:-		
For # 1	858) 751-0634	Revision	ų		
		Revision	8		_
Project Add		Revision	?:_		_
3385 SUWRISE S		Revision	·0		_
SAN DEGO, CA S	2002	Revision	5-		
		Revision	41_	MARCH	10 3010
		Revision	3-		R 12 2014
Project Nam	e:	Revision	2:_	AUGUST	
MMCC		Revision		1000033	11. 2004
3385 SU	NRISE STREET	Original	Dote:	APRE 2	4, 2014
	ONAL USE PERMIT	Sheet _	4	ut	6
PROPOS	ED ELEVATION	DEP#			_

PREPARED IN THE OFFICE OF

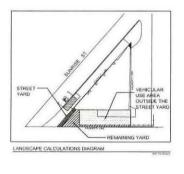
Iatitude



S \PROJECTS\COMMERCIAL PROJECTS\SUMMISE MMCC\SCHaDD\NLA-SUM-MMC-L-1.0 LDP.DWG 3/16/2015 1:24:15 PM

MEDICAL MARIJUANA CONSUMER COOPERATIVE (MMCC) 3385 SUNRISE STREET SAN DIEGO, CA 92102 **CONDITIONAL USE PERMIT #** SITE DEVELOPMENT PERMIT

		Second Services initian US-501 ago CA 82101-31 46-5000	54	La	Industria	e Calcula I Developme merclai Dev	nt in RM	and C Zo
Provide the foll required by the	Landscapy	nation on the Lars Registrons, Chap	anapa Plen ar 14 Artoi	a The Land 2 Division	scepe Calcus 4 of the Lanc	tions determine t Development Coo	tin şimili iyi İv	was and pe
Desine of the		cial Developmen						
		Arna Harpmad 11-4			1	Arest Philaded	Eniste	Athin Provide
Toker Arma	22%	au. 8 + 25%-	58	aq R	104	sig H.	10	
	Period	Palenta Plana and 15	42 04643			a Frendest - To be Contry Index 2019	kacena	ania Provide
Total Area	229		32	points	80	pointe	40	parts
in the second	Plani Pur	ta Required (147.0	Anders 2.1	120-20	Plant P	tons Provided	Example	wa Perik
Tota Avan		80. R X 0 05+		points		points	-	painte
Note: All requir consist: of his ou	AND .	nd pianong anaan s thardwid with parent Anaa Pilingamod (14	i, excluding (le the Vehicu De malinium	ania reguined	(VLA) subsyst for for treas, (142,04 Area Provided	35(0)(1)	elations may
Tokat Area	2.566	40 % x 30%+	626	44 B	86r	44. A.	e .	49. Å.
-	Pacif	urta, Respond (14)	(Acted)	-	Plot	sade Provident	Sisters P	term Paosale
Total Area	2.566		105	porte	162	positie	67	porm
			_					



	Ty of Ean Diago Invelopment Services 222 Feat Ava. MS-501 an Diago, CA 82101-4154 519, 448-500	Lands	ons Workshe Use Areas (VU	
required by the Lands One free (nimetarit 5 8 ft, proves trunk theig	milamatum of the Landecepp cape Heysletons, Chapter 14, 4-Indh Dox 826) is required re that required within 15 ft of as mEA (16, 000 af) (142,0406 - 1	Article 2. Drusion (net 30 ft. of each p (cf. packing state.)	of the Land Development Ci	204
Panting Area Requin	c), provide 40 kg, % per tree (v Plant Postor Required.	with no dimension a	Part Points Providez	Erras Ports Provide
THE YOA 1.62	Ng 8, 1036 - 82	iom	220 ports	162 parts
	Required Planting Area	assessing a	Parring Area Provided	Excess Area Provided
VUA miside Seleel Yard	siş fi, x 0.05 =	***	44. N.	
VLA culside Birael Yarg	84. R. + 0.03 +	#C.R.	54.K.	ec. 11
122	Hequinad Plant Pointe	XETUNITA IN	Plant Palinta Preivided	Points Provided with Town (at least had
VLA maide Svael Yard	49 R × 0.05+	şenış	points	points
VUA OUMON Struel Yord	100 A + 0.03 +	ponte	perite	powa
TEMPORARY VEA	TULAH USE AREA (142 0409)	8		
Second shares and store	Received Placency Area		Planting Area Provided	
Length of Public Regis-of-Way adjacent to VUA	h x3A =	-		
Flact is th avergine Shrubs must acres	e behaser Public Right of Via histradi. • a minimum height of 32° with MLANTERC ANEA. AND FOR	vin 2 years of natel		neuro por los area
Farry of the required	ente di Landscope Regulationa die fequitamente are baing me	Sectors 142,3408	24	gect, provide a written

mona

JAMES NERI REG. EXPIRES 8-30-2015

RLA 3327

GENERAL NOTES:

1. THE LANDSCAPE PLAN IS FOR GENERAL SITE REFERENCE ONLY. REFER TO 1. THE JOINS OF PLAN IS THE GRANN SHE REFERENCE ONLY, REPERT OTHER CONSTRUCTION DOCUMENTS FOR COMPLETE SCOPE OF WORK, 2. BEFORE COMMENCING ANY SITE EXCAVITION VERIFY LOCATIONS OF ALL UNES. FLAG OR OTHERWISE MARK ALL LOCATIONS AND INDICATE UTILITY

LINES FLAG OR OTHERWISE MARK ALL LOCATIONE AND INDICATE UTUITY THE. INTER IN

SPOLI MORRALLY ATTAINA MUNICE HEIGHT AND SPIREJO KA LEAST 15 EF, ERRORSEL JANGGARMIG, SHALL, NOT CONFLICT, MITH, STETTING UTLITES, E, RERORSEL JANGGARMIG, SHALL, NOT CONFLICT, MITH, REPORSEL DANDSCHWIG, E, RERE ROTS AMBRIES SHALL BE NICH, ALLEL WINKER THESE ARE PLACED MITHIN'S REET OF PURILIE. MINNER, SHALL, REWINKE THESE ARE PLACED MITHIN'S REET OF PURILIE. MINNERS, SHALL BE NICH, MINNERS, CURBS, GR STREET PRAVELENT TO DUSTING THESE. THE NOOT BANKERS HILL NOT WARP ANOUND INTERET PARAMELERS, SHALL BE NICH NOOT BANKERS HILL NOT WARP ANOUND INTERET PARAMELERS, SHALL BE NICH NOOT BANKERS HILL NOT WARP ANOUND INTERET PARAMELERS SHALL BE MINNER OVER A REAL MIT OF MARP INTERET PARAMELERS SHALL BE MINNER ON A REAL MITH, SAND MITHER, MAN INTERESTING, SHALL BE MINIFOLOGY ARKAS SHALL BE MINITANCE PERIOD. THE LUNDSCHPAR CROSS SHALL BE MINIFOLMED REAL OF DEGING THE CONSTITUTION SHALL BE MINIFOLMED REAL OF DEGING THE ONLY INTERED ON THE DUSTING THERE OF DEGING SHALL BE RESPONSIBLE FOR THE MINIFOLME OF ALL LINGSCORPER MINIFOLMS IN THE REGIST OF WAR CONSISTENT WITH'E CITY OF SAND BEGG.

THE MAINTENANCE OF ALL UNDSCAPE IMPROVEMENTS IN THE RIGHT OF WAY CONSISTEMT WITH THE CITY OF SAVID REGIO. 11. ALL UNDSCAPE AND RINGGTON ISHALL CONCIDENT OT HE RIGHT OF SAVI DECOSIS LOD DECIDIENT I MAINLE, UNDSCAPE STANDARD, AND ALL DECOSIS LOD DECIDIENT I MAINLE, UNDSCAPE STANDARD, AND ALL TIZ ALL REQUIRED LANDSCAPE SHALL BE WAITNEED IN A DISSAES. WEED AND LITTER PRES CONCIDENT AT ALL TIRES SERVER FINANCIOS OF TOPPING: OF TREES IS NOT PERMITTED UND LESS SPECIFICALLY NOTED IN THIS PERMIT. 13. F ANY REQUIRED LANDSCAPE FLATURES IS EVER FINANCIO ON REPUZED HARDSCAPE. LANDSCAPE FLATURES, SEVER FINANCIO AND REPUZED HARDSCAPE. LANDSCAPE FLATURES, DECIDIENT AND THE NER PERMIT. 13. F ANY REQUIRED LANDSCAPE FLATURES, DECIDIE NOTED IN THIS PERMIT. 13. F ANY REQUIRES LANDSCAPE FLATURES, DECIDIE NOTED DAVID DEVICITION OR CONSTRUCTION, IT SMULL BE ENANCED ON REPUZED DAVID DEVICITION OR CONSTRUCTION, IT SMULL BE ENANCED DAVID OF DAVIDES DE DEVICE THE MAINTED DAVID DAVID DE DAVID DE DISTRUED DE PENDER DAVID DAVID DE DAVID DAVID DE DE DEVICE PENDER DE DAVID DAVID DAVID DAVID DAVID DAVID DAVID DAVID DAVID DAVID DAVID DAVID DAVID DE DAVID DAVID DAVID DAVID DAVID DAVID DAVID DAVID DE DAVID DAVID DAVID DAVID DAVID DAVID DAVID DAVID DE DAVID DAVID DAVID DAVID DAVID DAVID DAVID DAVID DE DAVID DE DAVID DAVID DAVID DAVID DAVID DAVID DAVID DAVID DE DAVID DAVID DAVID DAVID DAVID DAVID DAVID DAVID DAVID DE DAVID DAVID DAVID DAVID DAVID DA

PREPARED IN THE OFFICE OF:

16 MARCH 2015

DATE

N LA

Prepared By: LATITUDE 33 PLANNING & ENGINEERING Name Revision 14 Revision 13:-Address: 5355 MRA SORRENTO DRIVE STE 650 Revision 12:_ SAN DECO, CA 92122 Revision 11; Phone #: (856) 751-0533 Revision 10:. Fox #: (858) 751-0634 Revision 9: Revision Project Address: 3380 SUMPSE STREET SAN DECO, CA 92102 Revision . 7 Revision Radalon -Revision 41_ MARCH 16, 2015 Revision 3:... 2: SEPTEMBER 12, 2014 Project Name: MMCC Revision Revision 11-AUGUST 11, 2014 3385 SUNRISE STREET Original Date: APRIL 24, 2014 6 Sheet Title: LANDSCAPE CALCULATIONS of Sheet & NOTES DEP

S. (PROJECTS) COMMERCIAL PROJECTS SUNRISE MACC SCHOOD VILA-SUN-MAC-L-LD LDP.DWG 3/16/2015 1:24:15 PM

City of San Diego Development Services 1222 First Ave., MS-302 San Diego, CA 92101		Community Planning Committe Distribution Form Part			
Project Name:		Proje	ct Number:	Distribution Date:	
3385 Sunrise Street MMCC			368337	2/10/2015	
Project Scope/Location: 3385 Sunrise Street, Medical Marijuana Consumer Cooper Project No. 368337; 4,412SF; Application for Conditional L commercial. NORA was appealed on Oct.15, 2014. Howev	Jse Permit (CU	P) exi	isting building in	est, Stockton Neighborhood, an I-1 zone use will be	
Applicant Name:			Applicant	Phone Number:	
Medbox				[n	
Project Manager: Pl Edith Gutierrez	hone Number: 446-5147		Fax Number: 619) 446-5245	E-mail Address: egutierrez@sandiego.gov	
Vote to Approve	Members Members		Members No Members No	Members Abstain Members Abstain	
With Conditions Listed Below Vote to Approve With Non-Binding Recommendations Listed Below	7 Members	Yes	2 Members No	0 Members Abstain	
Vote to Deny	Members	Yes	Members No	Members Abstain	
No Action (Please specify, e.g., Need further inform quorum, etc.) CONDITIONS: see statement attached.	aation, Split vo	ote, La	ack of	Continued	
NAME: Maria Riveroll, EA		TITLE: Chair			
SIGNATURE: Martagerold		DATE: 2/10/15			
Attach Additional Pages If Necessary.	Please return Project Mana City of San D Development 1222 First Av San Diego, C	igeme iego Servio enue,	nt Division ces Department MS 302		
Printed on recycled paper. Visit our we Upon request, this information is availab					

Dev 1222 San	of San Diego elopment Services ? First Ave., MS-302 Diego, CA 92101) 446-5000	Own	ership Disclosure Statement
Neighborhood Develop	nent Permit Site Development	requested: ┌ Neighborhood Use Permit Permit ┌ Planned Development Permit Jap Walver ┌ Land Use Plan Amendmer	X Conditional Use Permit
Project Title 3385 Sunrise St - MM	CC-CUP		Project No. For City Use Only
Project Address:	185 SUNNISE	, SAN DIEGO, Ct	. 92102
By signing the Ownership Dis above, will be filed with the below the owner(s) and tena who have an interest in the p individuals who own the prop from the Assistant Executive Development Agreement (DI	City of San Diego on the subject pro int(s) (if applicable) of the above refi roperty, recorded or otherwise, and s berty). A signature is required of at I Director of the San Diego Redevelo DA) has been approved / executed	nowledge that an application for a permit, r pperty, with the intent to record an encumi erenced property. The list must include th state the type of property interest (e.g., ten east one of the property owners. Attach pment Agency shall be required for all pro by the City Council. Note: The applicant	brance against the property. Please list the names and addresses of all persons ants who will benefit from the permit, all additional pages if needed. A signatura ject parcels for which a Disposition and is responsible for notifying the Project
	t thirty days prior to any public hear letay in the hearing process. ed Yes X No or print):	Name of Individual (type or SUSAN)	rovide accurate and current ownership $p_{\rm int}$
City/State/Zip: SAN	SUNRISE ST DIEGO, CA. 9210	22- City/State/Zip:	Enne
Phone No: Signature : Name of Individual (type	l'ai	SSS-1955 Signature Name of Individual (type or	Fax No:
Owner Tenant/Le		Owner Tenant/Less	
Street Address:	1	Street Address:	
City/State/Zip:		City/State/Zip:	
Phone No:	Fax No:	Phone No:	Fax No:
Signature :	Date:	Signature :	Date:

Printed on recycled paper. Visit our web site at www.sandiego.gov/development-services. Upon request, this information is available in alternative formats for persons with disabilities.



SDPD CPTED REVIEW OF SUNRISE STREET MMCC

Date:Sept. 10, 2014To:Anna Colamussi-Yentile, Latitude 33 Planning & EngineeringReviewer:Ted Parker, SDPD Neighborhood Policing Resource TeamCopies to:Edith Gutierrez, San Diego Development Services Department
Susan De La Pena, SDPD Central Division Community Relations Officer (CRO)
Reynaldo Pisano, Southeastern San Diego Planning Group (SSDPG)
Maria Riveroll, SSDPG

I have a few advisory suggestions for Crime Prevention for Environmental Design (CPTED) for your Medical Marijuana Consumer Cooperative (MMCC). Feel free to call me at (858) 523-7049 if you want to discuss these suggestions further – but first some area crime data.

AREA CRIME DATA

During the year from Sept. 5, 2013 to Sept. 5, 2014 the crimes reported to the SDPD with valid addresses within a 1000-ft radius of 3385 Sunrise St., the address of this project, constituted 12 crime cases involving persons and property, including some with domestic violence. The following numbers of cases are defined by the most serious crime that occurred.

- 5 cases involving persons: 3 aggravated and 2 simple assaults
- 6 cases involving property: 3 commercial burglaries, 1 malicious mischief/vandalism, 1 theft other than of or from vehicles, and 1 vehicle theft
- 1 case involving less serious crimes

Even though these numbers are relatively small, it is nonetheless prudent to include crime prevention measures in the design of this project because of the product involved.

SUGGESTIONS

Alarms

San Diego Municipal Code (SDMC) Sec. 141.0614(d) requires alarms but does not say what kind. Both burglary and robbery alarms should be installed. The latter is a silent panic button that an employee would push in the event of a holdup. It would signal the alarm company to call **911** and not call back to confirm the alarm. The former should include sensors on all doors and other entry points, including any that might be on the roof. Also install sensors on the walls that would detect any attempts to drill through them, and on the ceilings to detect any attempts to drill through the roof. (Note that the parapet shields anyone on the roof from being seen from the street.) These alarms should have batteries for backup power.

Secure Utilities

Because lights and security systems work on electric power it is important that measures be taken to prevent its disruption and provide a source of backup power in the event of a power failure. Exterior circuit breakers should be installed in sturdy metal boxes that are locked with hidden-shackle or shielded padlocks. The telephone line that sends the alarm signal to the alarm company should be hardened so it cannot be cut or if it is cut, the system would generate an alarm at the alarm company. If the telephone line is in a box on the outside of the building, the box should be metal and locked with a hidden-shackle or shielded padlock. Alternatively, the alarm system should have a wireless backup that would send the alarm if the telephone wire is cut.

Cameras

SDMC Sec. 141.0614(d) requires cameras but does not say what kind or where they should be installed. Cameras can be wired or wireless. They can record continually, when motion is detected, at specified times, or on an alarm. After a crime occurs the imagery can be reviewed for usable evidence. Any camera system that is installed should be designed to provide high-quality, digital imagery of suspicious persons and activities for use by the SDPD in investigating crimes. They should cover all building entrances, the transaction areas, marijuana storage rooms, and the parking spaces around the building. Their records should be kept for at least 30 days in a secure container.

The existence of cameras helps to deter crime but not to stop a crime in progress. However, if imagery is transmitted to the alarm company over a secure, password-protected Internet link, and personnel with monitors there can see a crime in progress, they can call **911** to report it and tell the dispatcher what is going on. This will lead to a higher call priority and a faster response than would occur for an unverified burglar alarm call. Officers might even arrive in time to catch the perpetrators.

These cameras should also be capable of providing real-time streaming video to the SDPD. This will enable officers arriving at the scene to make better, more-informed tactical decisions and determine whether additional officers and emergency services are required. In this program, called Operation Secure San Diego, the SDPD would like permission to access your cameras as a part of its public safety and crime fighting activities. You can contact the CRO in the SDPD's Central Division at (619) 744-9514 about partnering with the SDPD in this program.

Because cameras are susceptible to damage by criminals attempting to hide their actions, measures should be taken to make the camera systems less vulnerable. Here are some possibilities.

- Mount cameras on high sturdy poles.
- Use vandal-resistant cameras.
- Use armored conduits for electrical cables.
- Install cameras where they are within the field of view of at least one other camera.
- Include measures to detect lens blockage and other tampering.

Signs regarding cameras should be posted to deter criminal activities. If the cameras aren't monitored all the time, as they probably won't be for a MMCC, words like SECURITY, PROTECTED, or MONITORING should not be used. They can give people a false sense of security by expecting timely help if they are threatened or attacked, or that they and their property are somehow being protected by the cameras. And if a person is attacked and not protected, he or she might file a lawsuit against the property owner.

Lighting

The front of the building and the parking lot in the back should be well-lighted from sunset to sunrise.

Landscaping

The rendering of the front of the building shows 11 little trees in rectangular wood planter boxes and 3 flowering plants in three round wood boxes. The boxes with the trees should be removed because they provide places for people to sit and loiter, and they block the windows. Police officers should have a clear and unobstructed view of the interior of the MMCC from the street. Better landscaping would have low bushes planted at the sidewalk level.

Doors

These should be made of steel and have steel frames and single-cylinder deadbolts that are separate from any pushor press-bar locks. Any windows in the doors should be made of a burglar-resistant as suggested below. The deadbolts should have a throw of at least one inch, be key-operated on the outside, and have a thumb turn on the inside. They can only be used when the store is unoccupied because California Fire Code Sec. 1008.1.9 states that egress doors shall be readily openable from the egress side without the use of a key or special knowledge or effort. The thumb turn is deemed to require special knowledge. It also requires twisting of the wrist to open the door, which makes it prohibited in the California Building Code. When a deadbolt is installed a sign must be posted on or adjacent to the door saying THIS DOOR TO REMAIN UNLOCKED WHEN BUILDING IS OCCUPIED per California Fire Code Sec. 1008.1.9.3.

Deadbolts should also be used on interior doors to offices and storage rooms, especially the ones where marijuana is located.

Windows

Windows should be made of a burglar-resistant material that meets Underwriters Laboratories (UL) 972 standards. These materials look like safety glass but will not shatter easily, even after repeated blows. The following materials can be used:

- Laminated glass is made with a vinyl or plastic inter-layer sandwiched between two layers of glass. This type of glass adds additional strength to your windows. To gain entry a burglar would have to strike the glass repeatedly in the same spot in order to make a small opening. Most burglars are reluctant to create this type of noise for fear of being detected.
- *Tempered glass* is made by placing a piece of regular glass in an oven, bringing it almost to the melting point, and then chilling it rapidly. This causes a skin to form around the glass. Fully tempered glass is four to five times stronger than regular glass.
- *Wired glass* adds the benefit of a visible deterrent. Extra effort will be needed to break the glass and then cut through the wire located within the glass in order to gain entry.
- *Plastic acrylics* are more than ten times stronger than glass of the same thickness and are commonly called Plexiglas.
- *Polycarbonate* sheets are superior to acrylics and are advertised as 250 times more impact resistant than safety glass, and 20 more times than other transparent plastic.

Glass with a security film attached to the inside can also be burglar-resistant. It requires repeated blows to break through, which take time and make noise. A burglar faced with this task might give up and go away or look for another way or place to break in.

Lobby Security

In addition to burglar-resistant doors and windows, the lobby can be secured with an interior folding security gate or a roll-down security shutter. And bollards can be installed in front of the building to prevent a vehicle from driving in.

Employee Protection

Where the threat of armed robbery is serious, install a bullet-resistant glass, plastic, or laminate shield with a sliding transaction window at the front counter to protect employees. And arm the security guard.

Dealing with Graffiti Vandalism

Graffiti-resistant paint or an anti-graffiti coating should be used on the sides of the building and any other surfaces that could be vandalized. The San Diego Park and Recreation Dept. specifies the use of anti-graffiti materials manufactured by Monopole Inc. on its facilities. Four coats are applied. The first is Aquaseal ME12 (Item 5200). The second is Permashield Base (Item 6100). The third and fourth are Permashield Premium (Item 5600 for matte finish or Item 5650 for gloss finish). Additional protection can be obtained by planting vines, bushes, etc. along walls and the sides of the buildings. They cover areas that might otherwise be vandalized.

Also, various protective films can be installed on the outside of windows to prevent window damage from graffiti, knife gouging or scratching, and acid etching.

Refuse and Recycling Dumpster Enclosure

The enclosure should be locked except when the dumpsters in it are being filled or emptied. It should have a sign stating that unauthorized collection of refuse or recyclable material is prohibited per SDMC Sec. 66.0402.

The dumpsters in the enclosure should have bars over their lids that can be padlocked to prevent the lids from being opened except by the trash removal company. The lids would have an opening through which material can be put in but not taken out. This is to prevent scavenging.

Other Signs

NO LOITERING signs on private property should cite Cal. Penal Code (PC) Sec. 647(h). In this subdivision "loiter" means to delay or linger without a lawful purpose for being on the property and for the purpose of committing a crime as opportunity may be discovered.

NO TRESPASSING signs on privately operated business premises should cite SDMC Sec. 52.80.01.

Signs at the entrances should include the following:

- CAMERAS ARE ON THE PREMISES or CAMERA SURVEILLANCE IN PROGRESS
- Remove hats and sunglasses before entering. This will make people more recognizable in camera imagery.
- Minimal cash on hand

There should also be height markers inside the doors.

PREMISES LIABILITY

In general, property owners have a duty to provide protection from foreseeable crimes by third parties. The appropriate test for determining foreseeability is prior similar incidents. The scope of this duty is determined in part by balancing the foreseeability of the harm against the burden of the duty to be imposed. A high degree of foreseeability may be required where the burden is high, e.g., in hiring of security guards or monitoring cameras. However, a lesser degree of foreseeability may be required when there are strong policy reasons for preventing the harm or when the harm can be prevented by simple means such as good lighting, adequate maintenance of locks and other security systems, warning signs, etc. that would provide a first line of defense.

Property owners can keep track of crime near their property in two ways. They can go to **www.crimemapping.com/subscriptions/subscribe.aspx** to sign up to receive automatic e-mail alerts of crime cases within a specified distance/radius of address of their property. And they can go to **www.crimemapping.com** for information about crime cases in the past 180 days. In the latter they would first select California and San Diego Police. Then select crime-case types, a date range, and enter an address. Then click on Search to get a map and select a search radius. A report that lists all the mapped crime cases can also be generated.

CAVEATS ON CPTED

CPTED measures employ three elements -- people, devices, and design features -- to deter crimes of opportunity by making it more difficult for an offender to commit a crime and escape without being stopped or detected. Although devices and design features are important, the human element is the critical one. People in the environment must:

- Take advantage of the visibility provided to observe and question intruders.
- · Report suspicious behavior and criminal activities.
- Use the access control measures provided to keep intruders out.
- Use security measures to protect themselves and their property.
- Exercise control over their environment.