

THE CITY OF SAN DIEGO

REPORT TO THE HEARING OFFICER

HEARING DATE:

January 28, 2015

REPORT NO. HO 15-011

ATTENTION:

Hearing Officer

SUBJECT:

THE END ZONE

PTS PROJECT NUMBER: 307265

LOCATION:

5025-5029 Newport Avenue

APPLICANT:

ABDULLA ATTALAH, Permittee

SUMMARY

<u>Issue(s):</u> Should the Hearing Officer approve an expansion of the existing Bar-B-Que House restaurant use into an adjacent retail commercial building, within the Ocean Beach Precise Plan area?

Staff Recommendation(s) – **APPROVE** Coastal Development Permit No. 1091956 (amendment to Coastal Development Permit No. 14544).

<u>Community Planning Group Recommendation</u> – On November 6, 2013, the Ocean Beach Planning Board voted 9-0-0 to recommend approval of the proposed project with no conditions.

Environmental Review: The project was determined to be exempt pursuant to California Environmental Quality Act (CEQA) Guidelines Section 15301(a) (Existing Facilities). This project is not pending an appeal of the environmental determination. This project was determined to be categorically exempt from the California Environmental Quality Act on December 1, 2014 and the opportunity to appeal that determination ended December 22, 2014 (Attachment 9).

BACKGROUND

The project site is comprised of two (2) adjacent properties located at 5025-5029 Newport Avenue, between Bacon Street and the Pacific Ocean, within the Ocean Beach Precise Plan area (Attachment 1). The premises are legally described as Lot No. 36 and No. 37 in Block 72 of Ocean Beach, Map 279. The base zone of the 7,000-square-foot project site is CC-4-2

(Community-Commercial), and the following overlay zones apply: Coastal Overlay Zone (appealable), First Public Roadway, Airport Influence -SDIA, Parking (Beach) Impact Overlay Zone. The site is designated for community commercial land use per the Ocean Beach Precise Plan and Local Coastal Program (Attachment 2). The site is located at the west end of the Newport Commercial Center and surrounded by similar commercial uses to the north, east and west, and multi-family residential development is located across the rear alley to the south (Attachment 3).

Formally known as the Barbeque House Project, the Bar-B-Que House has operated at 5025 Newport Avenue within a 1,250-square-foot one-story building since 2003, subsequent to the Hearing Officer's August 27, 2003, approval of the Barbeque House Project (PTS No. 8515). The Barbeque House Project included Coastal Development Permit No. 14544 to allow a change from retail to restaurant use, and Variance No. 28945 to allow a shared parking facility to be located 610 feet in distance from the project site where 600 feet is the standard (Attachment 7). The adjacent property to the west at 5029 Newport Avenue is developed with an existing 1,215-square-foot one-story building. Currently vacant, the space was previously occupied by Cow Records, a retail video and music sales store which has since relocated to another retail space on Newport Avenue. The project proposes to expand the Bar-B-Que House restaurant use into the adjacent vacant retail space.

Per the SDMC Section 127.0704, an intensification of use occurs when a proposed use requires more off-street parking (higher rate) than the most recent legal use on the property. The current retail use requires 2.5 spaces/1,000-square-feet of space; the proposed restaurant (defined in the SDMC as an "eating and drinking establishment") will require requires 2.0 spaces/1,000-square-feet of space, resulting in an intensification of use of the property.

The project requires an amendment to Coastal Development Permit (CDP) No. 14544 per San Diego Municipal Code (SDMC) Sections 127.0702 and 127.0704 because the proposed change from retail to restaurant use in the new expansion area will result in an intensification of use. The CDP is a Process Three (Hearing Officer as decision maker); the decision of the Hearing Officer is appealable to the Planning Commission and the California Coastal Commission.

DISCUSSION

Project Description:

The project proposes to expand the existing Bar-B-Que House restaurant located at 5025 Newport Avenue into an adjacent vacant retail space located at 5029 Newport Avenue. The new restaurant (tentatively named The End Zone) will total 2,465-square-feet and will include expanded utility areas (kitchen/ restrooms/storage), a bar/lounge area and additional dining areas (Attachment 11). A covered patio area at the front of the building facing Newport Avenue will be expanded and available for outdoor dining. The project will provide a total of twelve (12) parking spaces, in compliance with the SDMC requirement of 5 spaces/1,000-square-feet for eating and drinking establishments, as further discussed below. As a condition of approval, the

existing alley adjacent to the project site will be replaced with a full width concrete alley to meet current city engineering standards.

Community Plan Analysis:

The proposed project will be consistent with the community commercial land use recommendation of the Ocean Beach Precise Plan (OBPP). The project is located within a 6 block area known as Newport Center, a primary commercial core within the Ocean Beach community, located along Newport Avenue from Sunset Cliffs Boulevard westward to the beach. This commercial strip dates from the 1930's and is developed with a wide range of retail, restaurant and office uses. The OBPP recommends Newport Center be maintained as the major Ocean Beach activity center. The rehabilitation of the building for the expanded restaurant use will support the goals of the OBPP to provide adequate parking, encourage street level interest and pedestrian activity within the Newport Center area. Additionally, the project will implement the OBPP recommendations to upgrade the physical appearances of buildings in the commercial areas.

Parking:

The project site was developed with the existing structures at a time when the previous zoning for the site did not require the provision of on-site parking. As such, the availability of open areas on the site to be developed with a parking lot meeting current City development standards is very limited. As an eating and drinking establishment located within the Coastal Overlay zone, the project is required to provide a total of twelve (12) parking spaces per SDMC 142.0530(b) (includes 1 van accessible space). The existing Bar-B-Que House restaurant currently has four (4) parking spaces available on-site, with access to another three (3) spaces available through an existing shared parking agreement with Union Bank of California located at 1858 Cable Street, as allowed through Variance No. 28945 (Attachment 8). Existing parking facilities at the Bar-B-Que House and a gravel lot at the rear of the project site will be redesigned to provide nine (9) automobile parking spaces (including 1 van accessible space), 2 motorcycle spaces and 2 bicycle spaces. With 9 parking spaces provided on-site and 3 additional spaces available through the shared parking agreement with Union Bank, the project will provide a total of twelve (12) parking spaces, where 12 parking spaces are required

As was required with the original CDP No. 14544, the project has been conditioned to require that the three (3) shared off-street parking spaces be available and maintained at the off-site location at all times, and the shared parking facility will be required to provide signs on the premises visible to the public indicating the availability of the facility for patrons of the Bar-B-Que House. In addition, signage shall be posted at the restaurant site providing the name and address of the facility where the additional parking for the project is available.

CONCLUSION

The project is consistent with the Ocean Beach Precise Plan, complies with the development regulations of the underlying CC-4-2 Zone, and meets the applicable San Diego Municipal Code regulations and requirements. Staff recommends approval of the project as proposed.

ALTERNATIVE

- 1. Approve Coastal Development Permit No. 1091956 (amendment to Coastal Development Permit No. 14544), with modifications.
- 2. Deny Coastal Development Permit No. 1091956 (amendment to Coastal Development Permit No. 14544), if the findings required to approve the project cannot be affirmed.

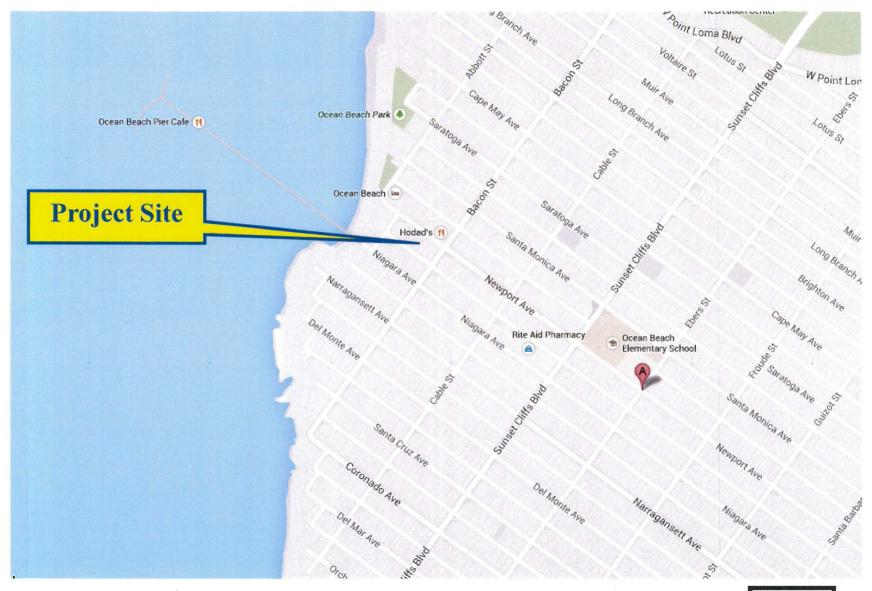
Respectfully submitted,

Patricia J. FitzGerald, Development Project Manager

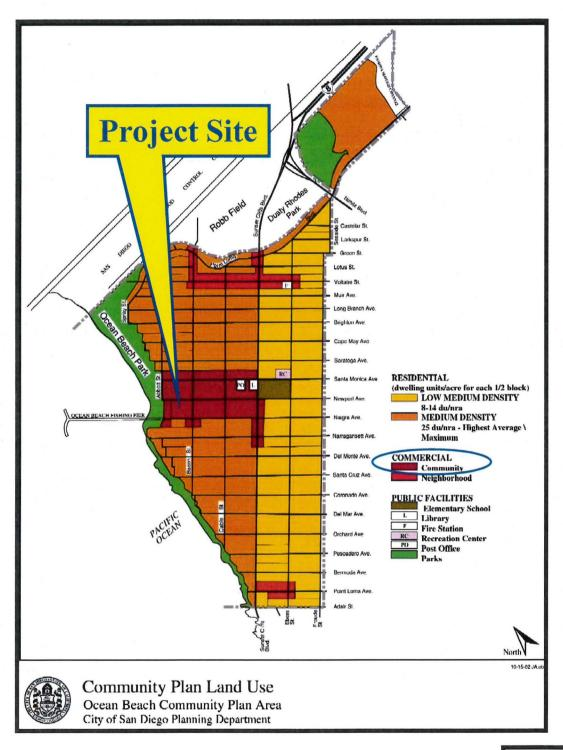
Attachments:

- 1. Aerial Photograph
- 2. Community Plan Land Use Map
- 3. Project Location Map
- 4. Project Data Sheet
- 5. Draft Permit Resolution with Findings
- 6. Draft Permit with Conditions
- 7. Copy of CDP No. 14544/VAR No. 28945
- 8. Shared Parking Agreement
- 9. CEQA Exemption
- 10. Ownership Disclosure Statement
- 11. Project Site Plans

North



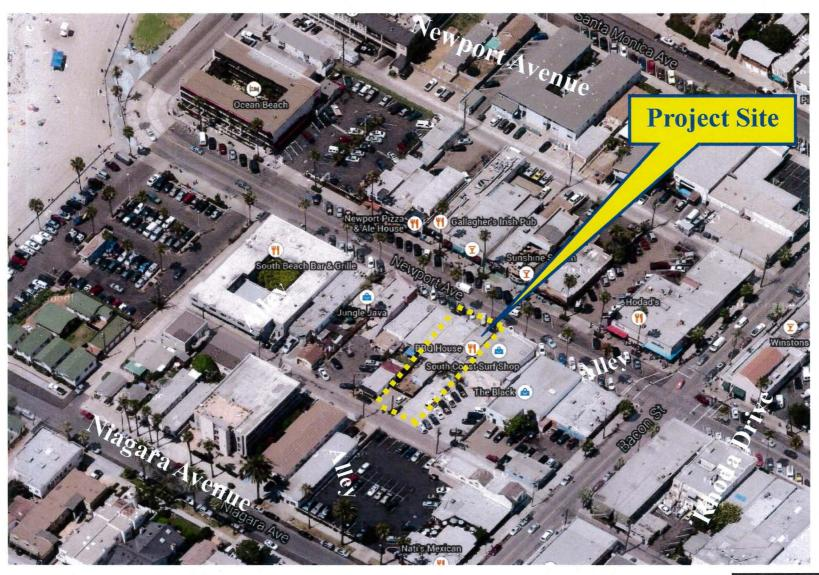
Project Location Map 5025-5029 NEWPORT AVENUE **PROJECT NO. 307265**





PROJECT NO. 307265 --- Ocean Beach





Aerial Photo 5025-5029 NEWPORT AVENUE

PROJECT NO. 307265



PROJECT DATA SHEET		
PROJECT NAME: THE END ZONE (PROJECT NUMBER 307265)		
PROJECT DESCRIPTION:	CDP to expand the existing Bar-B-Que House restaurant use located a 5025 Newport Avenue into an adjacent vacant retail space located at 5029 Newport Avenue.	
COMMUNITY PLAN:	Ocean Beach	
DISCRETIONARY ACTIONS:	Coastal Development Permit	
COMMUNITY PLAN LAND USE DESIGNATION:	Community Commercial	

ZONING INFORMATION:

ZONE: CC-4-2 (community commercial)

HEIGHT LIMIT: 30-Foot max;

LOT SIZE: 7,000-sq.ft (min. 5,000 allowed; no max)

FLOOR AREA RATIO: 2.0 FRONT SETBACK: 0 feet SIDE SETBACK: 0/10 feet REAR SETBACK: 0/10 feet

PARKING: 12 parking spaces required; 12 provided (9 on-site, 3 through a shared parking agreement)

ADJACENT PROPERTIES:	LAND USE DESIGNATION & ZONE	EXISTING LAND USE	
NORTH:	Community Commercial, CC-4-2	Commercial	
SOUTH:	Multi-Family, RM-2-5	MF Residential	
EAST:	Community Commercial, CC-4-2	Commercial	
WEST:	Community Commercial, CC-4-2	Commercial	
DEVIATIONS OR VARIANCES REQUESTED:	None.		
COMMUNITY PLANNING GROUP RECOMMENDATION:	On November 6, 2013, the Ocean Beach Planning Board voted 9-0-0 to recommend approval of the proposed project with no conditions.		

HEARING OFFICER RESOLUTION NO. ____COASTAL DEVELOPMENT PERMIT NO. 1091956 (AMENDMENT TO COASTAL DEVELOPMENT PERMIT NO. 14544) THE END ZONE - PROJECT NO. 307625

WHEREAS, ABDUL ATALLAH, Permittee, and MAKSUT MAX INCIYAN AND ANN A. INCIYAN, TRUSTEES OF THE INCIYAN FAMILY TRUST, Owners, filed an application with the City of San Diego for a permit to intensify the use of a property by establishing a restaurant use within an existing retail commercial building and operate a restaurant use within existing buildings (as described in and by reference to the approved Exhibits "A" and corresponding conditions of approval for the associated Permit No. 1091956), on portions of a 7,000-square-foot site; and

WHEREAS, the project site is located at 5025-5029 Newport Avenue in the CC-4-2 zone, Coastal Overlay Zone (appealable), First Public Roadway, Coastal Height Limitation Overlay Zone, Parking Impact (Beach Impact Area) Overlay Zone, within the Ocean Beach Precise Plan and Local Coastal Program Land Use Plan area; and

WHEREAS, the project site is legally described as Lot No. 36 and No. 37, Block 72, Ocean Beach Map No. 279, filed in the Office of the County Recorder of San Diego County, on May 28, 1887; and

WHEREAS, on January 28, 2015, the Hearing Officer of the City of San Diego considered Coastal Development Permit No. 1091956, pursuant to the Land Development Code of the City of San Diego; and

WHEREAS, on December 1, 2014, the City of San Diego, as Lead Agency, through the Development Services Department, made and issued an Environmental Determination that the project is exempt from the California Environmental Quality Act (CEQA) (Public Resources Code section 21000 et. seq.) under CEQA Guideline Section 15301(a) (Existing Facilities) and there was no appeal of the Environmental Determination filed within the time period provided by San Diego Municipal Code Section 112.0520; NOW THEREFORE,

BE IT RESOLVED by the Hearing Officer of the City of San Diego as follows:

That the Hearing Officer adopts the following written Findings, dated January 28, 2015.

FINDINGS:

Coastal Development Permit – SDMC Section 126.0708

1. The proposed coastal development will not encroach upon any existing physical access way that is legally used by the public or any proposed public accessway identified in a Local Coastal Program land use plan; and the proposed

coastal development will enhance and protect public views to and along the ocean and other scenic coastal areas as specified in the Local Coastal Program land use plan.

The project proposes to expand the existing Bar-B-Que House restaurant located at 5025 Newport Avenue into an adjacent vacant retail space located at 5029 Newport Avenue. The new restaurant will total 2,465-square-feet and will include expanded utility areas (kitchen/restrooms/storage), a bar/lounge area and additional dining areas. The project site does not contain any existing physical access way utilized by the general public; the Newport Avenue public right-of-way lies adjacent to the site and includes facilities for vehicular, bicycle and pedestrian access. Existing coastal access in the area will not be affected by the project as all development will occur on private property and will not encroach upon any existing physical accessway that is legally used by the public or any proposed public accessway identified in a local coastal program land use plan. The project site is not located on or adjacent to an identified visual access corridor, and will enhance and protect public views to and along the ocean and other scenic coastal areas as specified within the Ocean Beach Precise Plan and Local Coastal Program (OBPP/LCP).

2. The proposed coastal development will not adversely affect environmentally sensitive lands.

The project proposes to expand the existing Bar-B-Que House restaurant located at 5025 Newport Avenue into an adjacent vacant retail space located at 5029 Newport Avenue. No environmentally sensitive lands are present at the site and all of the work associated with the expansion project consists of interior improvements within the existing buildings. Therefore, the proposed project will not adversely affect environmentally sensitive lands.

3. The proposed coastal development is in conformity with the certified Local Coastal Program land use plan and complies with all regulations of the certified Implementation Program.

The project proposes to expand the existing Bar-B-Que House restaurant located at 5025 Newport Avenue into an adjacent vacant retail space located at 5029 Newport Avenue. The new restaurant will total 2,465-square-feet and will include expanded utility areas (kitchen/ restrooms/storage), a bar/lounge area and additional dining areas. The project is consistent with the community commercial land use recommendation of the OBPP/LCP and implements the goal of the Commercial Element to preserve and enhance the commercial uses within the Newport Commercial Center. The OBPP/LCP recommends Newport Commercial Center be maintained as the major Ocean Beach activity center. The rehabilitation of the building for the expanded restaurant use will support the goals of the OBPP to provide adequate parking, encourage street level interest and pedestrian activity within the Newport Center area. Additionally, the project will implement the OBPP/LCP recommendations to upgrade the physical appearances of buildings in the commercial areas. The proposed project complies with the underlying CC-4-2 Zone and no deviation or variance to the applicable development regulations is sought in association with this application. The proposed coastal development is in conformity with the OBPP/LCP and complies with all regulations of the certified Implementation Program.

4. For every Coastal Development Permit issued for any coastal development between the nearest public road and the sea or the shoreline of any body of water located within the Coastal Overlay Zone the coastal development is in conformity with the public access and public recreation policies of Chapter 3 of the California Coastal Act.

The proposed project will expand the existing Bar-B-Que House restaurant and establish a restaurant use within an existing retail commercial building located mid-block on the south side of Newport Avenue, between Newport Avenue and the Pacific Ocean. Newport Avenue in this location is identified in the City's Local Coastal Program Land Use Plan as the nearest public roadway to the public shoreline and the Pacific Ocean. Newport Avenue is developed with a 10-foot wide public sidewalk which provides unobstructed public access to the shoreline and related public recreational areas. Project related development will take place entirely within private property and will not result in the disturbance or obstruction of the public coastal access and will not impact any public recreational areas. The project is in conformance with the public access and public recreation policies of Chapter 3 of the California Coastal Act.

BE IT FURTHER RESOLVED that, based on the findings hereinbefore adopted by the Hearing Officer, Coastal Development Permit No. 1091956 is hereby GRANTED by the Hearing Officer to the referenced Owner/Permittee, in the form, exhibits, terms and conditions as set forth in Permit No. 1091956, a copy of which is attached hereto and made a part hereof.

Patricia J. FitzGerald Development Project Manager Development Services

Adopted on: January 28, 2015

Job Order No. 24003528

RECORDING REQUESTED BY

CITY OF SAN DIEGO DEVELOPMENT SERVICES PERMIT INTAKE, MAIL STATION 501

WHEN RECORDED MAIL TO CITY CLERK PROJECT MANAGEMENT PERMIT CLERK MAIL STATION 501

SPACE ABOVE THIS LINE FOR RECORDER'S USE

INTERNAL ORDER NUMBER: 24003528

COASTAL DEVELOPMENT PERMIT NO. 1091956 (AMENDMENT TO COASTAL DEVELOPMENT PERMIT NO. 14544) THE END ZONE - PROJECT NO. 307625 HEARING OFFICER

This Coastal Development Permit is granted by the Hearing Officer of the City of San Diego to ABDUL ATALLAH, Permittee, and MAKSUT MAX INCIYAN AND ANN A. INCIYAN, TRUSTEES OF THE INCIYAN FAMILY TRUST, Owners, pursuant to San Diego Municipal Code [SDMC] Section 126.0701. The site is located at 5025-5029 Newport Avenue in the CC-4-2 zone, Coastal Overlay Zone (appealable), First Public Roadway, Coastal Height Limit, Airport Influence -SDIA, Airport Approach Overlay Zone, Parking Impact (Beach Impact) Overlay Zone within the Ocean Beach Precise Plan area. The project site is legally described as Lot No. 36 and No. 37, Block 72, Ocean Beach Map No. 279, filed in the Office of the County Recorder of San Diego County, on May 28, 1887.

Subject to the terms and conditions set forth in this Permit, permission is granted to Owner/Permittee to intensify the use of a property by establishing a restaurant use within an existing retail commercial building and operate a restaurant use within existing buildings as described and identified by size, dimension, quantity, type, and location on the approved exhibits [Exhibit "A"] dated January 28, 2015, on file in the Development Services Department.

The project shall include:

- a. Change in use of an existing 1,215-square-foot one-story building at 5029 Newport Avenue from retail use to restaurant use, to accommodate the expansion of the existing Bar-B-Que House restaurant currently operating at 5025 Newport Avenue;
- b. Operation of a 2,465-square-foot restaurant and tenant improvements to include utility areas (kitchen/restrooms/storage), a bar/lounge area and indoor/outdoor dining areas;

- c. Off-street parking facilities providing a total of twelve (12) parking spaces:
 - i. Nine (9) on-site automobile parking spaces (including 1 van accessible space), 2 motorcycle spaces and 2 bicycle spaces;
 - ii. Three (3) off-site automobile parking spaces available through a Shared Parking Agreement with Union Bank of California located at 1858 Cable Street, as allowed through Variance No. 28945.
- d. Landscaping (planting, irrigation and landscape related improvements);
- e. Public and private accessory improvements determined by the Development Services Department to be consistent with the land use and development standards for this site in accordance with the adopted community plan, the California Environmental Quality Act [CEQA] and the CEQA Guidelines, the City Engineer's requirements, zoning regulations, conditions of this Permit, and any other applicable regulations of the SDMC.

STANDARD REQUIREMENTS:

- 1. This permit must be utilized within thirty-six (36) months after the date on which all rights of appeal have expired. If this permit is not utilized in accordance with Chapter 12, Article 6, Division 1 of the SDMC within the 36 month period, this permit shall be void unless an Extension of Time has been granted. Any such Extension of Time must meet all SDMC requirements and applicable guidelines in effect at the time the extension is considered by the appropriate decision maker. This permit must be utilized by (tbd).
- 2. This Coastal Development Permit shall become effective on the eleventh working day following receipt by the California Coastal Commission of the Notice of Final Action, or following all appeals.
- 3. No permit for the construction, occupancy, or operation of any facility or improvement described herein shall be granted, nor shall any activity authorized by this Permit be conducted on the premises until:
 - a. The Owner/Permittee signs and returns the Permit to the Development Services Department; and
 - b. The Permit is recorded in the Office of the San Diego County Recorder.
- 4. While this Permit is in effect, the subject property shall be used only for the purposes and under the terms and conditions set forth in this Permit unless otherwise authorized by the appropriate City decision maker.

- 5. This Permit is a covenant running with the subject property and all of the requirements and conditions of this Permit and related documents shall be binding upon the Owner/Permittee and any successor(s) in interest.
- 6. The continued use of this Permit shall be subject to the regulations of this and any other applicable governmental agency.
- 7. Issuance of this Permit by the City of San Diego does not authorize the Owner/Permittee for this Permit to violate any Federal, State or City laws, ordinances, regulations or policies including, but not limited to, the Endangered Species Act of 1973 [ESA] and any amendments thereto (16 U.S.C. § 1531 et seq.).
- 8. The Owner/Permittee shall secure all necessary building permits. The Owner/Permittee is informed that to secure these permits, substantial building modifications and site improvements may be required to comply with applicable building, fire, mechanical, and plumbing codes, and State and Federal disability access laws.
- 9. Construction plans shall be in substantial conformity to Exhibit "A." Changes, modifications, or alterations to the construction plans are prohibited unless appropriate application(s) or amendment(s) to this Permit have been granted.
- 10. All of the conditions contained in this Permit have been considered and were determined-necessary to make the findings required for approval of this Permit. The Permit holder is required to comply with each and every condition in order to maintain the entitlements that are granted by this Permit.

If any condition of this Permit, on a legal challenge by the Owner/Permittee of this Permit, is found or held by a court of competent jurisdiction to be invalid, unenforceable, or unreasonable, this Permit shall be void. However, in such an event, the Owner/Permittee shall have the right, by paying applicable processing fees, to bring a request for a new permit without the "invalid" conditions(s) back to the discretionary body which approved the Permit for a determination by that body as to whether all of the findings necessary for the issuance of the proposed permit can still be made in the absence of the "invalid" condition(s). Such hearing shall be a hearing de novo, and the discretionary body shall have the absolute right to approve, disapprove, or modify the proposed permit and the condition(s) contained therein.

TRANSPORATION REQUIREMENTS:

11. A minimum of twelve (12) automobile spaces (including 1 van accessible space) shall be provided (9 on-site and 3 off-site thru Shared Parking Agreement as noted in Condition No. 12), two (2) motorcycle spaces, and two (2) bicycle spaces are required by the Land Development Code. All on-site parking stalls and aisle widths shall be in compliance with requirements of the City's

Land Development Code and shall not be converted and/or utilized for any other purpose, unless otherwise authorized in writing by the Development Services Director.

- 12. <u>Shared Parking Agreement</u>: This project incorporates a Shared Parking Agreement between the Owner/Permittee and Union Bank of California for parking facilities located at 1858 Cable Street, as allowed through Variance No. 28945. The Shared Parking Agreement is recorded in the Office of the San Diego County Recorder as Document No. 2013-0558937.
- 13. Owner/Permittee shall install and maintain sign(s) on the project site indicating additional parking spaces are available at Union Bank of California located at 1858 Cable Street, satisfactory to the City Engineer.
- 14. The three (3) off-site parking spaces available at 1858 Cable Street (Union Bank of California property) through the Shared Parking Agreement shall be clearly marked and signed for the exclusive use of this project.

ENGINEERING REQUIREMENTS:

- 15. Prior to the issuance of any building permit, the Owner/Permittee shall assure by permit and bond the construction of a full-width City standard alley, adjacent to the project site, satisfactory to the City Engineer.
- 16. Prior to the issuance of any construction permit, the Owner/Permittee shall enter into a Maintenance Agreement for the ongoing permanent BMP maintenance, satisfactory to the City Engineer.
- 17. Prior to the issuance of any construction permit, the Owner/Permittee shall incorporate any construction Best Management Practices necessary to comply with Chapter 14, Article 2, Division 1 (Grading Regulations) of the Municipal Code, into the construction plans or specifications.
- 18. Prior to the issuance of any construction permit, the Owner/Permittee shall submit a Water Pollution Control Plan (WPCP). The WPCP shall be prepared in accordance with the guidelines in Appendix E of the City's Storm Water Standards.

LANDSCAPING REQUIREMENTS:

- 19. Prior to issuance of public improvement plans, landscape construction plans consistent with this development permit shall be submitted for approval. Improvement plans shall take into account a 40 sq-ft area around each required tree which is unencumbered by utilities.
- 20. Prior to building permit issuance, landscape and irrigation plans substantially conforming to Exhibit 'A,' (Landscape Development Plan) shall be submitted to the Development Services Department for approval.

21. Any existing landscape to remain, as indicated on the approved plans, that is damaged during construction shall be replaced in kind to the satisfaction of the Development Services Department within 30 days of damage or final inspection.

INFORMATION ONLY:

- The issuance of this discretionary use permit alone does not allow the immediate commencement or continued operation of the proposed use on site. The operation allowed by this discretionary use permit may only begin or recommence after all conditions listed on this permit are fully completed and all required ministerial permits have been issued and received final inspection.
- Any party on whom fees, dedications, reservations, or other exactions have been imposed as conditions of approval of this Permit, may protest the imposition within ninety days of the approval of this development permit by filing a written protest with the City Clerk pursuant to California Government Code-section 66020.
- This development may be subject to impact fees at the time of construction permit issuance.

APPROVED by the Hearing Officer of the City of San Diego on January 28, 2015 and HO____.



Permit Type/PTS Approval No.:

CDP NO. 1091956

Date of Approval:

January 28, 2015

AUTHENTICATED BY THE CITY OF SAN DIEGO DEVELOPMENT SERVICES DEPARTMENT

Patricia J. FitzGerald
Development Project Manager

NOTE: Notary acknowledgment must be attached per Civil Code section 1189 et seq.

The undersigned Owner/Permittee, by execution hereof, agrees to each and every condition of this Permit and promises to perform each and every obligation of Owner/Permittee hereunder.

[NAME OF COMPANY]

Owner/Permittee

ву_

NAME

TITLE

[NAME OF COMPANY]

Owner/Permittee

By

NAME

TITLE

NOTE: Notary acknowledgments must be attached per Civil Code section 1189 et seq.

RECORDING REQUESTED BY CITY OF SAN DIEGO DEVELOPMENT SERVICES DEPARTMENT

WHEN RECORDED MAIL TO PERMIT INTAKE MAIL STATION 501

JOB ORDER NUMBER: 42-1533

SPACE ABOVE THIS LINE FOR RECORDER'S USE

HEARING OFFICER COASTAL DEVELOPMENT PERMIT NO. 14544 VARIANCE NO. 28945 BARBEQUE HOUSE - PROJECT NO. 8515

This Coastal Development Permit and Variance is granted by the Hearing Officer of the City of San Diego to ABDUL ATALLAH, Permittee, and MAKSUT MAX INCIYAN AND ANN A. INCIYAN, Owner, pursuant to Section 126.0701 of the Land Development Code of the City of San Diego. The 3,500 square foot site is located at 5025 Newport Avenue, in the CC-4-2 (Community-Commercial) Zone, Coastal Overlay (appealable), Coastal Height Limit, Beach Parking Impact and Airport Environs Overlay Zones, within the Ocean Beach Community Plan area. The project site is legally described as Lot 36 in Block 72 of Ocean Beach, Map 279.

Subject to the terms and conditions set forth in this permit, permission is granted to Owner/Permittee described as, and identified by size, dimension, quantity, type and location on the approved Exhibit "A," dated August 27, 2003, on file in the Office of the Development Services Department. Exhibit "A" is identified as follows:

- A-1: Site/ Landscaping Plan
- A-2: Existing/Proposed Floor plans
- A-3: Sections/ Elevations
- A-4: Roof Plan/Details/Notes
- A-5: Accessibility Plan
- A-6: Architectural/Access Details
- A-8: Facade Details
- C-1: Survey Plat
- K-1-3: Mechanical Plans

The facility shall include:

- a. A new 1,275 square foot restaurant establishment within an existing retail commercial building, including a 162 square foot covered patio/seating area;
- b. Landscaping (planting, irrigation and landscape related improvements);
- c. Off-street parking facilities, including a variance for a shared parking facility located approximately 610 feet in distance from the project site where 600 feet is the standard, per the shared parking agreement with the Union Bank of California facility for three (3) project related parking spaces located at 1858 Cable Street; and
- d. Accessory improvements determined by the City Manager to be consistent with the land use and development standards in effect for this site per the adopted Community Plan, California Environmental Quality Act guidelines, public and private improvement requirements of the City Engineer, the underlying zone(s), conditions of



this permit, and any other applicable regulations of the Municipal Code in effect for this site.

STANDARD REQUIREMENTS:

- 1. Construction, grading or demolition must commence and be pursued in a diligent manner within thirty-six months after the effective date of final approval by the City, following all appeals. Failure to utilize the permit within thirty-six months will automatically void the permit unless an Extension of Time has been granted. Any such Extension of Time must meet all the SDMC requirements and applicable guidelines in effect at the time the extension is considered by the appropriate decision maker.
- 2. No permit for the construction, occupancy or operation of any facility or improvement described herein shall be granted, nor shall any activity authorized by this Permit be conducted on the premises until:
 - a. The Permittee signs and returns the Permit to the Development Services Department; and
 - b. The Permit is recorded in the Office of the San Diego County Recorder.
- 3. Unless this Permit has been revoked by the City of San Diego the property included by reference within this Permit shall be used only for the purposes and under the terms and conditions set forth in this Permit unless otherwise authorized by the City Manager.
- 4. This Permit is a covenant running with the subject property and shall be binding upon the Permittee and any successor or successors, and the interests of any successor shall be subject to each and every condition set out in this Permit and all referenced documents.
- 5. The utilization and continued use of this Permit shall be subject to the regulations of this and any other applicable governmental agency.
- 6. Issuance of this Permit by the City of San Diego does not authorize the Permittee for this permit to violate any Federal, State or City laws, ordinances, regulations or policies including, but not limited to, the Endangered Species Act of 1973 [ESA] and any amendments thereto (16 U.S.C. § 1531 et seq.).
- 7. The Owner/Permittee shall secure all necessary building permits. The applicant is informed that to secure these permits, substantial modifications to the building and site improvements to comply with applicable building, fire, mechanical and plumbing codes and State law requiring access for disabled people may be required.
- 8. Before issuance of any building or grading permits, complete grading and working drawings shall be submitted to the City Manager for approval. Plans shall be in substantial conformity to Exhibit A August 27, 2003. No changes, modifications or alterations shall be made unless appropriate application(s) or amendment(s) to this Permit have been granted.
- 9. All of the conditions contained in this Permit have been considered and have been determined to be necessary in order to make the findings required for this Permit. It is the intent of the City that the holder of this Permit be required to comply with each and every condition in order to be afforded the special rights which the holder of the Permit is entitled as a result of obtaining this Permit.

In the event that any condition of this Permit, on a legal challenge by the Owner/Permittee of this Permit, is found or held by a court of competent jurisdiction to be invalid, unenforceable, or unreasonable, this Permit shall be void. However, in such an event, the Owner/Permittee shall



have the right, by paying applicable processing fees, to bring a request for a new permit without the "invalid" conditions(s) back to the discretionary between the discretionary between the discretion and the discretion of the d the "invalid" conditions(s) back to the discretionary body which approved the Permit for a determination by that body as to whether all of the findings necessary for the issuance of the proposed permit can still be made in the absence of the "invalid" condition(s). Such hearing shall be a hearing de novo and the discretionary body shall have the absolute right to approve, disapprove, or modify the proposed permit and the condition(s) contained therein.

10. This Coastal Development Permit shall become effective on the eleventh working day following receipt by the California Coastal Commission of the Notice of Final Action following all appeals.

ENGINEERING REQUIREMENTS:

11. Prior to building occupancy, the applicant shall conform to Section 62.0203 of the Municipal Code, "Public Improvement Subject to Desuetude or Damage." If repair or replacement of such public improvements is required, the owner shall obtain the required permits for work in the public right-of-way, satisfactory to the permit-issuing authority.

TRANSPORTATION REQUIREMENTS:

- Applicant shall provide a shared parking agreement demonstrating that the project provides 3 of the required parking spaces at an off-site location (1858 Cable Street, Lot 1 of Map 5092, APN# 448-182-11 and 26), satisfactory to the City Engineer.
- Applicant shall install sign(s) indicating additional parking spaces available at Union Bank of California at 1858 Cable Street, satisfactory to the City Engineer.
- 14. All off-site parking spaces provided at Union Bank of California at 1858 Cable Street shall be clearly marked and signed for the exclusive use of this project.

LANDSCAPE REQUIREMENTS:

- 15. Prior to issuance of any grading or building permits, complete landscape construction documents, including plans, details and specifications (including a permanent automatic irrigation system unless otherwise approved), shall be submitted to the City Manager for approval. The construction documents shall be in substantial conformance with Exhibit A- August 27, 2003. No change, modification, or alteration shall be made unless appropriate application or amendment of this Permit shall have been granted.
- 16. Prior to issuance of any Certificate of Occupancy, it shall be the responsibility of the Owner/Permittee to install all required landscape and obtain all required landscape inspections and to obtain a No Fee Street Tree Permit for the installation, establishment, and on-going maintenance of all street trees. Copies of these approved documents must be submitted to the City Manager.
- 17. All required landscape shall be maintained in a disease, weed, and litter free condition at all times and shall not be modified or altered unless this Permit has been amended. Modifications such as severe pruning or "topping" of trees is not permitted unless specifically noted in this Permit. The Owner/Permittee shall be responsible to maintain all street trees and landscape improvements consistent with the standards of the Land Development Manual.
- 18. If any required landscape (including, but not limited to, existing or new plantings, hardscape, landscape features) indicated on the approved plans is damaged or removed during demolition, it shall be repaired or replaced in kind and equivalent size per the approved plans within thirty days of completion of construction by the Permittee. The replacement size of plant material after three years shall be the equivalent size of that plant at the time of removal (the



largest size commercially available or an increased number) to the sausfaction of the Cny Manager.

PLANNING/DESIGN REQUIREMENTS:

- 19. No fewer than three (3) off-street parking spaces shall be maintained on the property at all times in the approximate locations shown on the approved Exhibit A-August 27, 2003. In addition, no fewer than three (3) shared off-street parking spaces shall be available and maintained at an off-site location (1858 Cable Street, Lot 1 of Map 5092, APN# 448-182-11 and 26) at all times in the approximate locations shown on the approved Exhibit A- August 27, 2003.
- 20. Parking spaces shall comply at all times with the SDMC and shall not be converted for any other use unless otherwise authorized by the City Manager.
- 21. There shall be compliance with the regulations of the underlying zone(s) unless a deviation or variance to a specific regulation(s) is approved or granted as a condition of approval of this Permit. Where there is a conflict between a condition (including exhibits) of this Permit and a regulation of the underlying zone, the regulation shall prevail unless the condition provides for a deviation or variance from the regulations. Where a condition (including exhibits) of this Permit establishes a provision which is more restrictive than the corresponding regulation of the underlying zone, then the condition shall prevail.
- 22. The height(s) of the building(s) or structure(s) shall not exceed those heights set forth in the conditions and the exhibits (including, but not limited to, elevations and cross sections) or the maximum permitted building height of the underlying zone, whichever is lower, unless a deviation or variance to the height limit has been granted as a specific condition of this Permit.
- 23. A topographical survey conforming to the provisions of the SDMC may be required if it is determined, during construction, that there may be a conflict between the building(s) under construction and a condition of this Permit or a regulation of the underlying zone. The cost of any such survey shall be borne by the Permittee.
- 24. Any future requested amendment to this Permit shall be reviewed for compliance with the regulations of the underlying zone(s) which are in effect on the date of the submittal of the requested amendment.
- 25. All signs associated with this development shall be consistent with sign criteria established by the Citywide sign regulations and the Ocean Beach Precise Plan.
- 26. The use of textured or enhanced paving shall meet applicable City standards as to location, noise and friction values.
- 27. The subject property and associated common areas on site shall be maintained in a neat and orderly fashion at all times.
- 28. All uses, except storage and loading, shall be conducted entirely within the enclosed building or within the on-premises outdoor covered patio/seating area. Outdoor storage of merchandise, material and equipment is permitted in any required interior side or rear yard, provided the storage area is completely enclosed by walls, fences, or a combination thereof. Walls or fences shall be solid and not less than six feet in height and, provided further, that no merchandise, material or equipment stored not higher than any adjacent wall.
- 29. No mechanical equipment, tank, duct, elevator enclosure, cooling tower, mechanical ventilator, or air conditioner shall be erected, constructed, converted, established, altered, or enlarged on the roof of any building, unless all such equipment and appurtenances are contained within a completely enclosed structure whose top and sides may include grillwork, louvers, and latticework.



30. Prior to the issuance of building permits, construction documents shall fully illustrate compliance with the Citywide Storage Standards for Trash and Recyclable Materials (SDMC) to the satisfaction of the City Manager. All exterior storage enclosures for trash and recyclable materials shall be located in a manner that is convenient and accessible to all occupants of and service providers to the project.

STORMWATER REQUIREMENTS:

- 31. Prior to the issuance of any construction permit, the applicant shall incorporate any construction Best Management Practices necessary to comply with Chapter 14, Article 2, Division 1 (Grading Regulations) of the Municipal Code, into the construction plans or specifications.
- 32. Prior to the issuance of any construction permit the applicant shall submit a Water Pollution Control Plan (WPCP). The WPCP shall be prepared in accordance with the guidelines in Appendix E of the City's Storm Water Standards.

INFORMATION ONLY:

Any party on whom fees, dedications, reservations, or other exactions have been imposed as conditions of approval of this development permit, may protest the imposition within ninety days of the approval of this development permit by filing a written protest with the City Clerk pursuant to California Government Code section 66020.

APPROVED by the Hearing Officer of the City of San Diego on August 27, 2003 by Resolution No. D-4441.



ALL-PURPOSE CERTIFICATE

Type/PTS Approval Number of Document Date of Approval STATE OF CALIFORNIA COUNTY OF SAN DIEGO Patricia J. FitzGerald, Development Project Manager 505 before me, Stacie Maxwell (notary public), personally appeared Patricia J. FitzGerald, Development Project Manager of the Development Services Department of the City of San Diego, personally known to me to be the person(s) whose name(s) is/are subscribed to the within instrument and acknowledged to me that he/she/they executed the same in his/her/theircapacity(ies), and that by his/her/their signature(s) on the instrument the person(s), or the entity upon behalf of which the person(s) acted, executed the instrument. STACIE L. MAXWELL WITNESS my hand and official seal COMMISSION #1268390 Notary Public - California SAN DIEGO COUNTY Signature My Commission Expires JUNE 24, 2004 Stacie Maxwell ALL-PURPOSE CERTIFICATE OWNER(S)/PERMITTEE(S) SIGNATURE/NOTARIZATION: THE UNDERSIGNED OWNER(S)/PERMITTEE(S), BY EXECUTION THEREOF, AGREES TO EACH AND EVERY CONDITION OF THIS PERMIT AND PROMISES TO PERFORM EACH AND EVERY OBLIGATION OF OWNER(S)/PERMITTEE(S) THEREUNDER. Permittee: Signed: Typed Name: Abdul Atallah STATE OF COUNTY OF (Name of Notary Public) before meg personally known to me (or personally appeared proved to me on the basis of satisfactory evidence) to be the person(s) whose name(s) is/are subscribed to the within instrument and acknowledged to me that he/she/they executed the same in his/her/their authorized capacity(ies); and that by his/her/their signature(s) on the instrument the person(s), or the entity upon behalf of which the person(s) acted, executed the instrument. WITNESS my hand and official seal. STACIE L. MAXWELL COMMISSION #1268390 Signature. Notary Public - California SAN DIEGO COUNTY

ORIGINAL

Commission Expires JUNE 24, 2004

Owners:
Signed: Name: Maksut Max Inciyan Signed: Ann A. Inciyan Typed Name: Ann A. Inciyan
STATE OF COUNTY
WITNESS my hand and official seal. Signature SOPHIA VALENZUELA Commission # 1359607 Notary Public - California San Diego County My Comm. Expires Jun 4, 2006



THE CITY OF SAN DIEGO

RECORDING REQUESTED BY: THE CITY OF SAN DIEGO AND WHEN RECORDED MAIL TO:

City of San Diego Development Services Department 1222 First Ave., MS-301 San Diego, CA 92101 THE ORIGINAL OF THIS DOCUMENT
WAS RECORDED ON SEP 10, 2013
DOCUMENT NUMBER 2013-0558937
Emest J. Dronenburg, Jr., COUNTY RECORDER
SAN DIEGO COUNTY RECORDER'S OFFICE
TIME: 12:34 PM

PTS 35/5	SHARED	PARKING	AGREEMEN	n
----------	--------	---------	----------	---

This SHARED PARKING AGREEMENT ("Agreement") is entered into and effective September 4, 2013, by and between Marky + M. Taciyen, Union Benk, Oten Beach and the City of San Diego.

RECITALS

WHEREAS, pursuant to sections 142.0535 and 142.0545 of the Land Development Code, the City of San Diego specifies criteria which must be met in order to utilize off-site shared parking agreements to satisfy on-site parking requirements.

NOW, THEREFORE, in consideration of the recitals and mutual obligations of the parties as herein expressed,

Maki M Incipan, Union Bank and the City of San Diego agree as follows:

- 1. Union Benk, Dieen Besch the owner of the property located at 1858 Coble Street, agrees to provide Mekrut M. Incipen the owner of the property located at 5005 Newport Ave with the right to the use of (2) parking spaces on all days from all hours as shown on Exhibit A to this Agreement on property located at 1858 Coble Street
 - 1.1 Applicant: Maksut M. Taciyan Co-Applicant: Union Beak, Ocean Beach
 Assessor Parcel No: 448-081-12013 Assessor Parcel No: 448-182-11026

 Legal Description: Lots 36 & 37, Block 7) Legal Description: Lot 1 of Map 5092

 Map 279 of Ocean Beach
- 2. The parking spaces referred to in this Agreement have been determined to conform to current City of San Diego standards for parking spaces, and the parties agree to maintain the parking spaces to meet those standards.
- 3. The Parties understand and agree that if for any reason the off-site parking spaces are no longer available for use by Union Beach, Makeut M. Incipea will be in violation of the City of San Diego Land Development Code requirements. If the off-site parking spaces are no longer available, Applicant will be required to reduce or cease operation and use of the property at Applicant's address to an intensity approved by the City in order to bring the property into conformance with the Land Development Code requirements for required change for required parking, Applicant agrees to waive any right to contest enforcement of the City's Land Development Code in this manner should this circumstance arise.

Although the Applicant may have recourse against the Party supplying off-site parking spaces for breach of this Agreement, in no circumstance shall the City be obligated by this agreement to remedy such breach. The Parties acknowledge that the sole recourse for the City if this Agreement is breached is against the Applicant in a manner as specified in this paragraph, and the City may invoke any remedy provided for in the Land Development Code to enforce such violation against the Applicant.

(Continued on Page 2)

- 4. The provisions and conditions of this Agreement shall run with the land for those properties referenced in paragraph 1 of this document and be enforceable against successors in interest and assigns of the signing parties.
- 5. Title to and the right to use the lots upon which the parking is to be provided will be subservient to the title to the property where the primary use it serves is situated.
- 6. The property or portion thereof on which the parking spaces are located will not be made subject to any other covenant or contract for use which interferes with the parking use, without prior written consent of the City.
- 7. This Agreement is in perpetuity and can only be terminated if replacement parking has been approved by the City's Director of the Development Services Department and written notice of termination of this agreement has been provided to the other party at least sixty (60) days prior to the termination date.

In Witness whereof, the undersigned have executed this Agreement.

Applicant Maksut A. Inciyen

Date: 9-4-2013

Party/Parties Supplying Spaces Erresto Hernandez Union Beak, breach Manyer Bleach Beach

Date: 9-4-2013

Deputy Director NIKE WESTLAKE

Business and Process Management, Development Services

Date: 9/6/13

rotary documents attached)

NOTE: ALL SIGNATURES MUST INCLUDE NOTARY ACKNOWLEDGMENTS PER CIVIL CODE SEC. 1180 ET.SEQ.

State of California County of	o me, Blacic Mike 1	L. MAYWELL NOTACY PULL NET Name and Title of the Officer Name(s) of Signer(s)	dic
STACIE L. MAXWEI Commission # 1988 Notary Public - Califo San Diego County My Comm. Expires Aug 2	L 104 prinia pri	who proved to me on the basis evidence to be the person(x) whose subscribed to the within instrument and o me that he/she/they executed his/her/their authorized capacity(ies); nis/her/their signature(x) on the inverson(x), or the entity upon behalf person(x) acted, executed the instrumental entity and the instrumental entity and the instrumental entity acted.	name(s) is/are acknowledged the same in and that by astrument the of which the ent.
	F 	certify under PENALTY OF PERJU aws of the State of California that paragraph is true and correct. VITNESS my hand and official seal.	
Place Notary Seal Above	OPTIOI	Signature: Signature of Novary Pub	lio
		it may prove valuable to persons relying on the reattachment of this form to another document	e document t.
Description of Attached Document:	red Purk	ing Agricament	
Document Date:		Number of Pages:	
Signer(s) Other Than Named Above	:		
Capacity(ies) Claimed by Signe	er(s)		
Signer's Name:			
☐ Corporate Officer — Title(s):			
☐ Individual☐ Partner — ☐ Limited ☐ General	RIGHT THUMBPRINT OF SIGNER		IIGHT THUMBPRINT OF SIGNER
☐ Attorney in Fact	Top of thumb here	☐ Attorney in Fact	Top of thumb here
☐ Trustee		□ Trustee	
☐ Guardian or Conservator		☐ Guardian or Conservator	
Other:		☐ Other:	
Signer Is Representing:		Signer Is Representing:	

ACKNOWLEDGMENT

State of California County of San Diego On September 4, 2013 before me, Juliette Diane Hoffman, Notary Public personally appeared Maksut Max Inciyan who proved to me on the basis of satisfactory evidence to be the person(s) whose name(s) is/are subscribed to the within instrument and acknowledged to me that he/she/they executed the same in his/her/their authorized capacity(ies), and that by his/her/their signature(s) on the instrument the person(s), or the entity upon behalf of which the person(s) acted, executed the instrument. I certify under PENALTY OF PERJURY under the laws of the State of California that the forgoing paragraph is true and correct. WITNESS my hand and official seal. JULIETTE DIANE HOFFMAN Commission # 2014031 Signature Circle Viane
My Commission Expires 03/22/2017 Notary Public - California San Diego County OPTIONAL Description of original Document

Number of Pages Date of Document

Signatures (s)

Date of Signature

ACKNOWLEDGMENT

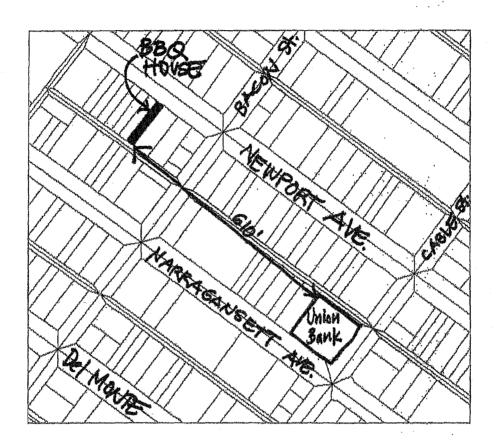
State of California County of San Diego
On September 4, 2013 before me, Juliette Diane Hoffman, Notary Public personally appeared Ernesto Hernandez, Jr
who proved to me on the basis of satisfactory evidence to be the person(s) whose name(s) is/are subscribed to the within instrument and acknowledged to me that he/she/they executed the same in his/her/their authorized capacity(ies), and that by his/her/their signature(s) on the instrument the person(s), or the entity upon behalf of which the person(s) acted, executed the instrument.
I certify under PENALTY OF PERJURY under the laws of the State of California that the forgoing paragraph is true and correct.
WITNESS my hand and official seal. Signature Commission Expires 03/22/2017 With Expires 03/22/2017 JULIETTE DIANE HOFFMA Commission # 201403* Notary Public - Galifornia San Diego County My Comm. Expires Mar 22, 2
OPTIONAL
Description of original Document
Number of Pages Date of Document

Signatures (s)

Date of Signature

EXHIBIT A

Shared parking agreement between Union Bank of CA and BBQ House per Project No. 8515.



NOTICE OF EXEMPTION

ATTACHMENT 9

(Check one or both)		ATTACHIVILIVI
TO: X RECORDER/COUNTY CLERK P.O. Box 1750, MS A-33 1600 PACIFIC HWY, ROOM 260 SAN DIEGO, CA 92101-2422	FROM:	CITY OF SAN DIEGO DEVELOPMENT SERVICES DEPARTMENT 1222 FIRST AVENUE, MS 501 SAN DIEGO, CA 92101
Office of Planning and Research 1400 Tenth Street, Room 121 Sacramento, CA 95814		
PROJECT No.: 307265	PROJEC	TITLE: The End Zone
PROJECT LOCATION-SPECIFIC: The project is located at 5025-5029 Zone within the Ocean Beach Community Planning area.	9 Newport 1	Avenue, San Diego, CA 92107, in the CC-4-2
PROJECT LOCATION-CITY/COUNTY: San Diego/San Diego		
DESCRIPTION OF NATURE AND PURPOSE OF THE PROJECT: Coastal square foot (sq ft) commercial building into a restaurant and bar, a into one 2,500 sq ft restaurant and bar with additional parking. A of the building and would be available for outdoor dining.	and combin	e the adjacent existing 1,250 sq ft restaurant
NAME OF PUBLIC AGENCY APPROVING PROJECT: City of San Die	go, Develo	pment Services Department (DSD)
NAME OF PERSON OR AGENCY CARRYING OUT PROJECT: Alex Sa Vista, CA (619-421-6060).	aucedo, Sau	cedo Construction, 1768 Gotham Street, Chula
EXEMPT STATUS: (CHECK ONE) () MINISTERIAL (SEC. 21080(b)(1); 15268); () DECLARED EMERGENCY (SEC. 21080(b)(3); 15269(a)); () EMERGENCY PROJECT (SEC. 21080(b)(4); 15269 (b)(c); (X) CATEGORICAL EXEMPTION: Section 15301 (a) - (Existing to the content of the)	s)
REASONS WHY PROJECT IS EXEMPT: The City of San Diego has de criteria set forth in CEQA State Guidelines Section 15301(a) (Exist exterior alterations involving such things as interior partitions, plu would remodel an existing commercial building into a restaurant at the exemptions do apply and the exceptions listed in CEQA Section	sting Facili Imbing and and bar on a	ties). 15301(a) allows for the interior or electrical conveyances. Since the project a site lacking sensitive environmental resources
LEAD AGENCY CONTACT PERSON: de Freitas IF FILED BY APPLICANT: 1. ATTACH CERTIFIED DOCUMENT OF EXEMPTION FINDING. 2. HAS A NOTICE OF EXEMPTION BEEN FILED BY THE PUBLIC () YES () NO IT IS HEREBY CERTIFIED THAT THE CITY OF SAN DIEGO HAS DETER	C AGENCY A	
SIGNITURE/TITLE		12/1/2014 DATE/1/2014

CHECK ONE:

(X) SIGNED BY LEAD AGENCY

DATE RECEIVED FOR FILING WITH COUNTY CLERK OR OPR:

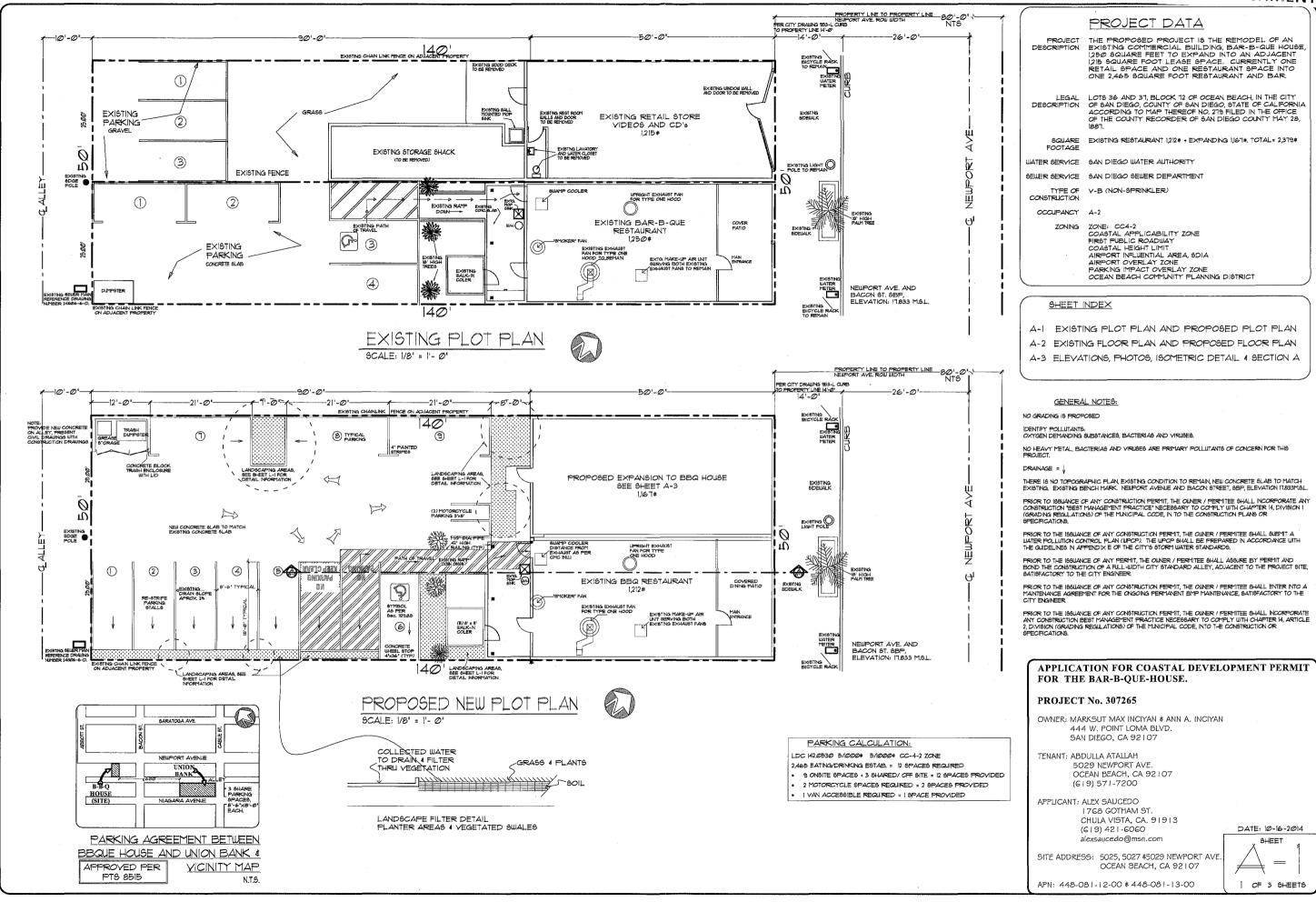
() SIGNED BY APPLICANT

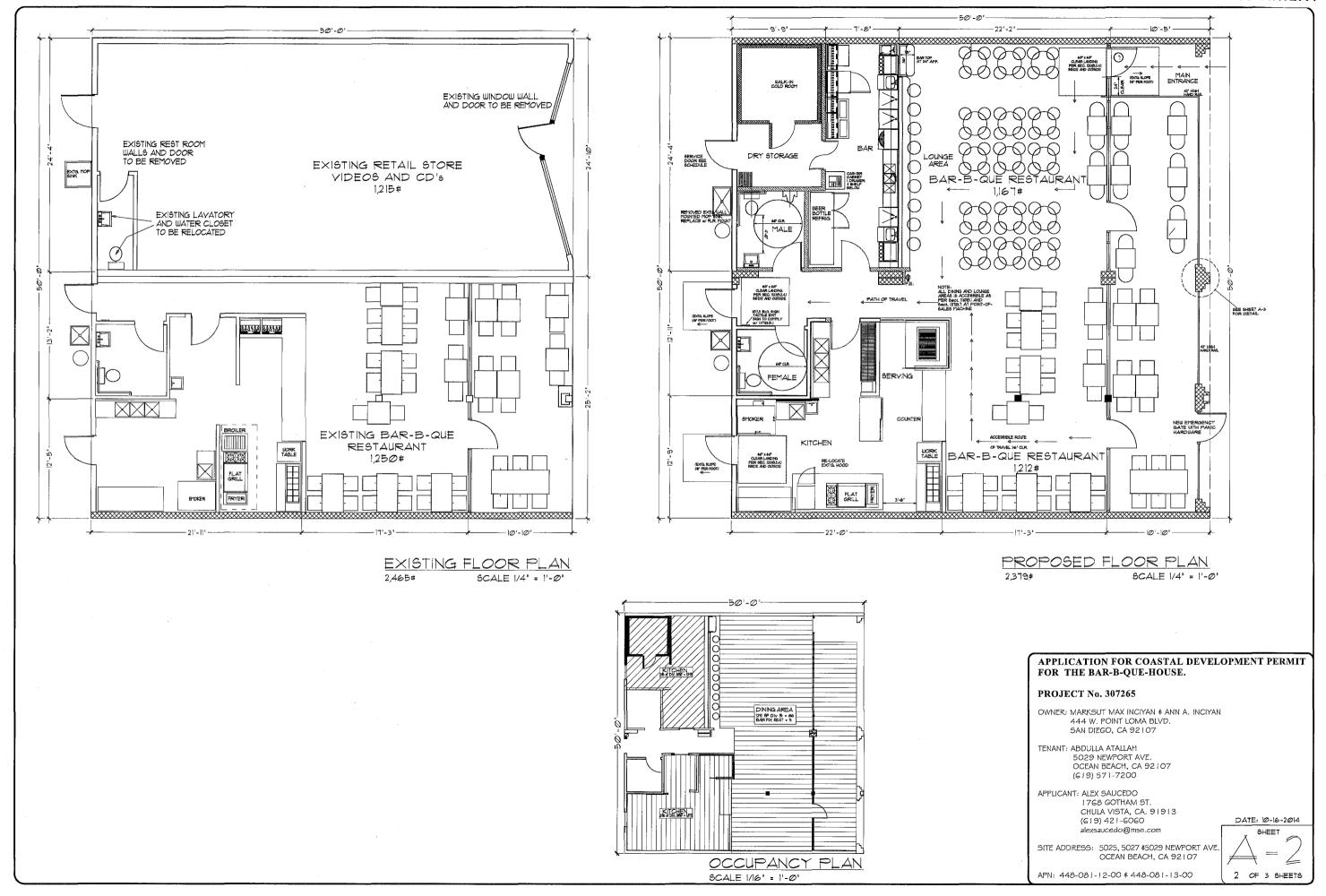


City of San Diego Development Services 1222 First Ave., MS-302 San Diego, CA 92101 (619) 446-5000

Ownership Disclosure Statement

Approval Type: Check appropriate box for type of approval Type: Check approval				
Project Title		Project No. For City Use Only		
BAR-B-QUE HOUSE PLUS		307265		
Project Address:				
5025, 5027 & 5029 NEW PORT AVE. OCE	N BEACH, CA 92107			
Part I - To be completed when property is held	by Individual(s)			
art - 10 be completed when property is new	by marriada (5)			
below the owner(s) and tenant(s) (if applicable) of the who have an interest in the property, recorded or other individuals who own the property). A signature is requirement has sistant Executive Director of the San Diego Development Agreement (DDA) has been approved Manager of any changes in ownership during the time he Project Manager at least thirty days prior to any information could result in a delay in the hearing process. Additional pages attached Yes	rise, and state the type of property interest (need of at least one of the property owners. Redevelopment Agency shall be required for executed by the City Council. Note: The attention is being processed or considuablic hearing on the subject property. Fail	e.g., tenants who will benefit from the permit, all Attach additional pages if needed. A signature or all project parcels for which a Disposition and applicant is responsible for notifying the Project ered. Changes in ownership are to be given to		
Name of Individual (type or print):	Name of Individual	(type or print):		
Maksut Inciyan	Abdulla Attallah	Owner X Tenant/Lessee Redevelopment Agency		
X Owner Tenant/Lessee Redevelopme	t Agency Wile X Tel	manutessee Redevelopment Agency		
Street Address:	Street Address:			
444 West Point Loma Blvd City/State/Zip:	5029 New Port Ave City/State/Zip:	2.		
San Diego, CA 92107	Ocean Beach. CA 9	2107		
Phone No: Fax No:	Phone No:	Fax No:		
(619) 977-9595 Signature : // Date:	619 -571-7200 Signature :	Date:		
Makent house 2-2		all// 2-4-10		
Name of Individual (type or print):	Name of Individual	(type or print):		
Owner Tenant/Lessee Redevelopmen	Agency Owner Tena	ant/Lessee Redevelopment Agency		
Street Address:	Street Address:			
City/State/Zip:	City/State/Zip:			
Phone No: Fax No:	Phone No:	Fax No:		
Signature : Date:	Signature :	Date:		
















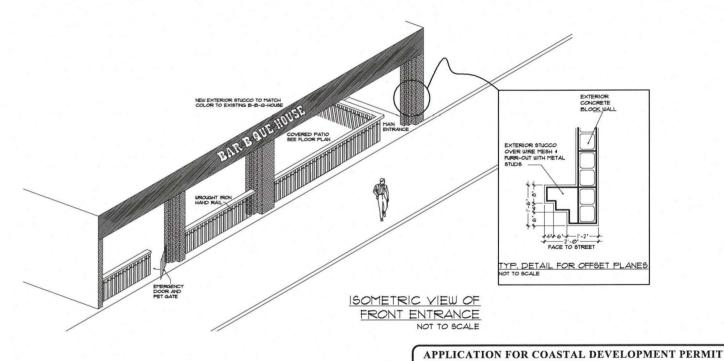
5025, 5027 Newport Avenue (South-Facing Rear Elevation)

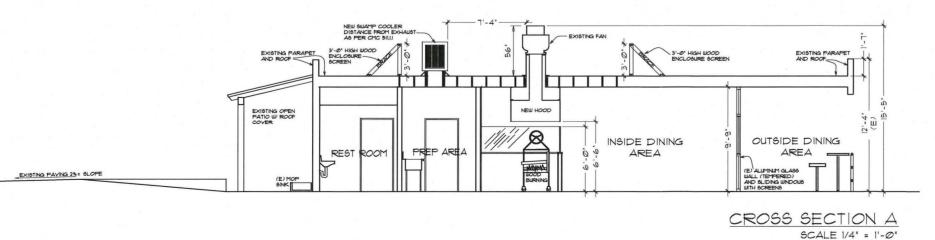












PROJECT No. 307265 OWNER: MARKSUT MAX INCIYAN & ANN A. INCIYAN 444 W. POINT LOMA BLVD. SAN DIEGO, CA 92107 TENANT: ABDULLA ATALLAH 5029 NEWPORT AVE. OCEAN BEACH, CA 92107 (619) 571-7200 APPLICANT: ALEX SAUCEDO 1768 GOTHAM ST. CHULA VISTA, CA. 91913 (619) 421-6060 DATE: 10-16-2014 alexsaucedo@msn.com SHEET SITE ADDRESS: 5025, 5027 \$5029 NEWPORT AVE. OCEAN BEACH, CA 92107

FOR THE BAR-B-QUE-HOUSE.

APN: 448-081-12-00 \$ 448-081-13-00

3 OF 3 SHEETS