

#### THE CITY OF SAN DIEGO

#### REPORT TO THE HEARING OFFICER

**HEARING DATE:** 

January 28, 2015

REPORT NO. HO 15-003

ATTENTION:

Hearing Officer

SUBJECT:

BULL RESIDENCE CDP

PTS PROJECT NUMBER: 369472

LOCATION:

455 Rosecrans Street

APPLICANT:

Sherry S. Bull Revocable Trust

#### **SUMMARY**

<u>Issue:</u> Should the Hearing Officer approve a Coastal Development Permit for a 338 square-foot addition to an existing 964 square-foot single dwelling unit, new roof and siding, and conversion of a lower level laundry into a bathroom on a 5,000 square-foot lot at 455 Rosecrans Street in the RS-1-7 Zone within the Peninsula Community Plan Area?

Staff Recommendation - APPROVE Coastal Development Permit No.1304584.

Community Planning Group Recommendation – On July 17, 2014, the Peninsula Community Planning Board voted 10-0-0 to recommend approval of Coastal Development Permit No. 1304584, with no suggested conditions (Attachment 6).

Environmental Review: The project was determined to be exempt pursuant to California Environmental Quality Act (CEQA) Guidelines Section 15303 (New Construction). This project is not pending an appeal of the environmental determination. The environmental exemption determination for this project was made on August 29, 2014, and the opportunity to appeal that determination ended September 15, 2014 (Attachment 8).

#### **BACKGROUND/DISCUSSION**

The project is an application for a Coastal Development Permit to construct a 388 square-foot addition to an existing 964 square-foot single family residence, new roof and siding, and convert a lower level laundry into a bathroom. The project site is in the RS-1-7 Zone, is designated for residential development in the Peninsula Community Plan. The project site is located at 455 Rosecrans Street, is located within the first public roadway and one block from San Diego Bay along McCall Street (Attachment 1). The site is currently developed with a single residential structure.

Staff has reviewed the proposal and has determined that it complies with all development regulations and requires no deviations. Along McCall Street, an approved Encroachment Maintenance and Removal Agreement (EMRA) allows an existing wall and fence combination currently located in the public right-of-way (ROW). The project is proposing to remove the fence from a portion of the wall and construct new fencing, three feet, four inches away from the existing structure. The new fencing would be 75 percent open above three feet in height. This would remove the fence from the public ROW and maximize public views through McCall Street. The wall remaining within the public ROW would be less than three feet in height. (Sheet A. 2.0, Attachment 9). The project would observe all other required setbacks and would, therefore, not obstruct any public coastal access or any public coastal views along McCall Street.

The project site is located in a built urban environment and would not impact any coastal beaches or any other environmentally sensitive resources. The Peninsula Plan designates the site for 9 dwelling units per acre. The project is proposing to maintain the existing unit on the 0.11-acre site, resulting in a density of 9.0 and would, therefore, comply with the Peninsula Community Plan.

#### Conclusion

Staff has reviewed the proposed residential building and found it would comply with all development regulations. The project would have no impacts on sensitive resources and would not obstruct any public views or public coastal access. The project proposes to modify the existing residence to improve public views. The project has been determined to be exempt from requirements of the California Environmental Quality Act (CEQA), and would require no environmental mitigation. In addition, the project would comply with all state and federal laws without any new conditions of approval. Staff recommends the Hearing Officer approve the proposed Coastal Development Permit No. 1304584 (Attachment 5).

#### **ALTERNATIVES**

- 1. **Approve** Coastal Development Permit No. 1304584 with modifications.
- 2. **Deny** Coastal Development Permit No. 1304584, **if the findings required to approve the project cannot be affirmed.**

Respectfully submitted,

Morris E. Dye, Development Project Manager

#### Attachments:

- 1.
- 2.
- 3.
- Aerial Photograph Project Location Map Community Plan Land Use Draft Resolution with Findings 4.
- **Draft Permit** 5.
- 6.
- 7.
- Community Planning Group Recommendation
  Ownership Disclosure Statement
  Environmental Exemption/Notice of Right to Appeal 8.
- Project Plans 9.

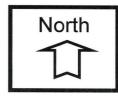






**Location Aerial Photo** 

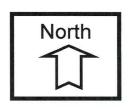
**Bull Residence CDP- 455 Rosecrans Street PROJECT NO. 369472** 

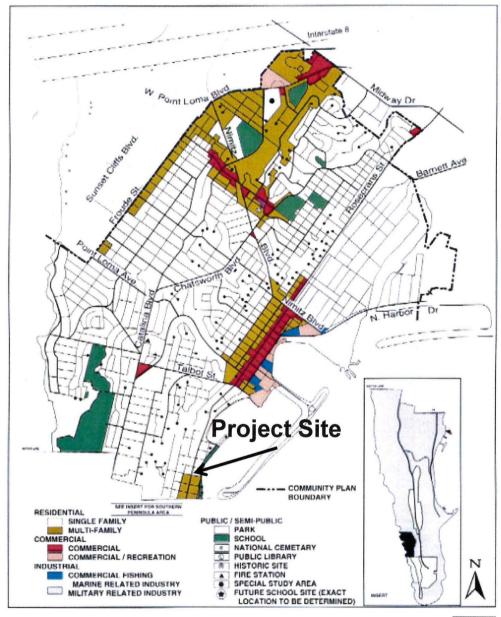




### **Project Location Map**

**Bull Residence CDP- 455 Rosecrans Street PROJECT NO. 369472** 











## **Land Use Map**

**Bull Residence CDP- 455 Rosecrans Street PROJECT NO. 369472** 



# HEARING OFFICER RESOLUTION NO. HOCOASTAL DEVELOPMENT PERMIT NO. 1304584 BULL RESIDENCE CDP - PROJECT NO. 369472

WHEREAS, the SHERRY S. BULL REVOCABLE TRUST, Owner/Permittee, filed an application with the City of San Diego for a 338 square-foot addition to an existing 964 square-foot single dwelling unit, new roof and siding, and conversion of the lower level laundry into a bathroom on a 5,000 square-foot lot described in and by reference to the approved Exhibits "A" and corresponding conditions of approval for the associated Coastal Development Permit No. 1304584.

WHEREAS, the project site is located at 455 Rosecrans Street in the RS-1-7 Zone within the Peninsula Community Plan Area.

WHEREAS, the project site is legally described as the Southerly 50 feet of the Westerly 100 feet of Lot 1, Block 137 in the City of San Diego, County of San Diego, State of California of Miscellaneous Map No. 35 filed in the Office of the San Diego County Recorder on November 14, 1921.

WHEREAS, on January 28, 2015, the Hearing Officer of the City of San Diego considered Coastal Development Permit No. 1304584 pursuant to the Land Development Code of the City of San Diego.

WHEREAS, on December 24, 2014, the City of San Diego, as Lead Agency, through the Development Services Department, made and issued an Environmental Determination that the project is exempt from the California Environmental Quality Act (CEQA) (Public Resources Code section 21000 et. seq.) under CEQA Guideline Section 15301(Existing Facilities) and there was no appeal of the Environmental Determination filed within the time period provided by San Diego Municipal Code Section 112.0520.

NOW, THEREFORE,

BE IT RESOLVED by the Hearing Officer of the City of San Diego as follows:

That the Hearing Officer adopts the following written Findings, dated January 28, 2015.

#### FINDINGS:

#### Coastal Development Permit - Section 126.0708

1. The proposed coastal development will not encroach upon any existing physical accessway that is legally used by the public or any proposed public accessway identified in a Local Coastal Program land use plan; and the proposed coastal development will enhance and protect public views to and along the ocean and other scenic coastal areas as specified in the Local Coastal Program land use plan.

The project proposes a 338 square-foot addition to an existing 964 square-foot single dwelling unit, new roof and siding, and conversion of the lower level laundry into a bathroom on a 5,000 square-foot lot.

The project site is located at 455 Rosecrans and is in a built out urban environment, one block from San Diego Bay. The adjacent McCall Street provides physical access to San Diego Bay to the east and the project would not obstruct that access. While there are no identified public views through to San Diego Bay over McCall Street adjacent to the project site, the Peninsula indicates there are a number of view corridors throughout the Peninsula area and San Diego Bay can be seen from Rosecrans Street. Therefore, the project has been conditioned to deed restrict development on the side yard setback area along McCall Street and landscaping and fencing in this area may not significantly obstruct views to the Bay. The project would observe all building setback requirements and all development would be constructed on private property.

As there are no identified public accessways or public views through the property, and the project would not obstruct any public view or accessway along McCall Street, the proposed coastal development will not encroach upon any existing physical accessway that is legally used by the public or any proposed public accessway identified in a Local Coastal Program land use plan and the proposed coastal development will enhance and protect public views to and along the ocean and other scenic coastal areas as specified in the Local Coastal Program land use plan.

## 2. The proposed coastal development will not adversely affect environmentally sensitive lands.

The project proposes a 338 square-foot addition to an existing 964 square-foot single dwelling unit, new roof and siding, and conversion of the lower level laundry into a bathroom on a 5,000 square-foot lot.

The project site is located at 455 Rosecrans and is in a built-out urban environment, one block from San Diego Bay. There are no environmentally sensitive lands on or adjacent to the project site. The site contains no steep hillsides, coastal bluffs or beaches and contains no sensitive biological resources. Therefore, the proposed coastal development will not adversely affect environmentally sensitive lands.

## 3. The proposed coastal development is in conformity with the certified Local Coastal Program land use plan and complies with all regulations of the certified Implementation Program.

The project proposes a 338 square-foot addition to an existing 964 square-foot single dwelling unit, new roof and siding, and conversion of the lower level laundry into a bathroom on a 5,000 square-foot lot.

The Peninsula Community Plan designates the project site for residential development. The project would add square footage to an existing single family residential unit. Therefore, the project is consistent with the residential designation. In addition, the Peninsula Community Plan requires that public views to San Diego Bay from Rosecrans Street through various public streets be maintained. The project would not encroach into the public view through the McCall Street to San Diego Bay. Therefore, the project is consistent with the Peninsula Community Plan. Furthermore, the proposed draft Coastal Development Permit is conditioned to provide a three-foot, four-inch wide View Corridor Easement within the street side yard setback area along

McCall Street. This easement would further ensure consistency with the Peninsula Community Plan requirement of maintaining public views from Rosecrans Street to San Diego Bay.

As the project is proposing to maintain the existing residence, and maintain public views from Rosecrans Street, the project is consistent with the Peninsula Community Plan/ Local Coastal Program, and complies with the Certified Implementation Program.

4. For every Coastal Development Permit issued for any coastal development between the nearest public road and the sea or the shoreline of any body of water located within the Coastal Overlay Zone the coastal development is in conformity with the public access and public recreation policies of Chapter 3 of the California Coastal Act.

The project proposes to demolish two existing structures and construct a two-unit, 2,606 square-foot residential building on a 2,400 square-foot lot.

The project site is located between Rosecrans Street, the nearest public road and the sea or the shoreline of any body of water located within the Coastal Overlay Zone. The California Coastal Act requires that public access be maintained to San Diego Bay in this location. A portion of the project site is located along McCall Street which provides public access to San Diego Bay. As the project would not encroach into McCall Street and would observe all required setbacks, the project would not prevent public access to San Diego Bay.

There are no identified public recreation facilities at the private project site and the project would not interfere with any public recreational opportunities at the shoreline of San Diego Bay in the area near the end of McCall Street. The project is consistent with the view and access requirements of the Peninsula Community Plan and the California Coastal Act. Therefore, the project is in conformity with the public access and public recreation policies of Chapter 3 of the California Coastal Act.

BE IT FURTHER RESOLVED that, based on the findings hereinbefore adopted by the Hearing Officer, Coastal Development Permit No. 1304584 is hereby GRANTED by the Hearing Officer to the referenced Owner/Permittee, in the form, exhibits, terms and conditions as set forth in Coastal Development Permit No. 1304584, a copy of which is attached hereto and made a part hereof.

Morris E. Dye Development Project Manager Development Services

Adopted on: January 28, 2014 Job Order No. 24004691

#### RECORDING REQUESTED BY

CITY OF SAN DIEGO DEVELOPMENT SERVICES PERMIT INTAKE, MAIL STATION 501

WHEN RECORDED MAIL TO PROJECT MANAGEMENT PERMIT CLERK MAIL STATION 501

SPACE ABOVE THIS LINE FOR RECORDER'S USE

INTERNAL ORDER NUMBER: 24004691

## COASTAL DEVELOPMENT PERMIT NO. 1304584 BULL CDP PROJECT NO. 369472 Hearing Officer

This Coastal Development Permit is granted by the Hearing Officer of the City of San Diego to THE SHERRY S. BULL REVOCABLE TRUST, Owner/Permittee, pursuant to San Diego Municipal Code [SDMC] section 126.0702. The 5,000 square-foot lot is located at 455 Rosecrans Street in the Coastal Overlay Zone (Appealable), and within the RS-1-7 Zone within the Peninsula Community Plan Area. The project site is legally described as the Southerly 50 feet of the Westerly 100 feet of Lot 1, Block 137 in the City of San Diego, County of San Diego, State of California of Miscellaneous Map No. 35 filed in the Office of the San Diego County Recorder on November 14, 1921.

Subject to the terms and conditions set forth in this Permit, permission is granted to Owner/Permittee for a 338 square-foot addition to an existing, 964 square-foot single dwelling unit, including a new roof and new siding, and the conversion of the lower level laundry into a bathroom, on a 5,000 square-foot lot as described and identified by size, dimension, quantity, type, and location on the approved exhibits [Exhibit "A"] dated January 28, 2015, on file in the Development Services Department.

The project shall include:

- a. Add 338 square feet to existing residence;
- b. Construct new roof and siding;
- c. Convert lower level laundry into a bathroom;
- b. Landscaping (planting, irrigation and landscape related improvements);

- c. Off-street parking;
- d. Public and private accessory improvements determined by the Development Services Department to be consistent with the land use and development standards for this site in accordance with the adopted community plan, the California Environmental Quality Act [CEQA] and the CEQA Guidelines, the City Engineer's requirements, zoning regulations, conditions of this Permit, and any other applicable regulations of the SDMC.

#### **STANDARD REQUIREMENTS:**

- 1. This permit must be utilized within thirty-six (36) months after the date on which all rights of appeal have expired. If this permit is not utilized in accordance with Chapter 12, Article 6, Division 1 of the SDMC within the 36 month period, this permit shall be void unless an Extension of Time has been granted. Any such Extension of Time must meet all SDMC requirements and applicable guidelines in effect at the time the extension is considered by the appropriate decision maker. This permit must be utilized by February 12, 2018.
- 2. No permit for the construction, occupancy, or operation of any facility or improvement described herein shall be granted, nor shall any activity authorized by this Permit be conducted on the premises until:
  - a. The Owner/Permittee sign and return the Permit to the Development Services Department; and
  - b. The Permit is recorded in the Office of the San Diego County Recorder.
- 3. While this Permit is in effect, the subject property shall be used only for the purposes and under the terms and conditions set forth in this Permit unless otherwise authorized by the appropriate City decision maker.
- 4. This Permit is a covenant running with the subject property and all of the requirements and conditions of this Permit and related documents shall be binding upon the Owner/Permittee and any successor(s) in interest.
- 5. The continued use of this Permit shall be subject to the regulations of this and any other applicable governmental agency.
- 6. Issuance of this Permit by the City of San Diego does not authorize the Owner/Permittee for this Permit to violate any Federal, State or City laws, ordinances, regulations or policies including, but not limited to, the Endangered Species Act of 1973 [ESA] and any amendments thereto (16 U.S.C. § 1531 et seq.).
- 7. The Owner/Permittee shall secure all necessary building permits. The Owner/Permittee is informed that to secure these permits, substantial building modifications and site improvements

may be required to comply with applicable building, fire, mechanical, and plumbing codes, and State and Federal disability access laws.

- 8. Construction plans shall be in substantial conformity to Exhibit "A." Changes, modifications, or alterations to the construction plans are prohibited unless appropriate application(s) or amendment(s) to this Permit have been granted.
- 9. All of the conditions contained in this Permit have been considered and were determined-necessary to make the findings required for approval of this Permit. The Permit holder is required to comply with each and every condition in order to maintain the entitlements that are granted by this Permit.

If any condition of this Permit, on a legal challenge by the Owner/Permittee of this Permit, is found or held by a court of competent jurisdiction to be invalid, unenforceable, or unreasonable, this Permit shall be void. However, in such an event, the Owner/Permittee shall have the right, by paying applicable processing fees, to bring a request for a new permit without the "invalid" conditions(s) back to the discretionary body which approved the Permit for a determination by that body as to whether all of the findings necessary for the issuance of the proposed permit can still be made in the absence of the "invalid" condition(s). Such hearing shall be a hearing de novo, and the discretionary body shall have the absolute right to approve, disapprove, or modify the proposed permit and the condition(s) contained therein.

The Owner/Permittee shall defend, indemnify, and hold harmless the City, its agents, officers, and employees from any and all claims, actions, proceedings, damages, judgments, or costs, including attorney's fees, against the City or its agents, officers, or employees, relating to the issuance of this permit including, but not limited to, any action to attack, set aside, void, challenge, or annul this development approval and any environmental document or decision. The City will promptly notify Owner/Permittee of any claim, action, or proceeding and, if the City should fail to cooperate fully in the defense, the Owner/Permittee shall not thereafter be responsible to defend, indemnify, and hold harmless the City or its agents, officers, and employees. The City may elect to conduct its own defense, participate in its own defense, or obtain independent legal counsel in defense of any claim related to this indemnification. In the event of such election, Owner/Permittee shall pay all of the costs related thereto, including without limitation reasonable attorney's fees and costs. In the event of a disagreement between the City and Owner/Permittee regarding litigation issues, the City shall have the authority to control the litigation and make litigation related decisions, including, but not limited to, settlement or other disposition of the matter. However, the Owner/Permittee shall not be required to pay or perform any settlement unless such settlement is approved by Owner/Permittee.

#### **ENGINEERING REQUIREMENTS:**

11. Prior to the issuance of any construction permit, the Owner/Permittee shall enter into a Maintenance Agreement for the ongoing, permanent Best Management Practices (BMPs) maintenance, satisfactory to the City Engineer.

- 12. Prior to the issuance of any construction permit, the Owner/Permittee shall incorporate any construction BMPs necessary to comply with Chapter 14, Article 2, Division 1 (Grading Regulations) of the Municipal Code, into the construction plans or specifications.
- 13. Prior to the issuance of any construction permit, the Owner/Permittee shall submit a Water Pollution Control Plan (WPCP). The WPCP shall be prepared in accordance with the guidelines in Appendix E of the City's Storm Water Standards.

#### PLANNING/DESIGN REQUIREMENTS:

- 14. A topographical survey conforming to the provisions of the SDMC may be required if it is determined, during construction, that there may be a conflict between the building(s) under construction and a condition of this Permit or a regulation of the underlying zone. The cost of any such survey shall be borne by the Owner/Permittee.
- 15. All private outdoor lighting shall be shaded and adjusted to fall on the same premises where such lights are located and in accordance with the applicable regulations in the SDMC.
- 16. There shall be compliance with the regulations of the underlying zone unless a deviation or variance to a specific regulation is approved or granted as condition of approval of this permit. Where there is a conflict between a condition (including exhibits) of this permit and a regulation of the underlying zone, the regulation shall prevail unless the condition provides for a deviation or variance from the regulations.
- 17. The height of the building or structure shall not exceed those heights set forth in the conditions and the exhibits (including, but not limited to, elevations and cross sections) or the maximum permitted building height of the underlying zone, whichever is lower, unless a deviation or variance to the height limit has been granted as a specific condition of this permit.
- 18. Any future requested amendment to this permit shall be reviewed for compliance with the regulations of the underlying zone which are in effect on the date of the submittal of the requested amendment.
- 19. All fences and retaining walls shall comply with the Peninsula Community Plan and the San Diego Municipal Code Section 142.0301 when not mentioned in the Peninsula Community Plan.
- 20. Prior to the issuance of any construction permits, the Owner/Permittee shall record a three-foot, 4-inch wide View Corridor Easement within the street side yard setback area as shown on Exhibit "A," (Sheet A2.0) in accordance with SDMC section 132.0403. Open fencing and landscaping may be permitted within the visual corridor, provided such improvements and landscaping do not significantly obstruct public views of the ocean. Landscape within the side yard view corridors shall be planted and maintained to preserve and enhance public views to the ocean.

#### **INFORMATION ONLY:**

- The issuance of this discretionary use permit alone does not allow the immediate commencement or continued operation of the proposed use on site. The operation allowed by this discretionary use permit may only begin or recommence after all conditions listed on this permit are fully completed and all required ministerial permits have been issued and received final inspection.
- Any party, on whom fees, dedications, reservations, or other exactions have been imposed as conditions of approval of this Permit, may protest the imposition within ninety days of the approval of this development permit by filing a written protest with the City Clerk pursuant to California Government Code-section 66020.
- This development may be subject to impact fees at the time of construction permit issuance.

APPROVED by the Hearing Officer of the City of San Diego, on January 28, 2015, and Resolution No. HO-

Coastal Development Permit No. 1304584 January 28, 2015

| AUTHENTICATED BY THE CITY OF SAN DIEGO DEVELOPMENT SERVICES DEPARTMENT  |
|---|
|   |
| Morris E. Dye<br>Development Project Manager  |
| NOTE: Notary acknowledgment<br>must be attached per Civil Code<br>section 1189 et seq.  |
| The undersigned Owner/Permittee, by execution hereof, agrees to each and every condition of this Permit and promises to perform each and every obligation of Owner/Permittee hereunder. |
| SHERRY S. BULL REVOCABLE TRUST Owner/Permittee  |
| By<br>Sherry S. Bull  |

NOTE: Notary acknowledgments must be attached per Civil Code section 1189 et seq.

#### PENINSULA COMMUNITY PLANNING BOARD MINUTES

3701 Voltaire St., Point Loma Library

July 17, 2014 - 6:30-9 p.m.

#### www.pcpb.net

Called to order at 6:34 p.m.

**Present (11):** Patricia Clark, Bruce Cook, Bruce Coons, David Dick, Mark Krencik, Peter Nystrom, Julia Quinn, Jarvis Ross, Jay Shumaker, Don Sevrens, Paul Webb

Absent (4): Nicole Burgess, Dominic Carnevale, Jon Linney, Mike Ryan

#### Parliamentary items

#### 1) Approval of Agenda

By unanimous consent

#### 2) Approval of May 2014 minutes

After clarification of one item, by unanimous consent.

#### 3) Approval of June 2014 minutes

By unanimous consent.

#### 4) Treasurer's report - Patricia Clark

She reported \$151.86 in the treasury. She said paperwork to be submitted soon to qualify PCPB for \$500 yearly stipend from city.

#### 5) Chair report - Julia Quinn

She reported sliver of land at Canon and Plum transferred from Public Works to Parks & Rec for posible pocket park. No budget at this time. Don Sevrens was delegated to make contact with city staff as to status and next steps.

Announced that a controversial lot split into four lots on Harbor View Drive known as the Peeling Project had been rejected by the City Council 8-1-0. Bruce Coons, Jay Shumaker and Jarvis Ross among those at council meeting.

Announced supplemental EIR being done on Mid-Coast Transit (Old Town to UCSD) because of vernal pools and fairy shrimp.

#### 6) Board discussion

Jay Shumaker announced controversial lot split know as Point Loma Summit being appealed to City Council. Peninsula board had vehemently opposed it because of the number of lots resulting, numerous variances requested, intense neighborhood opposition and poor access. David Dick said we were obligated to appear and Jay was directed to ascertain the scheduling.

Paul Webb interjected that infill projects will continue to pop up and we need consistent policy that is appropriate for the peninsula, which lacks robust public transit.

#### **Non-Agenda Public Comment**

Jim Gilhooly —Reported that the Navy has declined two invitations to appear before the planning board and discuss its fuel line repair which will tear up Rosecrans. He said 4.5 miles is being repaired — not all on Rosecrans — but piecemeal approach means unreplaced sections are likely to fail in the future.

**Valerie Paz** – Member of Ocean Beach Planning Board urged the public to push back against the Planning Commission by signing a petition to restore deletions the commission made to weaken the O.B. Community Plan, in particular striking floor area ratio guidelines.

#### Information Item

Cabrillo Hospital acquisition for EF International Language School Presentation by Shawna Sullivan and Meghan Conway

They reported that EF International Language School is in negotiation to purchase Cabrillo Hospital (but not the adjacent medical office building). Plans are to remodel for instructional use and to house 500 foreign students, relocating from Alliant University campus in Scripps Ranch. Plans are contingent upon receiving conditional use permit in a process that could take into early 2015.

#### **Action Items**

**Jackson Residence, CDP, Process 2, Project 363627**. Build 3,237 s.f. residence over basement garage on 5,477 s.f. vacant lot between 2026 and 2010 Mendocino Blvd. RS1-7 zone. Presentation by William Jackson/Gary Taylor.

Passed 10-0. Motion by Webb, second by Ross

**Point Loma Village SDP, Process 3, Project 365489.** Demolish three existing buildings, develop mixed use, 3 stories, commercial and 16 residential units. Corner of Rosecrans and Byron. Point Loma Village LLC, Tony Cutri.

Application had been continued from last month to make adjustments sought by public. Units were reduced from 17 to 16, retail space was trimmed, parking increased from 30 to 34 spaces, and Avenida de Portugal egress eliminated. Larger egress with queue along Rosecrans and Byron. Height reduced two feet. Bike racks, electric vehicle charging stations included. Revisions won praise from audience with few criticisms. Presenters said sidewalk dining is still in design but that light food service, not full-scale restaurant, is envisioned.

David Dick: An attractive project that accommodates public concerns.

Passed 10-0. Motion by Webb, second by Krencik

**Anderson Residence, CDP, Project 358877, 896 Albion St.** Raze house, build 4,653 s.f. residence on 11,700 s.f. lot. Presentation by Kevin Jorgenson.

Motion to pass providing sidewalk requirement be waived or deferred until all houses required to install. Passed 8-0. Ross abstained. Sevrens recused himself because of proximity of his residence to applicant's. Motion by Shumaker, second by Krencik.

Carruthers Residence CDP, Project 365433, 3540 Kellogg Drive. Raze house and build 8,247 s.f. residence on 37,455 s.f. lot. Applicant: Ione Stiegler, Joe Reid. Passed 10-0. Motion by Shumaker, second by Dick.

**Robinson Residence CDP, Process 3, Project 366991, 808 San Antonio Place**. 251 s.f. addition to 1,544 s.f. dwelling and new masonry fence at property line on Rosecrans Street. Applicant representative: Reed Wallrich.

Passed 10-0. Motion by Krencik, second by Shumaker.

**Bull Residence CDP, Process 3, Project 369472, 455 Rosecrans**. 338 s.f. addition to 964 s.f. dwelling. Applicant representative: Morgan Goff. Passed 10-0. Motion by Krencik, second by Cook.

**Pritchett Residence CDP, Project 310627, 932 Cordova St.** Raze house for new 5,186 s.f. residence on 8,505 s.f. lot. Applicant: Sam Pritchett.

Project had been approved in 2013 by board but outside appearance changed and minor adjustments made inside.

Passed 10-0. Motion by Krencik, second by Cook.

Letter to City of San Diego on need to adhere to spirit and letter of the law on the 30-foot height limit in the peninsula.

#### **Presentation by Paul Webb**

Board members given draft of letter, asked to review and comment in August. Tabled until August.

#### **Committee Reports**

#### Airport - Paul Webb

About 1,500 residences will added to eligibility list for Quieter Home Program but there is a three-year backlog in program. Fines for curfew violations are going up.

#### Planning - Jay Shumaker

Asked for volunteer to enhance board's Facebook site. Sevrens volunteered with proviso that it would not be immediately.

#### **Liberty Station - Patricia Clark**

Building 271 on pace to open as High Tech High Elementary in fall 2015.

#### **Traffic – Peter Nystrom**



### Ownership Disclosure Statement

| Approval Type: Check appropriate   | box for type of approval (s) requeste   | d: Neighborhood Use Pe   | ermit Coastal Development Permit   |  |  |  |
|--|---|--|--|--|--|--|
| Neighborhood Development Pen Variance Tentative Map  |   |  |  |  |  |  |
| Project Title  |   |  | Project No. For City Use Only  |  |  |  |
| -  | DE I ADDITI   | 2  | 369472   |  |  |  |
| Project Address:   | DUC 4 PRIDITION   |  | 30000  |  |  |  |
| Project Address:  455 POSECRANS ST, SAN DIEGO  |   |  |  |  |  |  |
| 755 POSECY   | ANS 51, 6   | an dego  |  |  |  |  |
|  | - 1995 - | · ·  |  |  |  |  |
| Part I - To be completed when p  | roperty is held by Individual(s   | ) in the supplied which is a second of the s |  |  |  |  |
| below the owner(s) and tenant(s) (if a who have an interest in the property, individuals who own the property). A from the Assistant Executive Director Development Agreement (DDA) has Manager of any changes in ownership the Project Manager at least thirty design of the project Manager at least thi | an Diego on the subject property, wapplicable) of the above referenced recorded or otherwise, and state the signature is required of at least one of the San Diego Redevelopment A been approved / executed by the Cp during the time the application is the ays prior to any public hearing on the hearing process.  | vith the intent to record an e property. The list must inclutive of property interest (e.g. of the property owners. All gency shall be required for a city Council. Note: The applicating processed or considerate.  | commit, map or other matter, as identified noumbrance against the property. Please list add the names and addresses of all persons go, tenants who will benefit from the permit, all tach additional pages if needed. A signature all project parcels for which a Disposition and dicant is responsible for notifying the Project ed. Changes in ownership are to be given to be to provide accurate and current ownership |  |  |  |
| Additional pages attached  | Yes No  |  |  |  |  |  |
| Name of Individual (type or print)   | Bull  | Name of Individual (ty   | pe or print):  |  |  |  |
|  | Redevelopment Agency  | Owner Tena   | nt/Lessee Redevelopment Agency   |  |  |  |
| Street Address:  |   | Street Address:  |  |  |  |  |
| City/State/Zip:  |   | City/State/Zip:  |  |  |  |  |
| Santa Una  | , Ca 92705  | Phone No:  |  |  |  |  |
| Phone No. 714-734-087  | 7 514-7340103   | Prione No:   | Fax No:  |  |  |  |
| Signature:   | 8Pate:  | Signature :  | Date:  |  |  |  |
| Diwery C   | mic   |  |  |  |  |  |
| Name of Individual (type/or print)   | <b>):</b>   | Name of Individual (ty   | pe or print):  |  |  |  |
| Owner Tenant/Lessee  | Redevelopment Agency  | Owner Tenant   | /Lessee Redevelopment Agency   |  |  |  |
| Street Address:  |   | Street Address:  |  |  |  |  |
| City/State/Zip:  | · Marine  | City/State/Zip:  |  |  |  |  |
| Phone No:  | Fax No:   | Phone No:  | Fax No:  |  |  |  |
| Signature :  | Date:   | Signature :  | Date:  |  |  |  |
|  |   |  |  |  |  |  |
|  |   |  |  |  |  |  |
|  |   |  |  |  |  |  |
|  |   |  |  |  |  |  |
|  |   |  |  |  |  |  |



#### THE CITY OF SAN DIEGO

Date of Notice: December 24, 2014

# NOTICE OF RIGHT TO APPEAL ENVIRONMENTAL DETERMINATION

DEVELOPMENT SERVICES DEPARTMENT SAP No. 24004691

PROJECT NAME/NUMBER: Bull Residence/369472

**COMMUNITY PLAN AREA:** Peninsula

**COUNCIL DISTRICT: 2** 

**LOCATION:** The project is located at 455 Rosecrans Street San Diego, California.

**PROJECT DESCRIPTION:** A Coastal Development Permit (CDP) for a 338 square foot addition to an existing 964 square foot single dwelling unit. The addition would include two new bedrooms a bathroom and the remodel of the remaining interior. In addition, the project would install a new roof and siding and would convert the lower level laundry room into a bathroom on a 5000 square foot lot. The proposed addition complies with height and bulk regulations and is located on a project site that is currently developed with existing public utilities to serve the residence.

ENTITY CONSIDERING PROJECT APPROVAL: City of San Diego Hearing Officer

**ENVIRONMENTAL DETERMINATION:** This project is exempt pursuant to the California Environmental Quality Act Section 15301 (Existing Facilities).

ENTITY MAKING ENVIRONMENTAL DETERMINATION: City of San Diego

STATEMENT SUPPORTING REASON FOR ENVIRONMENTAL DETERMINATION: The City of San Diego determined that the project would qualify to be categorically exempt from CEQA pursuant to Section 15301 (Existing Facilities) which allows for the addition of up to 10,000 square-feet in areas where all public services and facilities are available and where the project would not be located on a site containing sensitive resources. Since the project is located in an area where public services exist and is devoid of sensitive resources the project qualifies to be categorical exempt from CEQA and the exceptions listed in CEQA Section 15300.2 would not apply.

**DEVELOPMENT PROJECT MANAGER:** 

MAILING ADDRESS: PHONE NUMBER:

Morris Dye

1222 1st Avenue, San Diego, CA 92101

(619) 446-5201

On December 24, 2014 the City of San Diego made the above-referenced environmental determination pursuant to the California Environmental Quality Act (CEQA). This determination is appealable to the City Council. If you have any questions about this determination, contact the City Development Project Manager listed above.

Applications to appeal CEQA determination made by staff (including the City Manager) to the City Council must be filed in the office of the City Clerk within 10 business days from the date of the posting of this Notice and therefore the appeal would end on 1/9/2015. The appeal application can be obtained from the City Clerk, 202 'C' Street, Second Floor, San Diego, CA 92101.

This information will be made available in alternative formats upon request.

Posted DEC 2 2 2014 mc
Removed JAN 1 2 2015
Posted by Myra | 0.8

#### NOTICE OF EXEMPTION

| (Check one or both)  | ATTACHMENT 8  |
|--|---|
| TO: X RECORDER/COUNTY CLERK P.O. BOX 1750, MS A-33 1600 PACIFIC HWY, ROOM 260 SAN DIEGO, CA 92101-2422   | FROM: CITY OF SAN DIEGO DEVELOPMENT SERVICES DEPARTMENT 1222 FIRST AVENUE, MS 501 SAN DIEGO, CA 92101   |
| OFFICE OF PLANNING AND RESEARCH 1400 TENTH STREET, ROOM 121 SACRAMENTO, CA 95814   |   |
| <u>Project No.:</u> 369472 <u>Project</u>  | CT TITLE: Bull Residence  |
| PROJECT LOCATION-SPECIFIC: The project is located at Peninsula Community Plan area.  | 455 Rosecrans Street San Diego, California, within the  |
| PROJECT LOCATION-CITY/COUNTY: San Diego/San Die  | ego   |
| addition to an existing 964 square foot single dwelling us<br>and the remodel of the remaining interior. In addition, the<br>convert the lower level laundry room into a bathroom on   | T: A Coastal Development Permit (CDP) for a 338 square foot nit. The addition would include two new bedrooms a bathroom he project would install a new roof and siding and would a a 5000 square foot lot. The proposed addition complies with te that is currently developed with existing public utilities to   |
| Name of Public Agency Approving Project: City of   | of San Diego  |
| Name of Person or Agency Carrying Out Project CA. (714) 734-0877.  | Sherry Bull, 455 Rosecrans Street San Diego, California,  |
| EXEMPT STATUS: (CHECK ONE)  ( ) MINISTERIAL (SEC. 21080(b)(1); 15268);  ( ) DECLARED EMERGENCY (SEC. 21080(b)(3); 15268);  ( ) EMERGENCY PROJECT (SEC. 21080(b)(4); 15226);  (X) CATEGORICAL EXEMPTION: SECTION 15301(EMERGENCY EXEMPTION);  | 269 (b)(c)  |
| 10,000 square-feet in areas where all public services and located on a site containing sensitive resources. Since the  | ego determined that the project would qualify to be 5301 (Existing Facilities) which allows for the addition of up to facilities are available and where the project would not be the project is located in an area where public services exist and the categorical exempt from CEQA and the exceptions listed in |
| LEAD AGENCY CONTACT PERSON: JEFFREY SZYMANSKI  | <u>TELEPHONE</u> : 619 446-5324   |
| IF FILED BY APPLICANT:  1. ATTACH CERTIFIED DOCUMENT OF EXEMPTION  2. HAS A NOTICE OF EXEMPTION BEEN FILED BY THE CONTROL OF SAN DIEGO FOR THE CENTRAL OF SAN DIE |   |
| John E. G. manl; STENIOR PLA<br>SIGNATURE/THILE<br>CHECK DNE:  | NNに 12/24/14 DATE   |
| (X) SIGNED BY LEAD AGENCY ( ) SIGNED BY APPLICANT  | DATE RECEIVED FOR FILING WITH COUNTY CLERK OR OPR:  |

#### STORMWATER **QUALITY NOTES**

Construction Bast Management Practices (BMPs)
This project shall comply with all require/ments of the State
permit; California Regional Water Quality Control
Board, San Diego, Order Na. R9-2007-001, NPDES,
the City of San Diego Land Development Code, and

Notes below represent key minimum requirements for construction BMPs.

1. The Contractor shall be responsible for cleanup of all sift

 The Contractor shall be responsible for cleamp of all shall not must on adjacent streetly due to construction vahidas or only other construction activity of the cent of each work day or rather a strom event first causes a breach in installed construction 50kHs, which my compromise Storm World Coulsil, within any streetly.
 All accipates of soil active foulding analyzings that one called the soil of the contractive four time day on the latter for the country and called the days are to be covered. All removable fally devices shall be in place at the earl of each working devices that the place at the earl of each working the contractive for the country of the c day when five day rain probability forecast exceed-

40%.
3. A concrete woshout shall be provided on all projects which propose the construction of any concrete improvements which are to be poured in place on

4. The contractor shall restore all erosion/sediment control devices to working order after each run-off procucing roinfall or at the run moterial breach in effectiveness.

All slopes that were recreated or disturbed by

construction activity must be protected against crossar

construction activity must be protected against erose and sadiment transport at all times.

6. The storage of all construction materials and equipment must be protected against any potential release of pollutants into the environment.

#### REVEGETATION & EROSION CONTROL

All graded, disturbed, or eroded greas that will not be permonently paved or covered by structures shall be permanently revegetated and irrigated as stated below.

permanent system or automatic, above grade, temporary irrigation system

#### PREMISES IDENTIFICATION

Approved numbers or addresses on a contrasting background shall be placed above the doorway or in such a position as to be plainly visible and legible from either direction of approach from the street or road fronting the

The minimum size dimension of the numbers shall be 4°

#### **SYMBOLS**



Project North Arrow Blazzelic North Shows Only on Stat or Stat Blazz





Level Line or Control Point or Datum

Meterial Key Number Ter. (m)

(110) Window Number •

Δ

#### **GENERAL NOTES**

PRIOR TO START OF CONSTRUCTION, COMPLETELY REVIEW ALL DRAWINGS, DETAILS, NOTES AND EXISTING SITE CONDITIONS, ANY DISCREPANCIES, OR MISSING INFORMATION SHALL BE BROUGHT TO THE ATTENTION OF THE DESIGNER PRIOR TO ANY WORK BEING DONE.

VERIFY ALL UTILITY LOCATIONS ON SITE PRIOR TO THE START OF ANY WORK.

ALL ABS AND PVC PIPING AND FITTINGS SHALL BE ENCLOSED WITHIN WALLS AND ELCORS COVERED WITH "TYPE X GYPSUM BOARD" OR SIMILAR ASSEMBLIES THAT PROVIDE THE SAME LEVEL OF FIRE PROTECTION PROTECTION OF MEMBRANE PENETRATIONS IS NOT REQUIRED.

THE PRE-CONSTRUCTION INSPECTION MUST BE SCHEDULE AND CLEARED BY THE FIELD INSPECTOR BEFORE ANY SUBSEQUENT INSPECTIONS CAN BE SCHEDULED. CONTACT THE INSPECTION SERVICES OFFICE AT (858) 492-5070 TO SCHEDULE THE PRE-CONSTRUCTION INSPECTION

THE HIGHEST POINT OF THE ROOF, EQUIPMENT, OR ANY VENT PIPE ANTENNA OR OTHER PROJECTION SHALL NOT EXCEED 30 FEET ABOVE

A PRE-DEMOISTION INSPECTION MUST RE ORTAINED

#### **ENERGY REQUIREMENTS**

| INS | ULATION:                      |      |       |
|-----|-------------------------------|------|-------|
| α.  | CEILINGS/ROOF                 | R-30 | 734   |
| b.  | EXTERIOR WALLS<br>(1.6" WIDE) | R-13 | 31/2" |
| c.  | FLOORS                        | R-19 | 73/2" |
| d.  | INTERIOR WALLS                | R-13 | 31/2* |
|     |                               |      |       |

ALL INSULATION TO BE USG FOIL-BACK THERMAFIRER RIANKET

DUAL PANED, WITH A U-FACTOR OF 0.30 OR SETTER.

PLUMBING :

ALL TOILETS TO BE ULTRA LOW FLUSH AND USE 1.6 GALLONS PER FLUSH PER LESS.

ALL FAUCETS TO HAVE MAXIMUM FLOW OF 1.5 GALLON PER MINUTE.

PROVIDE SHOWER HEADS WITH A MAXIMUM FLOW OF 2.0 GALLONS PER MINUTE

PROVIDE KITCHEN FAUCETS WITH A MAXIMUM FLOW OF 1.8 GALLONS PER MINUTE

PERMANENT VACUUM BREAKERS SHALL BE INCLUDED WITH

#### PROJECT DIRECTORY

CLIENT/OWNER: Sherry Bull 11822 S.E. Skyline Drive Santa Ana, CA 92705

DESIGNER: K Zontos Desfor 202½ 15th Street Newport Beach, Ca 92663 t: 714 457 6762

STRUCTURAL ENGINEER: Welsh Structures 12722 Barrett Lane Santa Ana, Ca 92705 t: 714 352 6297 swelsh@welshstructures.com Lic: 2998

CONTRACTOR Margan Goff 3827 Centraloma Drive San Diego, Ca 92107 t: 619 417 6538 Lic: 856186

#### PROJECT DATA

CONSTRUCTION TYPE: V-B CONSTRUCTION TYPE: V-1
[NON-SPRINKLERED]
OCCUPANCY GROUP: GROUP R-3
SINGLE FAMILY RESIDENCE BUILDING USE: YEAR CONSTRUCTED:

ZONE: OVERLAY ZONE: GEOLOGIC HAZARD CATEGORY

LOT AREA:

Constal OTHER TERRAIN - 53 5000 S.F.

LOT WIDTH: 24/30 15'-0" 13'-0" MAX BUILDING HEIGHT: FRONT YARD SETBACK: REAR YARD SETBACK: SIDE YARD SETBACK: SIDE YARD SETBACK: .08 x 50' = 4'-0'
STREET SIDE YD SETBACK: .10x 50' = 5'-0"

AREA:
EXISTING MAIN LEVEL:
NEW MAIN LEVEL:
SISSING LOWER LEVEL:
TOTAL:
964 S.F.
338 S.F.
133 S.F.
1,435 S.F.

GARAGE: 397 S.F. 1.832 S.F.

LOT COVERAGE: EXISTING LOT COVERAGE: NEW LOT COVERAGE: MAX LOT COVERAGE

FLOOR AREA RATIO:
EXISTING FLOOR AREA RATIO: .30
NEW FLOOR AREA RATIO: .36
MAX FLOOR AREA RATIO: .60

#### **GOVERNING CODES**

2013 CALIFORNIA RESIDENTIAL CODE CALIFORNIA ELECTRICAL CODE CALIFORNIA MECHANICAL CODE 2013 CALIFORNIA PLUMBING CODE 2013 2013 CALIFORNIA ENERGY EFFICIENCY STANDARDS CODE

INCILIDING AN APPLICABLE LOCAL AMENDMENTS

#### SHEET INDEX

ARCHITECTURAL A-1-0 TITLE SHEET

\_\_\_\_C-1 A-2-0 A-3-0 SURVEY SITE PLAN REFERENCE & DIMENSION PLANS, DOOR & WINDOW SCHEDULE.

A-3-1 DEMOLITION PLAN A-4-0 A-5-0 EXTERIOR ELEVATIONS SECTIONS



#### PROJECT STATISTICS

ADDRESS: 455 Rosecrons Street San Diego, Ca 9210ó

YEAR ORIGINALLY CONSTRUCTED:

LEGAL DESCRIPTION

APN: 532-452-06 SOUTH 50 FEET OF WEST 100 FT OF LOT 1, BLOCK 13 TRACK MM0035.

#### DEVELOPMENT SUMMARY

- REQUIRED DISCRETIONARY APPROVAL: COASTAL DEVELOPMENT REVIEW, PROCESS THREE
- CONSTRUCT A NEW ADDITION OF 338 SE TO 964 SE EXISTING SINGLE FAMILY RESIDENCE, ADDITION TO INCLUDE 2 NEW BEDROOMS & 1 NEW BATHROOM.
- EXISTING KITCHEN & BATHROOM TO BE REMODELED WITH NEW FINISHES, CABINETS AND PLUMBING TO BE MOVED WITHIN SPACE.
- (F) LOWER LEVE LAUNDRY ROOM TO BE REMODELED
- (E) FLAT CEILING IN LIVING ROOM TO BE VAULTED. (E) FLAT CELLING IN BATHROOM, REDROOM 2 TO RECOME SOFFIT WITH RAISED CEILING.
- EXTERIOR OF HOUSE TO RECEIVE NEW SIDING, NEW TRIM AND NEW ROOFING
- CONSTRUCT AN EW GABLE ROOF AT PORTION OF (E) PORCH ROOF.

#### VICINITY MAP



PROJECT SITE LOCATION 454 ROSECRANS ST SAN DIEGO, CA 92106 -- CYCLE ISSUE CORK B/22/2014 CYCLE ISSUE CORE 10/15/2014

REVISIONS





O D E I STREET 92106 ŭχ ш **2**00 ഗ ũ 山()  $\overline{a}$ ച മ∠  $\supset \circ_{\mathcal{Q}} Z$ 245 B

TITLE SHEET

A.1.0

