

THE CITY OF SAN DIEGO

REPORT TO THE HEARING OFFICER

HEARING DATE:	May 21, 2014	REPORT NO. HO-14-026
ATTENTION:	Hearing Officer	
SUBJECT:	MUIR FLATS PTS PROJECT NUMBER:	348058
LOCATION:	4945 and 4947 Muir Avenue	1.
APPLICANT: OWNER:	Amy Martorano APG Fund I, LLC, John Sha	fer (Attachment 12)

SUMMARY

<u>Issue:</u> Should the Hearing Officer approve a Coastal Development Permit and Tentative Parcel Map to demolish the existing residential dwelling and detached garage located at the rear of the property (4947 Muir Avenue), retain the existing residential dwelling unit at the front of the property (4945 Muir Avenue) and construct a new two-story, two unit, residential condominium building with improvements, at the rear of the property, located at 4945 and 4947 Muir Avenue in the Ocean Beach Precise Plan area?

Staff Recommendation -

APPROVE Coastal Development Permit No. 1218367 and Tentative Parcel Map No. 1218406

<u>Community Planning Group Recommendation</u> - On April 3, 2014, the Ocean Beach Planning Board voted 9-0-0 to recommend approval of the project with one condition (Attachment 11).

Environmental Review:

The project was determined to be exempt pursuant to California Environmental Quality Act (CEQA) Guidelines Section 15303 (New Construction). This project is not pending an appeal of the environmental determination. The environmental exemption determination for this project was made on April 15, 2014, the Notice of Right to Appeal (NORA) was prepared and the opportunity to appeal the determination ended April 29, 2014 (Attachment 9).

BACKGROUND

The 5,000 square foot project site is currently developed with two existing residential units and detached single car garage. The residential unit located at the front of the property, addressed as 4945 Muir Avenue, was constructed in 1950 and will be retained on the project site. The residential unit located at the rear of the property, addressed as 4947 Muir Avenue, was constructed in 1916 and is proposed to be demolished as part of the proposed development. The detached garage was built around 1950 and is also proposed to be demolished.

The property is located at 4945 and 4947 Muir Avenue, on the south side of Muir Avenue, north of Long Branch Avenue, west of Cable Street and east of Bacon Street, within the Ocean Beach Precise Plan. The Ocean Beach Precise Plan designates the site for medium density residential at a maximum of 25 dwelling units per acre and the proposed development is consistent with this designation. The site is located in the RM-2-4 Zone, 30-Foot Coastal Height Limitation Overlay Zone, Coastal Overlay Zone (Non-Appealable Area), Ocean Beach Cottage Emerging District, Parking Impact Overlay Zone (Beach Impact Area), Residential Tandem Parking Overlay Zone, Airport Approach Overlay Zone, Airport Influence Area for the San Diego International Airport (SDIA), FAA Part 77 Notification Area, and Local Coastal Program area. (Attachments 1-3). The site is bordered by existing single family development on all sides.

A Coastal Development Permit is required for the proposed demolition of the existing structures and construction of the new 2-unit residential condominium building, with improvements and a Tentative Parcel Map is required to create three (3) residential condominium units, for individual ownership, on the site.

A historic review of the existing site was conducted by staff during the review of the project. Staff determined that the property located at 4945 and 4947 Muir Avenue, is not an individually designated resource. The property is located within the Ocean Beach Cottage Emerging Historical District, but is not currently designated as part of that district. The District is voluntary in nature, and only property owners who volunteer their properties for designation are included in and regulated by the District. The property does not meet local designation criteria as an individually significant resource under any adopted Historical Resources Board Criteria.

DISCUSSION

A Coastal Development Permit (CDP) and Tentative Parcel Map are required to demolish the existing residential building in the rear of the property and construct a new two-story, 1,513 square foot, 2-unit, residential condominium building located on a 5,000 square foot site. The completed project would contain three residential condominium units. The site is east of the Pacific Ocean, on the south side of Muir Avenue, north of Long Branch Avenue, west of Cable Street and east of Bacon Street.

The proposed 2-unit, condominium building would consist of the following: a five space parking area, similar in look to a carport, located at grade, with the proposed residential units above the parking area. The parking area would be accessed from the existing alley. Each unit within the

building would consist of the following: living room, kitchen and exterior patio of the first floor of living area; one bedroom and one bathroom on the second floor of living area and two individual roof decks on the top of the building. Exterior elevations of the proposed building consist of wood siding, stucco, concrete block, windows and aluminum railings.

The proposed project would be consistent with the bulk and scale of the surrounding residential community. The two-story building would have a height not greater than 30' -0" as defined, which would comply with the Coastal Height Limitation Overlay Zone's maximum allowable height of 30 feet (Attachments 5 and 6).

The project site is located within the Airport Influence Area (AIA) for the San Diego International Airport (SDIA) Airport Land Use Compatibility Plan (ALUCP). Due to the project site location within the 65-70 dB CNEL noise contour, the project information was submitted to the San Diego County Regional Airport Authority (SDCRAA) for a determination of consistency. The SDCRAA, acting in its capacity as the San Diego County Airport Land Use Commission (ALUC), has determined that the proposed project is conditionally consistent with the SDIA ALUCP. Condition numbers 12-14 of the Coastal Development Permit are consistent with conditions presented in Resolution 2014-0005 ALUC, approved on March 6, 2014, by the ALUC (Attachment 13).

Project Related Issues

Undergrounding Waiver Request

San Diego Municipal Code Section 144.0240 allows the subdivider to apply for a waiver from the requirement to underground existing overhead utilities within the boundary of the subdivision or within the abutting public rights of way. City staff has determined that the undergrounding waiver request qualifies under the guidelines for SDMC Section 144.0240 in that: The conversion involves a short span of overhead facility (less than a full block in length) and would not represent a logical extension to an underground facility. Additionally, it has been determined that such conversion is not a part of a continuing effort to accomplish a total undergrounding within a specific street or area.

The applicant is required to underground any new service within the subdivision per condition number 20 of the draft tentative parcel map conditions (Attachment 8).

COMMUNITY PARTICIPATION

On April 3, 2014, the Ocean Beach Planning Board voted 9-0-0 to recommend approval of the project with one condition (Attachment 11). The one condition was that the Map Waiver be approved with the Coastal Development Permit to ensure the project provides the correct amount of parking. The parking regulations for apartment or condominium units are the same. The project requires five (5) parking spaces and provides the required five (5) parking spaces accessed from the alley.

CONCLUSION

Staff has reviewed the application for the Coastal Development Permit and Tentative Parcel Map and determined the project is consistent with the applicable Coastal Development Regulations, the Ocean Beach Precise Plan and the City of San Diego Land Development Code. Staff recommends that the Hearing Officer approve the requested permits.

ALTERNATIVES

- 1. Approve Coastal Development Permit No. 1218367 and Tentative Parcel Map No. 1218406, with modifications.
- 2. Deny Coastal Development Permit No. 1218367 and Tentative Parcel Map No. 1218406, if the findings required to approve the project cannot be affirmed.

Respectfully submitted,

Laura C. Black, AICP, Development Project Manager

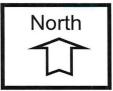
Attachments:

- 1. Aerial Photograph
- 2. Community Plan Land Use Map
- 3. Project Location Map
- 4. Project Data Sheet
- 5. Draft Permit Resolution with Findings
- 6. Draft Permit with Conditions
- 7. Draft Map Resolution
- 8. Draft Map Conditions
- 9. Environmental Exemption
- 10. Project Plans, including Map Exhibit
- 11. Community Planning Group Recommendation
- 12. Ownership Disclosure Statement
- 13. San Diego County Regional Airport Authority Review and Resolution No. 2014-0005 ALUC
- 14. Project Chronology
- 15. Notice of Public Hearing

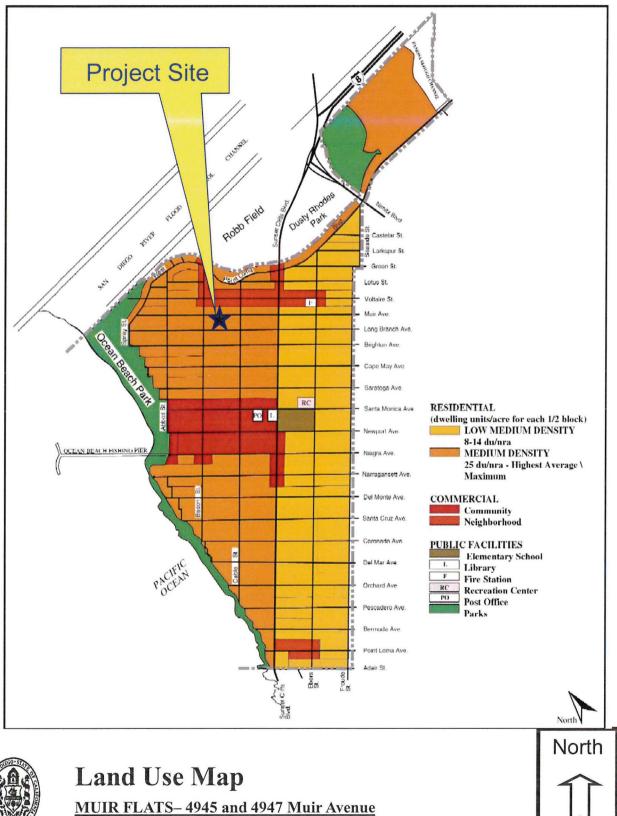




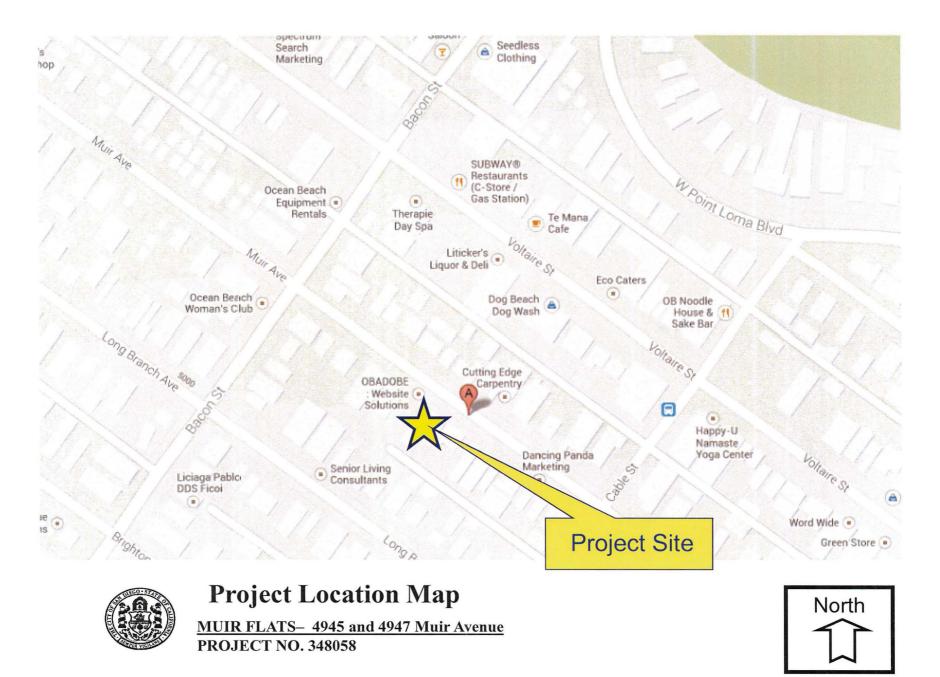
Aerial Photo <u>MUIR FLATS- 4945 and 4947 Muir Avenue</u> PROJECT NO. 348058



ATTACHMENT 2



PROJECT NO. 348058



PROJECT DATA SHEET

PROJECT NAME:	Muir Flats	
PROJECT DESCRIPTION:	Maintain one existing dwelling unit at the front of the lot (to be converted to a condominium), demolition of an existing single story residence and detached garage located at the rear of the property; and the construction a new, two-story, 1,513 square foot condominium building, containing two residential units, at the rear of the property. When completed, the site will contain three residential condominium units on the 5,000 square foot lot.	
COMMUNITY PLAN AREA:	Ocean Beach Precise Plan	
DISCRETIONARY ACTIONS:	CTIONS: Coastal Development Permit and Tentative Parcel Map	
COMMUNITY PLAN LAND USE DESIGNATION:	Residential (Allows residential development of 25 dwelling units per acre)	

ZONING INFORMATION:

ZONE: RM-2-4: (A multi-family residential zone allowing 1 dwelling unit per 1,750 square feet of lot area)

HEIGHT LIMIT: 40-Foot maximum height limit for the zone, within the 30-Foot coastal height limit overlay zone / proposed 28'6" max height

LOT SIZE: 5,000

FLOOR AREA RATIO: 0.70 max / proposed 0.70

FRONT SETBACK: 15 feet proposed

SIDE SETBACK: 4 feet proposed

REAR SETBACK: 7 feet 6 inches proposed

PARKING: 5 parking spaces required / 5 parking spaces provided

ADJACENT PROPERTIES:	LAND USE DESIGNATION & ZONE	EXISTING LAND USE
NORTH:	Residential; RM-2-4	Multi-Family Residential
SOUTH:	Residential; RM-2-4	Multi-Family Residential
EAST:	Residential; RM-2-4	Multi-Family Residential
WEST:	Residential; RM-2-4	Multi-Family Residential
DEVIATIONS OR VARIANCES REQUESTED:	None	
COMMUNITY PLANNING GROUP RECOMMENDATION:	On April 3, 2014, the Ocean Beach Planning Board voted 9- 0-0 to recommend approval of the project with one condition. The condition of the approval was to ensure the map waiver to approve along with Coastal Development Permit.	

HEARING OFFICER RESOLUTION NO. HO-XXXX COASTAL DEVELOPMENT PERMIT NO. 1218367 **MUIR FLATS,** PROJECT NO. 348058

WHEREAS, APG Fund I, LLC., John Shafer, Manager, Owner/Permittee, filed an application with the City of San Diego for a permit to demolish the rear residence and detached garage, maintain the front residence and construct a 2 unit condominium building, (as described in and by reference to the approved Exhibits "A" and corresponding conditions of approval for the associated Permit No. 1218367), on portions of a 5,000 square foot site;

WHEREAS, the project site is located at 4945 and 4947 Muir Avenue in the RM-2-4 zone, Coastal Height Limitation Overlay Zone, Coastal Overlay Zone (Non-Appealable Area), Ocean Beach Cottage Emerging District, Parking Impact Overlay Zone (Beach Impact Area), Residential Tandem Parking Overlay Zone, Airport Approach Overlay Zone, Airport Influence Area for the San Diego International Airport (SDIA), FAA Part 77 Notification Area, and the Ocean Beach Precise Plan and Local Coastal Program area;

WHEREAS, the project site is legally described as Lots 36 and 37 in Block 10 of Ocean Beach Park according to Map No. 1167;

WHEREAS, on May 21, 2014, the Hearing Officer of the City of San Diego considered Coastal Development Permit No. 1218367 pursuant to the Land Development Code of the City of San Diego;

WHEREAS, on April 15, 2014, the City of San Diego, as Lead Agency, through the Development Services Department, made and issued an Environmental Determination that the project is exempt from the California Environmental Quality Act (CEQA) (Public Resources Code section 21000 et. seq.) under CEQA Guideline Section 15303 (New Construction); and there was no appeal of the Environmental Determination filed within the time period provided by San Diego Municipal Code Section 112.0520.

BE IT RESOLVED by the Hearing Officer of the City of San Diego as follows:

That the Hearing Officer adopts the following written Findings, dated May 21, 2014.

FINDINGS:

Coastal Development Permit - Section 126.0708

1. The proposed coastal development will not encroach upon any existing physical accessway that is legally used by the public or any proposed public accessway identified in a Local Coastal Program land use plan; and the proposed coastal development will enhance and protect public views to and along the ocean and other scenic coastal areas as specified in the Local Coastal Program land use plan.

The proposed project is located at 4945 and 4947 Muir Avenue, approximately 1,800 feet from the Pacific Ocean, within an urbanized and fully developed residential neighborhood in the Ocean

Beach Precise Plan and the Local Coastal Program. The site is not located on the ocean and does not include any existing physical access way or proposed access way to the coast. The project site is not located within any identified view corridor, public vantage point or physical access route in the Ocean Beach Precise Plan. Additionally, no see-through or public views to the ocean exist through the site. Therefore, proposed project would not encroach upon any existing physical accessway and would not impact the Ocean Beach Precise Plan or Local Coastal Program.

2. The proposed coastal development will not adversely affect environmentally sensitive lands.

The proposed project is located at 4945 and 4947 Muir Avenue within an urbanized and fully developed residential neighborhood in the Ocean Beach Precise Plan and the Local Coastal Program. The existing developed site is relatively flat with an overall grade differential of approximately 3.0 feet. The site is surrounded by development and there is no environmentally sensitive lands mapped on the project site, nor on the adjacent properties; therefore, the proposed project would not have an adverse affect on environmentally sensitive lands.

3. The proposed coastal development is in conformity with the certified Local Coastal Program land use plan and complies with all regulations of the certified Implementation Program.

The proposed project is located at 4945 and 4947 Muir Avenue within an urbanized and fully developed residential neighborhood in the Ocean Beach Precise Plan and the Local Coastal Program. The proposed development is consistent with the Ocean Beach Precise Plan's recommended "Residential" designation with the density at 25 dwelling units per acre. The RM-2-4 zone implements the designated use and density; allowing for three dwelling units on the 5,000 square foot site. Therefore, the proposed residential project conforms to the identified land use in the Ocean Beach Precise Plan and the Local Coastal Program, and the certified Implementation Program.

4. For every Coastal Development Permit issued for any coastal development between the nearest public road and the sea or the shoreline of any body of water located within the Coastal Overlay Zone the coastal development is in conformity with the public access and public recreation policies of Chapter 3 of the California Coastal Act.

The proposed project is located at 4945 and 4947 Muir Avenue within an urbanized and fully developed residential neighborhood in the Ocean Beach Precise Plan and the Local Coastal Program. The project is not located between the nearest public road and the sea or shoreline.

BE IT FURTHER RESOLVED that, based on the findings hereinbefore adopted by the Hearing Officer, Coastal Development Permit No. 1218367 is hereby GRANTED by the Hearing Officer to the referenced Owner/Permittee, in the form, exhibits, terms and conditions as set forth in Permit No. 1218367, a copy of which is attached hereto and made a part hereof.

Laura C. Black, AICP Development Project Manager Development Services

Adopted on: May 21, 2014

Job Order No. 24004222

RECORDING REQUESTED BY CITY OF SAN DIEGO DEVELOPMENT SERVICES PERMIT INTAKE, MAIL STATION 501

WHEN RECORDED MAIL TO

PROJECT MANAGEMENT PERMIT CLERK MAIL STATION 501

SPACE ABOVE THIS LINE FOR RECORDER'S USE

INTERNAL ORDER NUMBER: 24004222

COASTAL DEVELOPMENT PERMIT NO. 1218367 MUIR FLATS, PROJECT NO. 348058 HEARING OFFICER

This Coastal Development Permit No. 1218367 is granted by the Hearing Officer of the City of San Diego to APG Fund I, LLC., John Shafer, Manager, Owner/Permittee, pursuant to San Diego Municipal Code [SDMC] section 126.0708. The 5,000 square foot site is located at 4945 and 4947 Muir Avenue in the RM-2-4 zone, Coastal Height Limitation Overlay Zone, Coastal Overlay Zone (Non-Appealable Area), Ocean Beach Cottage Emerging District, Parking Impact Overlay Zone (Beach Impact Area), Residential Tandem Parking Overlay Zone, Airport Approach Overlay Zone, Airport Influence Area for the San Diego International Airport (SDIA), FAA Part 77 Notification Area, and the Ocean Beach Precise Plan and Local Coastal Program area. The project site is legally described as: Lots 36 and 37 in Block 10 of Ocean Beach Park according to Map No. 1167

Subject to the terms and conditions set forth in this Permit, permission is granted to Owner/Permittee to demolish the rear residence and detached garage, maintain the front residence and construct a 2 unit condominium building, described and identified by size, dimension, quantity, type, and location on the approved exhibits [Exhibit "A"] dated May 21, 2014, on file in the Development Services Department.

The project shall include:

- a. Maintain one existing dwelling unit at the front of the lot;
- b. Demolish an existing single story residence and detached garage located at the rear of the property;
- c. Construction of a new, two-story, 1,513 square foot condominium building, containing two residential units;

- b. Landscaping (planting, irrigation and landscape related improvements);
- c. Off-street parking;
- d. A roof-mounted photovoltaic system consisting of solar panels sufficient to generate at least 50 percent of the project's projected energy consumption in accordance with Council Policy 900-14; and
- e. Public and private accessory improvements determined by the Development Services Department to be consistent with the land use and development standards for this site in accordance with the adopted community plan, the California Environmental Quality Act [CEQA] and the CEQA Guidelines, the City Engineer's requirements, zoning regulations, conditions of this Permit, and any other applicable regulations of the SDMC.

STANDARD REQUIREMENTS:

1. This permit must be utilized within thirty-six (36) months after the date on which all rights of appeal have expired. If this permit is not utilized in accordance with Chapter 12, Article 6, Division 1 of the SDMC within the 36 month period, this permit shall be void unless an Extension of Time has been granted. Any such Extension of Time must meet all SDMC requirements and applicable guidelines in effect at the time the extension is considered by the appropriate decision maker. This permit must be utilized by June 5, 2014.

2. No permit for the construction, occupancy, or operation of any facility or improvement described herein shall be granted, nor shall any activity authorized by this Permit be conducted on the premises until:

- a. The Owner/Permittee sign and return the Permit to the Development Services Department; and
- b. The Permit is recorded in the Office of the San Diego County Recorder.

3. While this Permit is in effect, the subject property shall be used only for the purposes and under the terms and conditions set forth in this Permit unless otherwise authorized by the appropriate City decision maker.

4. This Permit is a covenant running with the subject property and all of the requirements and conditions of this Permit and related documents shall be binding upon the Owner/Permittee and any successor(s) in interest.

5. The continued use of this Permit shall be subject to the regulations of this and any other applicable governmental agency.

6. Issuance of this Permit by the City of San Diego does not authorize the Owner/Permittee for this Permit to violate any Federal, State or City laws, ordinances, regulations or policies including, but not limited to, the Endangered Species Act of 1973 [ESA] and any amendments thereto (16 U.S.C. § 1531 et seq.).

7. The Owner/Permittee shall secure all necessary building permits. The Owner/Permittee is informed that to secure these permits, substantial building modifications and site improvements may be required to comply with applicable building, fire, mechanical, and plumbing codes, and State and Federal disability access laws.

8. Construction plans shall be in substantial conformity to Exhibit "A." Changes, modifications, or alterations to the construction plans are prohibited unless appropriate application(s) or amendment(s) to this Permit have been granted.

9. All of the conditions contained in this Permit have been considered and were determinednecessary to make the findings required for approval of this Permit. The Permit holder is required to comply with each and every condition in order to maintain the entitlements that are granted by this Permit.

If any condition of this Permit, on a legal challenge by the Owner/Permittee of this Permit, is found or held by a court of competent jurisdiction to be invalid, unenforceable, or unreasonable, this Permit shall be void. However, in such an event, the Owner/Permittee shall have the right, by paying applicable processing fees, to bring a request for a new permit without the "invalid" conditions(s) back to the discretionary body which approved the Permit for a determination by that body as to whether all of the findings necessary for the issuance of the proposed permit can still be made in the absence of the "invalid" condition(s). Such hearing shall be a hearing de novo, and the discretionary body shall have the absolute right to approve, disapprove, or modify the proposed permit and the condition(s) contained therein.

The Owner/Permittee shall defend, indemnify, and hold harmless the City, its agents, 10. officers, and employees from any and all claims, actions, proceedings, damages, judgments, or costs, including attorney's fees, against the City or its agents, officers, or employees, relating to the issuance of this permit including, but not limited to, any action to attack, set aside, void, challenge, or annul this development approval and any environmental document or decision. The City will promptly notify Owner/Permittee of any claim, action, or proceeding and, if the City should fail to cooperate fully in the defense, the Owner/Permittee shall not thereafter be responsible to defend, indemnify, and hold harmless the City or its agents, officers, and employees. The City may elect to conduct its own defense, participate in its own defense, or obtain independent legal counsel in defense of any claim related to this indemnification. In the event of such election, Owner/Permittee shall pay all of the costs related thereto, including without limitation reasonable attorney's fees and costs. In the event of a disagreement between the City and Owner/Permittee regarding litigation issues, the City shall have the authority to control the litigation and make litigation related decisions, including, but not limited to, settlement or other disposition of the matter. However, the Owner/Permittee shall not be required to pay or perform any settlement unless such settlement is approved by Owner/Permittee.

AFFORDABLE HOUSING REQUIREMENTS:

11. Prior to the issuance of any building permits, the Owner/Permittee shall comply with the affordable housing requirements of the City's Inclusionary Affordable Housing Regulations (SDMC § 142.1301 et seq.).

AIRPORT REQUIREMENTS:

12. Prior to the issuance of any building permits, the Owner/Permittee shall grant an avigation easement to the San Diego County Regional Airport Authority as the operator of the San Diego International Airport for the purposes of aircraft operations, noise and other effects caused by the operation of aircraft, and for structure height if the same would interfere with the intended use of the easement. The Owner/Permittee shall use the avigation easement form provided by the San Diego County Regional Airport Authority.

13. Prior to submitting building plans to the City for review, the Owner/Permittee shall place a note on all building plans indicating that an avigation easement has been granted across the property to the airport operator. The note shall include the County Recorder's recording number for the avigation easement.

14. Prior to the issuance of any building permits, the Owner/Permittee shall provide a copy of the signed agreement [DS-503] and show certification on the building plans verifying that the structures do not require Federal Aviation Administration [FAA] notice for Determination of No Hazard to Air Navigation, or provide an FAA Determination of No Hazard to Air Navigation as specified in Information Bulletin 520

ENGINEERING REQUIREMENTS:

15. The Coastal Development Permit shall comply with all Conditions of the Final Map for the Tentative Parcel Map No. 1218406.

16. The project proposes to export 25 cubic yards of material from the project site. All excavated material listed to be exported, shall be exported to a legal disposal site in accordance with the Standard Specifications for Public Works Construction (the "Green Book"), 2009 edition and Regional Supplement Amendments adopted by Regional Standards Committee.

17. The drainage system proposed for this development, as shown on the site plan, is private and subject to approval by the City Engineer.

18. Prior to foundation inspection, the Owner/Permittee shall submit a building pad certification signed by a Registered Civil Engineer or a Licensed Land Surveyor, certifying that the pad elevation based on USGS datum is consistent with Exhibit 'A', satisfactory to the City Engineer.

19. Prior to the issuance of any building permits, the Owner/Permittee shall dedicate, and assure by permit and bond, the improvement of an additional 2.5 feet of the adjacent alley, satisfactory to the City Engineer.

20. Whenever street rights-of-way are required to be dedicated, it is the responsibility of the Owner/Permittee to provide the right-of-way free and clear of all encumbrances and prior easements. The Applicant must secure "subordination agreements" for minor distribution facilities and/or "joint-use agreements" for major transmission facilities.

21. Prior to the issuance of any construction permit, the Owner/Permittee shall enter into a Maintenance Agreement for the ongoing permanent BMP maintenance, satisfactory to the City Engineer.

22. The Owner/Permittee shall apply for a plumbing permit for the installation of appropriate private back flow prevention device(s), on each water service (domestic, fire and irrigation), in a manner satisfactory to the Public Utilities Director and the City Engineer. BFPDs shall be located above ground on private property, in line with the service and immediately adjacent to the right-of-way.

23. Prior to the issuance of any construction permit the Owner/Permittee shall submit a Water Pollution Control Plan (WPCP). The WPCP shall be prepared in accordance with the guidelines in Appendix E of the City's Storm Water Standards.

GEOLOGY REQUIREMENTS:

24. The Owner/Permittee shall submit a geotechnical investigation report or update letter that specifically addresses the proposed construction plans. The geotechnical investigation report or update letter shall be reviewed for adequacy by the Geology Section of the Development Services Department prior to issuance of any construction permits.

PLANNING/DESIGN REQUIREMENTS:

25. A topographical survey conforming to the provisions of the SDMC may be required if it is determined, during construction, that there may be a conflict between the building(s) under construction and a condition of this Permit or a regulation of the underlying zone. The cost of any such survey shall be borne by the Owner/Permittee.

26. Prior to the issuance of building permits, construction documents shall fully illustrate the incorporation of a roof-mounted photovoltaic system consisting of solar panels sufficient to generate at least 50 percent of the project's projected energy consumption, in accordance with Council Policy 900-14.

27. All private outdoor lighting shall be shaded and adjusted to fall on the same premises where such lights are located and in accordance with the applicable regulations in the SDMC.

TRANSPORTATION REQUIREMENTS

28. Owner/Permittee shall maintain a minimum of five (5) off-street parking spaces and one bicycle space on the property at all times in the approximate locations shown on the approved Exhibit "A." All on-site parking stalls and aisle widths shall be in compliance with requirements of the City's Land Development Code and shall not be converted and/or utilized for any other purpose, unless otherwise authorized by the appropriate City decision maker in accordance with the SDMC.

PUBLIC UTILITIES DEPARTMENT REQUIREMENTS:

29. At the time of Ministerial Review, the Owner/Permittee shall provide CC&Rs for the operation and maintenance of all private water and sewer facilities that serve or traverse more than a single condominium unit.

30. All proposed private water and sewer facilities located within a single lot are to be designed to meet the requirements of the California Uniform Plumbing Code and will be reviewed as part of the building permit plan check.

31. Prior to the issuance of any building permits, the Owner/Permittee shall apply for a plumbing permit for the installation of appropriate private back flow prevention device(s), on each water service (domestic, fire and irrigation), in a manner satisfactory to the Director of Public Utilities and the City Engineer. BFPDs shall be located above ground on private property, in line with the service and immediately adjacent to the right-of-way. The Public Utilities Department will not permit the required BFPDs to be located below grade or within the structure.

32. Prior to the issuance of any building permits, the Owner/Permittee shall assure, by permit and bond, the design and construction of all public water and sewer facilities are to be in accordance with established criteria in the most current City of San Diego Water and Sewer Design Guides.

33. No trees or shrubs exceeding three feet in height at maturity shall be installed within ten feet of any sewer facilities and five feet of any water facilities.

34. Prior to the issuance of any building permits, the Owner/Permittee shall assure, by permit and bond, to cap (abandon) at the property line any existing unused sewer lateral or replace in place.

35. Prior to the issuance of any building permits, the Owner/Permittee shall assure, by permit and bond, to remove (kill) at the main any existing unused water service.

INFORMATION ONLY:

- The issuance of this discretionary use permit alone does not allow the immediate commencement or continued operation of the proposed use on site. The operation allowed by this discretionary use permit may only begin or recommence after all conditions listed on this permit are fully completed and all required ministerial permits have been issued and received final inspection.
- Any party on whom fees, dedications, reservations, or other exactions have been imposed as conditions of approval of this Permit, may protest the imposition within ninety days of the approval of this development permit by filing a written protest with the City Clerk pursuant to California Government Code-section 66020.
- This development may be subject to impact fees at the time of construction permit issuance.

APPROVED by the Hearing Officer of the City of San Diego on May 21, 2014, and Resolution No. HO-XXXX.

Coastal Development Permit No. 1218367 May 21, 2014

AUTHENTICATED BY THE CITY OF SAN DIEGO DEVELOPMENT SERVICES DEPARTMENT

Laura C. Black, AICP Development Project Manager

NOTE: Notary acknowledgment must be attached per Civil Code section 1189 et seq.

The undersigned Owner/Permittee, by execution hereof, agrees to each and every condition of this Permit and promises to perform each and every obligation of Owner/Permittee hereunder.

APG Fund I, LLC. Owner/Permittee

By

John Shafer Manager

NOTE: Notary acknowledgments must be attached per Civil Code section 1189 et seq.

Hearing Officer Resolution No. HO-XXXX

TENTATIVE PARCEL MAP NO.1218406 MUIR FLATS PROJECT NO. 348058

WHEREAS, APG Fund I, LLC., Subdivider, and Metropolitan Mapping, Surveyor, submitted an application to the City of San Diego for a Tentative Parcel Map No. 1218406 for the demolition of the rear residence and detached garage, maintenance of the front residence and construction of a 2 unit condominium building, and to waive the requirement to underground existing offsite overhead utilities. The project site is located at 4945 and 4947 Muir Avenue in the RM-2-4 Zone, Coastal Height Limitation Overlay Zone, Coastal Overlay Zone (Non-Appealable Area), Ocean Beach Cottage Emerging District, Parking Impact Overlay Zone (Beach Impact Area), Residential Tandem Parking Overlay Zone, Airport Approach Overlay Zone, Airport Influence Area for the San Diego International Airport (SDIA), FAA Part 77 Notification Area, and the Ocean Beach Precise Plan and Local Coastal Program area. The property is legally described as Lots 36 and 37 in Block 10 of Ocean Beach Park according to Map No. 1167; and

WHEREAS, the Map proposes the Subdivision of a 0.115 acre site into one (1) lot for a 3 unit residential condominium conversion; and

WHEREAS, on April 15, 2014, the City of San Diego, as Lead Agency, through the Development Services Department, made and issued an Environmental Determination that the project is exempt from the California Environmental Quality Act [CEQA] (Public Resources Code section 21000 et. seq.) under CEQA Guideline Section 15303 (New Construction); and

-PAGE 1 OF 5-

there was no appeal of the Environmental Determination filed within the time period provided by San Diego Municipal Code Section 112.0520; and

WHEREAS, the project complies with the requirements of a preliminary soils and/or geological reconnaissance report pursuant to Subdivision Map Act sections 66490 and 66491(b)-(f) and San Diego Municipal Code section 144.0220; and

WHEREAS, the subdivision is a condominium project as defined in California Civil Code section 1351 and filed pursuant to the Subdivision Map Act. The total number of condominium dwelling units is three (3); and

WHEREAS, the requested underground waiver of the existing overhead facilities, qualifies under the guidelines of San Diego Municipal Code Section 144.0242, Waiver of the Requirements to Underground Privately Owned Utility Systems and Services Facilities in that: The conversion involves a short span of overhead facility (less than a full block in length) and would not represent a logical extension to an underground facility; and

WHEREAS, on May 21, 2014, the Hearing Officer of the City of San Diego considered Tentative Parcel Map No. 1218406, including the waiver of the requirement to underground existing offsite overhead utilities, and pursuant to San Diego Municipal Code section(s) 125.0440, 125.0444, and 144.0240 and Subdivision Map Act sections 66428 and 66474, received for its consideration written and oral presentations, evidence having been submitted, and testimony having been heard from all interested parties at the public hearing, and the Hearing Officer having fully considered the matter and being fully advised concerning the same; NOW THEREFORE,

-PAGE 2 OF 5-

BE IT RESOLVED by the Hearing Officer of the City of San Diego, that it adopts the

following findings with respect to Tentative Parcel Map No. 1218406:

1. The proposed subdivision and its design or improvement are consistent with the policies, goals, and objectives of the applicable land use plan (San Diego Municipal Code § 125.0440(a) and Subdivision Map Action §§ 66473.5, 66474(a), and 66474(b)).

The proposed development is consistent with the policies, goals, and objectives of the Ocean Beach Precise Plan. The proposed development is consistent with the surrounding developed residential area.

2. The proposed subdivision complies with the applicable zoning and development regulations of the Land Development Code, including any allowable deviations pursuant to the land development code 125.0440(b).

The proposed development is located within the RM-2-4 Zone, allowing for up to three residential units on the 5,000 square foot site. No deviations are requested as part of the proposed development.

3. The site is physically suitable for the type and density of development (San Diego Municipal Code § 125.0440(c) and Subdivision Map Act §§ 66474(c) and 66474(d)).

The site is physically suitable for the type and density proposed. The proposed development is located within the RM-2-4 Zone, allowing for up to three residential units on the 5,000 square foot site. No deviations are requested as part of the proposed development.

4. The design of the subdivision or the proposed improvements are not likely to cause substantial environmental damage or substantially and avoidably injure fish or wildlife or their habitat (San Diego Municipal Code § 125.0440(d) and Subdivision Map Act § 66474(e)).

The design of the proposed development is not likely to cause substantial environmental damage or substantially and avoidably injure fish or wildlife or their habitat as the proposed residential development is located in an urban, developed residential area.

5. The design of the subdivision or the type of improvement will not be detrimental to the public health, safety, and welfare (San Diego Municipal Code § 125.0440(e) and Subdivision Map Act § 66474(f)).

The proposed development as currently designed will not be detrimental to the public health, safety, and welfare. The proposed development will comply with all requirements of the State Water Resources Control Board and Municipal Storm Water Permit, Waste Discharge Requirements for Discharges of Storm Water Runoff Associate with Construction Activity. The proposed building will be reviewed by City staff for compliance with all relevant and applicable building, electrical, mechanical, and fire

-PAGE 3 OF 5-

codes to assure the structure will meet the current City regulations. Additionally, the permit controlling the development contains conditions addressing the project compliance with the City's regulations and policies, and other regional, state, and federal regulations to prevent detrimental impacts to the public health, safety, and welfare. Compliance with these regulations and project conditions would result in a development that will not be detrimental to the public health, safety, and welfare.

6. The design of the subdivision or the type of improvements will not conflict with easements acquired by the public at large for access through or use of property within the proposed subdivision (San Diego Municipal Code § 125.0440(f) and Subdivision Map Act § 66474(g)).

The proposed development does not contain any easements acquired by the public at large for access through or use of property within the proposed development.

7. The design of the proposed subdivision provides, to the extent feasible, for future passive or natural heating and cooling opportunities (San Diego Municipal Code § 125.0440(g) and Subdivision Map Act § 66473.1).

The proposed development will utilize photovoltaic systems to generate power for the residential units. Passive cooling is integrated into the proposed development by using cross ventilation, taking advantage of the coastal climate.

8. The decision maker has considered the effects of the proposed subdivision on the housing needs of the region and that those needs are balanced against the needs for public services and the available fiscal and environmental resources (San Diego Municipal Code § 125.0440(h) and Subdivision Map Act § 66412.3).

The proposed development is located within the Ocean Beach community which is an urban residential area. The proposed development will provide one additional residential unit from what is currently offered on the site. The proposed development will not impact environmental resources due to the urban developed location of the site.

9. The notices required by San Diego Municipal Code section 125.0431 have been given in the manner required (San Diego Municipal Code § 125.0444(a) and Subdivision Map Act §§ 66452.17; 66427.1).

The residential unit that will remain on site is vacant and has been vacant during the entire entitlement process; therefore, notification to resident/tenant was not required.

10. The project was not financed by funds obtained from a governmental agency to provide for elderly, disabled, or low income housing (San Diego Municipal Code § 125.0444(b)).

The proposed development is not financed by funds obtained from a governmental agency to provide for elderly, disabled, or low income housing. The proposed development is privately financed.

-PAGE 4 OF 5-

11. For any project that was developed to provide housing for the elderly, disabled or to provide low income housing, provisions have been made to perpetuate the use for which the project was developed (San Diego Municipal Code § 125.0444(c)).

The proposed development is a market rate residential development.

The above findings are supported by the minutes, maps, and exhibits, all of which are

herein incorporated by reference.

BE IT FURTHER RESOLVED, that based on the Findings hereinbefore adopted by the

Hearing Officer, Tentative Parcel Map No. 1218406, is hereby granted to APG Fund I, LLC.,

John Shafer, subject to the attached conditions which are made a part of this resolution by this

reference.

By

Laura C. Black, AICP Development Project Manager Development Services Department

ATTACHMENT: Tentative Parcel Map Conditions

Internal Order No. 24004222

HEARING OFFICER CONDITIONS FOR TENTATIVE PARCEL MAP NO. 1218406

MUIR FLATS - PROJECT NO. 348058

ADOPTED BY RESOLUTION NO. HO-XXXX on May 21, 2014

GENERAL

- 1. This Tentative Parcel Map will expire June 5, 2017.
- 2. Compliance with all of the following conditions shall be completed and/or assured, to the satisfaction of the City Engineer, prior to the recordation of the Final Map, unless otherwise noted.
- 3. Prior to the Tentative Parcel Map expiration date, a Final Map to consolidate the existing lots into one lot shall be recorded in the Office of the San Diego County Recorder.
- 4. Prior to the recordation of the Final Map, taxes must be paid on this property pursuant to Subdivision Map Act section 66492. To satisfy this condition, a tax certificate stating that there are no unpaid lien conditions against the subdivision must be recorded in the Office of the San Diego County Recorder.
- 5. The Final Map shall conform to the provisions of Coastal Development Permit No. 1218367
- 6. The Subdivider shall defend, indemnify, and hold the City (including its agents, officers, and employees [together, "Indemnified Parties"]) harmless from any claim, action, or proceeding, against the City and/or any Indemnified Parties to attack, set aside, void, or annul City's approval of this project, which action is brought within the time period provided for in Government Code section 66499.37. City shall promptly notify Subdivider of any claim, action, or proceeding and shall cooperate fully in the defense. If City fails to promptly notify Subdivider of any claim, action, or proceeding, or if City fails to cooperate fully in the defense, Subdivider shall not thereafter be responsible to defend, indemnify, or hold City and/or any Indemnified Parties harmless. City may participate in the defense of any claim, action, or proceeding if City both bears its own attorney's fees and costs, City defends the action in good faith, and

Project No. 348058 TM No. 1218406

-PAGE 1 OF 6-

Subdivider is not required to pay or perform any settlement unless such settlement is approved by the Subdivider.

AIRPORT

7. Prior to recordation of the Final Map, the Subdivider shall provide a valid "Determination of No Hazard to Air Navigation" issued by the Federal Aviation Administration [FAA].

CONDOMINUM CONVERSION

- 8. The Subdivider shall provide a Notice of Tenants Rights and Notices for Condominium Conversion, consistent with the Land Development Manual to be provided as follows:
 - a. For existing tenants, within ten days of the project application for the condominium conversion being deemed complete; or
 - b. For prospective tenants, upon application for the rental of a unit in the proposed condominium conversion.
- 9. The Subdivider shall provide each tenant, and each person applying for the rental of a unit in such residential real property, all applicable notices and rights now or hereafter required by the Subdivision Map Act.
- 10. The Subdivider shall provide the tenants a Notice of Application for a Public Report at least ten days prior to the submittal to the Department of Real Estate [DRB], pursuant to Subdivision Map Act section 66427.1(a).
- 11. The Subdivider shall provide each of the tenants of the proposed condominiums written notice of intention to convert at least 180 days prior to termination of tenancy due to the conversion or proposed conversion in conformance with Subdivision Map Act section 66427.1(a)(2)(E). The provisions of this subdivision shall not alter nor abridge the rights or obligations of the parties in performance of their covenants, including, but not limited to, the provision of services, payment of rent, or the obligations imposed by California Civil Code sections 1941, 1941.1 and 1941.2.
- 12. The Subdivider shall provide the tenants of the proposed condominiums with written notification within ten days or approval of a Final Map for the proposed conversion, in conformance with Subdivision Map Act section 66427.1(a)(2)(D).

Project No. 348058 TM No. 1218406

- 13. The Subdivider shall give each tenant a notice of termination of tenancy sixty days prior to being required to vacate the property. (San Diego Municipal Code § 125.0431(a)(4)).
- 14. The Subdivider shall provide each of the tenants of the proposed condominiums notification of their exclusive right to contract for the purchase of his or her respective unit upon the same terms and conditions that such unit will be initially offered to the general public or terms more favorable to the tenant, in conformance with Subdivision Map Act section 66427.1(a)(2)(F) and San Diego Municipal Code section 125.0431(a)(5). The right shall commence on the date the subdivision public report is issued, as provided in section 11018.2 of the Business and Professions Code, and shall run for a period of not less than 90 days, unless the tenant gives prior written notice of his or her intention not to exercise the right. (San Diego Municipal Code § 125.0431(a)(5)).
- 15. The Subdivider shall provide a copy of the Building Conditions Report to a prospective purchaser prior to the opening of an escrow account. (San Diego Municipal Code section 144.0504(c)).
- 16. Prior to the recordation of the Final Map, the Subdivider shall demonstrate conformance with the San Diego Municipal Code provisions for building and landscape improvements (San Diego Municipal Code § 144.0507), to the satisfaction of the City Engineer.

AFFORDABLE HOUSING

- 17. Prior to recordation of the Final Map, the Subdivider shall enter into a written agreement with the San Diego Housing Commission to pay the condominium conversion inclusionary affordable housing fee pursuant to the City's Inclusionary Affordable Housing Regulations (San Diego Municipal Code §§ 142.1301 et seq.).
- 18. Prior to the recordation of the Final Map, the Subdivider shall demonstrate conformance with the San Diego Municipal Code provisions for Coastal Overlay Zone Affordable Housing Replacement Regulations (San Diego Municipal Code §§ 143.0810 et seq.), to the satisfaction of the Development Services Department and the San Diego Housing Commission.

ENGINEERING

19. The following will be conditions of the Tentative Map Resolution that the Subdivider will need to satisfy/assure before the Final Map is recorded.

Project No. 348058 TM No. 1218406

-PAGE 3 OF 6-

- 20. The Subdivider shall ensure that all onsite utilities serving the subdivision shall be undergrounded with the appropriate permits. The Subdivider shall provide written confirmation from applicable utilities that the conversion has taken place, or provide other means to assure the undergrounding, satisfactory to the City Engineer.
- 21. Per the City of San Diego Street Design Manual-Street Light Standards, and Council Policy 200-18, the Subdivider will be required to install a new street light adjacent to the site on Muir Avenue at the west property line extended, to the satisfaction of the City Engineer.
- 22. The Subdivider shall install appropriate private back flow prevention devices on all existing and proposed water services (domestic, irrigation, and fire) adjacent to the project site in a manner satisfactory to the Water Department Director.
- 23. The Subdivider shall provide a letter, agreeing to prepare CC&Rs for the operation and maintenance of all private water and sewer facilities that serve or traverse more than a single condominium unit or lot.
- 24. The Subdivider shall underground any new service run to any new or proposed structures within the subdivision.
- 25. Conformance with the "General Conditions for Tentative Subdivision Maps," filed in the Office of the City Clerk under Document No. 767688 on May 7, 1980, is required. Only those exceptions to the General Conditions which are shown on the Tentative Parcel Map and covered in these special conditions will be authorized. All public improvements and incidental facilities shall be designed in accordance with criteria established in the Street Design Manual, filed with the City Clerk as Document No. RR-297376.

MAPPING

- 26. "Basis of Bearings" means the source of uniform orientation of all measured bearings shown on the map. Unless otherwise approved, this source shall be the California Coordinate System, Zone 6, North American Datum of 1983 [NAD 83].
- 27. "California Coordinate System" means the coordinate system as defined in Section 8801 through 8819 of the California Public Resources Code. The specified zone for San Diego County is "Zone 6," and the official datum is the "North American Datum of 1983."

Project No. 348058 TM No. 1218406

-PAGE 4 OF 6-

28. The Final Map shall:

- a. Use the California Coordinate System for its "Basis of Bearing" and express all measured and calculated bearing values in terms of said system. The angle of grid divergence from a true median (theta or mapping angle) and the north point of said map shall appear on each sheet thereof. Establishment of said Basis of Bearings may be by use of existing Horizontal Control stations or astronomic observations.
- b. Show two measured ties from the boundary of the map to existing Horizontal Control stations having California Coordinate values of First Order accuracy. These tie lines to the existing control shall be shown in relation to the California Coordinate System (i.e., grid bearings and grid distances). All other distances shown on the map are to be shown as ground distances. A combined factor for conversion of grid-to-ground distances shall be shown on the map.

GEOLOGY

29. Prior to the issuance of a grading permit, the Subdivider shall submit a geotechnical report prepared in accordance with the City of San Diego's "Guidelines for Geotechnical Reports," satisfactory to the City Engineer.

INFORMATION:

- The approval of this Tentative Map by the Hearing Officer of the City of San Diego does not authorize the subdivider to violate any Federal, State, or City laws, ordinances, regulations, or policies including but not limited to, the Federal Endangered Species Act of 1973 and any amendments thereto (16 USC § 1531 et seq.).
- If the Subdivider makes any request for new water and sewer facilities (including services, fire hydrants, and laterals), the Subdivider shall design and construct such facilities in accordance with established criteria in the most current editions of the City of San Diego water and sewer design guides and City regulations, standards and practices pertaining thereto. Off-site improvements may be required to provide adequate and acceptable levels of service and will be determined at final engineering.
- Subsequent applications related to this Tentative Map will be subject to fees and charges based on the rate and calculation method in effect at the time of payment.

Project No. 348058 TM No. 1218406

- Any party on whom fees, dedications, reservations, or other exactions have been imposed as conditions of approval of the Tentative Map, may protest the imposition within ninety days of the approval of this Tentative Map by filing a written protest with the San Diego City Clerk pursuant to Government Code sections 66020 and/or 66021.
- Where in the course of development of private property, public facilities are damaged or removed, the Subdivider shall at no cost to the City, obtain the required permits for work in the public right-of-way, and repair or replace the public facility to the satisfaction of the City Engineer (San Diego Municipal Code § 142.0607.

Internal Order No. 24004222

Project No. 348058 TM No. 1218406



THE CITY OF SAN DIEGO

Date of Notice: April 15, 2014

NOTICE OF RIGHT TO APPEAL ENVIRONMENTAL DETERMINATION

DEVELOPMENT SERVICES DEPARTMENT

SAP No. 24004222

PROJECT NAME/NUMBER: Muir Flats / 348058

COMMUNITY PLAN AREA: Ocean Beach

COUNCIL DISTRICT: 2

LOCATION: 4947 Muir Avenue, San Diego, California 92107

PROJECT DESCRIPTION: COASTAL DEVELOPMENT PERMIT and TENTATIVE PARCEL MAP for the demolition of a single-dwelling residence and garage and the construction of a 2-unit, 1,513-square-foot condominium building. In addition, an existing single-dwelling residence will remain on the project site. The project is located at 4947 Muir Avenue. The land use designation for the project site is Residential per the community plan. Furthermore, the project site is located within the RM-2-4 zone, the Coastal Height Limit Overlay Zone, the Parking Impact Overlay Zone (Coastal and Beach Impact Area), the Residential Tandem Parking Overlay Zone, the Coastal Overlay Zone (non-appealable 2), and the Ocean Beach Community Plan. (LEGAL DESCRIPTION: Lots 36 and 37, Map 1167).

ENTITY CONSIDERING PROJECT APPROVAL: City of San Diego Hearing Officer

ENVIRONMENTAL DETERMINATION: Categorically exempt from CEQA pursuant to CEQA State Guidelines, Sections 15303 (New Construction).

ENTITY MAKING ENVIRONMENTAL DETERMINATION: City of San Diego

STATEMENT SUPPORTING REASON FOR ENVIRONMENTAL DETERMINATION: The

City of San Diego conducted an environmental review that determined that the project would not have the potential for causing a significant effect on the environment in that the project is consistent with the community plan and the applicable zone. The project would not result in any significant environmental impacts. The project meets the criteria set forth in CEQA Section 15303 which allows for the construction of a multi-family residential structure totaling no more than six dwelling units in urbanized areas. Furthermore, the exceptions listed in 15300.2 would not apply.

ATTACHMENT 09


DEVELOPMENT PROJECT MANAGER: MAILING ADDRESS: PHONE NUMBER:

Laura Black 1222 First Avenue, MS501, San Diego, CA 92101 619.236.6327

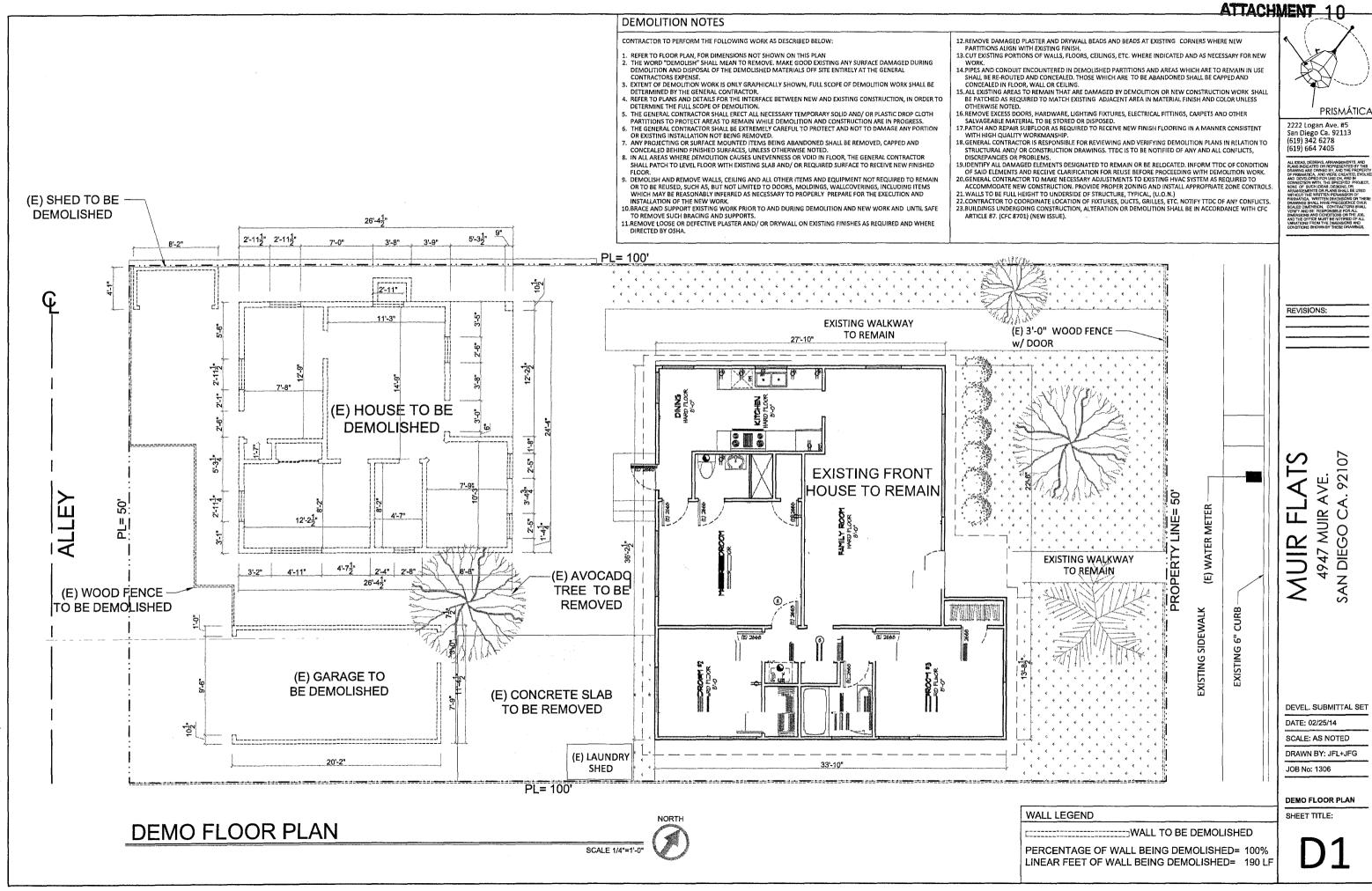
On April 14, 2014 the City of San Diego made the above-referenced environmental determination pursuant to the California Environmental Quality Act (CEQA). This determination is appealable to the City Council. If you have any questions about this determination, contact the City Development Project Manager listed above.

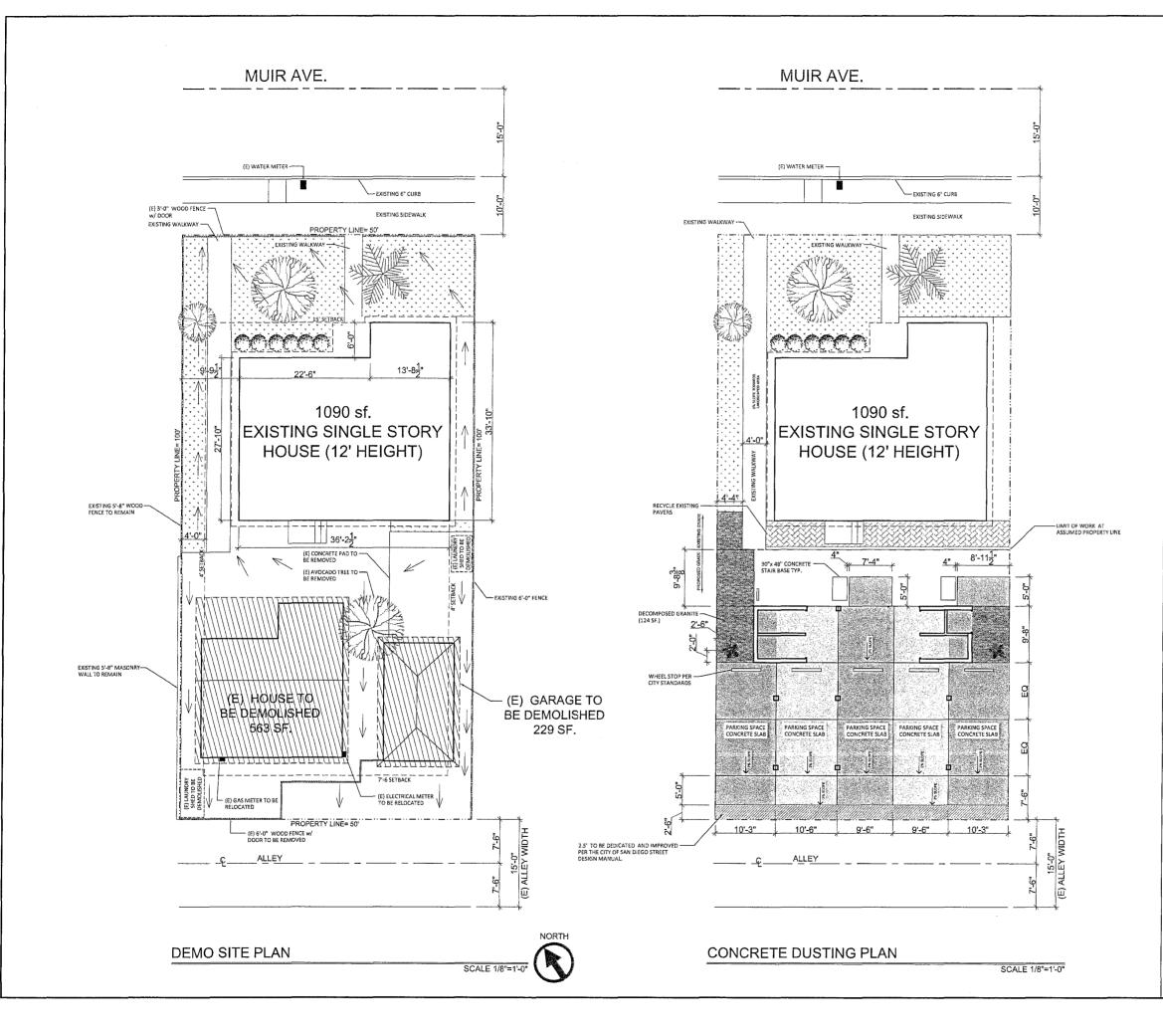
Applications to appeal CEQA determination made by staff (including the City Manager) to the City Council must be filed in the office of the City Clerk within 10 business days from the date of the posting of this Notice (April 29, 2014). The appeal application can be obtained from the City Clerk, 202 'C' Street, Second Floor, San Diego, CA 92101.

This information will be made available in alternative formats upon request.



		ATTAC	HMENT 10
			PRISMÁTICA 2222 Logan Ave. #5 San Diego Ca. 92113 (619) 342 6278 (619) 664 7405
	PROJECT DATA		AL DEAS DESIGNS, APPANEEMENTS, AM DENNIS ARE OWNED BY AND THE PROPERTY OF REMARKING AND MALE AND THE PROPERTY AND
FLOOR PLANS LANS N 1949 JILT IN 1916 1950 51,485 SF.	PROPERTY OWNER: STRUCT, ENGINEER: DESIGNERS: PROJECT LOCATION: ASSESSOR PARCEL No: LEGAL DESCRIPTION: YEAR BUILT: ZONE USE: PARCEL AREA: FAR: BUILDING AREA: GROSS AREA: DISTURBED AREA: PROPOSED HEIGHT: PARKING REQUIREMENT:	APG FUND LLLC 20 PACIFICA, STE. 450 IFWINE CA. 25818 949-645-5528 DODD AND ASSOCIATES 2020 HANCOCK ST. STE. B SAN DIEGO, CA. 92110 PRISMATICA 2222 LOGAN AVE. #5 SAN DIEGO, CA. 92113 4947 MUIR AVE. SAN DIEGO CA. 92107 448-212-20-00 LOTS-36 & 37 / MAP 1167 COUNTY: SAN DIEGO SBDVN: OCEAN BEACH PARK FRONT (E) 3 BEDROOM HOUSE= 1950 REAR (E) 1 CAR GARAGE= 1949 REAR (E) 1 CAR GARAGE= 1949 REAR (E) CAR GARAGE= 1949 REAR UNITS= PROPOSED RM-24 5,000 SF. 70% OCEAN BEACH PLANNED AREA (FOOT NOTE #29 CH13.ART1.DIV4) 60x100= 5,000 SF.(70)= 3,500 MAX FLOOR AREA EXISTING HOUSE APPROX: 1,080 SF. GROUND FLOOR APPROX: 97 SF. 2ND FLOOR APPROX: 105 SF. GROUND FLOOR APPROX: 105 SF. GROUND FLOOR APPROX: 105 SF. GROUND FLOOR APPROX: 105 SF. GROUND FLOOR APPROX: 105 SF. TOTAL BLDG, APPROX: 13,491 SF. APPROX: 1,437 S.F. 28-6° 3.5= 4 SPACES	MUIR FLATS 4947 MUIR AVE. SAN DIEGO CA. 92107
THAT THE CTURE(S) AVIATION ON 77.15 (a) CFR PART 77,	PARKING REQUIREMENT: PROPOSED PARKING: EXISTING USE: PROPOSED USE: OCCUPANCY CONSTRUCTION TYPE: SPRINKLERS: VEAR BUILT: SETBACKS: DISCRETIONARY PERMIT REQUIRED: OVERLAY ZONES: DEFERRED SUBMITTAL: GEOLOGIC HAZARD:	3.5= 4 SPACES SPACES RESIDENTAL RESIDENTAL RESIDENTAL RESIDENTAL RESIDENTAL RESIDENTAL RESIDENTAL RESIDENTAL COASTAL DEVELOPMENT COASTAL DEVELOPMENT COASTAL DEVELOPMENT COASTAL DEVELOPMENT COASTAL DEVELOPMENT COASTAL DEVELOPMENT COASTAL DEVELOPMENT COASTAL OVERLAY (NON-APPEALABLE AREA 2), COASTAL HEIGHT LIMIT. PARKING IMPACT- BEACH AND COASTAL RESIDENTIAL TANDEM, AND HISTORIC DISTRICT FIRE SPRINKLER SYSTEM CATEGORY 52	DEVEL, SUBMITTAL SET DATE: 02/25/14 SCALE: AS NOTED DRAWN BY: JFL+JFG JOB No: 1306 COVER SHEET / INFO SHEET / INFO SHEET / SHEET TITLE: TS





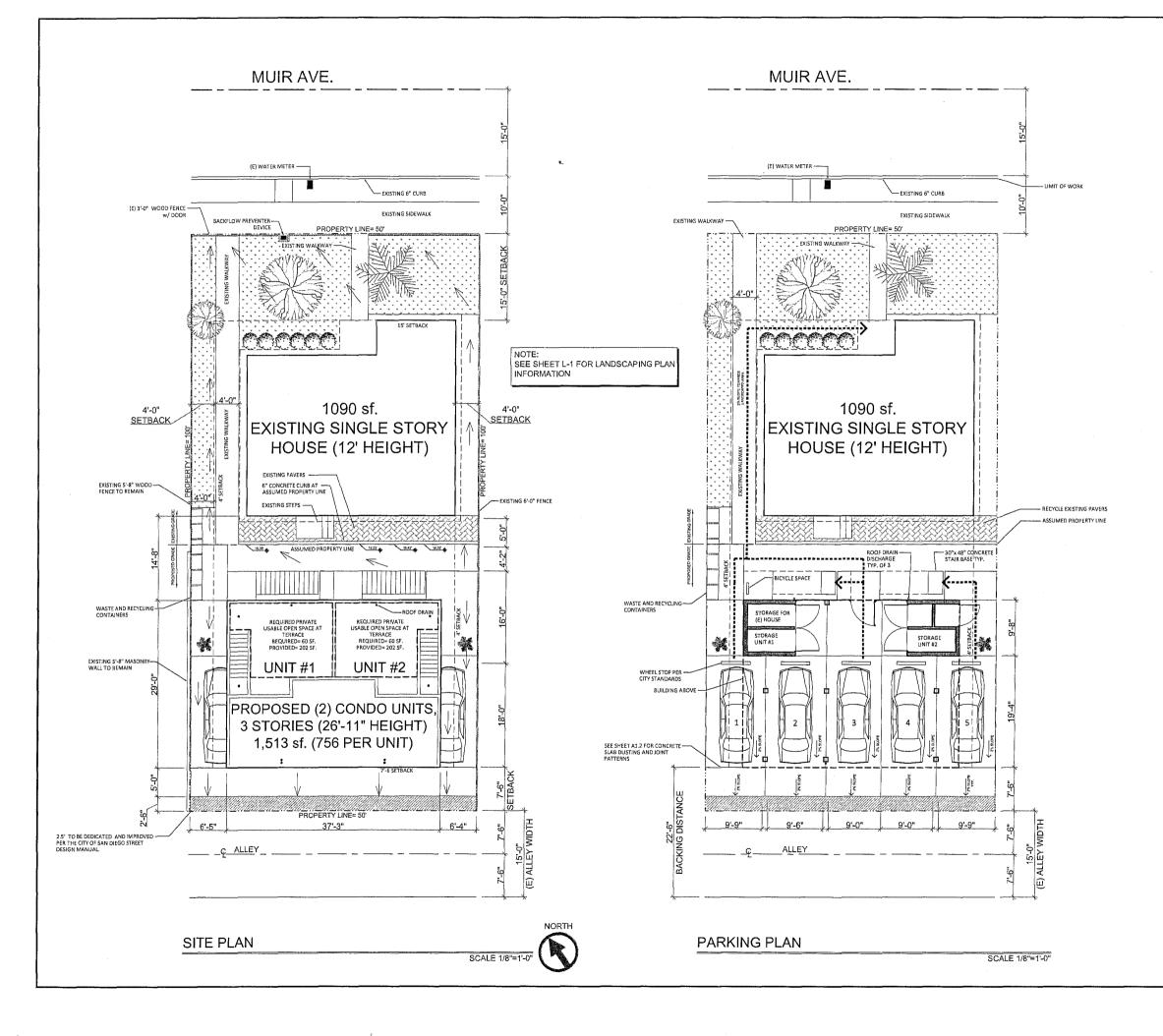
GENERAL SITE NOTES THE SITE PLAN IS FOR GENERAL SITE REFERENCE ONLY. REFER TO CATTACHNENTY **O** CONSTRUCTION DOCUMENTS FOR COMPLETE SCOPE OF WORK. MINOR ALTERATIONS TO EXISTING ELECTRICAL, WATER, PHONE AND OTHER EXISTING UTILZES ON THE SITE ARE PROPOSED. BEFORE COMMENCING ANY SITE FOUNDATION OR SLAB CUTTING OR EXCAVATION THE CONTRACTOR SHALL VERIPY LOCATIONS OF ALL SITE UTILITIES, DIMENSIONS AND CONDITIONS. THESE INCLUDE BUT ARE NOT LIMITED TO PROPERTY LINES, SETBACK LOCATION TO ALL NEW OR EXISTING WALLS, EASEMENTS (IF ANY), EXISTING SITE UTILITIES, INCLUDING WATER, SEWER, GAS AND ELECTRICAL LINES AND ANY OTHER NEW OR EXISTING SITE TEMS WHICH COULD AFFECT IN ANY WAY THE CONSTRUCTION OF THE BUILDING, FLAG OR OTHERWISE MARK ALL LOCATIONS OF SITE PROPERTY LINES, EASEMENTS (IF ANY) UNDERGOUND UTILITIES, AND DAIDICATE UTILITY TYPE. ALL CONDITIONS OR DIMENSIONS ON THESE PLANS SHALL BE VERIFED IN THE FIELD BY THE GENERAL CONTRACTOR WITH ACTUAL SITE CONDITIONS, WRITTEN DIMENSIONS SHALL TAKE PRECEDENCE OVER SCALED DIMENSIONS AND SHALL BE VERIFIED ON THE JOB SITE. ON-SITE VERIFICATION OF ALL DIMENSIONS AND CONDITIONS SHALL TAKE PRECEDENCE OVER SCALED DIMENSIONS AND SHALL PRISMÁTICA 2222 Logan Ave. #5 San Diego Ca. 92113 (619) 342 6278 (619) 664 7405 CONDITIONS SHALL BE THE SOLE RESPONSIBILITY OF THE GENERAL CONTRACTOR AND SUBCONTRACTORS. ALL IDEAS, DESIGNS, ARRANGEMENTS, AND PLANS INDICATED OR REPRESENTED BY THEI DRAWING ARE OWNED BY, AND THE PROPER OF PRISMATICA, AND WERE CREATED EVOL AND DEVELOPED FOR USE ON, AND IN CONNECTION WITH, THE SPECIFIED PROJEC NORE OF SUCH IDEAS, DESIGNS, OR THE CONTRACTOR OR SUB-CONTRACTOR SHALL NOTIFY THE DESIGNER IF ANY THE CONTRACTOR OR SUB-CONTRACTOR SHALL NOTIFY THE DESIGNER IF ANY CONFLICTS OR DISCREPANCY OCCURS BETWEEN THIS INFORMATION ON THIS PLAN AND ACTUAL FIELD CONDITIONS. DO NOT PROCEED WITH WORK IN CONFLICT WITH THESE DRAWING UNTIL WRITTEN OR VERBAL INSTRUCTIONS ARE ISSUED BY THE DESIGN OFFICE. PROTECT AND MARK ALL EXISTING BUILDING STRUCTURES THAT ARE NOT PART OF THE SCOPE, AND MARK PERIMETER OF CONSTRUCTION ZONE. LOCATE REFUSE BIN AT APPROVED ON-SITE LOCATION. CONTRACTOR SHALL DISPOSE OF ALL SITE REFUSE AT CITY-APPROVED LOCATIONS. ARRANGEMENTS OR PL. WITHOUT THE WRITTEN PRISMÄTICA. WRITTEN DRAWINGS SHALL HAVE SCALED DIMENSION. C VERFY AND BE RESPO VERIFY AND BE RESPONSIBLE FOR ALL DIMENSIONS AND CONDITIONS ON THE JOB AND THE DFFICE MUST BE NOTIFIED OF ALL VARIATIONS FROM THE DIMENSIONS AND DEVIDENT OUTPIL DUTY FOR DRIVING CO. SITE NOTES PROVIDE BUILDING ADDRESS NUMBERS, VISIBLE AND LEGIBLE FROM STREET OR ROAD FRONTING THE PROPERTY PER FHPS POLICY P-00-6 (UFC 901,4.4) NO EXISTING OR PROPOSED BASEMENTS. NO EXISTING OR PROPOSED BASEMENTS. NO EXISTING OR PROPOSED BASEMENTS. NO ACCESS GATE SHALL SWING OPEN INTO THE MUIR AVE. RIGHT-OF-WAY PRIOR TO THE ISSUANCE OF ANY CONSTRUCTION PERMIT THE SUBDIVIDER SHALL SUBMIT A WATER POLLUTION CONTROL PLAN (WPCP). THE WPCP SHALL BE PREPARED IN ACCORDANCE WITH THE GUIDELINES IN APPENDIX E OF THE CITYS STORM WATER STANDARDS. ALL CONDUNINUMS REQUIRE A HOME OWNERS ASSOCIATION TO MANAGE THE MAINTENANCE OF THE UTILITIES A MINIMUM OF (S) AUTOMOBILE SPACES (S PROVIDED) AND 1 BICYCLE SPACE ARE REQUIRED BY THE LAND DEVELOPMENT CODE: ALL ON SITE PARKING STALLS AND AISLE WIDTH SHALL BE IN COMPLIANCE WITH REQUIRENTS OF THE CITY'S LAND AISLE WIDTH SHALL DE IN COM SHALL NOT BE REVISIONS: ALL ON GIVE PARTING STALLS ON ADDA BOLE WITH GOALE DE IN COMPENSION WITH REQUIREMENTS OF THE CITY'S LAND DEVELOPMENT CODE AND SHALL NOT BE CONVERTED AND/ OR UTILIZED FOR ANY OTHER PURPOSE, UNLESS OTHERWISE AUTHORIZED IN WRITING BY THE DEVELOPMENT SERVICE DIRECTOR. LEGEND PROPERTY LINE -----WAI KWAY 92107 _____ PROPOSED BUILDING OUTLINE S Ă EXISTING BUILDING OUTLINE AVE. ROOF OUT INE -----Ŕ SEWER LINE 4947 MUIR / N DIEGO CA Ш WATERLINE $\rightarrow \rightarrow$ (E) DIRECTION LOT DRAINAGE MUIR EXISTING LANDSCAPING SAN PROPOSED PERMEABLE PAVERS PROPOSED DECOMPOSED GRANITE OR COBBLE GROUND COVER PER LANDSCAPE PLANS EXISTING TREE DEVEL. SUBMITTAL SET DATE: 02/25/14 PALM TREE (SEE LANDSCAPE PLANS) SCALE: AS NOTED

JOB No: 1306 DEMO AND DUSTING SITE PLAN

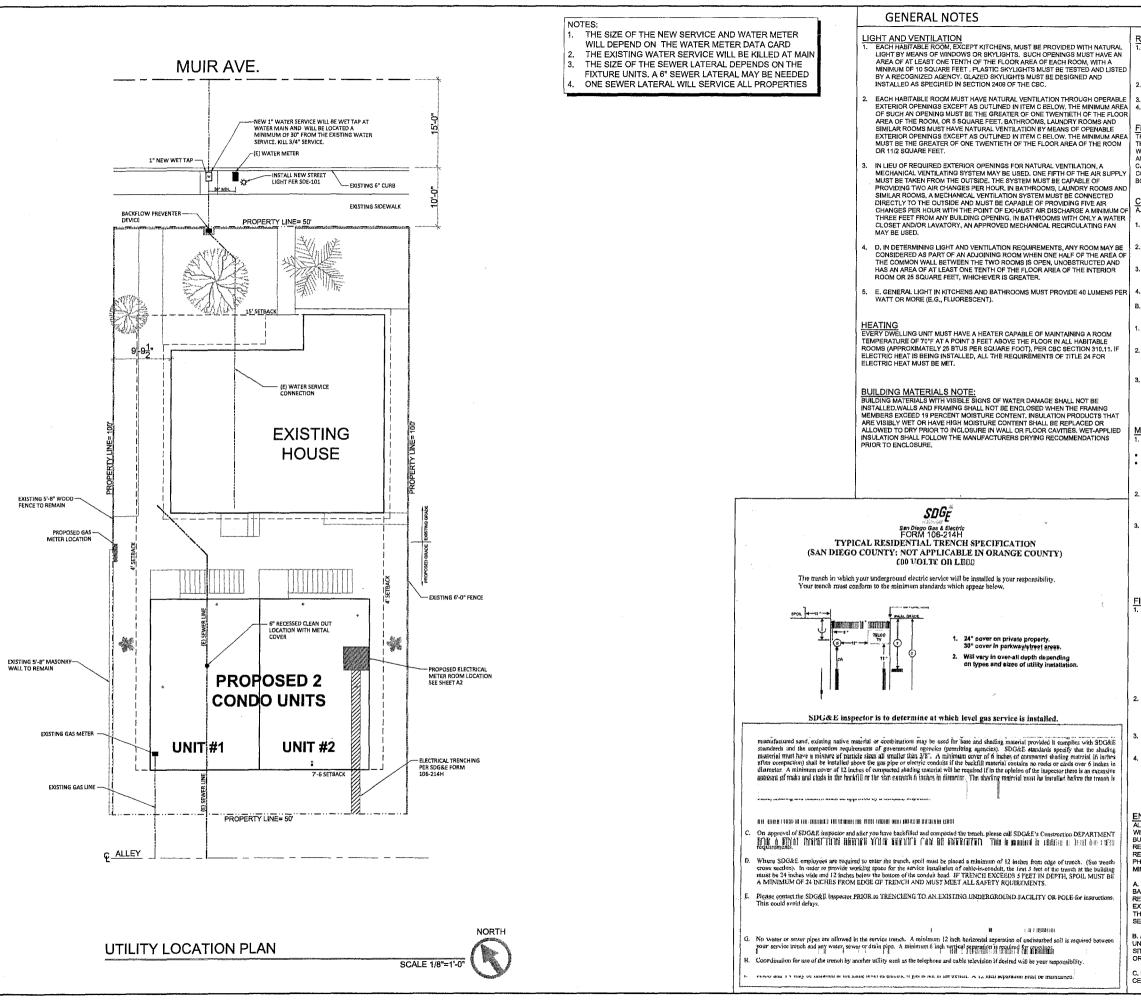
DRAWN BY: JFL+JFG

SHEET TITLE:

A1



SITE N	OTES		·····	
SITE NOTES PROVIDE BUILDING ADDRESS NUMBERS, VISIBLE AND LEGIBLE FIGURATION ROAD FRONTING THE PROPERTY PER FHPS POLICY P-006 (UFC 801.4.4) NO EXISTING OR PROPOSED BUS STOPS ON THE SITE. NO EXISTING OR PROPOSED EASEMENTS. NO FIRE HYDRANTS WITHIN 600 FEET NO ACCESS GATE SHALL SWING OPEN INTO THE MUIR AVE. RIGHT-OF-WAY PRIOR TO THE ISSUANCE OF ANY CONSTRUCTION PERMIT THE SUBDIVIDER SHALL SUBMIT A WATER POLLUTION CONTROL PLAN (WPC). THE WPCP SHALL BE PREPARED IN ACCORDANCE WITH THE GUIDELINES IN APPENDIX E OF THE CITYS STORM WATER FOLLOWARDS. ALL CONDOMINIUMS REQUIRE A HOME OWNERS ASSOCIATION TO MANAGE THE MAINTENANCE OF THE UTILITIES A MINMUM OF (5) AUTOMOBILE SPACES (5 PROVIDED) AND 1 BICYCLE SPACE ARE REQUIRED BY THE LAND DEVELOPMENT CODE AND 1 BICYCLE SPACE ARE REQUIRED BY THE LAND DEVELOPMENT CODE AND 5 HALL NOT BE CONVERTED AND OR UTILIZED FOR ANY OTHER PURPOSE AULIESS ON FLALL NOT BE CONVERTED AND OR UTILIZED FOR ANY OTHER PURPOSE AULIESS ON FLALL NOT BE AUTHORIZED IN WRITING BY THE DEVELOPMENT SERVICE DIRECTOR.				PRISMÁTICA 2222 Logan Ave. #5 San Diego Ca. 92113 (619) 342 6278 (619) 664 7405
LEGEN	D			ALANS ROBCATED ON REPRESENTED AT THE DRAWING ARE DWILE DY ALON'THE ROBCITLY CAN DRAWL OF DWILE DY, AND DRAWL CONNECTION WITT, THE SERVICED PROJECT CONNECTION WITT, THE SERVICED PROJECT WARNAGE REVITS OF RANG SINLI SE USED WITHOUT THE WITTEN REPRESENCE OF RE SEALED DURANT, CONTRACTOR SINLI SEALED DURANGEN, CONTRACTORS SINLI SEALED DURANGEN, CONTRACTORS SINLI SEALED DURANGEN, CONTRACTORS SINLI VERY AND BE REPORTING FOR AL WARTONS FROM THE DURANGEN AND NOT THE OFFICIENTS IN SCIENCES OF AND AND THE OFFICIENTS IN SCIENCES OF AND VERY AND BE REPORTING OF ALL ARE WARTONS FROM THE DURANGEN AND CONTRICTORS SIGN BY THESE OFFICIENTS
	PROPERTY LINE			ARRANGEMENTS OR PLANS SHALL BE USED WITHOUT THE WRITTEN PERMISSION OF PRISMATICA, WRITTEN DEMISSIONS ON THESE DRAWINGS SHALL HAVE PRECEDENCE OVER
	WALKWAY			SCALED DIMENSION, CONTRACTORS SHALL VERIEY AND BE RESPONSIBLE FOR ALL DIMENSIONS AND CONDITIONS ON THE JOB, AND THE OFFICE MUST BE NOTIFIED OF ALL
	PROPOSED BUILDING	GOUTLINE		VARIATIONS FROM THE DIMENSIONS AND CONDITIONS SHOWN BY THESE DRAWINGS.
	PARKING ACCESS RO	DUTE		
	EXISTING BUILDING	DUTLINE		· ·
$\rightarrow \rightarrow \rightarrow$	DIRECTION LOT DRA	INAGE		
	STRUCTURAL COLUN	IN		
	EXISTING LANDSCAPING			REVISIONS:
	EXISTING PAVERS			
	PROPOSED DECOMPOSED GRANITE OR COBBLE GROUND COVER PER LANDSCAPE PLANS			
and the second sec	EXISTING TREE			
	PALM TREE (SEE LANDSCAPE PLANS)			TS 2107
	CAR/PARKING SPACE			AUIR FLA 4947 MUIR AVE N DIEGO CA. 9:
	CAPE REQUI	·····		> ₹
	IRED LANDSCAPE			s –
ADDIT	IONAL AREA	REQUIRE	MENTS	
25% OF F.A.R IS FOR PARKING	RESERVED	.25 x 3,5	600= 875 SF.	
15% OF LOT AR			00= 750 SF. MIN.	
RESERVED FOR PRIVATE EXTER	RIOR OPEN SPACE	COVER/	AGE N. DIMENSION	
60 SF. PER UNIT MIN. OF 6'				DEVEL. SUBMITTAL SET
	PAR			DATE: 02/25/14
ТҮРЕ	AMOUNT OF UNITS	PARKING RATIO	TOTALS	SCALE: AS NOTED
1 BED CONDO UNIT	2	1.75	3.5	DRAWN BY: JFL+JFG
*(E) HOUSE	1	1.75	1.75	JOB No: 1306
	OTAL PARKING REQUIRED 5.25			SITE AND PARKING PLAN
TOTAL PARKING PROPOSED 5				SHEET TITLE:
NOTE: *=PARKING REQUIREMENTS ARE FOR CONDOMINIUM CONVERSION PER TABLE 142-05C AND LDC 142.0525 OF THE SAN DIEGO MUNICIPAL CODE.				Λ1 1
PROVIDED 1 BICYCLE SPACE				
PROVIDED				



ROOF

- A ALL BOOES MUST BE DESIGNED WITH A MINIMUM SLOPE OF 1/4-INCH IN 12 A ALL ROOFS MUST BE DESIGNED WITH A MINIMUM SLOPE OF 1/4-I/V-H IN 12 I/V-HES TO ASSURE DRANAGE, UNLESS ROOFS ARE SLOPED TO DRANN OVER ROOF DEGES, ROOF DRAINS MUST BE INSTALLED AT EACH LOW POINT, WHERE ROOF DRAINS ARE REQUIRED, OVERFLOW DRAINS MUST BE PROVIDED AND CONNECTED TO INDEPENDENT DRAIN LINES.
- ALL ROOF DRAINS SHALL BE PROVIDED WITH THE MEANS TO PREVENT ACCUMULATION OF LEAVES AND DEBRIS
- THE ENTIRE ROOF SHALL BE COVERED WITH A CLASS A ROOFING ASSEMBLY. A BADIANT BARRIER IS REQUIRED

FLASHING NOTE THIS PLAN DOES NOT PROVIDE COMPLETE FLASHING AND WATERPROOFING DETAILS. THE DESIGNERS DO NOT REPRESENT THEMSELVES TO BE EXPERTS IN THE FIELD OF WATERPROOFING. IT SHALL BE THE RESPONSIBILITY OF THE GENERAL CONTRACTOR AND/OR THE ROOFING SUBCONTRACTOR TO PROVIDE THE NECESSARY STANDARD OF CARE, WORKMANSHIP, AND MATERIALS TO COMPLETE THE ROOF IN A WATERTIGHT CONDITION. ROOF DRAINAGE SHALL NOT BE ALLOWED TO RUN BEHIND ANY FACIA BOARDS OR ONTO THE EXTERIOR FINISH OF THE STRUCTURE

CEILING HEIGHTS A. CEILINGS CAN BE CATEGORIZED AS FOLLOWS:

- LEVEL CEILINGS ARE CEILINGS OCCURRING AT ONE HEIGHT ONLY THROUGHOUT
- SLOPED CEILINGS ARE CEILINGS OCCURRING AT ONE OR MORE RATES OF VERTICAL RISE FOR A GIVEN HORIZONTAL RUN.
- CLIPPED CEILINGS ARE A COMBINATION OF A LEVEL CEILING AND SLOPED
- FURRED CEILINGS ARE LEVEL CEILINGS OCCURRING AT MORE THAN ONE HEIGHT
- B. HABITABLE ROOMS MUST HAVE A LEVEL CEILING HEIGHT OF AT LEAST 7 FEET 6 INCHES EXCEPT AS OUTLINED BELOW.
- LEVEL CEILING HEIGHT FOR EXPOSED BEAM CEILING MEMBERS IS DEPENDENT ON MEMBER SPACING.
- WHERE EXPOSED BEAM CEILING MEMBERS ARE SPACED LESS THAN 48 INCHES ON CENTER THE MINIMUM CEILING HEIGHT IS TO BE MEASURED FROM THE BOTTOM OF THE MEMBERS.
- SLOPED OR CLIPPED CEILINGS REQUIRE 7 FEET 6 INCHES MINIMUM HEIGHT IN AT LEAST ONE-HALE OF THE ENTIRE FLOOR AREA OF THE HABITABLE BOOM: 7 FEET LEASI UNE-HALF OF THE ENTINE FLOOR AREA OF THE HABITABLE BOUND FTFE FOR A NON HABITABLE ROOM. ANY PART OF A ROOM HAVING A CEILING HEIGHT OF LESS THAN 5 FEET WILL NOT BE CONSIDERED TO CONTRIBUTE TO THE REQUIRED FLOOR AREA OF THE ROOM.

- MECHANICAL NOTES: 1. MECHANICAL EXHAUST FANS FROM BATHROOMS SHALL COMPLY WITH THE FOLLOWING
- ENERGY STAR COMPLIANT AND DUCTED TO TERMINATE OUTSIDE OF BUILDING COMPROLED BY READILY ACCESSIBLE HUMIDISTAT- UNLESS FAN FUNCTION AS COMPROLED BY READILY ACCESSIBLE HUMIDISTAT- UNLESS FAN FUNCTION AS CAPABLE OF ADJUSTMENT BETWEEN RELATIVE HUMIDITY RANGE OF 50% TO 80
- A MECHANICAL EXHAUST SYSTEM, SUPPLY SYSTEM OR COMBINATION THEREOF SHALL BE INSTALLED FOR EACH DWELING UNIT TO PROVIDE WHOLE BUILDING VENTILATION WITH OUTDOOR AIR COMPLYING WITH ASHRAE STANDARD 62.2 2007 AS ADOPTED BY THE CALLEORNIA ENERGY COMISION
- AN INTERNITTENLY OR CONTINUOUSLY OPERATING LOCAL MECHANICAL EXHAUST SYSTEM (WITH OUTDOOR AIR) SHALL BE INSTALLED IN EACH KITCHEN AND BATHROOM COMPLYING WITH ASHRAE STANDARD 62.2.2007 AS ADOPTED BY THE CALIFORNIA ENERGY COMISION. INTERMITENT LOCAL VENTILATION BT THE CALIFORNIA ENERGY COMISION. INTERNITENT COAL VENTION EXHAUST AIRFLOW RATES SHALL BE 50 CFM. IN BATHROOMS AND 100 CFM. IN KITCHENS, CONTINOUS LOCAL VENTILATION EXHAUST AIRFLOW RATES SHALL BE 20 CFM. IN BATHROOMS AND 5 AIR CHANGES PER HOUR IN KITCHENS BASED ON KITCHEN VOLUME.

- FIRE PROTECTION 1. WINDOWS (GLAZING): EXTERIOR WINDOWS, WINDOW WALLS, GLAZED DOORS, AND GLAZED OPENINGS WITH IN EXTERIOR DOORS SHALL BE INSULATED GLASS (DUAL GLAZED) UNITS WITH ONE TEMPERED PANE, OR GLASS BLOCK UNITS. OR HAVE A FIRE RESISTANCE RATING OF NOT LESS THAN 20MIN. VMVI. WINDOW FRAMES MUST HAVE WELDED CORNERS TO PREVENT GLASS FROM FALLING OUT WITH FLAME IMPINGEMENT AND METAL REINFORCING IN THE INTERLOCK AREA TO DESEMBLY WINDOWS COOK OF COMPONED OF AUX DURING UNDITED TO METAL PREVENT WINDOWS FROM OPENING OR FALLING UNEXPECTEDLY.IN ADDITION PREVENT WINDOWS FROM OPENING OR FALLING UNEXPECTEDLY IN ADDITION VINYL WINDOWS MUST HAVE A LABEL SHOWING THEY ARE CERTIFIED TO ANSI/AAMA/NWWDA 101/J.S.2-97 STRUCTURAL REQUIREMENTS. AN EXCEPTION EXIST THAT THE BUILDING OFFICIAL MAY ALLOW DUAL GLAZING WOUT A TEMPERED PANE IN MODERATE HAZARD SEVERITY ZONES WHEN THERE IS A FUE MODIFICATION ZONE OF AT LEAST 100 'WIDE. INSULATION: PAPER FACED INSULATION IS PROHIBITED IN ATTIC OR OTHER VENTULATED SPACES, BUILDING CODE 92.1.711A.1, DUE TO THE POTENTIAL OF EMBERS IGNITING PAPER. FOL BACKED OR UN FACED FIBERGLASS BATTS AND BLANKETS ARE BETTER SUITED TO CONDITIONS CONTENTS AND FOR THE POTENTIAL.
- EINDERGRAMMENT RECEIPTION ON ACCOUNT ACCOUNT ACCOUNT ACTION ACCOUNT ACTION ACCOUNT ACCOUNTA ACCOUNT AC
- EXTERIOR DOORS: EXTERIOR DOORS MUST BE OF APPROVED NON-COMBUSTIBL CONSTRUCTION, OR SOLID CORE WOOD NOT LESS THAN 1-3/8" THICK, OR HAVE FIRE PROTECTION RATING OF NO LESS THAN 20MIN. ROOPS: ROOPS SHALL HAVE MINIMUM CLASS 'A ROOF COVERING, IN ROOF COVERINGS WHERE THE PROFILE CREATES SPACE BETWEEN THE ROOF COVERING AND ROOF SHALL HAVE MINIMUM ESPACES SHALL BE CONSTRUCTED TO COVERING AND ROOF SHALL HAVE ANTIMIC THE SPACES SHALL BE CONSTRUCTED TO COVERING AND ROOF SHALL HAVE AVENUES OF SPACES BETWEEN THE ROOF COVERING AND ROOF SHALL HAVE AVENUES OF SPACES BETWEEN THE ROOF PREVENT THE INTRUSION OF FLAMES AND EMBERS, BE FIRESTOPPED WITH PREDICTION THE INTRUSION OF FLAMES AND EMBERS, BE FIRESTOPPED WITH
- APPROVED MATERIALS OR HAVE ONE LAYER OF NO. 72 ASTM CAP SHEET INSTALLED OVER THE COMBUSTIBLE SHEATHING

ENERGY CONSERVATION ALL NEW RESIDENTIAL CONSTRUCTION AND ADDITIONS ARE REQUIRED TO COMPLY WTH CALFORNIA ENERGY EFFICIENCY STANDARDS FOR LOW-RISE RESIDENTIAL BUILDINGS CONTAINED IN TITLE 24, FART 6 OF THE CALFORNIA CODE OF REGULATIONS. A NUMBER OF COMPLIANCE METHODS ARE DESCRIBED IN A RESIDENTIAL MANUAL AVAILABLE FROM THE CALIFORNIA ENERGY COMMISSION PHONE 1-800-772-3300, ALL COMPLIANCE METHODS MUST MEET THE FOLLOWING MINIMUM REQUIREMENTS:

A INSULATION MUST BE INSTALLED SO AS TO PROVIDE A CONTINUOUS HEAT LOSS BARRIER FOR CEILINGS, WALLS AND FLOORS, DETAILS ON PLANS SHALL INDICATE TH REQUIRED "R' FACTOR, TYPICALLY R-30 FOR CEILINGS IN CLIMATE ZONE 7 AND 10, ALL EXTERIOR WALLS MUST HAVE A MINIMUM OF R-19 INSULATION, UPON COMPLETION OI THE INSTALLATION, AN INSULATION INSPECTION MUST BE MADE BY DEVELOPMENT SERVICES BEFORE THE INSULATION IS COVERED UP.

B. ALL MANUFACTURED DOORS AND WINDOW OPENINGS TO THE EXTERIOR, OR TO B. ALL IMATORACIONED BOORS AND WINDOW OPENINGS TO THE EXTENDING, OR TO UNCONDITIONED AREAS, MUST BE CERTIFIED AS MEETING AR LEAKAGE STANDARD. SITE-BUILT DOORS AND WINDOWS MUST BE FULLY WEATHER-STRIPPED, GASKETED OR OTHERWISE TREATED TO LIMIT LOSS OF HEAT FROM OCCUPIED AREAS.

C, MANUFACTURED FENESTRATION (GLAZING) PRODUCTS MUST BE LABELED WITH CERTIFIED U-VALUE AND INFILTRATION CERTIFICATION.

HMENT 1.0
' prismática
2222 Logan Ave. #5 San Diego Ca. 92113 (619) 342 6278 (619) 664 7405

ATTA

REVISIONS:

107 S 92] ш 1 \geq Ā ٢ UIR LL \mathbf{O} Ο Σ $\mathbf{\mathcal{D}}$ Õ DIEC 47 49 SAN

DEVEL. SUBMITTAL SET

DATE: 02/25/14

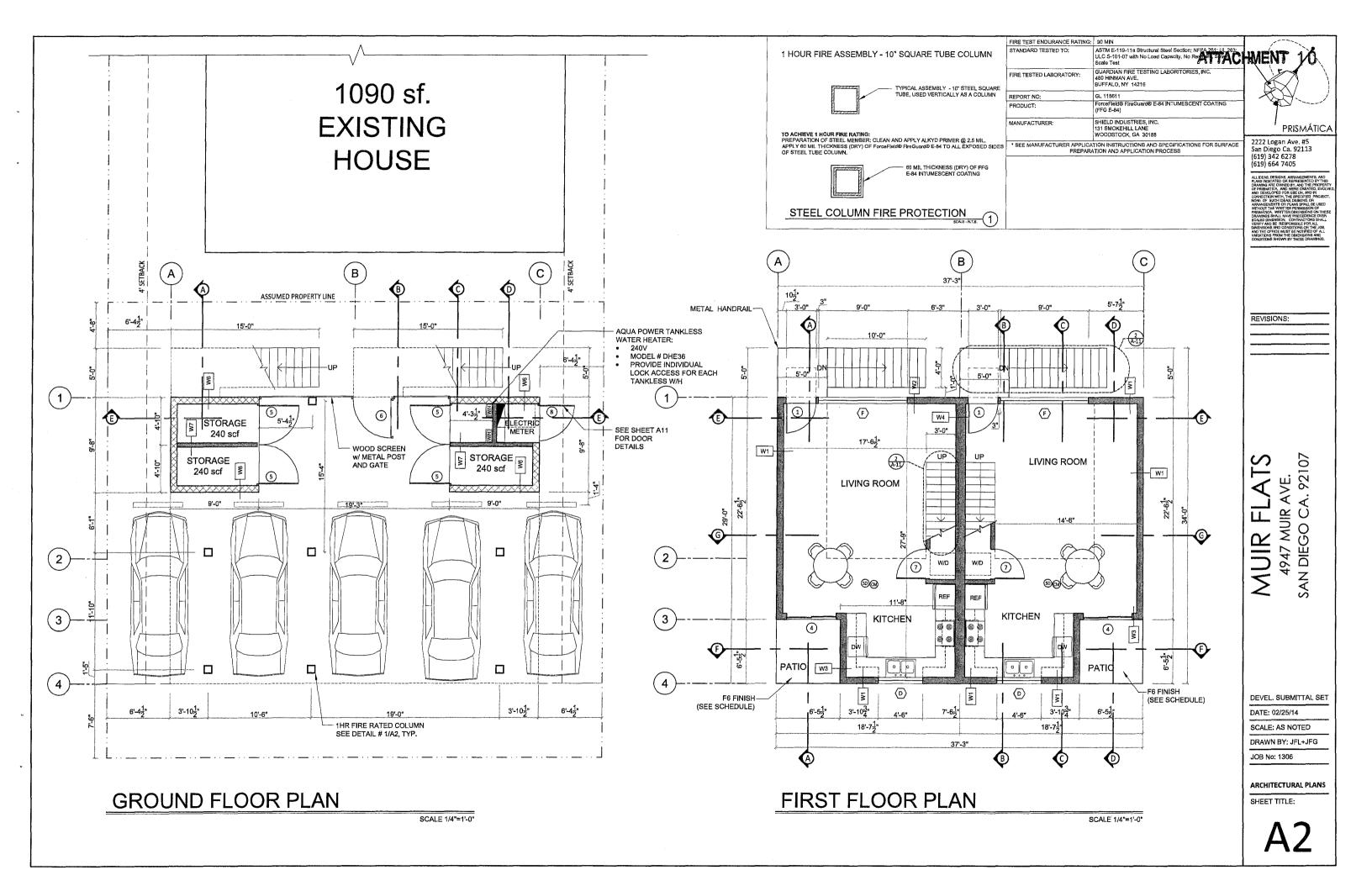
SCALE: AS NOTED

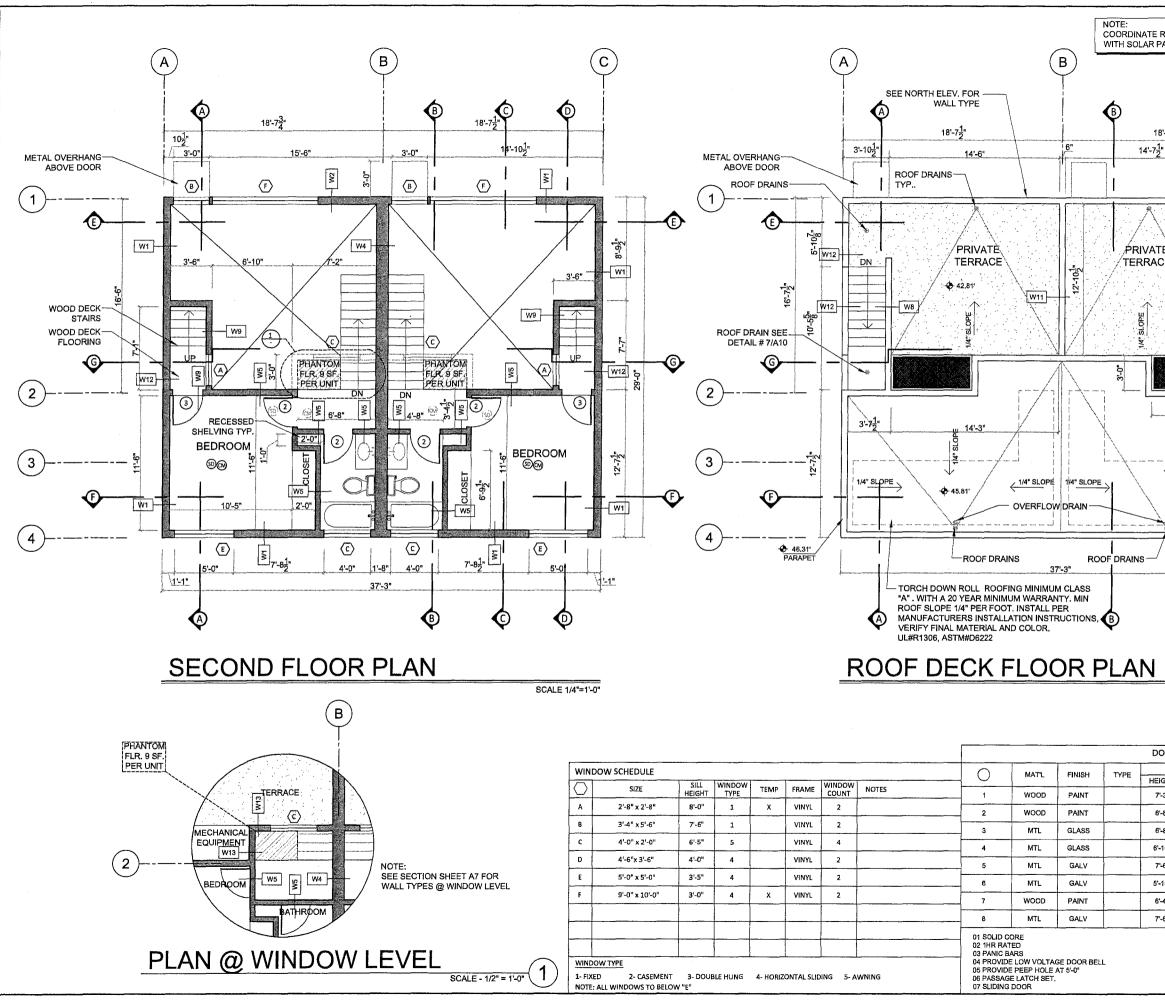
DRAWN BY: JFL+JFG

JOB No: 1306

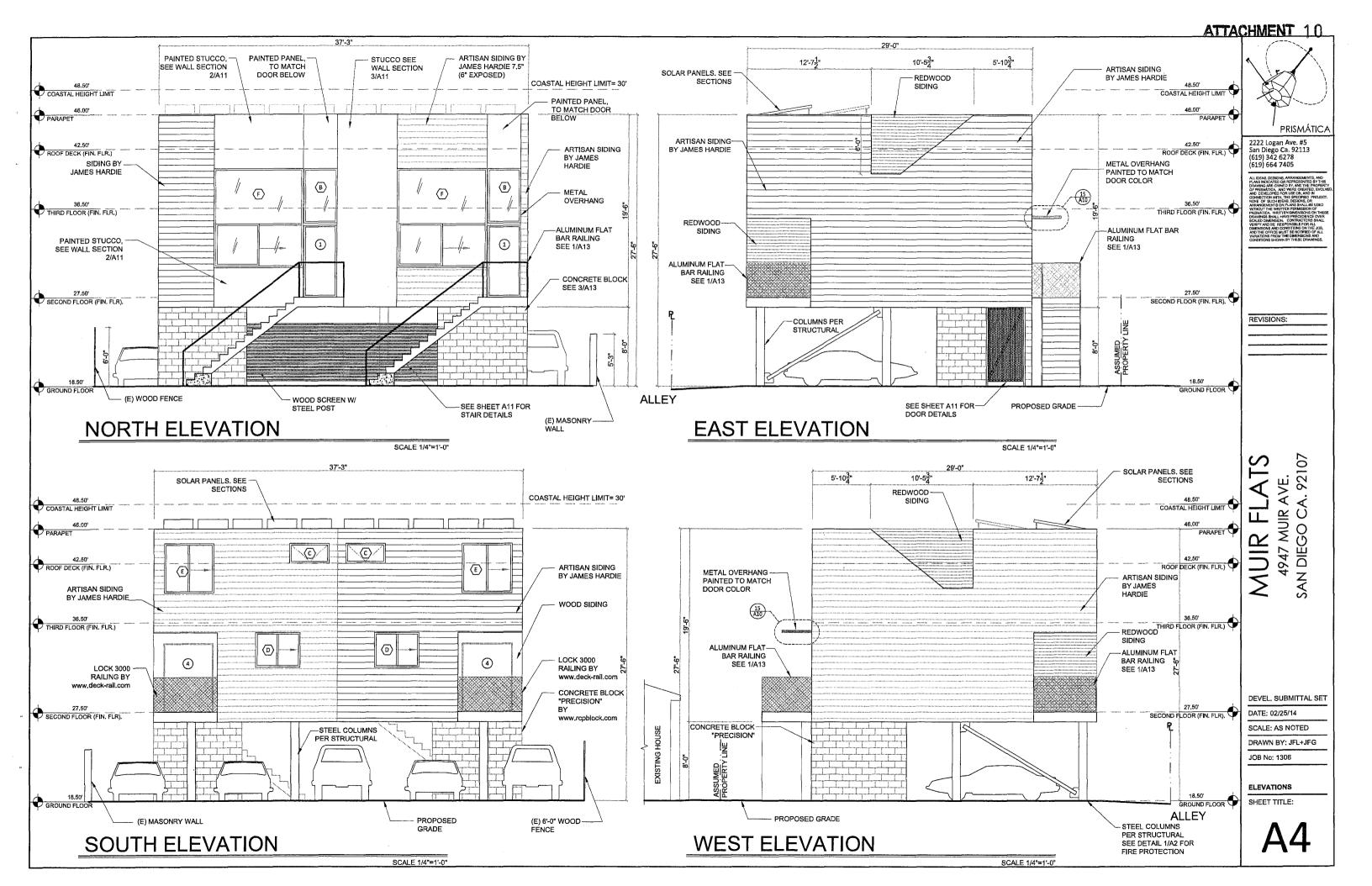
UTILITY SITE PLAN

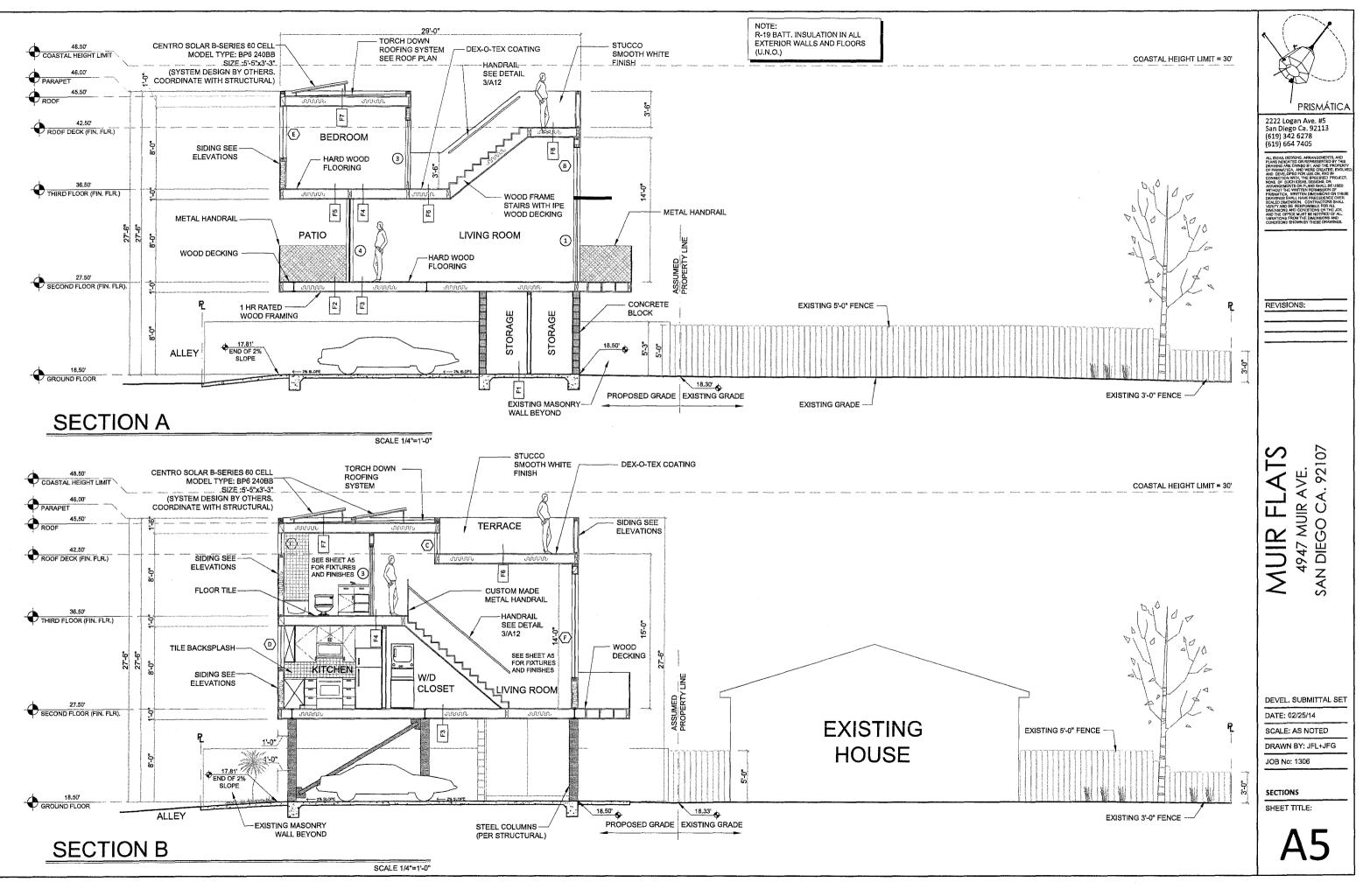
SHEET TITLE:

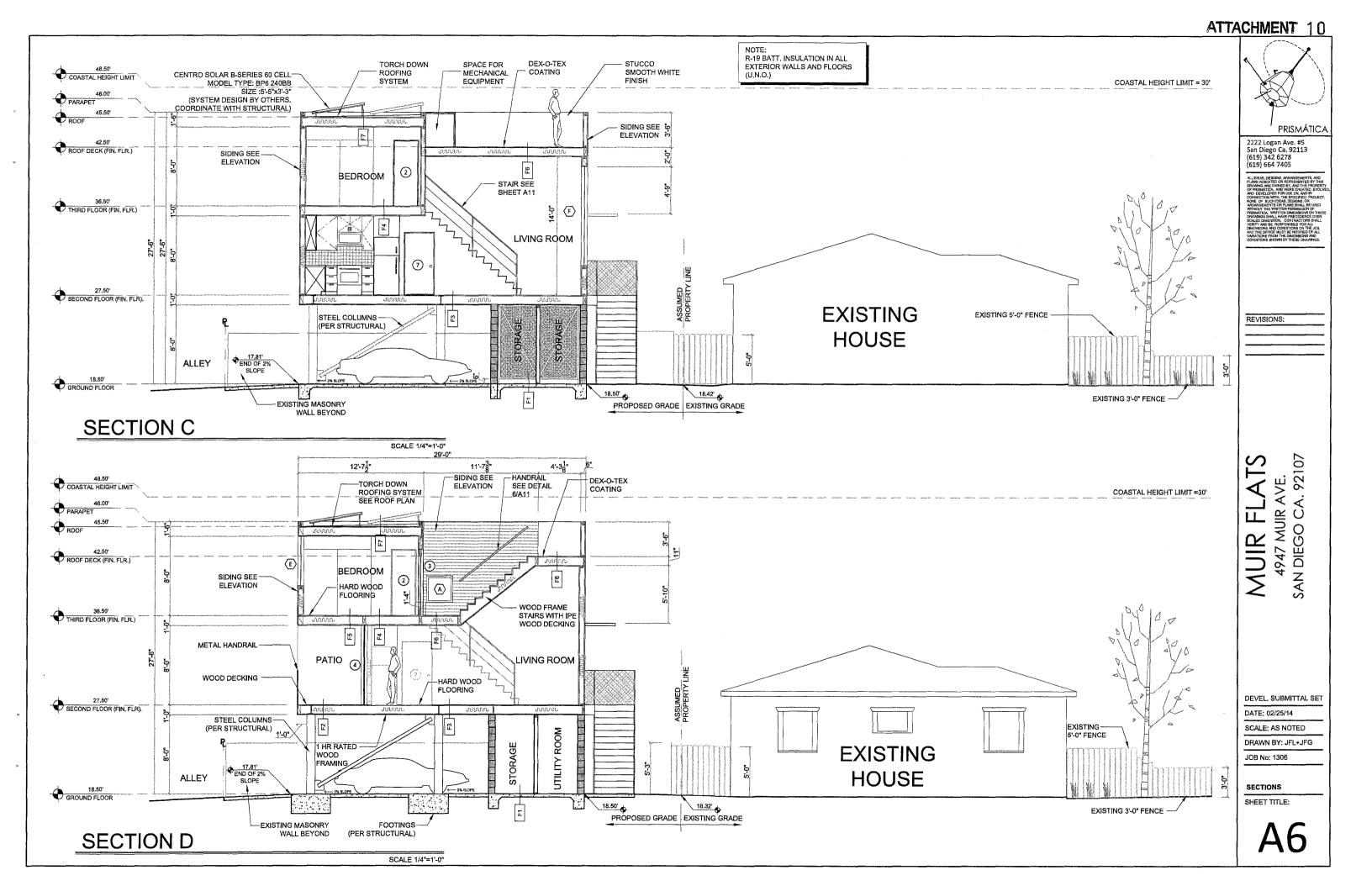


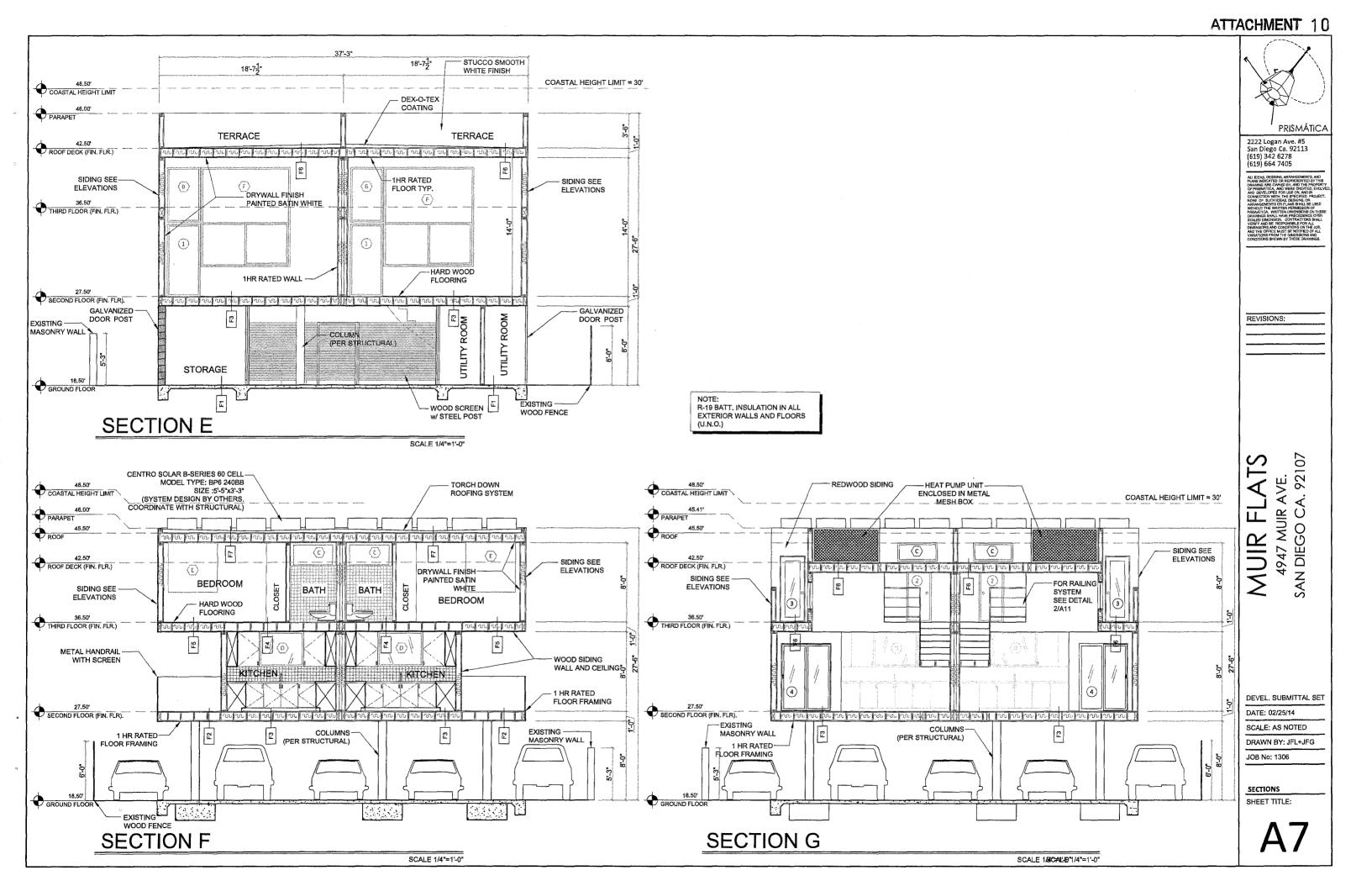


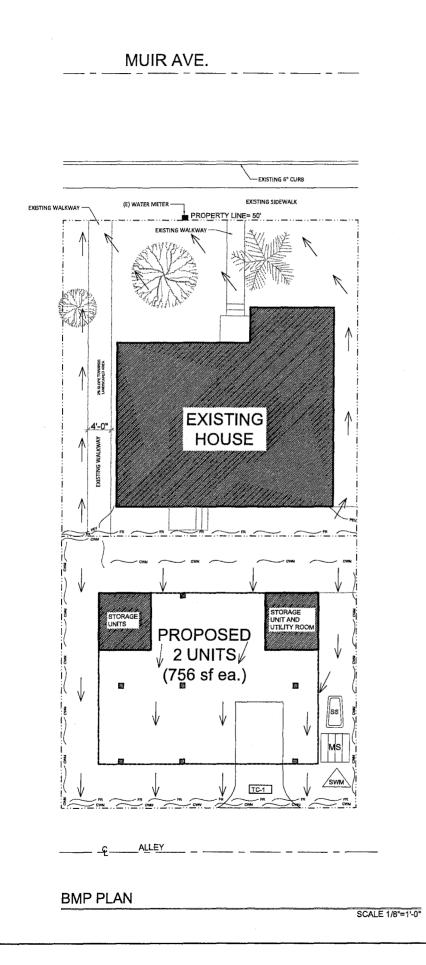
ROOFING INSTAL PANEL INSTALLAT		Ç		ATTAC	HMENT 10
€ B-7 ¹ / ₂ I I TE CE	3-9"		- 46.31' YARAPET		PRISMÁTICA 2222 Logan Ave. #5 San Diego Ca. 92113 (619) 342 6278 (619) 664 7405 ALMENGING PROVIDENT AND DRAWING ARECIMENT AND AND AND AND AND AND DRAWING ARECIMENT AND AND AND AND AND AND AND ALMENGING AND
6'-111 ¹ B ⁻ -112 ¹ B ⁻		W12 	MESH SCREE	RAME W/ METAL N (GALVANIZED) RICAL PLANS	REVISIONS:
	I/4" SLOPE		FOR SOLAR MAKE AND M INFORMATIC	IODEL	MUIR FLATS 4947 MUIR AVE. SAN DIEGO CA. 92107
OOR SCHEDULE		HARDWA	RE	REMARKS	
IGHT WIDTH	THICK	TYPE	MAT'L STAINLESS		
'-3" 3'-0"	1-3/4"	EGRESS	STEEL-BRUSHED STAINLESS	01,10	DEVEL. SUBMITTAL SET
'-8" 2'-6"	1-1/2"	PRIVACY	STEEL-BRUSHED	01,12	DATE: 02/25/14 SCALE: AS NOTED
10" E' 0"	1-1/2"	PRIVACY	STEEL-BRUSHED STAINLESS	09,11	DRAWN BY: JFL+JFG
-10" 5'-0"	1-1/2*	PRIVACY	STEEL-BRUSHED	09, 07	JOB No: 1306
4'-0"	-	SECURITY	STEEL-BRUSHED STAINLESS	13	
-10" 4'-0"	-	SECURITY	STEEL-BRUSHED	13	ARCHITECTURAL PLANS DOOR SCHEDULE
'-4" 3'-0" '-6" 3'-6"	1-1/2"	PRIVACY	STEEL-BRUSHED STAINLESS	01,12	WINDOW SCHEDULE SHEET TITLE:
08 PR 09 1* I 10 CE 11 EN 12 BEI 13 LO	INSULATED 1 NTURY HANE TRY LATCH S D AND BATH CKABLE GAT	R DEADBOLT EMPERED CL DLESET;SCHL SET W/ KEYED KNOB SCHLA E LATCH;STAI	ISTEEL-BRUSHED EAR GLASS AGE #F60 CEN 625 DEAD BOLT; SCHL GE. ITEM #F40 LAT NLEY NATIONAL HA LOCK STAINLESS S	AGE S- SERIES 619 NDWARE #CD620	A3








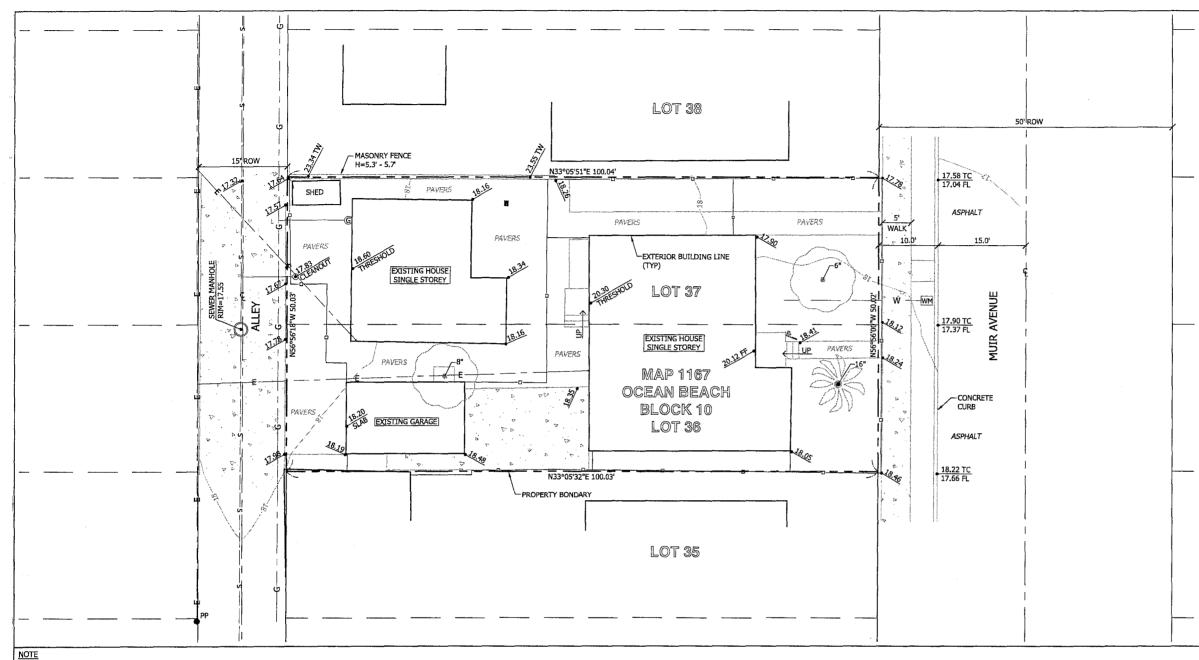




.,



ATTA(CHMENT 10
VICINITY MAP	
SITE LOCATION SITE LOCATION SUB-	PRISMATICA PRISMATICA 2222 Logan Ave. #5 San Diego Ca. 92113 (619) 342 6278 (619) 664 7405 ALLECAS DESIGNS, AND WEIGHTERS, DEVLED, AND RELOCATE DAMENDAL PERFORMANCE AND RELOCATE DAMENDAL PERFORMANCE DEMONS AND RELOCATION OF THE DEMONSTRATION OF THE DAMENDAL DAMENDAL PERFORMANCE AND CONTENTS SECURITIES OF THE DAMENDAL PERFORMANCE AND CONTENTS SECURITIES DAMENDAL PERFORMANCE
STORMWATER MANAGEMENT NOTES	
 DURING THE RAINY SEASON FROM OCTOBER 1ST TO APRIL 30TH THE AMOUNT OF EXPOSED SOIL ALLOWED AT ONE TIME SHALL NOT EXCEED THAT WHICH CAN BE ADEQUATELY PROTECTED WITHIN 48 HOURS OF A PREDICTED RAIN. 125% OF ALL NEEDED BMP MATERIALS SHALL BE STORED ONSITE YEAR-ROUND TO ALLOW FULL DEPLOYMENT AND INSTALLATION WITHIN 48 HOURS OF A PREDICTED RAIN. THE PROPERTY OWNER SHALL COMPLY WITH ALL APPLICABLE STORMWATER REGULATIONS AT ALL TIMES. THE BMPS THAT HAVE BEEN INCORPORATED INTO THIS PLAN SHALD BE IMPERMENTED AND MAINTAINED TO PREVENT ONSITE EROSION AND TO PREVENT DISCHARGES OF POLLUTANTS FROM LEAVING THE STE. MAINTENANCE OF BMPS IS THE RESPONSIBILITY OF THE PROPERTY OWNER AND FAILURE TO PROPERLY INSTALL OR MAINTAIN THE BMPS MAY RESULT IN ENFORCEMENT ACTION BY THE COUNTY OF SAN DIEGO OR OTHERS. IF INSTALLED BMPS FAIL, THEY MUST BE REPAIRED OR REPLACED WITH AN ACCEPTABLE ALTERNATE AS SOON AS IT IS SAFE TO DO SO. 	REVISIONS:
 PERIMETER SEDIMENT CONTROL BMPs SHALL BE INSTALLED IMMEDIATELY AFTER THE AREA TO BE GRADED IS BRUSHED OR CLEARED, BUT PRIOR TO THE START OF GRADING OPERATIONS. 	
 EROSION CONTROL BMPs USED FOR SLOPE STABILIZATION SHALL BE INSTALLED AS SOON AS THE FINISHED SLOPES ARE COMPLETE. 	
6. A PERIMETER BMP INSPECTION IS REQUIRED ON THE FIRST DAY OF GRADING.	VTS E. 2107
POST CONST. BMP	
OWNER'S CERTIFICATE POST CONSTRUCTION BMPS WE THE UNDERSIGNED AS OWNER(S) OF THE PROPERTY DESCRIBED AS: MUIR AVE, APN 448-212-20-00 UNDERSTAND THAT IN ACCORDANCE WITH THE SAN DIEGO MUNICIPAL CODE, LAND DEVELOPMENT MANUAL - STORM WATER STANDARDS, THIS PROJECT IS REQUIRED TO IDENTIFY POLLUTANTS FROM THE PROJECT AREA AND INCORPORATE "SITE DESIGN" AND "SOURCE CONTROL" BMPS I CERTIFY TO THE BEST OF KNOWLEDGE, POLLUTANTS ANTICIPATED BY THE PROPOSED LAND USE ARE AS FOLLOWS: SEDIMENTS NUTRIENTS, TRASH AND DEBRIS OXYGEN DEMANDING SUBSTANCES OIL AND GREASE BACTERIA AND VIRUSES	MUIR FL 4947 MUIR SAN DIEGO CA
IME WILL INCORPORATE THE FOLLOWING SITE DESIGN: MAINTAIN PRE-DEVELOPMENT RUNOFF CHARACTERISTICS MINIMIZE IMPERVIOUS FOOT PRINT BY CONSTRUCTING WALKWAYS, PATIOS, AND DRIVEWAYS WITH PERMEABLE SURFACES CONSERVE NATURAL AREAS USE NATURAL DRAINAGE SYSTEMS AS OPPOSED TO LINED SWALES OR UNDERGROUND DRAINAGE SYSTEMS	DEVEL. SUBMITTAL SET
DRAIN ROOF TOPS, WALKWAYS, PATIOS, AND DRIVEWAYS INTO ADJACENT LANDSCAPING PRIOR TO DISCHARGING TO THE PUBLIC DRAINAGE SYSTEM PRESERVE EXISTING NATIVE TREES AND SHRUBS PROTECT ALL SLOPES FROM EROSION	DATE: 02/25/14 SCALE: AS NOTED
ADDITONALLY I/WE WILL: MINIMIZE THE USE OF PESTICIDES	DRAWN BY: JFL+JFG
NINIMALE THE USE OF PERIODS USE EFFICIENT IRRIGATION SYSTEMS AND LANDSCAPE DESIGN INCORPORATING RAIN SHUTOFF DEVICES AND FLOW REDUCERS	JOB No: 1306
OWNER(S) PRINTED NAME	BEST MANAGEMENT PRACTICE PLAN SHEET TITLE:
OWNER(S)	
	BMP




THIS MAP OF EXISTING TOPOGRAPHY WAS SURVEYED BASED ON REQUIREMENTS FOR DESIGN OF A SPECIFIC PROJECT AND SOME AREAS MAY HAVE GREATER OR LESSER DETAIL THAN OTHER AREAS BASED ON PROJECT REQUIREMENTS. THIS MAP IS INTENDED FOR USE ONLY AS A DESIGN AID FOR THAT PROJECT. CHANGES IN THE SCOPE, DESIGNER, OR SIGNIFICANT DELAYS IN DESIGN AND/OR CONSTRUCTION MAY REQUIRE UPDATE OR EXTENSION OF THE TOPOGRAPHY.

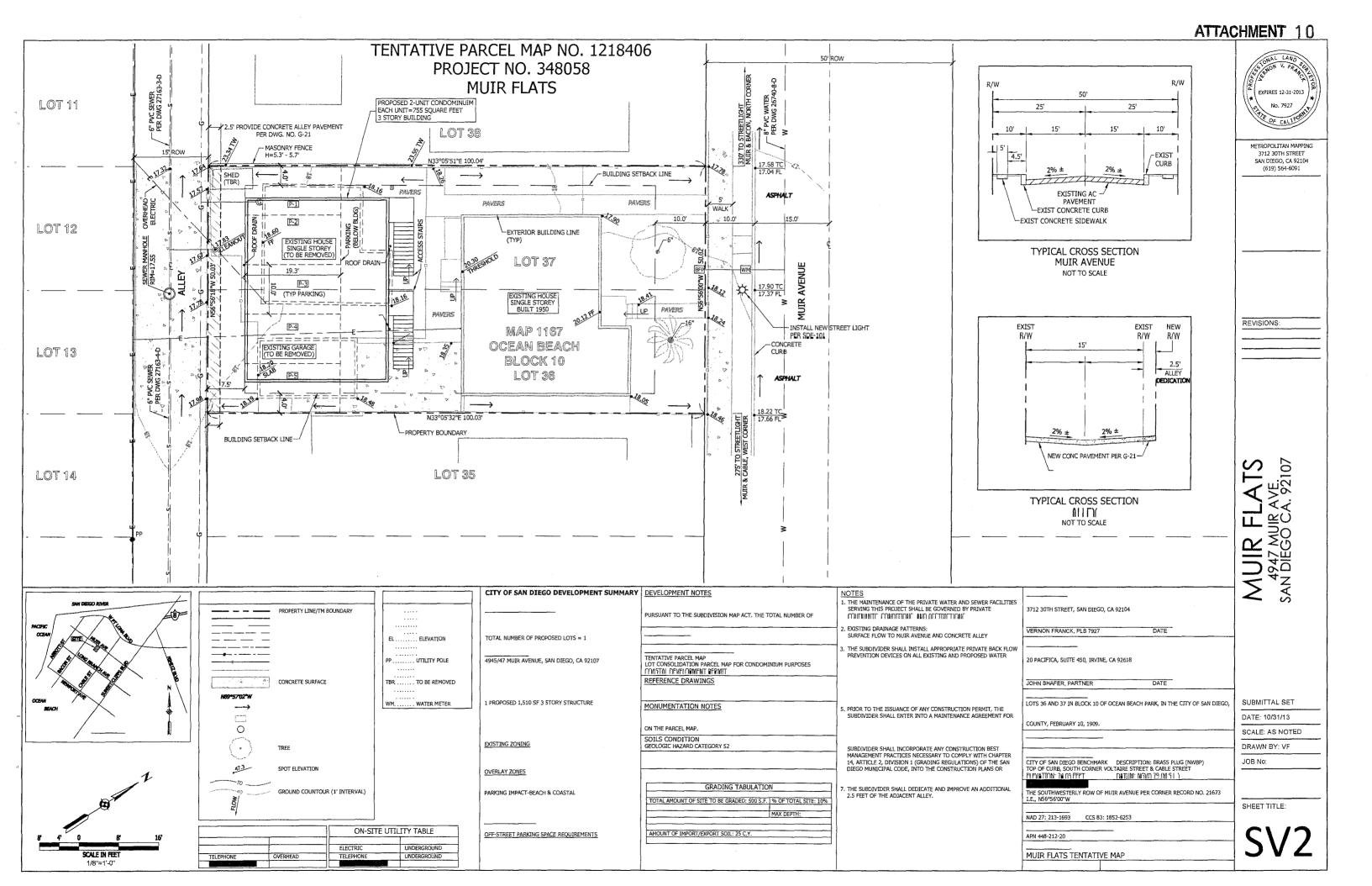
THIS IS NOT A SURVEY OF PROPERTY LINES OR A RECORD OF SURVEY, THE LOCATION OF THE PROPERTY BOUNDARY SHOWN HEREON IS BASED ON RECORD INFORMATION INCLIDING SURVEY MAPS, PLANS, NOTES AND TITLE DOCUMENTS RELATING TO THE BOUNDARY MAD/OR EASEMENT LINES DEPICTED HEREON TO SHOW THE APPROXIMATE LOCATION OF THESE LINE RELATIVE TO TOPOGRAPHIC FEATURES.

LOCATION OF UTILITIES SHOWN ON THIS MAP IS FROM RECORDS PROVIDED BY THE UTILITY COMPANIES AND/OR FROM SURFACE INFORMATION GATHERED DURING THE FIELD SURVEY. THE PRECISE LOCATION AND DEPTH OF LINES AND FACILITIES MUST BE DETERMINED BY FIELD EXPLORATION PRIOR TO EXCAVATION.

ABBREVIATIONS				
ASPH ASPHALT	MH MANHOLE			
BLDG , BUILDING	PP UTILITY POLE			
CMU CONCRETE MASONRY UNIT	SS SANITARY SEWER			
CONC CONCRETE	TC TOP OF CURB			
EL ELEVATION	TW TOP OF WALL			
FF FINISHED FLOOR	TYP TYPICAL			
FL FLOWLINE	U/G UNDERGROUND			
FNC FENCE	WM WATER METER			
GB GRADE BREAK				



ATTA	CHMENT 10
	EXPIRES 12-31-2013 No. 7927 METROPOLITAN MAPPING 3712 30TH STREET
<u></u> <u></u> <u></u> <u></u>	SAN DIEGO, CA 92104 (619) 564-6091
	REVISIONS:
	MUIR AVE. GO CA. 92107
SURVEY LOCATION: 4947 MUIR AVENUE SAN DIEGO, CA 92107 PROPERTY DESCRIPTION: ASSESSOR'S PARCEL NO: 448-212-20 LEGAL DESCRIPTION: LOTS 36 & 37, BLOCK 10, MAP 1167 (OCEAN BEACH)	4947 SAN DIE
BASIS OF ELEVATIONS: CITY OF SAN DIEGO BENCHMARK MONUMENT DESCRIPTION: BRASS PLUG LOCATION: TOP OF CURB, SOUTH CORNER VOLTAIRE STREET & CABLE STREET ELEVATION: 24.03 FEET DATUM: NGVD 29 (MSL)	SUBMITTAL SET 10/31/13 SCALE: 1/8"=1'-0" DRAWN BY: VF
8' 4' 0 B' 16' SCALE IN FEET	SHEET TITLE:





16

5

2

5

6

11-

5

10

_

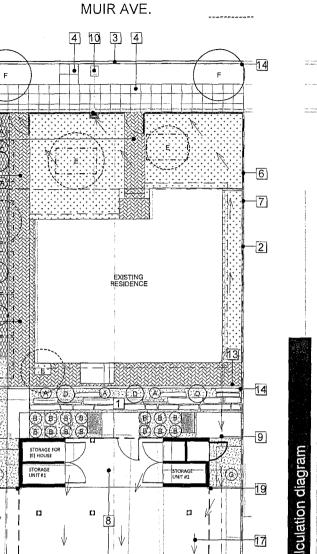
-

+

₩¢

6

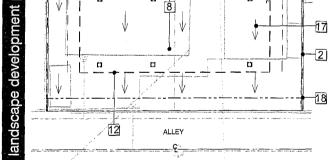
Q.



-2)

в

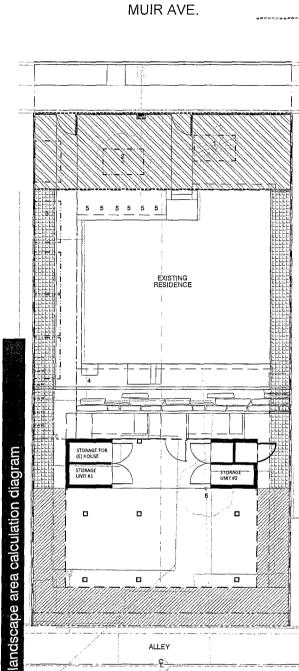
B



PLANT MATERIAL LEGEND

٨

SYM.	BOTANICAL NAME	SIZE	QTY.	FORM/FUNCTION	REMARKS
	COMMON NAME				
A	TRACHELOSPERMUM JASMINOIDES 'VARIEGATA' VARIEGATED STAR JASMINE	5 GAL.	3	EVERGREEN VINE	
в	POLYSTICHUM MUNITUM SWORD FERN	5 GAL.	14	EVERGREEN ACCENT SHRUB	
c	CITRUS SPP. SELECTED CITRUS	24" BOX	3	EVERGREEN CANOPY TREE	VARIETY BY OWNER/L.A.
D	DRACENA MARGINATA DRAGON PALM	24 " BOX	3	EVERGREEN ACCENT TREE	OUTDOOR GROWN (NO GREENHOUSE GROWN)
E	EXISTING PLANT MATERIAL (SEE ADJACENT LEGEND)		4		TO REMAIN PROTECT IN PLAGE
-	PRUNUS CERASIFERA 'KRAUTER VESUVIUS'	24" BOX	2		STREET TREE
3	ARCHONTOPHOENIX CUNNIGHAMIANA KING PALM	24° BOX	2	EVERGREEN PALM TREE	8' MIN. BTH



C

EXISTING TREE/SHRUB LEGEND

_			_, _						
NO.	BOTANICAL NAME COMMON NAME		TRE HT.	E (FT.)	CANOPY WDTH (F	TRUNK T.) DIAMETER (II	REMARK	S	
1	WASHINGTONIA ROBUSTA MEXICAN FAN PALM			40'	12'	12"	TO REMA PROTEC		CE
2	MAGNOLIA GRANDIFLORA SOUTHERN MAGNOLIA			18	15'	8"	TO REMA PROTEC		CE
3	CITRUS SPP.			10'	5	4"	TO REMA PROTEC		CE
4	CITRUS SPP. CITRUS			8	4	3"	TO REM/ PROTEC		CE
5	PITTOSPORUM TOBIRA MOCK ORANGE			3.	2'	2"	TO REMA PROTECT		CE
6	PERSÉA AMERICANA CITRUS			12'	15	4~	TO BE RE	MOVED	>
									ļ
	8	Î	4	8		16 1 ING	H=8 FT,	32	NORTH

			WATER CONS
	ING-NATURAL STONE	SLABS	IN RECOGNITION OF WATER AS A LIMIT FOLLOWING MEASURES WILL BE UNDE
2 PRC	PERTY LINE		CITY OF SAN DIEGO'S AVAILABLE WATE 1. THE IRRIGATION SYSTEM WILL BE
	STING CURE (TO REMA	AIN)	SPRAY EMITTERS AND CONVEN SYSTEMS MAY BE EMPLOYED W IRRIGATION VALVES SHALL BE S IN RESPONSE TO ORIENTATION
4 EXIS	STING SIDEWALK (TO I	REMAIN)	IN RESPONSE TO ORIENTATION 2. TURE WILL BE RESTRICTED TO
5 EXIS	TING PERMEABLE PA	VING (TO REMAIN)	WHICH MAY RECEIVE SIGNIFICAL HOTEL GUESTS. THE SPECIFIED
6 EXIS	STING 36" HT, WOOD I	ENCE (TO REMAIN)	MAINTENANCE REQUIREMENTS. 3. PLANT MATERIAL WILL BE SPECI
7 EXIS	TING 72" HT. WOOD F	ENCE (TO REMAIN)	WEST EXPOSURES. 4. SOIL WILL BE AMENDED AND PR
8 PRC	POSED CONCRETE P	AVING	 SOIL WILL BE AMENDED AND PR COVERAGE AND TO PROVIDE FC PLANTER BEDS WILL BE MULCHI EVAPOTRANSPIRATION FROM TI
9 SET	BACK LINE		5. AN IRRIGATION SYSTEM SHALL E IRRIGATION, DEVELOPMENT AND THE SYSTEM SHALL PROVIDE AD
10 EXIS	TING WATER METER	(TO REMAIN)	THE SYSTEM SHALL PROVIDE AL
11 40 S	.F. 5' MIN, PERMEABLE	TREE PLANTING AREA	INVASIVE PLA
12 PRO	POSED BUILDING OVE	ERHANG	ALL EVICTING INDUCTOR
13 PRO	POSED CURB MADE F	ROM RE-PURPOSED CONCRETE PAVERS	ALL EXAMPLE AND ROOT SYSTEMS, SHALL BE COMP WHEN THE COMBINATION OF SPECIES ENVIRONMENTAL CONDITIONS PROVID INVADE OTHER AREAS OF NATIVE PLAI OF THE PREMISES,
14 LIMI	T OF WORK LINE		OF THE PREMISES.
15 EXIS	TING STEPS TO REMA	AIN	ROOT BARRIE
16 NEW	BACKFLOW PREVEN	TER	NON-BIODEGRADEABLE ROOT BARRIE ALL NEW STREET TREES PER LDC 142.
17 PAT	H OF STORM WATER [DRAINAGE PER BMP PLAN (TYP.)	
18 R.O.	W. LIMIT LINE FOR IMP	PROVEMENT IN ALLEY (SEE ARCH. PLAN)	DISTURBED A
19 ROC	F DRAINS. SEE BMP A	ND ARCHITECTURE PLANS.	ALL GRADED, DISTURBED OR ERODED PAVED OR COVERED BY STRUCTURES AND IRRIGATED AS SHOWN IN TABLE 1
			THE STANDARDS IN THE LAND DEVELO
			MAINTENANC
GRAF	PHIC LEGE	ND	ALL REQUIRED LANDSCAPE AREAS SH OVMURES, THE LANDSCAPE AREAS SH DEBRIS AND LITTER AND ALL PLANT M IN A HEALTHY GROWING CONDITION. D MATERIAL SHALL BE SATISFACTORILY
-			
	EXISTING TURF G	RASS (TO REMAIN)	IN A HEALTHY GROWING CONDITION. I MATERIAL SHALL BE SATISFACTORILY CONDITIONS OF THIS PERMIT
		RASS (TO REMAIN) /GROUND COVER PLANTINGS (TO REMAI	CONDITIONS OF THIS PERMIT.
	EXISTING SHRUB	, ,	
	EXISTING SHRUB	GROUND COVER PLANTINGS (TO REMAI ABLE PAVERS (TO REMAIN) DMPOSED GRANITE OR	N) UTILITY SCRE ALL WATER, SEVER, AND GAS UTILITY EFFECTIVELY SCREENED WITH PLANT AT THE TIME OF PLANT INSTALLATION.
	EXISTING SHRUB	(GROUND COVER PLANTINGS (TO REMAI ABLE PAVERS (TO REMAIN) DMPOSED GRANITE OR COVER	VI UTILITY SCRE ALL WATER, SEVER, AND GAS UTILITE EFFECTIVELY SOFEWOW TH PART AT THE TIME OF PLANT INSTALLATION. PLANT MATE!
	EXISTING SHRUB EXISTING PERME PROPOSED DECC COBBLE GROUNE	GROUND COVER PLANTINGS (TO REMAI ABLE PAVERS (TO REMAIN) DMPOSED GRANITE OR COVER SRETE PAVING	N UTILITY SCRE ALL WATER, SEWER, AND GAS UTILITE EPFECTIVE'S SCREEVED WITH PLANT AT THE TIME OF PLANT MATLENTON. PLANT MATLE IN NO TREE OR SHRUE EXCEEDING 31 NO 10 OF ANY PUBLIC SEWER FACILITES.
	EXISTING SHRUB EXISTING PERME PROPOSED DECC COBBLE GROUNE PROPOSED CONC	GROUND COVER PLANTINGS (TO REMAI ABLE PAVERS (TO REMAIN) DMPOSED GRANITE OR COVER SRETE PAVING	V) UTILITY SINGLAR AND A THE PENALT. UTILITY AND A THE PENALT. UTILITY AND A THE PENALT AND A THE PENALTANA AND A PENALTANA AND AND A PENALTANA AND AND A PENALTANA AND A PENALTANA AND A PENALTANA
	EXISTING SHRUB EXISTING PERME PROPOSED DEOC COBLE GROUN PROPOSED CONC PROPOSED MULC	(GROUND COVER PLANTINGS (TO REMAI ABLE PAVERS (TO REMAIN) MPOSED GRANITE OR COVER SRETE PAVING	V) UTILITY SEVERAL AND A CONTROL OF THIS PERMAT. UTILITY SEVERAL AND CASE UTILITY EXTENSION AND A CONTROL OF A CONTROL A CONTROL OF
	EXISTING SHRUB EXISTING PERME PROPOSED DEOC COBLE GROUN PROPOSED CONC PROPOSED MULC	GROUND COVER PLANTINGS (TO REMAI ABLE PAVERS (TO REMAIN) DMPOSED GRANITE OR COVER SRETE PAVING	V) UTILITY SCRE ALL WATER, SERVER, AND GAS UTILITE EFFECTIVELY SCREEN AND GAS UTILITE EFFECTIVELY SCREEN AND GAS UTILITE EFFECTIVELY SCREEN AND GAS UTILITE EFFECTIVELY SCREEN AND GAS UTILITE OF PARTY EXCEPTION AND ADDRESS OF AND NO TREE OR SHRUB EXCEPTION ADDRESS SHALL ON OT ANY PUBLIC SERVER FACILITIES. MULCHING NOVER ALL EXCEPTION OF ANY PUBLIC SERVER FACILITIES ALL REGUIRED PLANTING AREAS SHALL ON COMPACTURE ALL EXCEPTION.
	EXISTING SHRUB EXISTING PERME PROPOSED ECONC PROPOSED CONC PROPOSED MULC CALCULATI DESCRIPTION	IGROUND COVER PLANTINGS (TO REMAI ABLE PAVERS (TO REMAIN) MPOSED GRANITE OR COVER SRETE PAVING COVER ON LEGEND AREA	V) UTILITY SCREE ALL WATER, SEVER, AND GAS UTILITY EFFECTIVELY SCREEMED WATER AS UNDER ALL WATER, SEVERAD WATER AND ALL WATER, SEVERAD WATER AND ALL WATER AND AND AS UNDER NO THEE ON SHRUE EXCREEDING 3 IN NO THEE ON SHRUE EXCREEDING 3 IN NO THEE ANY PUBLIC SEVERAD INTERNAL MULCHINGS AND AND ALL REQUIRED PLANTING AREAS SHALL 9 INCHES, EXCLUDING SLOPES REQUIR GROUNDCOVER ALL EXPOSED BOLA TO THE MAINAGE METHOR DESIGN STATEMENT THE LANSAGE FREIDING INTERNAL CH.
AREA	EXISTING SHRUB EXISTING PERME PROPOSED DECC COBBLE GROUNE PROPOSED CONC PROPOSED MULC	GROUND COVER PLANTINGS (TO REMAI ABLE PAVERS (TO REMAIN) MPOSED GRANITE OR COVER RETE PAVING H ON LEGEND	CONCINUES OF THIS PERMIT. UTILITY OF THIS PERMIT. UTILITY OF THE OFFICE AND GAS UTILITY ENTER SERVER, AND GAS UTILITY ENTER THE OFFICE OFFICE AND GAS UTILITY ENTER THE OFFICE OFFICE AND GAS UTILITY ATTHE THE OFFICE OFFICE AND GAS UTILITY TO OFFICE OF SHARUB EXCERDING STATUS AND THE OFFICE AND GAS UTILITY OF ANY PUBLIC SERVER FACILITIES. AND LECTION SLOPES REGAL OFFICE FACILITIES AND GAS UTILITY OFFICE FACILITY OF THE OFFICE OFFICE OFFICE AND GAS UTILITY OFFICE FACILITY OFFICE
	EXISTING SHRUB EXISTING PERME PROPOSED DEOC PROPOSED CON PROPOSED MULC CALCULATIO DESCRIPTION STREET YARD	IGROUND COVER PLANTINGS (TO REMAI ABLE PAVERS (TO REMAIN) MPOSED GRANITE OR COVER SRETE PAVING COVER ON LEGEND AREA	V UTILITY SCREE UTILITY SCREE UITILITY SCREE UITILITY SCREE UITILITY SCREE UITILITY SCREENED VAITH ANT ATTHE THE OF PLANTH MEANT ATTHE THE OF PLANTH MEANT ATTHE THE OF PLANTH MEANT OTHER OR SHRUE EXCEEDING 3 IN I TO F ANT PUBLIC SEVERT FACULTES UNCHES, EXCLUDING SLOPES REQAR GROUNDEOVER, ALL EXCOURDED VAITHOUT OTHE UNCHES, ESCLUDING SLOPES REQAR GROUNDEOVER, ALL EXCLUDING SLOPES REQAR GROUNDEOVER ALL EXCLUDING GROUNDEOVER ALL EXCLUDING SLOPES REQAR GROUNDEOUEN ALL EXCLUDING SLOPES REQUENTERS GROUNDEOUEN ALL EXCLUDING SLOPES REVER GROUNDEOUEN ALL EXCLUDING SLOPES REVER GROUNDEOUEN ALL EXCLUDING SLOPES REVERE
AREA	EXISTING SHRUB EXISTING PERME PROPOSED DEOC PROPOSED CON PROPOSED MULC CALCULATIO DESCRIPTION STREET YARD	GROUND COVER PLANTINGS (TO REMAI ABLE PAVERS (TO REMAIN) DMPOSED GRANITE OR COVER SRETE PAVING COVER ON LEGEND AREA 742 5.4	CONSTITUTE OF THIS PERMIT. UTILITY SCREE UTILITY SCREE PROVIDE OF THIS PERMIT. UTILITY SCREE PROVIDE OF THIS PERMIT. THE OF PROVIDE SCREEP OF THIS PLANT. AT THE THE OF PROVIDENT MERILLATON. PLANT MATLET, NO THE OF SHRUE EXCEEDING 3 IN I TO OF ANY PUBLIC SCREEP OF THIS PLANT. AT THE THE OF PROVIDE SCREEP OF THIS PLANT. AT THE THE OF PROVIDE SCREEP OF THIS PLANT. AT THE THE OF PROVIDE SCREEP OF THIS PLANT. AT THE THE OF PROVIDE SCREEP OF THIS PLANT. AT THE THE OF PROVIDE SCREEP OF THIS PLANT. AT THE THE SCREEP OF THIS PLANT. AT THE THE SCREEP OF THIS PLANT. AT THE THE SCREEP OF THIS PLANT. THE THE SCREEP OF TH
	EXISTING SHRUB EXISTING PERME PROPOSED DEOC PROPOSED CON PROPOSED MULC CALCULATIO DESCRIPTION STREET YARD	GROUND COVER PLANTINGS (TO REMAI ABLE PAVERS (TO REMAIN) DMPOSED GRANITE OR COVER SRETE PAVING COVER ON LEGEND AREA 742 5.4	CONSTITUTE OF THIS PERMIT. UTILITY SCREE HIVER, SEVER, AND GAS UTILITY SUBJECT SCREEPING NOT PERMIT AT THE THE OF PLANT MESTALLINGS. PLANT MATELIN NO TREE OR SHRUB EXCEEDING SIN 1 TO F ANT PUBLIC SEVER FACILITIES. MULCHINGS NO ALL REQUIRED PLANTING AREAS SHALL NO-TRE, EXCLUDING SLOPES REQUIR GROUNDCOVER, ALL EXFORES DOLT THE MANDECARE DESIGN. NTEND OF THE EXPENSION OF THE NOTE OF THE EXPENSION OF THE NOTE OF THE
	EXISTING SHRUB EXISTING PERME PROPOSED DECC COBBLE GROUND PROPOSED CONC PROPOSED MULC CALCULATIO DESCRIPTION STREET YARD REMAINING YARD VEHICLE USE AREA	IGROUND COVER PLANTINGS (TO REMAI ABLE PAVERS (TO REMAIN) DMPOSED GRANITE OR COVER SRETE PAVING COVER MARKEN CON LEGEND AREA 742 s.f. 600 s.f.	 CONTINUES OF THIS PERMIT. UTILITY SCREE UTILITY SCREET UTILITY S
	EXISTING SHRUB EXISTING PERME PROPOSED DECC COBBLE GROUND PROPOSED CONC PROPOSED MULC CALCULATIO <u>DESCRIPTION</u> STREET YARD REMAINING YARD VEHICLE USE AREA POINT CALL	IGROUND COVER PLANTINGS (TO REMAI ABLE PAVERS (TO REMAIN) DMPOSED GRANITE OR COVER SRETE PAVING COVER ON LEGEND AREA 742 5.1. 447 5.1. 600 5.1.	CONCINIONS OF THIS PERMIT. UTILITY SCREE UTILITY SCREE UTILITY SCREE UTILITY SCREE PLANT MATEL NO THEE OF SHRUE EXCEEDING STIN INSTALLTONS NO THEE OF SHRUE EXCEEDING STIN IN OF ANY PUBLIC SERVER FACILITIES. MULCHING NO ALL REGURED FLATTING AREAS SHALL NO THES INSTALL OF ANY PUBLIC SERVER FACILITIES. DISTINGTING SLOPES REGULE OF THIS INSTALL OF ANY PUBLIC SERVER FACILITIES. DISTINGT CHARGE STATUS THE LANDSCARE DESIGN INTENT OF THE ENVIRONMENTALLY GENERTIVE PLANT THE LANDSCARE DESIGN INTENT OF THE ENVIRONMENTALLY GENERTIVE PLANT ENVIRONMENTALLY GENERTIVE PLANT DESIGN STATUS DESIGN STATUS ENVIRONMENTALLY GENERTIVE PLANT DESIGN CHARGE STATUS DESIGN CHARGE STATUS DESIGN CHARGE STATUS DESIGN STATUS ENVIRONMENTALLY GENERTIVE PLANT DESIGN CHARGE STATUS DESIGN CHARGE STATUS DESIGN CHARGE STATUS DISCUSSION CHARGE STATUS </td
	EXISTING SHRUB EXISTING PERME PROPOSED DECC COBBLE GROUND PROPOSED CONC PROPOSED MULC CALCULATIO <u>DESCRIPTION</u> STREET YARD REMAINING YARD VEHICLE USE AREA POINT CALL	IGROUND COVER PLANTINGS (TO REMAI ABLE PAVERS (TO REMAIN) MPOSED GRANITE OR COVER SRETE PAVING COVER ON LEGEND AREA 742 s.f. 600 s.f. CULATION NOTE:	CONCINUOS OF THIS PERMIT. UTILITY SCREE UTILITY SCREE UTILITY SCREE UTILITY SCREE PLANT MATELY NO TREE OR SHRUB EXCREPTION THE FAMILY NO TREE OR SHRUB EXCREPTION OF THE INFORMATION OF THE I
	EXISTING SHRUB. EXISTING PERME PROPOSED DECC COBBLE GROUNL PROPOSED CONC PROPOSED MULC CALCULATION STREET YARD REMAINING YARD REMAINING YARD VEHICLE USE AREA VEHICLE USE AREA POINT CALL IS FIRST GUANTIFIED IN ACCORDAN LIS FIRST GUANTIFIED BASED I DE TO EACH PLANT RELATIVE	IGROUND COVER PLANTINGS (TO REMAI ABLE PAVERS (TO REMAIN) DMPOSED GRANITE OR COVER SRETE PAVING COVER ON LEGEND AREA 742 5.1. 447 5.1. 600 5.1.	CONCINUES OF THIS PERMIT. UTILITY SCREE UTILITY SCREE ALL WATER, SEVER, AND GAS UTILITY PLANT MATEL PLANT MATEL PLANT MATEL NO THEE OF SHRUE EXCEEDING 3 IN INTO OF ANY PUBLIC SEVER FACILITIES MULCHING NOI: ALL REGISTREE PLANTING SURVEY FACILITIES CONDECASE PLANTING SURVEY FACILITIES Diego's Land Development Co Landscape Standards, and all 1. All landscape areas not con (width) measured from the SURVEY Facilities 2. Each tree shall be plantied i

D

1

SITE PLAN LEGEND

LANDSCAPE CALCULATIONS	1	
STREET TREES IN PUBLIC RIGHT OF WAY	1	
Length of Street Frontage	50 L.F.	
Street Trees Required	2	
Street Trees Provided	- 2	
	1	
STREET YARD (ALL ZONES)		
Total Area	742,S.F.	
Plant Area Required	371 S.F	
Plant Ares Provided	611:S.F.	
Plant Area as Hardscape	0 S.F.	
Plant Points Required	37	
Plant Points Provided (propos ed plant material)	155	
Plant Points Provided (existing tree to remain)	155	
Points Achieved wiThees	155	
REMAINING YARD		
Total Area	447 S.F.	
Planting Area Required	180 S.F.	
Planting Area Provided	288 S.F.	
Plant Points Required		
	60	
Plant Points Provided	150	
Plant Points Provided		
Plant Points Provided Points Achieved wTrees	150	
Plant Points Provided Points Achieved wTrees VEHICLE USE AREA	150 150	
Plant Points Provided Points Achieved wiTress VEHIQLE USE AREA Total Area	150	
Pient Points Provided Points Achieved wiTrees VEHICLE USE AREA Total Area Pient Points Required	150 150 600 S.F. 30	
Pient Points Provided Points Achieved wTrees VEHQ_E USE AREA Total Area Pient Points Required Pient Points Provided	150 153 600 S.F. 30 48	
Pient Ports Provided Ports Achieved w Trees VEHQLE USE AREA Total Area Pient Points Required Pient Points Provided Points Achieved w Trees	150 150 600 S.F. 30 48 48	
Plant Points Provided Points Achieved wTrees VENQ_E USE AREA Total Area Plant Points Required Plant Points Provided	150 153 600 S.F. 30 48	

C

1. THE IRRIGATION SYSTEM WILL E SPRAY EMITTERS AND CONVEI SYSTEMS MAY BE EMPLOYED IRRIGATION VALVES SHALL BE IN RESPONSE TO ORIENTATION TURF WILL BE RESTRICTED TO WHICH MAY RECEIVE SIGNIFIC HOTEL GUESTS, THE SPECIFI MAINTENANCE REQUIREMENT

- PLANT MATERIAL WILL BE SPE WEST EXPOSURES.
 - SOIL WILL BE AMENDED AND P COVERAGE AND TO PROVIDE F PLANTER BEDS WILL BE MULCI EVAPOTRANSPIRATION FROM 5. AN IRRIGATION SYSTEM SHAL IRRIGATION, DEVELOPMENT / THE SYSTEM SHALL PROVIDE
 - INVASIVE PL

ADDITIONAL NOTES: Diego's Land Development Co Landscape Standards, and all

- Any discrepancy or conflict attention of the City Landso installation,
- Trees required by this divis trunk and shall normally att planting.
- 7. The irrigation system shall

The imigation system shall plant material based on ad preset schedule.

MINIMUM TREE SEPARAT

D

WATER CONSERVATION STATEMENT IN FECONITION OF WATER AS A LIMITED RESOURCE IN SOUTHERN GALIPORNA. THE FOLCOWING MEASURES WILL BE UNDERTAKEN TO REDUCE THIS PROJECTS DEMAND ON THE CIT'OF SAN DEGOS AWAILABEL WATER SUPPLY THE IRRIGATION SYSTEM WILL BE AUTOMATIC AND WILL INCORPORATE LOW VOLUME BRANK WATER SUPPLY SYSTEMS MAY BE EXPLOYED WHERE CONSIDERED TO BE EFFECTIVE AND FRAIDLE, IRRIGATON SYSTEM WILL BE SEGREGATED TO ALLOW FOR THE SYSTEM OFFRATION IN RESPONSE TO ORIENTATION AND EXPOSURE. THE INFORMATION LAURE STREET FRONT AREAS, DRIP IRRIGATOR SYSTEMS MAY BE EXPLOYED WHERE CONSIDERED TO ALL BY AND FRAIDEL, IRRIGATOR SUPPLY THE INFORMATION AND EXPOSURE. THIS INFORMATION AND EXPOSURE. THE INFORMATION AND EXPOSURE TO A DIVIDENT AND AND EXPOSURE. T	Dur B. Ling La Constraint in Constraint in Constraint in Constraint 2010 In 1900 - 1700 - 1700 - 1700 - 1900 - 170
MAINTENNOE REQUIREMENTS. 3. PLANT MATERIAL WILL BE SPECIFIED IN CONSIDERATION OF NORTH, SOUTH, EAST, AND	H 3
INVASIVE PLANT NOTE ALL EXISTING, INVASIVE PLANT DEPORTS, INVLUMING VEDETATIVE PARTS AND ROOT OVERAND, STALL BE COMPLETED VEREX/LED FROM THE PREMISES WHEN THE COMPLETED STALL DECOMPLETED VEREX/DECOMPLY THE PREMISES WHEN THE COMPLEXION AND SUPPORTUNA AND SUPPORTUNATION ENVIRONMENTAL CONDITIONS PROVIDES A MEANS FOR THE SPECIES TO INVADE OTHER AREAS OF NATIVE PLANT MATERIAL THAT ARE ON OR OFF OF THE PREMISES.	SACAARIN
<section-header><section-header><section-header><section-header><section-header><section-header><section-header></section-header></section-header></section-header></section-header></section-header></section-header></section-header>	MUIR FLATS 4947 MLIR AVENUE switters currets.
 All landscape areas not containing trees shall have a minimum finished dimension of 3 feet (with) measured from the inside face of pavement. Each tree shall be planted in an air and water-permeable planting area of at least 40 equare feet whith a minimum finished dimension (within 0.5 feet measured from the inside face of pavement. The planting area shall be unencumbered by utilities. All irrigation design and installation shall conform with the Landscape Standards. It is the responsibility of the designer to be familiar with and implement the Landscape Standards. Any changes to the site and/or landscape plans shall be submitted to the City Landscape Planner for review and approval prior to proceeding. Any changes to the site and/or landscape plans shall be submitted to the City Landscape Planner for review and approval prior to proceeding. Any changes to the Site and/or landscape plans shall be submitted to the City Landscape Planner for review and approval prior to proceeding. The esciption of the City Landscape Planner, the owners, and the designer' architect prior to installation. The esciption of the Lindscape Planner, the owners, and the designer' architect prior to installation. The esciption by this division shall be self-supporting, woody plants with at least one well-defined frunk and shall normally attain a mature height and spread of at least 15 feet within 8 years of planting. The irrigation system shall be installed with an ET based irrigation controller scheduled to water plant material based on actual plant water needs as opposed to watering based on a regular preset schedule. No trees or shuths exceeding three feet in height at maturity to be installed within ten feet of any public sever facilities or in the public easement. MINIMUM TREE SEPARATION DISTANCE Interprotent Interpretions (intersecting curb lines of two streets) 20 f	O 1.01 1 4/3/2014 DWMICLS PLAN

ATTACHMENT 10



THE CITY OF SAN DIEGO

City of San Diego Development Services 1222 First Ave., MS-302 San Diego, CA 92101

Community Planning Committee Distribution Form Part 2

Project Name:	Project Number:			Distribution Date:		
Muir Flats			348058			12/3/2013
Project Scope/Location:						· ·
OCEAN BEACH **SUSTAINABLE BLDG EXPEDI Parcel Map (PM) (PROCESS 3) to demolish the re square foot condo building w/front residence to re located at 4945-47 Muir Ave. The 5,000 square for Overlay Zone (non-appealable area 2), Coastal He Coastal), Residential Tandem Parking Overlay Zon	ear re main ot site eight	esidence & i for 3 total e is in the l Limit Over	detad resid RM-2- lay Zo	chec entia -4 zc one,	l garage and al condo uni one of the O Parking Imp	l construct a 2-unit, 1,512 ts (2 new, 1 condo conv) B Community Plan, Coastal bact Overlay Zone (Beach &
Applicant Name:		-			Applicant I	'hone Number:
Amy Martorano					619.757	.4525
Project Manager:	Pho	ne Number	r: 🗍	Fax	Number:	E-mail Address:
Laura C. Black	(619	9) 236-63	327	(619) 321-3200	lblack@sandiego.gov
Committee Recommendations (To be completed for	Committee Recommendations (To be completed for Initial Review):					
Vote to Approve		Members	Yes	M	embers No	Members Abstain
Vote to Approve With Conditions Listed Below		Members	Yes	M	embers No	Members Abstain
Vote to Approve With Non-Binding Recommendations Listed Belo	.	Members	Yes	M	embers No	Members Abstain
Vote to Deny		Members	Yes	M	embers No	Members Abstain
No Action (Please specify, e.g., Need further info quorum, etc.)	rmati	ion, Split v	ote, L	ack	of	Continued
CONDITIONS: APPROVAL OF MAP	WA	IVER				
NAME: PETER RUSCITI					TITLE: CH	AIR
SIGNATURE: Rec. R.		***	****		DATE: 03	s APRIL Doit
Attach Additional Pages If Necessary. Please retu Project Ma City of San Developme 1222 First San Diego,				ices I MS	Department	
Printed on recycled paper. Visit ou Upon request, this information is ava						

Black, Laura

From: Sent: To: Cc: Subject: Peter Ruscitti [ruscitti.obpb@sent.com] Thursday, April 03, 2014 4:28 PM Black, Laura Peter Ruscitti; Amy Martorano Re: FW: Muir Flats project

Thanks, Laura. I do understand that the map waiver (if approved) will not require another parking space. The concern raised last night was that, if the map waiver is NOT approved, then the site would require another parking space. As such, we were reluctant to support the reduced parking without some assurance that the map waiver will go through. We therefore made an approved map waiver a condition of our recommendation.

I'll get you the completed form ASAP.

Thanks again, Pete

Peter Ruscitti / Vice Chair, Ocean Beach Planning Board ruscitti.obpb@sent.com / 619-737-2077

On Thu, Apr 3, 2014 at 4:20 PM, Black, Laura <<u>LBlack@sandiego.gov</u>> wrote:

Sorry, forgot to add this, the map waiver for condominiums does not require another parking space. The 5 proposed spaces is the required number of spaces for this project as a CDP/MW (Condo) project. Thanks.

Laura

From: Peter Ruscitti [mailto:<u>ruscitti.obpb@sent.com</u>] **Sent:** Thursday, April 03, 2014 2:29 PM **To:** Amy Martorano

Cc: Black, Laura Subject: Re: FW: Muir Flats project

Amy and Laura,

1

I'll fill this out and get it back to you and Laura ASAP - most likely tonight or tomorrow morning.

Also, can either of you you tell me what the status of the map waiver is? This was the only real issue that came up last night - because it appears that the parking calculation is dependent upon the property being condoized via map waiver. I haven't verified this against the Municipal Code, but several board members were claiming that - if this property were to remain as apartments rather than condos - at least one additional parking space would be required. So the map waiver is pretty important here, and something we never discussed. Please provide an update on that when you can.

Thanks,

Pete

Peter Ruscitti / Vice Chair, Ocean Beach Planning Board

ruscitti.obpb@sent.com / 619-737-2077

On Thu, Apr 3, 2014 at 8:19 AM, Amy Martorano <<u>amartorano@aslanrg.com</u>> wrote:

Hi Pete,

Can you please complete the attached form and return it to me as soon as possible? I am re-submitting the project for final review this morning and would like to give it to Lara Black at some point today. I just got back in to town and haven't spoken with my team yet but heard that the project was approved at last night's meeting. Thank you for expediting it, I am really excited to get this project built!

	ATTACHMENT 12
City of San Dice of Development Services 1222 First Ave., MS-302 San Diego, CA 92101 (619) 446-5000	Ownership Disclosure Statement
Approval Type: Check appropriate box for type of approval (s) requer Neighborhood Development Permit Site Development Permi Variance IT Tentative Map Vesting Tentative Map Map W	t Planned Development Permit Conditional Use Permit
Project Title	Project No. For City Use Only
MUIR FLATS	348058
Project Address:	
4947 MUIR AVENUE, SAN DIEGO, CA 92107	
Part I - To be completed when property is held by Individua By signing the Ownership Disclosure Statement, the owner(s) acknowle	
below the owner(s) and tenant(s) (if applicable) of the above reference who have an interest in the property, recorded or otherwise, and state t individuals who own the property). <u>A signature is required of at least of</u> from the Assistant Executive Director of the San Diego Redevelopment Development Agreement (DDA) has been approved / executed by the Manager of any changes in ownership during the time the application i	with the intent to record an encumbrance against the property. Please list ad property. The list must include the names and addresses of all persons the type of property interest (e.g., tenants who will benefit from the permit, all <u>one of the property owners</u> . Attach additional pages if needed. A signature t Agency shall be required for all project parcels for which a Disposition and a City Council. Note: The applicant is responsible for notifying the Project is being processed or considered. Changes in ownership are to be given to in the subject property. Failure to provide accurate and current ownership
Name of Individual (type or print):	Name of Individual (type or print):
Owner Tenant/Lessee Redevelopment Agency	Owner Tenant/Lessee Redevelopment Agency
Street Address:	Street Address:
City/State/Zip:	City/State/Zip:
Phone No: Fax No:	Phone No: Fax No:
Signature : Date:	Signature : Date:
Name of Individual (type or print):	Name of Individual (type or print):
Name of Individual (type or print):	Name of Individual (type or print):
Owner Tenant/Lessee Redevelopment Agency	Owner Tenant/Lessee Redevelopment Agency
Owner Tenant/Lessee Redevelopment Agency Street Address:	Owner Tenant/Lessee Redevelopment Agency Street Address:
Owner Tenant/Lessee Redevelopment Agency Street Address: City/State/Zip:	Owner Tenant/Lessee Redevelopment Agency Street Address: City/State/Zip:
Owner Tenant/Lessee Redevelopment Agency Street Address: City/State/Zip: Phone No: Fax No:	Owner Tenant/Lessee Redevelopment Agency Street Address: City/State/Zip: Phone No: Fax No:
Owner Tenant/Lessee Redevelopment Agency Street Address: City/State/Zip: Phone No: Fax No:	Owner Tenant/Lessee Redevelopment Agency Street Address: City/State/Zip: Phone No: Fax No:
Owner Tenant/Lessee Redevelopment Agency Street Address: City/State/Zip: Phone No: Fax No:	Owner Tenant/Lessee Redevelopment Agency Street Address: City/State/Zip: Phone No: Fax No:

Printed on recycled paper. Visit our web site at <u>www.sandiego.gov/development-services</u> Upon request, this information is available in alternative formats for persons with disabilities.

Project Title: MUIR FLATS	Project TTACHMENT		
Part II - To be completed when property is held by a co	prporation or partnership		
Legal Status (please check):			
Corporation KLimited Liability -or- General) Wh	nat State? Corporate Identification No		
as identified above, will be filed with the City of San Diego the property Please list below the names, titles and addre otherwise, and state the type of property interest (e.g., ten in a partnership who own the property). <u>A signature is rec</u> <u>property</u> . Attach additional pages if needed. Note: The app ownership during the time the application is being processe	r(s) acknowledge that an application for a permit, map or other matter, on the subject property with the intent to record an encumbrance against esses of all persons who have an interest in the property, recorded or ants who will benefit from the permit, all corporate officers, and all partners <u>quired of at least one of the corporate officers or partners who own the</u> policant is responsible for notifying the Project Manager of any changes in ed or considered. Changes in ownership are to be given to the Project the subject property. Failure to provide accurate and current ownership Additional pages attached Yes No		
Corporate/Partnership Name (type or print): APG FUND I, LLC	Corporate/Partnership Name (type or print):		
Owner Tenant/Lessee	Owner Tenant/Lessee		
Street Address: 20 PACIFICA, SUITE 450	Street Address:		
City/State/Zip: IRVINE, CA 92618	City/State/Zip:		
Phone No: Fax No: (949)600-4035	Phone No: Fax No:		
Name of Corporate Officer/Partner (type or print): JOHN SHAFER	Name of Corporate Officer/Partner (type or print):		
Title (type or print): PRESIDENT/ CEO	Title (type or print):		
Signature : Date:	Signature : Date:		
Corporate/Partnership Name (type or print):	Corporate/Partnership Name (type or print):		
Owner Tenant/Lessee	Owner Tenant/Lessee		
Street Address:	Street Address:		
City/State/Zip:	City/State/Zip:		
Phone No: Fax No:	Phone No: Fax No:		
Name of Corporate Officer/Partner (type or print):	Name of Corporate Officer/Partner (type or print):		
Title (type or print):	Title (type or print):		
Signature : Date:	Signature : Date:		
Corporate/Partnership Name (type or print):	Corporate/Partnership Name (type or print):		
Owner Tenant/Lessee	Owner Tenant/Lessee		
Street Address:	Street Address:		
City/State/Zip:	City/State/Zip:		
Phone No: Fax No:	Phone No: Fax No:		
Name of Corporate Officer/Partner (type or print):	Name of Corporate Officer/Partner (type or print):		
Title (type or print):	Title (type or print):		
Signature : Date:	Signature : Date:		

State of Delaware Secretary of State Division of Corporations Delivered 05:46 PM 04/12/2012 FILED 06:46 PM 04/12/2012 SRV 120424819 - 5139199 FILE

Ś

CERTIFICATE OF FORMATION

OF

APG FUND I, LLC

(under Section 18-201 of the Delaware Limited Liability Company Act)

1. 'The name of the limited liability company is APG Fund I, LLC (the "Company").

2. The registered office of the Company in the State of Delaware shell be 2711 Centerville Road, Suite 400, County of New Castle, Wilmington, Delaware 19808. The name of its registered agent at such address is Corporation Service Company.

IN WITNESS THEREOF, the undersigned has executed this Certificate of Formation of APG Fund I, LLC this 10th day of April, 2012.

2,

. . . V

John S. Schafer, Authorized Person

. .

RESOLUTION NO. 2014-0005 ALUC

A RESOLUTION OF THE AIRPORT LAND USE COMMISSION FOR SAN DIEGO COUNTY, MAKING A DETERMINATION THAT THE PROPOSED PROJECT: CONSTRUCTION OF 2 ATTACHED RESIDENTIAL UNITS AT 4945-4947 MUIR AVENUE, CITY OF SAN DIEGO, IS CONDITIONALLY CONSISTENT WITH THE SAN DIEGO INTERNATIONAL AIRPORT - AIRPORT LAND USE COMPATIBILITY PLAN.

WHEREAS, the Board of the San Diego County Regional Airport Authority, acting in its capacity as the Airport Land Use Commission (ALUC) for San Diego County, pursuant to Section 21670.3 of the Public Utilities Code, was requested by the City of San Diego to determine the consistency of a proposed development project: Construction of 2 Attached Residential Units at 4945-4947 Muir Avenue, City of San Diego, which is located within the Airport Influence Area (AIA) for the San Diego International Airport (SDIA) Airport Land Use Compatibility Plan (ALUCP), originally adopted in 1992 and amended in 1994 and 2004; and

WHEREAS, the plans submitted to the ALUC for the proposed project indicate that it would involve the construction of 2 attached, condominium residential units on a property with an existing single-family residence to remain; and

WHEREAS, the proposed project would be located within the 65-70 decibel (dB) Community Noise Equivalent Level (CNEL) noise contour, and the ALUCP identifies residential uses located within the 65-70 dB CNEL noise contour as compatible with airport uses, provided each new residence is sound attenuated to 45 dB CNEL interior noise level, and that an avigation easement over each new unit is recorded with the County Recorder; and

WHEREAS, the proposed project is in compliance with the Airport Approach Overlay Zone (AAOZ) height restrictions; and

WHEREAS, the proposed project is located outside the Runway Protection Zones (RPZs); and

WHEREAS, the ALUC has considered the information provided by staff, including information in the staff report and other relevant material regarding the project; and

Resolution No. 2014-0005 ALUC Page 2 of 3

WHEREAS, the ALUC has provided an opportunity for the City of San Diego and interested members of the public to present information regarding this matter;

NOW, THEREFORE, BE IT RESOLVED that the ALUC determines that the proposed project: Construction of 2 Attached Residential Units at 4945-4947 Muir Avenue, City of San Diego, is conditionally consistent with the SDIA ALUCP, which was originally adopted in 1992 and amended in 1994 and 2004, based upon the following facts and findings:

- (1) The proposed project involves the construction of 2 attached, condominium residential units on a property with an existing single-family residence to remain.
- (2) The proposed project is located within the 65-70 dB CNEL noise contour. The ALUCP identifies residential uses located within the 65-70 dB CNEL noise contour as compatible with airport uses, provided that each new residence is sound attenuated to 45 dB CNEL interior noise level and that an avigation easement over each new unit is recorded with the County Recorder. Therefore, as a condition of project approval, the new structures must each be sound attenuated to 45 dB CNEL interior noise level and an avigation easement must be recorded over each new unit with the County Recorder.
- (3) The proposed project is located within the AAOZ. The maximum allowable height for a project on this site is approximately 450 feet Above Mean Sea Level (AMSL). The maximum height of the proposed project is approximately 46 feet AMSL. The proposed project is therefore in compliance with the height limitations identified in the SDIA ALUCP.
- (4) The proposed project is located outside the RPZs.
- (5) Therefore, if the proposed project contains the above-required conditions, the proposed project would be consistent with the SDIA ALUCP.

BE IT FURTHER RESOLVED that this ALUC determination is not a "project" as defined by the California Environmental Quality Act (CEQA), Pub. Res. Code Section 21065, and is not a "development" as defined by the California Coastal Act, Pub. Res. Code Section 30106. Resolution No. 2014-0005 ALUC Page 3 of 3

PASSED, ADOPTED AND APPROVED by the ALUC for San Diego County at a regular meeting this 6th day of March, 2014, by the following vote:

AYES: Commissioners: Alvarez, Boland, Cox, Gleason, Hubbs, Robinson, Sessom, Smisek

NOES: Commissioners: None

ABSENT: Commissioners: Desmond

ATTEST:

ony R Russell

TONY R. RUSSELL DIRECTOR, CORPORATE & INFORMATION GOVERNANCE / AUTHORITY CLERK

APPROVED AS TO FORM:

BRETON K. LOBNER GENERAL COUNSEL

DEVELOPMENT SERVICES **Project Chronology Muir Flats – Project No. 348058**

Date	Action	Description	City Review Time (Working Days)	Applicant Response (Working Days)
12/03/2013	First Submittal	Project Deemed Complete		
01/09/2014	First Assessment Letter		21 days	
01/27/2014	Second Submittal			11 days
02/07/2014	Second Assessment Letter		9 days	
02/26/2014	Third Submittal			12 days
03/11/2014	Third Assessment Letter		9 days	-
04/03/2014	Fourth Submittal			16 days
04/14/2014	Fourth Review Completed/ Reviews Complete		7 days	
04/15/2014	Environmental Determination – Exemption- NORA prepared			
04/29/2014	Environmental Determination – Exemption – NORA appeal period end		11 days	
05/21/2014	Hearing Officer - Public Hearing		16 days	
TOTAL STA	FF TIME	(Does not include City Holidays or City Furlough)	73 days	
TOTAL APP	PLICANT TIME	(Does not include City Holidays or City Furlough)		39 days
TOTAL PROJECT RUNNING TIME			112 days = 3.7 months	



THE CITY OF SAN DIEGO

DATE OF NOTICE: May 7, 2014

NOTICE OF PUBLIC HEARING HEARING OFFICER

DEVELOPMENT SERVICES DEPARTMENT

DATE OF HEARING:
TIME OF HEARING:
LOCATION OF HEARING:

PROJECT TYPE:

PROJECT NO: PROJECT NAME: APPLICANT: COMMUNITY PLAN AREA: COUNCIL DISTRICT:

CITY PROJECT MANAGER: PHONE NUMBER/E-MAIL: May 21, 2014 8:30 A.M. Council Chambers, 12th Floor, City Administration Building, 202 C Street, San Diego, California 92101 Coastal Development Permit and Tentative Parcel Map, Exempt - PROCESS THREE 348058 <u>MUIR FLATS</u> Amy Martorano Ocean Beach District Two

Laura C. Black, AICP, Development Project Manager (619) 236-6327 / lblack@sandiego.gov

As a property owner, tenant, or person who has requested notice, please be advised that the Hearing Officer will hold a public hearing to approve, conditionally approve, or deny an application for the maintenance of one existing dwelling unit at the front of the lot (to be converted to a condominium), demolition of an existing single story residence and detached garage located at the rear of the property; and the construction a new, two-story, 1,513 square foot condominium building, containing two residential units, at the rear of the property. When completed, the site will contain three residential condominium units. The 5,000 square foot site is located at 4945 and 4947 Muir Avenue in the RM-2-4 zone, Coastal Height Limitation Overlay Zone, Coastal Overlay Zone (Non-Appealable Area), Ocean Beach Cottage Emerging District, Parking Impact Overlay Zone (Beach Impact Area), Residential Tandem Parking Overlay Zone, Airport Approach Overlay Zone, Airport Influence Area for the San Diego International Airport (SDIA), FAA Part 77 Notification Area, the Ocean Beach Precise Plan and Local Coastal Program area. This application was filed on December 3, 2013.

The decision of the Hearing Officer is final unless appealed to the Planning Commission. In order to appeal the decision you must be present at the public hearing and file a speaker slip concerning the application or have expressed interest by writing to the Hearing Officer before the close of the public hearing. The appeal

must be made within 10 working days of the Hearing Officer's decision. Please <u>do not</u> e-mail appeals as they 5 will not be accepted. See Information Bulletin 505 "Appeal Procedure", available at <u>www.sandiego.gov/development-services</u> or in person at the Development Services Department, located at 1222 First Avenue, 3rd Floor, San Diego, CA 92101

The decision made by the Planning Commission is the final decision by the City.

Should the condominium conversion project be approved, tenants may be required to vacate the premises. No units may be sold in this building unless the conversion is approved by the city and until after a public report is issued by the Department of Real Estate. Each tenant has the exclusive right to contract for the purchase of his or her respective unit upon the same terms and conditions that such unit will be initially offered to the general public or terms more favorable to the tenant. The right shall run for a period of not less than 90 days from the date of issuance of the subdivision public report pursuant to Section 11018.2 of the Business and Professions Code, unless the tenant gives prior written notice of his or her intention not to exercise the right.

If you are an existing tenant within this project, you may have rights to certain benefits as outlined in San Diego Municipal Code Section 144.0503. To learn more information regarding these benefits, please contact the Housing Commission at (619) 578-7580, or find the details on their website at: <u>http://www.sdhc.net/haotherprog1h.shtml</u>.

This project was determined to be categorically exempt from the California Environmental Quality Act on April 15, 2014, and the opportunity to appeal that determination ended April 29, 2014.

The final decision by the City of San Diego is not appealable to the California Coastal Commission. If you want to receive a Notice of Final Action, you must submit a written request to the City Project Manager listed above.

If you wish to challenge the City's action on the above proceedings in court, you may be limited to addressing only those issues you or someone else have raised at the public hearing described in this notice, or written in correspondence to the City at or before the public hearing. If you have any questions after reviewing this notice, you can call the City Project Manager listed above.

This information will be made available in alternative formats upon request. To request an agenda in alternative format or to request a sign language or oral interpreter for the meeting, call <u>Support Services at (619) 321-3208</u> at least five working days prior to the meeting to insure availability. Assistive Listening Devices (ALD's) are also available for the meeting upon request.

Internal Order Number: 24004222