

THE CITY OF SAN DIEGO

REPORT TO THE HEARING OFFICER

HEARING DATE: June 19, 2013

REPORT NO. HO-13-052

ATTENTION: Hearing Officer

SUBJECT: WHITE RESIDENCE PROJECT NO. 268982

- LOCATION: 6696 Duck Pond Lane
- APPLICANT: Mark Silva, AIA

SUMMARY

<u>Issue(s)</u>: Should the Hearing Officer approve a Site Development Permit to allow construction of a single family residence through implementation of design guidelines and a MHPA Boundary Line Adjustment to facilitate the proposed site development?

Staff Recommendation(s) -

- Certify Findings to Master EIR No. 268982 and Adopt the Mitigation, Monitoring and Reporting Program; and
- 2. **Approve** Site Development Permit No. 945852 and Multi-Habitat Planning Area Boundary Line Adjustment No. 1044881.

<u>Community Planning Group Recommendation</u> – The Del Mar Mesa Community Planning Group stated that since the proposed project is nearly identical to the previously approved project at this site, the Group recommends approval of the proposed project.

<u>Environmental Review</u>: Findings to a Master Environmental Impact Report No. 268982 have been prepared for the project in accordance with State of California Environmental Quality Guidelines. A Mitigation Monitoring and Reporting Program has been prepared and will be implemented which will reduce, to below a level of significance, any potential impacts identified in the environmental review process.

BACKGROUND

The Del Mar Mesa Specific Plan Land Use map identifies the site is designated for Estate Density Residential and Resource-Based Open Space (Attachment 1). The site is located at 6696

Duck Pond Lane (Attachment 2) in the AR-1-1 and AR-1-2 Zone within the Del Mar Mesa Community Plan in Council District 1. The site is presently undeveloped and sits on the edge of a small draw connected to a finger canyon which is connected to and north of Los Peñasquitos Canyon Preserve. Portions of the site have been previously disturbed and arc absent of vegetation while the majority of the site contains sensitive vegetation and steep hillsides with slopes 25% or greater (Attachment 3). Portions of the site are within the Multi-Habitat Planning Area (MHPA) of the Multiple Species Conservation Program.

A previous project at this site, the Gerst Grading project, proposed a Planned Development Permit to allow a deviation for a fifteen foot front yard setback, MHPA Boundary Line Adjustment and Site Development Permit. The Gerst Grading project was approved by the Planning Commission on December 14, 2006 by Resolution No. 4191-PC. The Gerst Grading project proposed development of a single family structure through implementation of design guidelines to facilitate the proposed site development. The permit for the Gerst Residence was recorded yet not utilized and has expired.

DISCUSSION

The White Residence proposes a Site Development Permit to allow development of a single family structure through implementation of design guidelines and a MHPA Boundary Line Adjustment to facilitate the proposed site development. In accordance with SDMC Section 142.0412(e)(1), the front yard setback is proposed to be reduced by five feet to accommodate Brush Management Zone 1 on a property adjacent to the MHPA. This would allow a 20-foot front setback on the site. The project proposes a twenty foot front yard setback. The proposed project does not propose nor require approval of any deviations from the development regulations. Where human intrusion into the MHPA could occur, the proposed project would prohibit and control human and/or animal access to the MHPA by means of fencing.

The grading proposed for the project would grade forty-three percent of the site or approximately 0.40 acres. The estimated quantity of excavation would be approximately 300 cubic yards and embankment would be approximately 550 cubic yards. The project proposes to import approximately 250 cubic yards. The maximum excavated slope would be 2.5 feet in height and the maximum embankment slope would be nine feet in height. A Keystone type retaining wall system would be constructed on the site with a maximum height of five feet. The wall would be planted according to the landscape plan with native species.

The landscape concept plan indicates all manufactured slopes would be planted to achieve erosion control and stabilize the slopes. The plant palette is composed of California native species and non-native ornamental species, the list includes Aeschylus californica, Achillea millefolium, Comarostaphylis diversifolia, Rhamnus californica, Myoporum 'Putah Creek' and a native mix of hydroseeded species. A remainder area of disturbed habitat measuring 288 square feet and not proposed for development would be restored through revegetation. As required by LDC Section 142.0740(b)(2), all existing invasive species would be removed prior to planting operations. All non-native invasive plants as indicated in the Appendix A of the Biology Report would be removed from the premises and replaced with native ground cover species in accordance with the approved Exhibit "A."

CONCLUSION

Staff has reviewed the application for a Site Development Permit to allow development of a single family structure through implementation of design guidelines and a MHPA Boundary Line Adjustment to facilitate the proposed site development. All issues identified through the review process have been resolved in conformance with adopted City Council policies and relevant regulations of the Land Development Code. Staff has provided draft findings to support approval of the Site Development Permit (Attachment 4) and draft conditions of approval (Attachment 5). Staff recommends the Hearing Officer approve the project as proposed.

ALTERNATIVES

- 1. Approve Site Development Permit No. 945852, with modifications.
- Deny Site Development Permit No. 945852, if the findings required to approve the project cannot be affirmed.

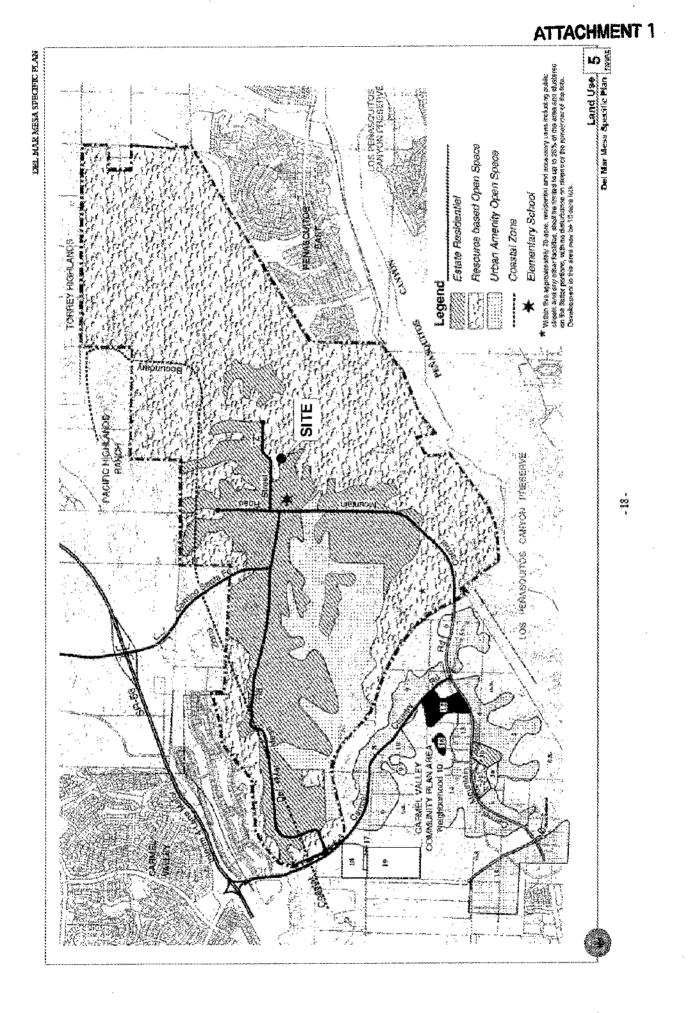
Respectfully submitted,

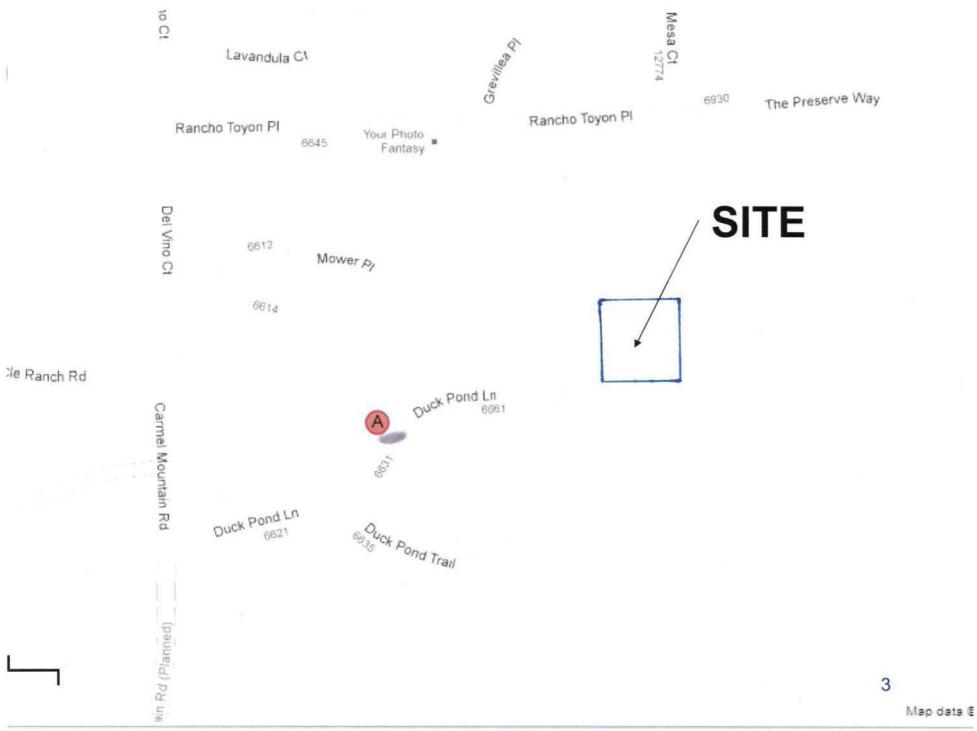
John S. Fisher

Development Project Manager Development Services Department

Attachments:


- 1. Del Mar Mesa Community Plan Land Use Map
- 2. Project Location Map
- 3. Aerial Photograph
- 4. Draft Permit Resolution with Findings
- 5. Draft Permit with Conditions
- 6. Draft Environmental Resolution with MMRP
- 7. Project Plans
- 8. Project Design Guidelines (under separate cover)
- 9. Community Planning Group Recommendation
- 10. Project Data Sheet





ATTACHMENT 2

ATTACHMENT 3



HEARING OFFICER RESOLUTION NO. SITE DEVELOPMENT PERMIT NO. 945852 and MULTIPLE HABITAT PLANNING AREA BOUNDARY LINE ADJUSTMENT NO. 1044881 WHITE RESIDENCE PROJECT NO. 268982- [MMRP]

WHEREAS, WHITE FAMILY TRUST dated April 20, 1999, Owner/Permittee, filed an application with the City of San Dicgo for a permit to construct a new single family residence (as described in and by reference to the approved Exhibits "A" and corresponding conditions of approval for the associated Permit Nos. 945852 and 1044881, on portions of a 0.92 acre site;

WHEREAS, the project site is located at 6696 Duck Pond Lanc in the AR-1-1 and AR-1-2 Zones within the Del Mar Mesa Community Plan;

WHEREAS, the project site is legally described as the Easterly 200 feet of the Southerly 200 feet of the Southwest Quarter of the Northwest Quarter of Section 22, Township 14 South, Range 3 West, San Bernardino Base and Meridian, according to official plat thereof;

WHEREAS, on V13 - DATE, the Hearing Officer of the City of San Diego considered Site Development Permit No. 945852 and Multiple Habitat Planning Area Boundary Line Adjustment No. 1044881 pursuant to the Land Development Code of the City of San Diego;

NOW, THEREFORE, BE IT RESOLVED by the Hearing Officer of the City of San Diego as follows:

That the Hearing Officer adopts the following written Findings, dated V19 - DATE.

FINDINGS:

Site Development Permit - Section 126.0504

- A. Findings for all Site Development Permits
- 1. The proposed development will not adversely affect the applicable land use plan. The White Residence inoposes to construct a new single family residence through the implementation of design guidelines and a Multiple Habitat Planning Area Boundary Line Adjustment. The Del Mar Mesa Specific Plan designates the site as Estate Residential and Resource Based Open Space. The site will be developed in a manner consistent with the adopted policies of the Del Mar Mesa Specific Plan. The Estate Residential portion of the site will be developed with a new single family residence through the implementation of design guidelines and other accessory uses consistent with the AR-1-1 and AR-1-2 Zones and the Del Mar Mesa Specific Plan and the Resource Based Open Space designated portion of the site will be preserved as open space through a covenant of easement to protect the function and values of the open space. As such and because the proposed use and project are consistent with the AR-1-1 and AR-1-2 Zones and the Del Mar Mesa Specific Plan, the proposed development will not adversely affect the applicable land use plan. The Multiple Habitat Planning Area Boundary Line Adjustment is supported by the wildlife agencies and city staff as being consistent with the goals of the Multiple Species Conservation Program.

- 2. The proposed development will not be detrimental to the public health, safety, and welfare. The White Residence proposes to construct a new single family residence through the implementation of design guidelines and a Multiple Habitat Planning Area Boundary Line Adjustment. The White Residence project will not be detrimental to public health, safety and welfare in that the permit controlling the development and continued use of the proposed project for this site contains specific conditions addressing the project compliance with the City's codes, policies, regulations and other regional, state, and federal regulations to prevent detrimental impacts to the health, safety and general welfare of persons residing and/or working in the area. Conditions of approval require compliance with several operational constraints and development controls intended to assure the continued health, safety and general welfare of persons residing or working in the area.
- 3. The proposed development will comply with the applicable regulations of the Land Development Code, including any allowable deviations pursuant to the Land Development Code. The White Residence proposes to construct a new single family residence through the implementation of design guidelines and a Multiple Habitat Planning Area Boundary Line Adjustment. In accordance with SDMC Section 142.0412(e)(1), the front yard setback is proposed to be reduced by five feet to accommodate Brush Management Zone 1 on a property adjacent to the MHPA and will allow a twenty toot front setback on the site. The proposed project is consistent with the AR-1-1 and AR-1-2 Zones and the Del Mar Mesa Specific Plan and no deviations are required to approve the project as proposed.

B. Supplemental Findings--Environmentally Sensitive Lands

- 1. The site is physically suitable for the design and siting of the proposed development and the development will result in minimum disturbance to environmentally sensitive lands. The White Residence proposes to construct a new single family residence through the implementation of design guidelines and a Multiple Habitat Planning Area Boundary Line Adjustment. The project site is located within geologic hazard zones 51 and 53 as shown on the City's Seismic Safety Study Geologic Hazards Maps. Zone 51 is characterized by level mesas underlain by terrace deposits and bedrock, nominal risk. Zone 53 is characterized by level or sloping to steep terrain with unfavorable geologic structure, low to moderate risk. The determination of City professional staff is the site is physically suitable for the design and siting of the proposed development and the development will result in minimum disturbance to environmentally sensitive lands. The Multiple Habitat Planning Area Boundary Line Adjustment is supported by the wildlife agencies and city staff as being consistent with the goals of the Multiple Species Conservation Program.
- 2. The proposed development will minimize the alteration of natural land forms and will not result in undue risk from geologic and erosional forces, flood hazards, or fire hazards. The White Residence proposes to construct a new single family residence through the implementation of design guidelines and a Multiple Habitat Planning Area Boundary Line Adjustment. A minimal amount of grading will be constructed, an estimated amount of 550 cubic yards will be necessary as authorized by a grading permit. The project site is located within geologic hazard zones 51 and 53 as shown on the City's Seismic Safety Study Geologic Hazards Maps. Zone 51 is characterized by level mesas underlain by terrace deposits and bedrock, nominal risk. Zone 53 is characterized by level or sloping to steep terrain with unfavorable geologic structure, low to moderate risk. All manufactured slopes and graded pads will include erosion control to prevent

erosion of the site and the movement of soil off the site. The site is not subject to flooding and is not within a flood way or flood channel. Brush management will be included in the development of the site to limit the risks from wildfires to structures and inhabitants. Licensed professional city staff concluded there is no undue risk from geologic forces, erosional forces, flood hazards or fire hazards. The White Residence will minimize the alteration of natural land forms and will not result in undue risk from geologic and erosional forces, flood hazards, or fire hazards.

- The proposed development will be sited and designed to prevent adverse impacts on any 3. adjacent environmentally sensitive lands. The White Residence proposes to construct a new single family residence through the implementation of design guidelines and a Multiple Habitat Planning Area Boundary Line Adjustment. The project will implement the adjacency guidelines of the MSCP program to climinate or minimize the effects of development adjacent to the Multiple Habitat Planning Area. All biological impacts resulting from development of the site will be mitigated in accordance with the final Biology Report and the requirements of the Site Development Permit. The Site Development Permit requires the Owner/Permittee to enter into a Maintenance Agreement for the ongoing permanent BMP maintenance, incorporate any construction Best Management Practices necessary to comply with Chapter 14, Article 2, Division 1 (Grading Regulations) of the San Dicgo Municipal Code and submit for review and approval a Water Pollution Control Plan in accordance with the guidelines in Appendix E of the City's Storm Water Standards. Where human intrusion into the Multiple Habitat Planning Area could occur, the proposed project will prohibit human access to the Multiple Habitat Planning Area by means of fencing. The long term function and value of on-site adjacent environmentally sensitive lands will be protected through the terms and conditions of a covenant of easement recorded on the title of the property over the sensitive lands. The Multiple Habitat Planning Area Boundary Line Adjustment is supported by the wildlife agencies and city staff as being consistent with the goals of the Multiple Species Conservation Program,
- 4. The proposed development will be consistent with the City of San Diego's Multiple Species Conservation Program (MSCP) Subarea Plan. The White Residence proposes to construct a new single family residence through the implementation of design guidelines and a Multiple Habitat Planning Area Boundary Line Adjustment. The Multiple Habitat Planning Area Boundary Line Adjustment is supported by the wildlife agencies and city staff as being consistent with the goals of the Multiple Species Conservation Program. The proposed development is partially within the Multiple Habitat Planning Area and will be consistent with the Multiple Species Conservation Program Subarea Plan with the approval of the Boundary Line Adjustment. All areas on-site within the Multiple Habitat Planning Area will be protected by a covenant of easement.
- 5. The proposed development will not contribute to the erosion of public beaches or adversely impact local shoreline sand supply. The White Residence proposes to construct a new single family residence through the implementation of design guidelines and a Multiple Habitat Planning Area Boundary Line Adjustment. The site is approximately five miles in a straight line from the Pacific Ocean. There are no creeks, streams, rivers or drainage facilities which would carry large particle sediments to the shoreline of any public beaches capable of causing erosion or impacting local shoreline sand supply. The Site Development Permit requires the Owner/Permittee to enter into a Maintenance Agreement for the ongoing permanent BMP maintenance, incorporate any construction Best Management Practices necessary to comply with Chapter 14, Article 2, Division 1 (Grading Regulations) of the San Diego Municipal Code and

submit for review and approval a Water Pollution Control Plan in accordance with the guidelines in Appendix E of the City's Storm Water Standards. The White Residence will not contribute to the erosion of public beaches or adversely impact local shoreline sand supply.

6. The nature and extent of mitigation required as a condition of the permit is reasonably related to, and calculated to alleviate, negative impacts created by the proposed development. The White Residence proposes to construct a new single family residence through the implementation of design guidelines and a Multiple Habitat Planning Area Boundary Line Adjustment. The owner will preserve other sensitive lands in perpetuity at a ratio adopted by the City of San Diego and in agreement with the policies of the California Department of Fish and Game and the US Fish and Wildlife Service. The mitigation is directly related to the impacts which will be caused by the project and is proportional to the impact. The mitigation is calculated to alleviate the negative impacts created by the proposed White Residence.

BE IT FURTHER RESOLVED that, based on the findings hereinbefore adopted by the Hearing Officer, Site Development Permit No. 945852 and Multiple Habitat Planning Area Boundary Line Adjustment No. 1044881 is hereby GRANTED by the Hearing Officer to the referenced Owner/Permittee, in the form, exhibits, terms and conditions as set forth in Permit Nos. 945852 and 1044881, a copy of which is attached hereto and made a part hereof.

John S. Fisher Development Project Manager Development Services

Adopted on: V27 - DATE OF APPROVAL

Job Order No. 24002438

RECORDING REQUESTED BY CITY OF SAN DIEGO DEVELOPMENT SERVICES PERMIT INTAKE, MAIL STATION 501

WHEN RECORDED MAIL TO PROJECT MANAGEMENT PERMIT CLERK MAIL STATION 501

INTERNAL ORDER NUMBER: 24002438

SPACE ABOVE THIS LINE FOR RECORDER'S USE

SITE DEVELOPMENT PERMIT NO. 945852 and MULTI-HABITAT PLANNING AREA BOUNDARY LINE ADJUSTMENT NO. 1044881 WHITE RESIDENCE PROJECT NO. 268982-MMRP] HEARING OFFICER

This Site Development Permit No. 945852 and Multi-Habitat Planning Area Boundary Line Adjustment No. 1044881 is granted by the Hearing Officer of the City of San Diego to WHITE FAMILY TRUST dated April 20, 1999, Owner/Permittee, pursuant to San Diego Municipal Code [SDMC] section 126.0501 and 143.0101. The 0.92 acre site is located at 6696 Duck Pond Lane in the AR-1-1 and AR-1-2 Zones within the Del Mar Mesa Community Plan. The project site is legally described as the Easterly 200 feet of the Southerly 200 feet of the Southwest Quarter of the Northwest Quarter of Section 22, Township 14 South, Range 3 West, San Bernardino Base and Meridian, according to official plat thereof.

Subject to the terms and conditions set forth in this Permit, permission is granted to Owner/Permittee to construct a new single family residence described and identified by size, dimension, quantity, type, and location on the approved exhibits [Exhibit "A"] dated [INSERT Approval Date], on file in the Development Services Department.

The project shall include:

- a. Construction of a new single family residence through the implementation of design guidelines and a Multi-Habitat Planning Area Boundary Line Adjustment;
- b. Grading, retaining walls, landscaping, fencing and other minor improvements;
- c. Off-street parking; and
- d. Public and private accessory improvements determined by the Development Services Department to be consistent with the land use and development standards for this site in

accordance with the adopted community plan, the California Environmental Quality Act [CEQA] and the CEQA Guidelines, the City Engineer's requirements, zoning regulations, conditions of this Permit, and any other applicable regulations of the SDMC.

STANDARD REQUIREMENTS:

1. This permit must be utilized within thirty-six (36) months after the date on which all rights of appeal have expired. If this permit is not utilized in accordance with Chapter 12, Article 6, Division 1 of the SDMC within the 36 month period, this permit shall be void unless an Extension of Time has been granted. Any such Extension of Time must meet all SDMC requirements and applicable guidelines in effect at the time the extension is considered by the appropriate decision maker. This permit must be utilized by [ENTER DATE including the appeal time].

2. No permit for the construction, occupancy, or operation of any facility or improvement described herein shall be granted, nor shall any activity authorized by this Permit be conducted on the premises until:

- a. The Owner/Permittee signs and returns the Permit to the Development Services Department; and
- b. The Permit is recorded in the Office of the San Diego County Recorder.

3. While this Permit is in effect, the subject property shall be used only for the purposes and under the terms and conditions set forth in this Permit unless otherwise authorized by the appropriate City decision maker.

4. This Permit is a covenant running with the subject property and all of the requirements and conditions of this Permit and related documents shall be binding upon the Owner/Permittee and any successor(s) in interest.

5. The continued use of this Permit shall be subject to the regulations of this and any other applicable governmental agency.

6. Issuance of this Permit by the City of San Diego does not authorize the Owner/Permittee for this Permit to violate any Federal, State or City laws, ordinances, regulations or policies including, but not limited to, the Endangered Species Act of 1973 [ESA] and any amendments thereto (16 U.S.C. § 1531 et seq.).

7. In accordance with authorization granted to the City of San Diego from the United States Fish and Wildlife Service [USFWS] pursuant to Section 10(a) of the federal Endangered Species Act [ESA] and by the California Department of Fish and Wildlife [CDFW] pursuant to California Fish and Game Code Section 2835 as part of the Multi-Species Conservation Program [MSCP], the City of San Diego through the issuance of this Permit hereby confers upon Owner/Permittee the status of Third Party Beneficiary as provided for in Section 17 of the City of San Diego Implementing Agreement [IA], executed on July 16, 1997, and on file in the Office of the City Clerk as Document No. OO-18394. Third Party Beneficiary status is conferred upon Owner/Permittee by the City: (1) to grant Owner/Permittee the legal standing and legal right to utilize the take authorizations granted to the City pursuant to the MSCP within the context of those limitations imposed under this Permit and the IA, and (2) to assure Owner/Permittee that no existing mitigation obligation imposed by the City of San Diego pursuant to this Permit shall be altered in the future by the City of San Diego, USFWS, or CDFW, except in the limited circumstances described in Sections 9.6 and 9.7 of the IA. If mitigation lands are identified but not yet dedicated or preserved in perpetuity, maintenance and continued recognition of Third Party Beneficiary status by the City is contingent upon Owner/Permittee maintaining the biological values of any and all lands committed for mitigation pursuant to this Permit and of full satisfaction by Owner/Permittee of mitigation obligations required by this Permit, in accordance with Section 17.1D of the IA.

8. The Owner/Permittee shall secure all necessary building permits. The Owner/Permittee is informed that to secure these permits, substantial building modifications and site improvements may be required to comply with applicable building, fire, mechanical, and plumbing codes, and State and Federal disability access laws.

9. Construction plans shall be in substantial conformity to Exhibit "A." Changes, modifications, or alterations to the construction plans are prohibited unless appropriate application(s) or amendment(s) to this Permit have been granted.

10. All of the conditions contained in this Permit have been considered and were determinednecessary to make the findings required for approval of this Permit. The Permit holder is required to comply with each and every condition in order to maintain the entitlements that are granted by this Permit.

If any condition of this Permit, on a legal challenge by the Owner/Permittee of this Permit, is found or held by a court of competent jurisdiction to be invalid, unenforceable, or unreasonable, this Permit shall be void. However, in such an event, the Owner/Permittee shall have the right, by paying applicable processing fees, to bring a request for a new permit without the "invalid" conditions(s) back to the discretionary body which approved the Permit for a determination by that body as to whether all of the findings necessary for the issuance of the proposed permit can still be made in the absence of the "invalid" condition(s). Such hearing shall be a hearing de novo, and the discretionary body shall have the absolute right to approve, disapprove, or modify the proposed permit and the condition(s) contained therein.

11. The Owner/Permittee shall defend, indemnify, and hold harmless the City, its agents, officers, and employees from any and all claims, actions, proceedings, damages, judgments, or costs, including attorney's fees, against the City or its agents, officers, or employees, relating to the issuance of this permit including, but not limited to, any action to attack, set aside, void, challenge, or annul this development approval and any environmental document or decision. The City will promptly notify Owner/Permittee of any claim, action, or proceeding and, if the City should fail to cooperate fully in the defense, the Owner/Permittee shall not thercafter be responsible to defend, indemnify, and hold harmless the City or its agents, officers, and

employees. The City may elect to conduct its own defense, participate in its own defense, or obtain independent legal counsel in defense of any claim related to this indemnification. In the event of such election, Owner/Permittee shall pay all of the costs related thereto, including without limitation reasonable attorney's fees and costs. In the event of a disagreement between the City and Owner/Permittee regarding litigation issues, the City shall have the authority to control the litigation and make litigation related decisions, including, but not limited to, settlement or other disposition of the matter. However, the Owner/Permittee shall not be required to pay or perform any settlement unless such settlement is approved by Owner/Permittee.

ENVIRONMENTAL/MITIGATION REQUIREMENTS:

12. Mitigation requirements in the Mitigation, Monitoring, and Reporting Program [MMRP] shall apply to this Permit. These MMRP conditions are hereby incorporated into this Permit by reference.

13. The mitigation measures specified in the MMRP and outlined in Findings to Master Environmental Impact Report No. 268982, shall be noted on the construction plans and specifications under the heading ENVIRONMENTAL MITIGATION REQUIREMENTS.

14. The Owner/Permittee shall comply with the MMRP as specified in Findings to Master Environmental Impact Report No. 268982, to the satisfaction of the Development Services Department and the City Engineer. Prior to issuance of any construction permit, all conditions of the MMRP shall be adhered to, to the satisfaction of the City Engineer. All mitigation measures described in the MMRP shall be implemented for the following issue arcas:

Biological Resources Land Use (MSCP/MHPA)

ENGINEERING REQUIREMENTS:

15. Prior to the issuance of any construction permits, the Owner/Permittee shall enter into a Maintenance Agreement for the ongoing permanent BMP maintenance, satisfactory to the City Engineer.

16. Prior to the issuance of any construction permits, the Owner/Permittee shall incorporate any construction Best Management Practices necessary to comply with Chapter 14, Article 2, Division 1 (Grading Regulations) of the San Diego Municipal Code, into the construction plans or specifications, satisfactory to the City Engineer.

17. Prior to the issuance of any construction permits, the Owner/Permittee shall submit a Water Pollution Control Plan (WPCP). The WPCP shall be prepared in accordance with the guidelines in Appendix E of the City's Storm Water Standards, satisfactory to the City Engineer.

18. The drainage system proposed for this development is private and subject to approval by the City Engineer.

19. Prior to the issuance of a building permit, the Owner/Permittee shall obtain a grading permit for the grading proposed for this project. All grading shall conform to requirements in accordance with the City of San Diego Municipal Code in a manner satisfactory to the City Engineer.

LANDSCAPE REQUIREMENTS:

20. Prior to issuance of any engineering permits for grading, the Owner/Permittee shall submit complete landscape construction documents, including plans, details, and specifications, including a permanent automatic irrigation system unless otherwise approved, for the required revegetation and hydro-seeding of all disturbed land in accordance with the Landscape Standards, to the satisfaction of the Development Services Department. All plans shall be in substantial conformance to this permit and Exhibit "A."

21. Prior to issuance of any construction permits for structures, complete landscape and irrigation construction documents consistent with the Landscape Standards shall be submitted to the Development Services Department for approval. The construction documents shall be in substantial conformance with Exhibit "A." Construction plans shall take into account a 40 square foot area around each tree which is unencumbered by hardscape and utilities as set forth under LDC 142.0403(b)5.

22. The Owner/Permittee shall be responsible for the installation and maintenance of all landscape improvements consistent with the Land Development Code: Landscape Regulations and the Land Development Manual: Landscape Standards. Invasive species are prohibited from being planted adjacent to any caryon, water course, wet land or native habitats within the city limits of San Diego. Invasive plants are those which rapidly self propagate by air born seeds or trailing as noted in section 1.3 of the Landscape Standards.

23. The Owner/Permittee shall be responsible to ensure that irrigation drainage run off shall be directed away from the Multi-Habitat Preserve Area to ensure that no impacts occur from runoff in any of these areas.

24. All required landscape shall be maintained in a disease, weed and litter free condition at all times. Severe pruning or "topping" of trees is not permitted unless specifically noted in this Permit. The trees shall be maintained in a site manner to allow each tree to grow to its mature height and spread.

BRUSH MANAGEMENT PROGRAM REQUIREMENTS:

25. The Owner/Permittee shall implement the following requirements in accordance with the Brush Management Program shown on Exhibit "A" Brush Management Plan, on file in the Office of the Development Services Department.

26. Prior to issuance of any engineering permits for grading, landscape construction documents required for the engineering permit shall be submitted showing the brush management zones on the property in substantial conformance with Exhibit "A."

27. The Brush Management Program shall consist of two zones consistent with the Brush Management regulations of the Land Development Code section 142.0412 as follows: The proposed development shall have a Zone One ranging from 35 to 55 feet and a Zone Two ranging from 35 to 65 feet as shown on the Brush Management Plan of Exhibit "A."

28. Within Zone One, combustible accessory structures, including, but not limited to decks, trellises, gazebos, et cetera, are not permitted, while non-combustible accessory structures may be approved within the designated Zone One area subject to Fire Marshall and the Development Services Department approval.

29. The following note shall be provided on the Brush Management Construction Documents: "It shall be the responsibility of the Permittee to schedule a pre-construction meeting on site with the contractor and the Development Services Department to discuss and outline the implementation of the Brush Management Program."

30. In Zones One and Two, plant material shall be selected to visually blend with the existing hillside vegetation. No invasive plant material shall be permitted as jointly determined by the Landscape Section and the Environmental Analysis Section.

31. Prior to Final Inspection and Framing Inspection for any building, the approved Brush Management Program shall be implemented.

32. The Brush Management Program shall be maintained at all times in accordance with the City of San Diego's Landscape Standards.

MULTI-SPECIES CONSERVATION PROGRAM:

33. Prior to issuance of any grading permits, the on-site MHPA shall be conveyed to the City's MSCP preserve through either a covenant of easement granted in favor of the City and wildlife agencies or dedication of land in fee title to the City. Conveyance of any land in fee to the City shall require approval from the Park and Recreation Department Open Space Division Deputy Director and shall exclude detention basins or other stormwater control facilities, brush management areas, landscape/revegetation areas, and graded slopes. To facilitate MHPA conveyance, any non-fee areas shall have covenant of casements for MHPA lands placed over them if located in the MHPA, and be maintained in perpetuity by the Owner/Permittee unless otherwise agreed to by the City for acceptance of dedicated land in fee title.

34. Prior to issuance of any grading permits, 0.51 acres on-site and 0.3 acres off site within the MHPA on APN 308-020-1000 shall be conveyed to the City's MSCP preserve through a covenant of easement.

PLANNING/DESIGN REQUIREMENTS:

35. Owner/Permittee shall maintain a minimum of two off-street parking spaces on the property at all times. Parking spaces shall comply at all times with the SDMC and shall not be

converted for any other use unless otherwise authorized by the appropriate City decision maker in accordance with the SDMC.

36. A topographical survey conforming to the provisions of the SDMC may be required if it is determined, during construction, that there may be a conflict between the building(s) under construction and a condition of this Permit or a regulation of the underlying zone. The cost of any such survey shall be borne by the Owner/Permittee.

37. Prior to the issuance of any construction permits, the Owner/Permittee shall execute and record a Covenant of Easement which ensures preservation of the Environmentally Sensitive Lands that are outside the allowable development area on the premises as shown on Exhibit "A" for Sensitive Biological Resources, in accordance with SDMC section 143.0152. The Covenant of Easement shall include a legal description and an illustration of the premises showing the development area and the Environmentally Sensitive Lands as shown on Exhibit "A."

38. The 4:1 slopes established by the approved grading plan shall be planted and maintained as a visual transition from adjacent natural open space to the development pad. A mix of native and visually compatible non-native trees, shrubs and groundcovers shall be grouped into informal arrangements to blend with the natural landscape. Trees and large shrubs shall be placed to soften and screen the building. Structures shall not be located within the transitional slope, except for a house designed as a "down side split" as provided for in the White Residence Design Guidelines, Paragraph 'M' and 'D.1.' All structures shall comply with the Brush Management requirements of this permit.

39. All private outdoor lighting shall be shaded and adjusted to fall on the same premises where such lights are located and in accordance with the applicable regulations in the SDMC and the Del Mar Mesa Specific Plan. In order to preserve the rural character and dark night skies of Del Mar Mesa, all outdoor lighting from homes for the purposes of safety and security shall be designed to minimize the emission of light rays onto neighboring lots and open space. The lighting of private recreational facilities, such as tennis courts, shall not be permitted. Swimming pools may be lighted for safety purposes, using ground lighting that does not project more than six feet from the lighting source on the same lot.

40. Disclosure shall be made to all future homebuyers that Del Mar Mesa is a semi-rural community which permits residents to maintain horses and horse stables on their residential property subject to the horse-keeping provisions of the SDMC, Section 44.0308.

41. All development shall utilize materials that blend with the natural landscape and specify neutral, earth-tone, muted colors.

42. Required fencing or other physical barriers between designated private use areas and common brush management and/or MHPA/open space lots shall not be altered, removed or relocated.

PUBLIC UTILITIES DEPARTMENT REQUIREMENTS:

43. Prior to the issuance of any building permits, the Owner/Permittee shall apply for a plumbing permit for the installation of appropriate private back flow prevention device(s), on each water service, domestic, fire and irrigation, in a manner satisfactory to the Director of Public Utilities and the City Engineer.

44. No trees or shrubs exceeding three feet in height at maturity shall be installed within ten feet of any water and sewer facilities.

PARK & RECREATION REQUIREMENTS:

45. No brush management shall be allowed on adjacent City fee-owned open space. All required brush management will be addressed on-site, within the project parcel boundaries.

46. No drainage structures shall be allowed offsite on the adjacent City-owned open space. Storm water flow from on-site to off-site open space must occur at non-erodible velocities. There shall be no increase in storm water discharge volumes or velocity to the offsite open space.

INFORMATION ONLY:

- The issuance of this discretionary use permit alone does not allow the immediate commencement or continued operation of the proposed use on site. The operation allowed by this discretionary use permit may only begin or recommence after all conditions listed on this permit are fully completed and all required ministerial permits have been issued and received final inspection.
- Any party on whom fees, dedications, reservations, or other exactions have been imposed as conditions of approval of this Permit, may protect the imposition within ninety days of the approval of this development permit by filing a written protest with the City Clerk pursuant to California Government Code-section 66020.
- This development may be subject to impact fees at the time of construction permit issuance.

APPROVED by the Hearing Officer of the City of San Diego on [INSERT Approval Date] and [Approved Resolution Number].

Permit Type/PTS Approval No.: SDP No. 945852 Date of Approval:

AUTHENTICATED BY THE CITY OF SAN DIEGO DEVELOPMENT SERVICES DEPARTMENT

John S. Fisher Development Project Manager

NOTE: Notary acknowledgment must be attached per Civil Code section 1189 et seq.

The undersigned Owner/Permittee, by execution hereof, agrees to each and every condition of this Permit and promises to perform each and every obligation of Owner/Permittee hereunder.

WHITE FAMILY TRUST dated April 20, 1999 Owner/Permittee

Bу

Alton V. White Trustee

WHITE FAMILY TRUST dated April 20, 1999 Owner/Permittee

By

Sandy L. White Trustee

NOTE: Notary acknowledgments must be attached per Civil Code section 1189 et seq.

Attachment 6

RESOLUTION NUMBER R-

ADOPTED ON

A RESOLUTION ADOPTING FINDINGS AND MITIGATION MONITORING AND REPORTING PROGRAM FOR THE WHITE RESIDENCE PROJECT NO. 268982

WHEREAS, on February 1, 2012, the WHITE FAMILY TRUST dated April 20, 1999 submitted an application to City of San Diego, Development Services Department for a SITE DEVELOPMENT PERMIT AND MULTI-HABITAT PLANNING AREA BOUNDARY LINE ADJUSTMENT to allow for the grading of a 0.92 acre site for future construction of one single dwelling unit in accordance with the Del Mar Mesa Community Architectural Design Guidelines within the Del Mar Mesa Specific Plan for the WHITE RESIDENCE PROJECT (Project); and

WHEREAS, the matter was set for a public hearing to be conducted by the Hearing Officer of the City of San Diego; and

WHEREAS, the issue was heard by the Hearing Officer on June 19, 2013; and

WHEREAS, the City Council had previously certified Master Environmental Impact Report (MEIR) No. 95-0353 on July 30, 1996 for the Del Mar Mesa Specific Plan; and

WHEREAS, the White Residence project site is within the Del Mar Mesa Specific Plan area; and

WHEREAS, in connection with the consideration of the White Residence project the Hearing Officer considered MEIR No. 95-0353, Findings to EIR No. 95-0353, and the Initial Study prepared for the White Residence project, NOW THEREFORE,

BE IT RESOLVED, by the Hearing Officer of the City of San Diego, that it makes the following findings with respect to the White Residence Project in compliance with the California Environmental Quality Aet of 1970 (CEQA) (Public Resources Code Section 21000 et seq.), as amended, and the State CEQA Guidelines thereto (California Code of Regulations, Title 14, Chapter 3, Section 15000 et seq.), that the findings reflect the independent judgment of the City of San Diego as Lead Agency, and that the information contained in MEIR No. 95-0353, the Findings to EIR No. 95-0353, the Initial Study prepared for the White Residence Project, and any comments received during the public review process, has been reviewed and considered by the Hearing Officer:

a) Implementation of the proposed project would not result in any additional significant effects on the environment beyond those identified in the Master Environmental Impact Report, as defined in Subdivision (d) of Section 21158 of the Public Resources Code. As such, the

Attachment 6

proposed project would not require additional mitigation measures and/or alternatives analysis, and the White Residence Project is within the scope of the MEIR No. 95-0353.

b) No substantial changes have occurred with respect to the circumstances under which the Del Mar Mesa (Subarea V) Master Environmental Impact Report No. 95-0353 was certified, there is no new available information which was not known and could not have been known at the time that the MEIR was certified has become available.

BE IT RESOLVED, that pursuant to State CEQA Guidelines Section 15177(d) and California Public Resources Code Section 21081.6, the Hearing Officer hereby adopts the project-specific Mitigation Monitoring and Reporting Program, or alterations to implement the changes to the White Residence Project as required by this Hearing Officer in order to mitigate or avoid significant effects on the environment, which is attached hereto as Exhibit A.

BE IT RESOLVED, that the Findings (No. 268982) to MEIR No. 95-0353, and other documents constituting the record of proceedings upon which the approval is based are available to the public at the office of the DEVELOPMENT SERVICES DEPARTMENT, 1222 FIRST AVENUE, SAN DIEGO, CA 92101 or CITY CLERK, 202 C STREET, SAN DIEGO, CA 92101.

BE IT FURTHER RESOLVED, that the Development Services Department is directed to file a Notice of Determination with the Clerk of the Board of Supervisors for the County of San Diego regarding the White Residence Project.

APPROVED:

By:

John S. Fisher Development Project Manager

ATTACHMENT: Exhibit A - Mitigation Monitoring and Reporting Program

EXHIBIT A

MITIGATION MONITORING AND REPORTING PROGRAM

SITE DEVELOPMENT PERMIT (SDP) NO. 945852 and MULTI-HABITAT PLANNING AREA (MHPA) BOUNDARY LINE ADJUSTMENT NO. 1044881 WHITE RESIDENCE PROJECT NO. 268982

This Mitigation Monitoring and Reporting Program is designed to ensure compliance with Public Resources Code Section 21081.6 during implementation of mitigation measures. This program identifies at a minimum: the department responsible for the monitoring, what is to be monitored, how the monitoring shall be accomplished, the monitoring and reporting schedule, and completion requirements. A record of the Mitigation Monitoring and Reporting Program will be maintained at the offices of the Advanced Planning and Engineering Division, 1222 First Avenue, Fifth Floor, San Diego, CA, 92101. All mitigation measures contained in Findings No. 268982 to MEIR No.95-0353 shall be made conditions of SITE DEVELOPMENT PERMIT (SDP) NO. 945852 as may be further described below.

A. GENERAL REQUIREMENTS - PART I

Plan Check Phase (prior to permit issuance)

- 1. Prior to issuance of a Notice to Proceed (NTC) or any construction permits, including but not limited to the first Grading Permit, Demolition Plans/Permits and Building Plans/Permits, or any construction related activity on-site, the Development Services Department (DSD) Director's Environmental Designee (ED) shall review and approve all Construction Documents (CD) (plans, specification, details, etc.) to ensure the MMRP requirements have been incorporated
- In addition, the ED shall verify that the MMRP Conditions/Notes that apply ONLY to the construction phases of this project are included VERBATIM, under the heading, "ENVIRONMENTAL/MITIGATION REQUIREMENTS."
- 3. These notes must be shown within the first three (3) sheets of the construction documents in the format specified for engineering construction document templates as shown on the City website:

http://www.sandiego.gov/development-services/industry/standtemp.shtml

4. The **TITLE INDEX SHEET** must also show on which pages the "Environmental/Mitigation Requirements" notes are provided.

B. GENERAL REQUIREMENTS – PART II Post Plan Check (After permit issuance/Prior to start of construction)

1. PRE CONSTRUCTION MEETING IS REQUIRED TEN (10) WORKING DAYS PRIOR TO BEGINNING ANY WORK ON THIS PROJECT. The PERMIT HOLDER/OWNER is responsible to arrange and perform this meeting by contacting the CITY RESIDENT ENGINEER (RE) of the Field Engineering Division and City staff from MITIGATION MONITORING COORDINATION (MMC). Attendees must also include the Permit holder's Representative(s), Job Site Superintendent and the following consultants as necessary: *QUALIFIED BIOLOGIST*

Note: Failure of all responsible Permit Holder's representatives and consultants to attend shall require an additional meeting with all parties present.

CONTACT INFORMATION:

a) The PRIMARY POINT OF CONTACT is the **RE** at the Field Engineering Division
858-627-3200
b) For Clarification of ENVIRONMENTAL REQUIREMENTS, it is also required to call

RE and MMC at 858-627-3360

2. MMRP COMPLIANCE: This Project, Project Tracking System (PTS) No. 268982 or for subsequent future projects the associated PTS No, shall conform to the mitigation requirements contained in the associated Environmental Document and implemented to the satisfaction of the DSD's ED, MMC and the City Engineer (RE). The requirements may not be reduced or changed but may be annotated (i.e. to explain when and how compliance is being met and location of verifying proof, etc.). Additional clarifying information may also be added to other relevant plan sheets and/or specifications as appropriate (i.e., specific locations, times of monitoring, methodology, etc.

Note: Permit Holder's Representatives must alert RE and MMC if there are any discrepancies in the plans or notes, or any changes due to field conditions. All conflicts must be approved by RE and MMC BEFORE the work is performed.

3. OTHER AGENCY REQUIREMENTS: Evidence that any other agency requirements or permits have been obtained or are in process shall be submitted to the RE and MMC for review and acceptance prior to the beginning of work or within one week of the Permit Holder obtaining documentation of those permits or requirements. Evidence shall include copies of permits letters of resolution or other documentation issued by the responsible agency as applicable.

NONE REQUIRED FOR THIS PROJECT

- 4. MONITORING EXHIBITS: All consultants are required to submit, to RE and MMC, a monitoring exhibit on a 11x17 reduction of the appropriate construction plan, such as site plan, grading, landscape, etc., marked to clearly show the specific areas including the LIMIT OF WORK; scope of that discipline's work, and notes indicating when in the construction schedule that work will be performed. When necessary for clarification, a detailed methodology of how the work will be performed shall be included.
- 5. OTHER SUBMITTALS AND INSPECTIONS: The Permit Holder/Owner's representative shall submit all required documentation, verification letters, and requests for all associated inspections to the RE and MMC for approval per the following schedule:

Document Submittal/Inspection Checklist

Issue Area	Document submittal	Associated Inspection/Approvals/Note
General	Consultant Qualification Letters	Prior to Pre-construction Mtg.
General	Consultant Const. Monitoring	Prior to or at Pre-Con Mtg.
Biology	Biological Letter Report	Precon survey observation
Bond Release	Request for Bond Release	Final MMRP Inspections Prior to
		Bond Release Letter

C. SPECIFIC MMRP ISSUE AREA CONDITIONS/REQUIREMENTS

BIOLOGICAL RESOURCES (MITIGATION FOR DIRECT IMPACTS TO TIER 1 HABITAT)

THIS PROJECT REQUIRES IMPLEMENTATION OF AIFIGATION FOR DIRECT IMPACTS TO, SCRUB OAK CHAPARRAL AND HISTORIC SCRUB OAK CHAPARRAL (TIER I) IN ACCORDANCE WITH THE *Biological Technical Report for The White Property*, prepared by Helix Environmental Planning, Inc. (April 2013) and as indicated in Tables 1 and 2 below.

- 1. Prior to the issuance of any construction pennit, including but not limited to, the first Grading Permit, Demolition Plans/Permits and Building Plans/Permits; the owner/permittee shall provide evidence of the following to the satisfaction of the Assistant Deputy Director (ADD) Environmental Designee (ED) of the Development Services Department (DSD):
 - a. On-site conservation of 0.12-acre of Scrub Oak Chaparral through placement of a Conservation Easement within the development parcel, outside of the grading footprint and Brush Management Zone 2; and
 - b. Off-site purchase of 0.10-acres of Southern Maritime Chaparral (Tier 1) inside the City of San Diego's MHPA from the Five-Acre Del Mar Mesa Mitigation Parcel (APN 308-020-10) as noted in Table 2 below.

VEGETATION COMMUNITY	TIER	REQUIRED	PROPOSED MITIGATION	
	TIER	MITIGATION	ON-SITE/OFF-SITE	TOTAL
Scrub oak chaparral	T.	0.08	0.12	0.12
Historic scrub oak chaparral	Į.	0.13		
Southern maritime chaparral	I	-	0.10	0.10
TOTAL		0.21	0.12 0.10	0.22

TABLE 1 - MITIGATION REQUIREMENTS

Attachment 6




TABLE 2 - MITIGATION PARCEL ALLOCATION

LAND USE - MULTIPLE SPECIES CONSERVATION PROGRAM (MSCP/MHPA)

I. PRIOR TO PERMIT ISSUANCE

- A. Prior to issuance of any construction permit, the DSD Environmental Designee (ED) shall verify the Applicant has accurately represented the project's design in the Construction Documents (CDs) that are in conformance with the associated discretionary permit conditions and Exhibit "A", and also the City's Multi-Species Conservation Program (MSCP) Land Use Adjacency Guidelines for the Multiple Habitat Planning Area (MHPA), including identifying adjacency as the potential for direct/indirect impacts where applicable. In addition, all CDs where applicable shall show the following:
 - 1. Land Development / Grading / Boundaries –MHPA boundaries on-site and adjacent properties shall be delineated on the CDs. The ED shall ensure that all grading is included within the development footprint, specifically manufactured slopes, disturbance, and development within or adjacent to the MHPA..
 - 2. Drainage / Toxins –All new and proposed parking lots and developed area in and adjacent to the MHPA shall be designed so they do not drain directly into the MHPA, All developed and paved areas must prevent the release of toxins, chemicals, petroleum products, exotic plant materials prior to release by incorporating the use of filtration devices, planted swales and/or planted detention/desiltation basins, or other approved permanent methods that are designed to minimize negative impacts, such as excessive water and toxins into the ecosystems of the MHPA.
 - 3. Staging/storage, equipment maintenance, and trash –All areas for staging, storage of equipment and materials, trash, equipment maintenance, and other construction related activities are within the development footprint. Provide a note on the plans that states: *"All construction related activity that may have potential for leakage or*

intrusion shall be monitored by the Qualified Biologist/Owners Representative to ensure there is no impact to the MHPA."

- 4. Barriers –All new development within or adjacent to the MHPA shall provide fencing or other City approved barriers along the MHPA boundaries to direct public access to appropriate locations, to reduce domestic animal predation, and to direct wildlife to appropriate corridor crossing. Permanent barriers may include, but are not limited to, fencing (6-foot black vinyl coated chain link or equivalent), walls, rocks/boulders, vegetated buffers, and signage for access, litter, and <u>e</u>ducational purposes.
- 5. Lighting All building, site, and landscape lighting adjacent to the MHPA shall be directed away from the preserve using proper placement and adequate shielding to protect sensitive habitat. Where necessary, light from traffic or other incompatible uses, shall be shielded from the MHPA through the utilization of including, but not limited to, earth berms, fences, and/or plant material.
- 6. Invasive Plants Plant species within 100 feet of the MHPA shall comply with the Landscape Regulations (LDC142.0400 and per table 142-04F, Revegetation and Irrigation Requirements) and be non invasive. Landscape plans shall include a note that states: "The ongoing maintenance requirements of the property owner shall prohibit the use of any planting that are invasive, per City Regulations, Standards, guidelines, etc., within 100 feet of the MHPA."
- 7. Brush Management All new development adjacent to the MHPA is set back from the MHPA to provide the required Brush Management Zone (BMZ) 1 area (LDC Sec. 142.0412) within the development area and outside of the MHPA. BMZ 2 may be located within the MHPA and the BMZ 2 management shall be the responsibility of a HOA or other private entity.
- 8. Noise-Duc to the site's location adjacent to or within the MHPA, construction noise that exceeds the maximum levels allowed shall be avoided, during the breeding seasons for protected avian species such as: *California Gnatcatcher (3/1-*

8/15); Least Bell's vireo (3/15-9/15); and Southwestern Willow Flycatcher (5/1-8/30). If construction is proposed during the breeding season for the species, U.S. Fish and Wildlife Service protocol surveys shall be required in order to determine species presence/absence. When applicable, adequate noise reduction measures shall be incorporated as noted below.

COASTAL CALIFORNIA GNATCATCHER (Federally Threatened)

Prior to the issuance of any grading permit the City Manager (or Mayor-Appointed designee) shall verify that the Multi-Habitat Planning Area (MHPA) boundaries and the following project requirements regarding the coastal California gnatcatcher are shown on the construction plans:

No clearing, grubbing, grading, or other construction activities shall occur between March 1 and August 15, the breeding season of the coastal California gnatcatcher, until the following requirements have been met to the satisfaction of the city manager:

A. A Qualified Biologist (possessing a valid Endangered Species Act Section 10(a)(1)(a) Recovery Permit) shall survey those habitat areas within the MHPA that

would be subject to construction noise levels exceeding 60 decibels [db(A)] hourly average for the presence of the coastal California gnateatcher. Surveys for the coastal California gnateatcher shall be conducted pursuant to the protocol survey guidelines established by the U.S. Fish and Wildlife Service (USFWS) within the breeding season prior to the commencement of any construction. If gnateatchers are present, then the following conditions must be met:

- 1. Between March 1 and August 15, no clearing, grubbing, or grading of occupied gnatcatcher habitat shall be permitted. Areas restricted from such activities shall be staked or fenced under the supervision of a Qualified Biologist; and
- 2. Between March 1 and August 15, no construction activities shall occur within any portion of the site where construction activities would result in noise levels exceeding 60 db(A) hourly average at the edge of occupied gnatcatcher habitat. An analysis showing that noise generated by construction activities would not exceed 60 db (A) hourly average at the edge of occupied habitat must be completed by a Qualified Acoustician (possessing current noise engineer license or registration with monitoring noise level experience with listed animal species) and approved by the City Manager (or Mayor-Appointed Designee) at least two weeks prior to the commencement of construction activities. Prior to the commencement of activities during the breeding season, areas restricted from such activities shall be staked or fenced under the supervision of a Qualified Biologist or.
- 3. At least two weeks prior to the commencement of construction activities, under the direction of a Qualified Acoustician, noise attenuation measures (e.g., berms, walls, etc.) shall be implemented to ensure that noise levels resulting from construction activities will not exceed 60 db(A) hourly average at the edge of habitat occupied by the coastal California gnateatcher. Concurrent with the commencement of construction activities and the construction of necessary noise attenuation facilities, noise monitoring* shall be conducted at the edge of the occupied habitat area to ensure that noise levels do not exceed 60 db (A) hourly average. If the noise attenuation techniques implemented are determined to be inadequate by the Qualified Acoustician or Biologist, then the associated construction activities shall cease until such time that adequate noise attenuation is achieved or until the end of the breeding season (August 16).
- * Construction noise monitoring shall continue to be monitored at least twice weekly on varying days, or more frequently depending on the construction activity, to verify that noise levels at the edge of occupied habitat are maintained below 60 dB (A) hourly average or to the ambient noise level if it already exceeds 60 dB (A) hourly average. If not, other measures shall be implemented in consultation with the biologist and the City Manager (or Mayor-Appointed Designee), as necessary, to reduce noise levels to below 60 dB(A) hourly average or to the ambient noise level if it already exceeds

60 dB(A) hourly average. Such measures may include, but are not limited to, limitations on the placement of construction equipment and the simultaneous use of equipment.

- B. If coastal California gnatcatchers are not detected during the protocol survey, the Qualified Biologist shall submit substantial evidence to the City Manager (or Mayor-Appointed Designee) and applicable Resource Agencies which demonstrates whether or not mitigation measures such as noise walls are necessary between March 1 and August 15 as follows:
 - 1. If this evidence indicates the potential is high for coastal California gnatcatcher to be present based on historical records or site conditions, then condition A.3., shall be adhered to as specified above.
 - 2. If this evidence concludes that no impacts to this species are anticipated, no mitigation measures would be necessary.

II. PRIOR TO START OF CONSTRUCTION

- A. Preconstruction Meeting
 - 1. The Qualified Biologist/Owners Representative shall incorporate all MHPA construction related requirements, into the project's Biological Monitoring Exhibit (BME).
 - 2. The Qualified Biologist/Owners Representative is responsible to arrange and perform a focused pre-con with all contractors, subcontractors, and all workers involved in grading or other construction activities that discusses the sensitive nature of the adjacent sensitive biological resources.

III. GENERAL AND NESTING BIRD REQUIREMENTS

- A. If project grading/brush management is proposed in or adjacent to native habitat during the typical bird breeding season (i.e. Feb. 1-Sept. 15), or an active nest is noted, the project biologist shall conduct a pregrading survey for active nests in the development area and within 300 feet of it, and submit a letter report to MMC prior to the preconstruction meeting.
- B. If active nests are detected, or considered likely, the report shall include mitigation in conformance with the City's Biology Guidelines and applicable State and Federal Law (i.e. appropriate follow up surveys, monitoring schedules, construction and noise barriers/buffers, etc.) to the satisfaction of the Assistant Deputy Director (ADD) Environmental Designee. Mitigation requirements determined by the project biologist and the ADD shall be incorporated into the project's Biological Construction Monitoring Exhibit (BCME) and monitoring results incorporated in to the final biological construction monitoring report.
- C. If no nesting birds are detected per III.a., above, mitigation under III a. is not required.

IV. DURING CONSTRUCTION

A. The Qualified Biologist/Owners Representative, shall verify that all construction related activities taking place within or adjacent to the MHPA are consistent with the CDs, the MSCP Land Use Adjacency Guidelines. The Qualified Biologist/Owners Representative shall monitor and ensure that the conditions identified under I.A. above are implemented in accordance with the MSCP/MHPA Land Use Adjacency Guidelines.

V. POST CONSTRUCTION

A. Submittal of Draft Monitoring Reports to MMC

- 1. The Applicant or Project Biologist, as appropriate, shall submit two copies of the Draft Monitoring Report which describes the results, analysis, and conclusions of all phases of the Biological Monitoring Program (with appropriate graphics) to MMC for review and approval within 90 days following the completion of monitoring,
- 2. MMC shall return the Draft Monitoring Report to the Applicant or Project Biologist for revision, for preparation of the Final Report.
- 3. The Applicant or Project Biologist shall submit revised Draft Monitoring Report to MMC for approval.
- 4. MMC shall provide written verification to the Applicant or Project Biologist of the approved report.
- 5. MMC shall notify the applicant, as appropriate, of receipt of all Draft Monitoring Report submittals and approvals.

B. SUBMITTAL OF FINAL MONITORING REPORTS TO MMC

1. The Applicant or Project Biologist shall submit one copy of the approved Final Monitoring Report to MMC, within 90 days after notification from MMC that the draft report has been approved.

The above mitigation monitoring and reporting program will require additional fees and/or deposits to be collected prior to the issuance of building permits, certificates of occupancy and/or final maps to ensure the successful completion of the monitoring program.

DEVELOPMENT PLANS SUMMARY:

BULLET POINT NARRATIVE: 1. SITE DEVELOPMENT PERMIT FOR ONE RESIDENTIAL LOT, GRADING ONLY AND MHPA BOUNDARY LINE ADJUSTMENT WITH THIS PERMIT. 2. STREET ADDRESS: 6596 DUCK POND LANE 3. SITE AREA: TOTAL SITE AREA = .92 AG (40,075 SQ.FT.) 4. ZONING: AR-1-1 & AR-1-2 (AN ZONE CHANGE). AIRPORT INFLUENCE AREA 5. GOVERAGE DATA: 0. TOTAL MANNUM BUILDING AREA (GROUND FLOOR) =5,725± SF 5. TOTAL MANNUM BUILDING AREA (GROUND FLOOR) =5,725± SF LTOTAL LANDSCAPE/OPEN SPACE AREA =34,305 SF C.TOTAL HANDSCAPE/OPEN SPACE AREA = 750 SQ.FT. d.LOT COVERAGE = 30 % FOR TWO-STORY HOUSE; 40% FOR SINGLE-STORY HOUSE a,CROSS FLOOR AREA = 5,725± SF 6.DENSITY: MAXIMUM UNITS ALLOWED PER ZONE = 1: EXISTING UNITS=0: PROPOSED UNITS=1: TOTAL UNITS = 1. 7.SETBACKS KLIBAKAS A.FRONT - REQUIRED 25', PROPOSED 20' b.SDE -- REQUIRED 20', PROPOSED 20' c.REAR -- REQUIRED 25', PROPOSED 25' d.PARKING: TOTAL SPACES REQUIRED 2, SPACES PROPOSED 2 8 BRUSH MANAGEMENT a. ZONE 1 = 35' b. ZONE 2 = 65' ANDRE: THE ZONE TWO WIDTH MAY BE DECREASED BY 1 ½ FEET FOR EACH 1 FOOT INCREASE IN ZONE ONE WIDTH UP TO A MAXIMUM REDUCTION OF 30 FEET OF ZONE TWO WIDTH. ALL SLOPE WITHIN BIMZ 1 ARE A MAXIMUM SLOPE RATIO OF 41 PROJECT TEAM: ALTON WHITE 12445 DEL VINO CT. SAN DIEGO, CA. 92130 - DEVELOPER/OWNER: MARK SILVA, AIA SILVA STUDIOS 3666 ARCONNE ST. SAN DIEGO, CA 92117 · PLANNING: 855-278-5121 - (FAX) 858-278-5121 MARK FARRINGTON, RCE 38114 11679 MA FIRUL SAN DIEGO, CA 92128 - CIML ENGINEER: 858-675-9490 - (FAX) 858-675-9487 Howard Associates 8880 Rio San Diego Drive, Suite 350 San Diego, California 92108 > LANDSCAPE_ARCHITEGT: 619-718-9660 - (FAX) 619-718-9669

HELIX ENVIRONMENTAL 8100 LA MESA BL, SUITE 150 LA MESA, CA 91941--6452 ENVIRONMENTAL: 519-462-1515 - (FAX) 619-462-0552 ATTN: GEORGE ALDRIDGE

CHRISTIAN WHEELER ENGINEERING 3980 HOME AVE. SAN DIEGO, CA 92105 619-550-1700 - (FAX) 619-550-1701 ATTN: DAN ADLER

PREVIOUS APPROVALS:

GEOTECHNICAL:

THIS PROJECT IS BEING RESUBNITED UNDER A NEW APPLICANT OWNERSKIP. THIS PROJECT WAS PREVIOUSLY APPROVED UNDER THE APPLICANT NAME MARVIN GERST. THE FOLLOWING APPROVALS WERE GRAVITED:

SDP, NO. 304137, PDP NO. 393603, AND MHPA BOUNDARY LINE NO. 399371.

LEGAL DESCRIPTION

THE REFERRED TO HEREIN IS SITUATED IN THE STATE OF CALIFORNIA, COUNTY OF SAN DIEGO, AND IS DESCRIBED AS FOLLOWS:

THE EASTERLY 200 FEET OF THE SOUTHERLY 200 FEET OF THE SOUTHEAST QUARTER OF THE NORTHWEST QUARTER OF SECTION 22, RANGE 3 WEST, SAN BERNARDING BASE MERIDIAN, ACCORDING TO OFFICIAL PLAT THEREOF.

APN = .308 - 180 - 21

CONSTRUCTION TYPE: SITE DEVELOPMENT PERMIT FOR GRADING, LANDSCAPING AND PLANTABLE, SEGMENTED RETAINING WALL CONSTRUCTION FOR SINGLE-FAMILY, DETACHED RESIDENTIAL LOT.

• ZONING: AR-1-1 & AR-1-2 · SITE AREAS: (SEE ABOVE)

• EXISTING AND PROPOSED USES: EXISTING = RAW LAND; PROPOSED = SINGLE-FAMILY, DETACHED RESIDENCE

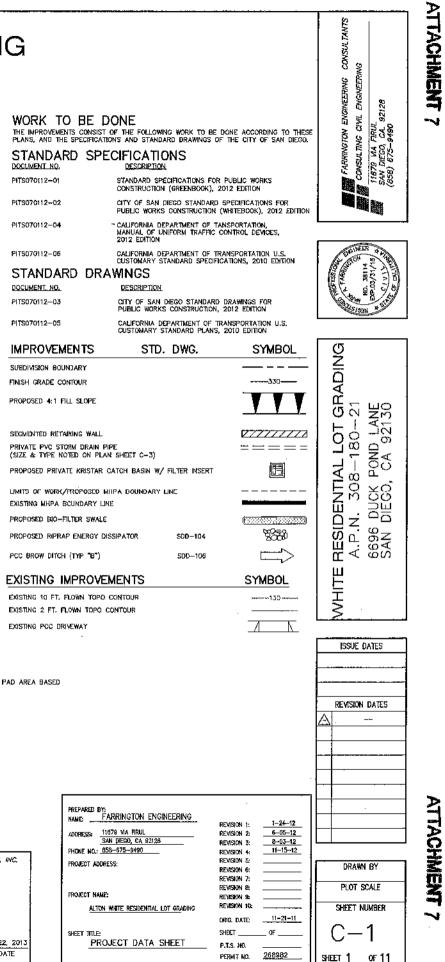
GENERAL NOTES:

1. THIS IS A SINGLE RESIDENTIAL LOT. 2. TOTAL AREA OF LOT = .92 AC OR 40,075 SQ.FT. 3.ZONING IS AR-1-1 & AR-1-2 A GAS & ELECTRIC BY SAN DIEGO GAS & ELECTRIC 4.GAS & ELECTRIC BY SAN DIEGO GAS & ELECTRIC S.TELEPHONE BY SBC 6.CABLE TV BY TIME-WARNER 7.SEWER & WATER BY CITY OF SAN DIEGO 8.DRAINAGE AS REQUIRED BY CITY ENGINEER 9.FIRE BY CITY OF SAN DIEGO 10.SCHOOL DISTRICTS: DEL MAR UNION SCHOOL DISTRICT AND SAN DIEGUITO UNION SCHOOL DISTRICT. DISTRICT. 11. ALL NEW UTILITIES SHALL BE LOCATED UNDERGROUND, 12. CONTOUR INTERVAL IS 2 FEET. 0.DATUM OTTY BENCHMARK 0.SQURCE TOWILL INC C.DATE 8/23/05 13. ALL PROPOSED SLOPES ARE 2:1 OR FLATTER UNLESS OTHERWISE NOTED. 14. GRADING SHOWN HEREON IS PREJMINARY AND IS SUBJECT TO MODIFICATION IN FINAL DESIGN. 15. LOT DIMENSIONS AND SETBACKS SHOWN HEREON ARE PREJMINARY AND ARE SUBJECT TO MODIFICATION IN FINAL DESIGN. MODIFICATION IN FINAL DESIGN.

ALTON WHITE RESIDENTIAL LOT GRADING

SDP NO. 268982, MHPA BOUNDARY LINE NO. 268982

PRELIMINARY GRADING PLAN

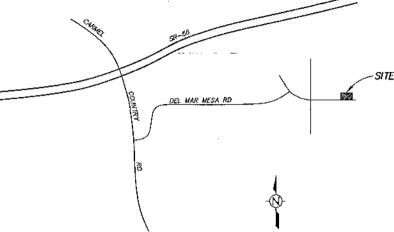


- GRADING: 1. TOTAL AMOUNT OF SITE TO BE GRADED =0.40± AC. 2.PERCENT OF TOTAL SITE GRADED =433 3. AREA OF SITE WITH SLOPE 25% OR GREATER =0.65 AC. 4. PERCENT OF DOTAL SITE WITH 25% OR GREATER SLOPES =71.7% 6. ANOUNT OF IOLT =300± C.Y. 7. AMOUNT OF FILL SLOPES =9.0 FEET 9. MAXIMUM HEIGHT OF FILL SLOPES =9.0 FEET 10. AMOUNT OF UPPORT/EXPORT: 250± C.Y. 11. RETAINING WALLS: 0. NUMBER = 2 D. MAXIMUM HEIGHT = 5' 0. NOTE: ADDITONAL RETAINING WALLS LESS THAN 3' MAY BE REQUI

 - C.NOTE: ADDITIONAL RETAINING WALLS LESS THAN 3" MAY BE REQUIRED IN PAD AREA BASED ON FINAL HOUSE PLOTTING.

GRADING:

- FARRINGTON ENGINEERING CONSULTANTS, INC. CONSULTING CIVIL ENGINEERING SAN DIEGO, CA. 92128 (858) 675-9490 BENCHMARK CRIPTION: CONCRETE MONUMENT RD. AT ENTRANCE TO SEABREEZE FARMS FEBRUARY 22, 2013 PEV 214.683 DATING M.S.L MARK A. FARRINGTON RCE 38114 EXP. 3/31/15 DATE



GENERAL NOTES CON'T)

16. ALL LANDSCAPE AND IRRIGATION SHALL CONFORM TO THE CITY OF SAN DIEGO LANDSCAPE REGULATIONS, THE LAND DEVELOPMENT LANDSCAPE MANUAL STANDARDS AND ALL REGUNAL STANDARDS FOR LANDSCAPE INSTALLATION AND MAINTENANCE.

VICINITY MAP

- PRIOR TO THE ISSUANCE OF ANY CONSTRUCTION PERMITS, THE OWNER/PERMITTEE SHALL ENTER INTO A MAINTENANCE AGREEMENT FOR THE UNGOING PERMANENT BMP MAINTENANCE, SATISFACTORY TO THE CITY ENGINEER.
- 2. PRIOR TO THE ISSUANCE OF ANY CONSTRUCTION PERMITS, THE OWNER/PERMITTEE SHALL INCORPORATE ANY CONSTRUCTION BEST MANAGEMENT PRACTICES NECESSARY TO COMPLY WITH CHAPTER 14, ARTICLE 2, DIVISION 1 (GRADING RECULATIONS) OF THE SAN DIEGO MUNICIPAL CODE INTO THE CONSTRUCTION PLANS AND SPECIFICATIONS, SATISFACTORY TO THE CITY ENGINEER.
- SUBMIT & WATER POLLUTION CONTROL PLAN(WFCP). THE WFCP SHALL BE PREPARED IN ACCORDANCE WITH THE GUIDELINES IN APPENDIX E OF THE CITY'S STORM WATER STANDARDS, SATISFACTORY TO THE CITY DISIDER.
- 4. THE DRAIN SYSTEM PROPOSE THIS DEVELOPMENT IS PRIVATE AND SUBJECT TO APPROVAL BY THE CITY ENGINEER.
- 5. PRIOR TO THE ISSUANCE OF THE BUILDING PERMIT, THE OWNER/PERMITTEE SHALL OBTAIN THE GRADING PERMIT FOR THE GRADING PROPOSED THIS PROJECT. ALL GRADING SHALL CONFORM TO REQUEREMENTS IN ACCORDANCE WITH THE CITY OF SAN DIEGO MUNICIPAL CODE IN A MANNER SATISFACTORY TO THE CITY ENGINEER.
- 6. PRIOR TO THE ISSUANCE OF ANY CONSTRUCTION PERMIT, THE OWNER/DEVELOPER SHALL, INCORPORATE AND SHOW THE TYPE AND LOCATION OF ALL POST-CONSTRUCTION BEST MANAGEMENT PRACTICES (BMP'S) ON THE FINAL CONSTRUCTION DRAWINGS, CONSISTENT WITH THE APPROVED WATER QUALITY TECHNICAL REPORT.
- SHFET SUMMARY:
- C-1: C-2: C-3: C-4;
 - - C-5: C-6: C-7;

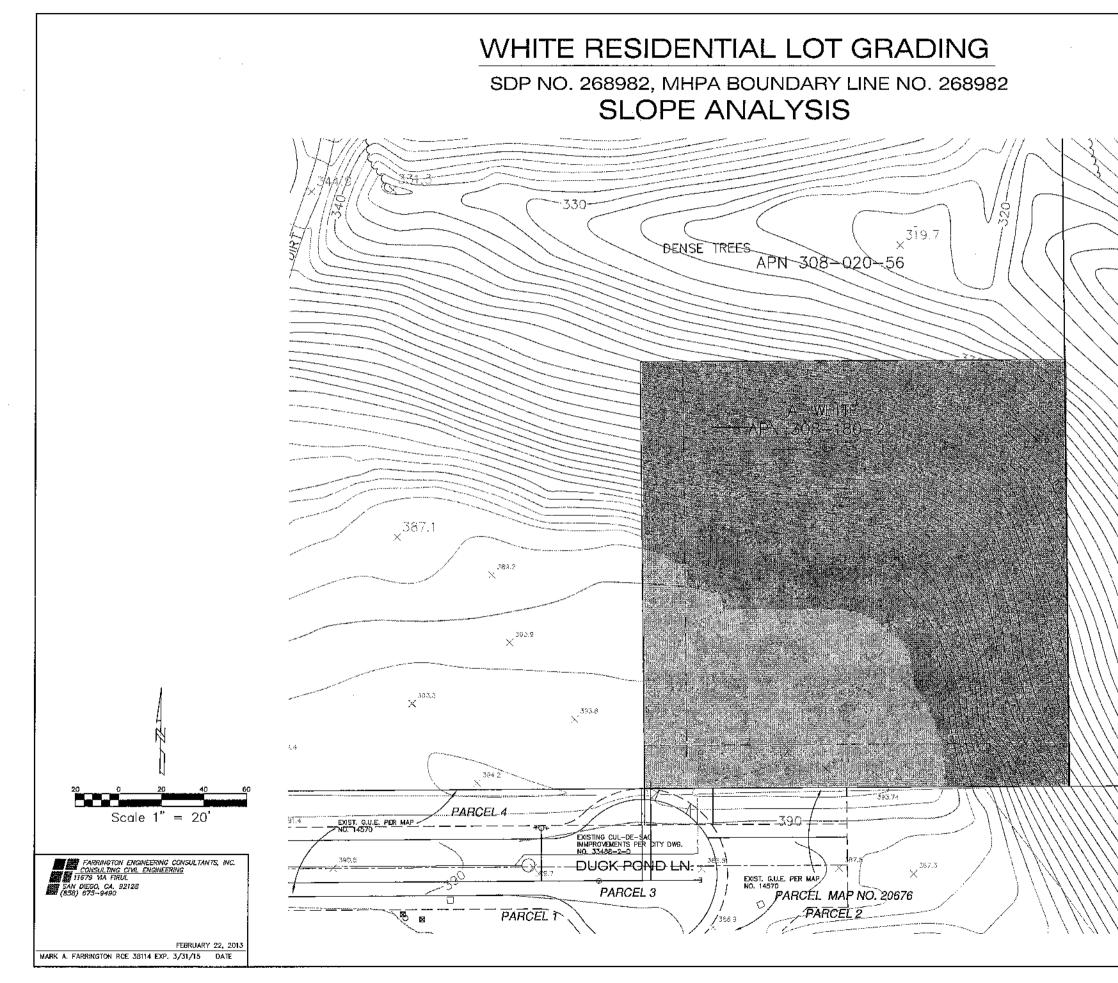
DEVELOPMENT PLANS SUMMARY NOTES (CON'T);

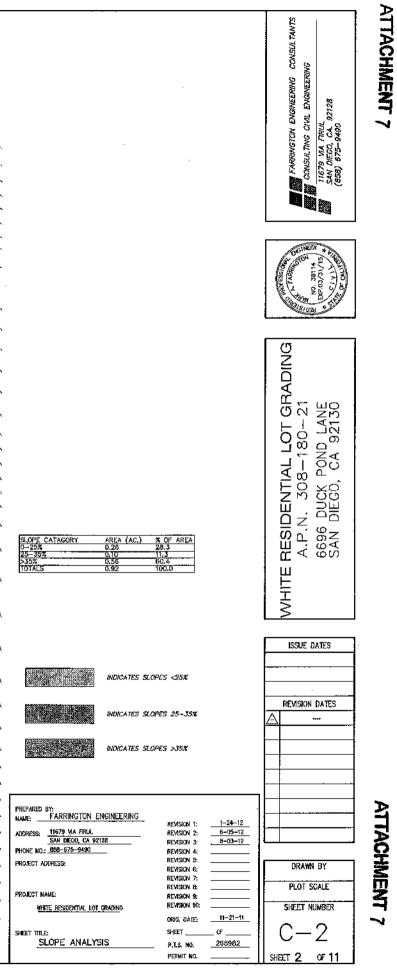
- COVER SHEET SLOPE ANALYSIS PRELIMINARY GRADING PLAN CROSS SECTIONS
- EROSION CONTROL/BMP NOTES
- EROSION CONTROL PLAN RETAINING WALL DETAILS

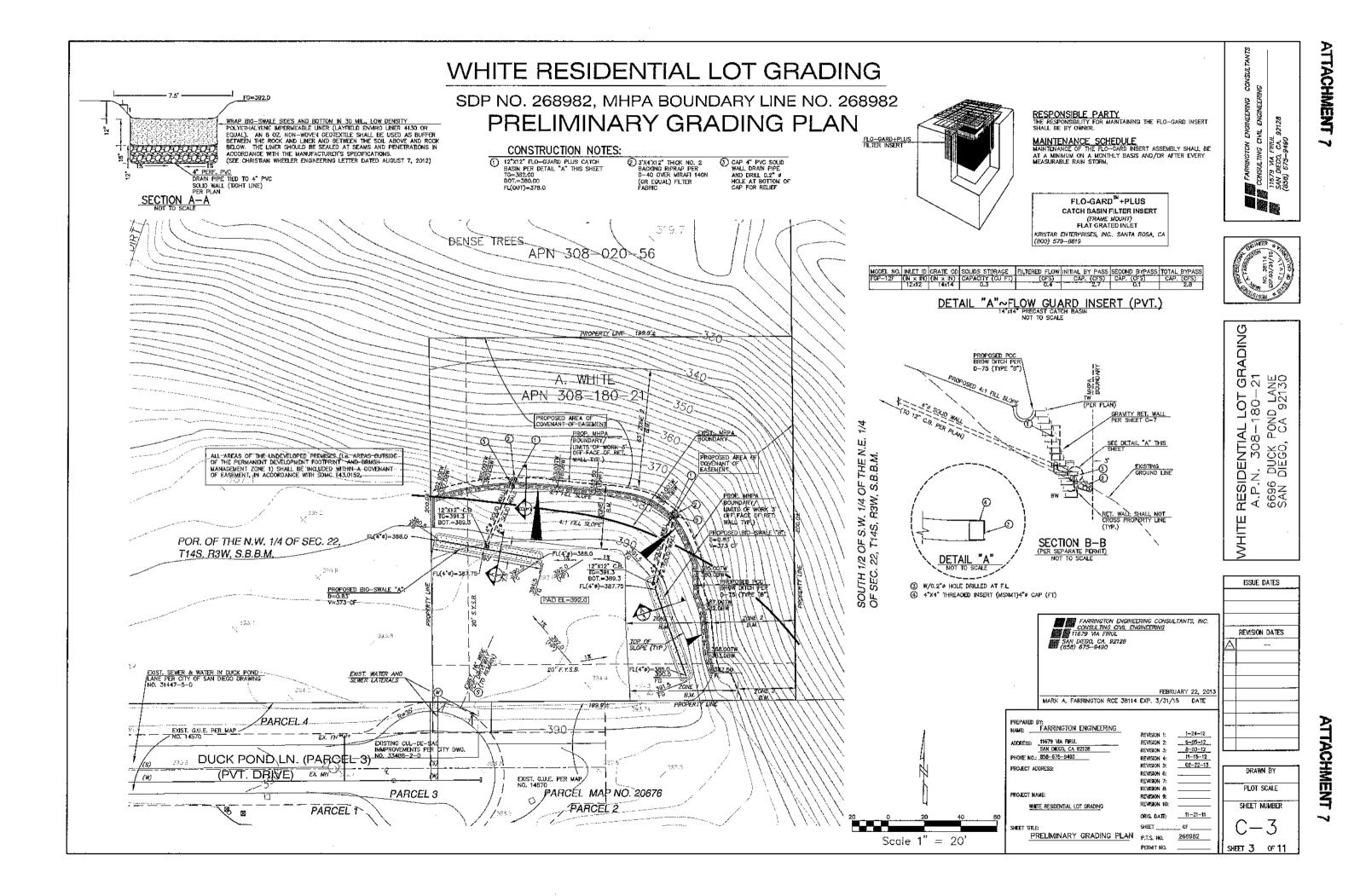
SITE

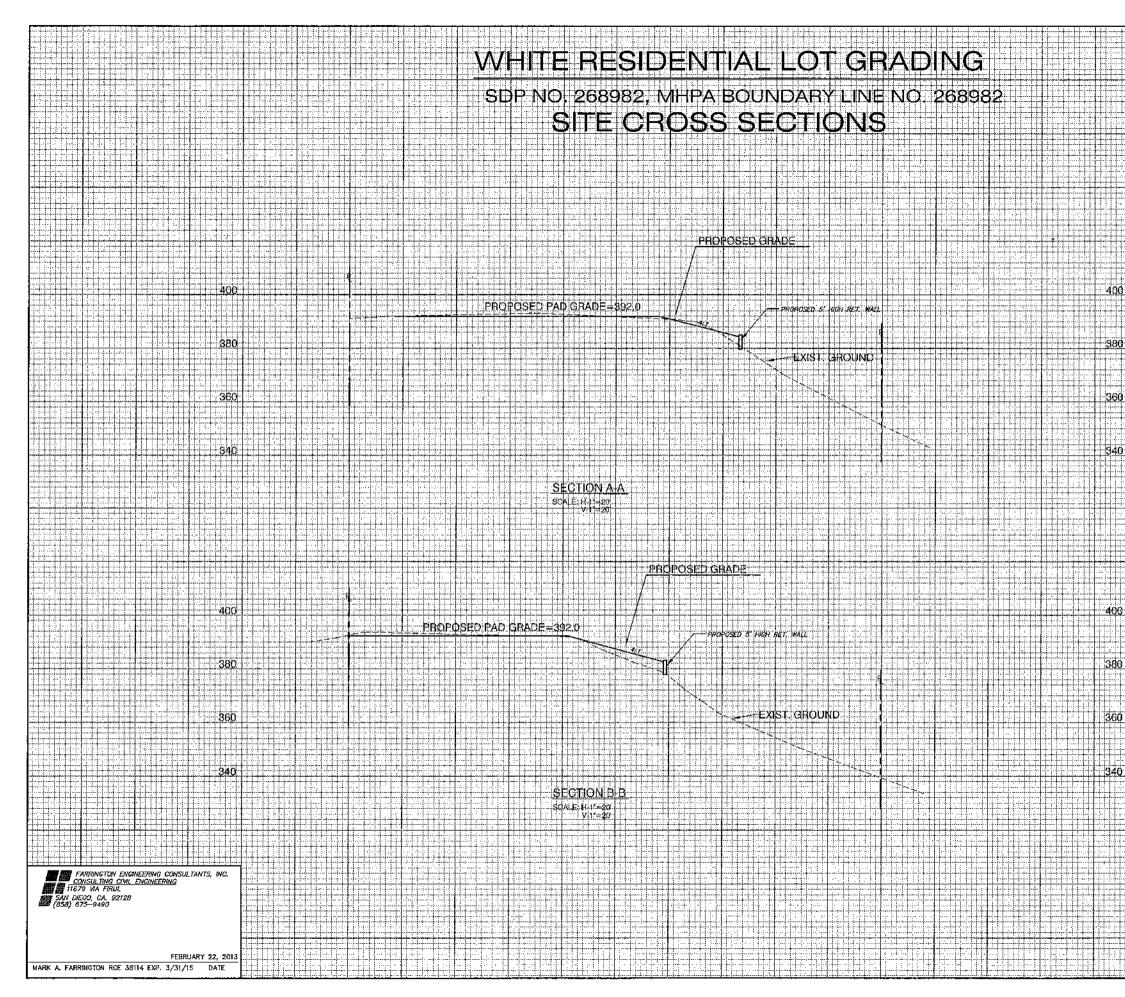
- DEVELOPMENT NOTES:

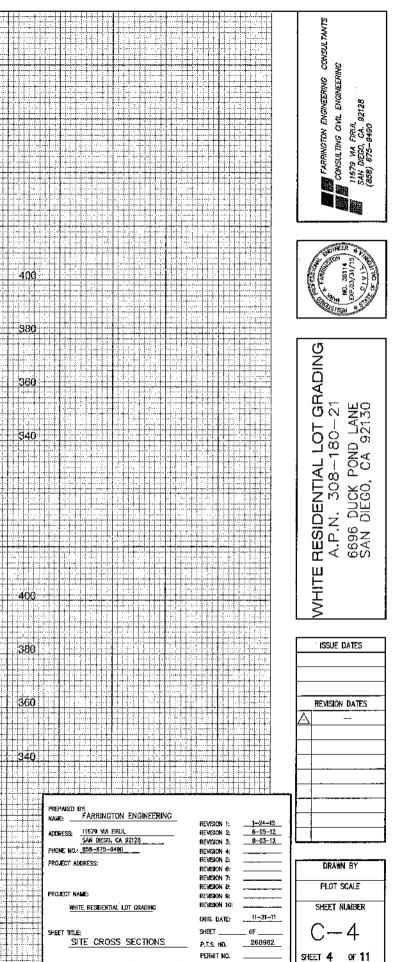
3. PRIOR TO THE ISSUANCE OF ANY CONSTRUCTION PERMITS, THE OWNER/PERMITTEE SHALL











ATTACHMENT

~

ATTACHMENT 7

SWPPP NOTES

1. DISCHARGING SEDIMENT-LADEN WATER WHICH WILL CAUSE OR CONTRIBUTE TO AN EXCEEDANCE OF THE APPLICABLE RIPCO'S BASIN PLANS FROM A DEWATERING STE OR SEDIMENT BASIN/TRAP INTO ANY RECEIVING WATER OR STORM DRAIN WITHOUT FILTRATION OR FOUTVALENT TREATMENT IS PROMORITED.

2. THE DISCHARGER SHALL AMEND THE SWPPP WHENEVER THERE IS A CHANGE IN CONSTRUCTION OR OPERATIONS, WHICH MAY AFFECT THE DISCHARGE OF POLLUTANTS TO SUPARCE WATERS, CROWNWATER, OR A MUNICIPAL STORM DRAIN STSTEM. THE SWPPP SHALL ALSO BE AMENDED IF THE DISCHARGER WOLATES ANY CONDITION OF THE GENERAL POINT OR HAS NOT ACHEVED THE OBSCHARGES AND CONDITION OF THE GENERAL POINT OR HAS NOT ACHEVED THE OBSCHARGES, ALL AMENDMENTS SHOULD BE DATED AND DUSTING ATACHEM IN THE SUBJECT AND A CHARGES AND ADDRESS SHOULD BE DATED AND DUSTING ATACHEM TO THE SUBJECT OF A CHARGE AND ADDRESS SHOULD BE DATED AND DIRECTLY ATTACHED TO THE SHIPPE

3. TEMPORARY ON-SITE DRAINAGE TO CARRY CONCENTRATED FLOW SHALL BE SELECTED TO COMPLY WITH CITY RECORDERIES TO CONTROL EROSION, TO RETURN FLOWS TO THER NATURAL DRAINAGE COURSES, AND TO PREVENT DAMAGE TO DOWNSTREAM PROFERTIES.

4. DISCHARGES ORIGINATING FROM OFF-SITE, WHICH FLOW ACROSS OR THROUGH AREAS DISTURBED BY CONSTRUCTION THAT MAY CONTAIN POLLUTANTS, SHOULD BE REPORTED TO

5. DISICHARGERS WHO ARE PRESENTLY COVERED UNDER NEDES GENERAL PORMY NO. CASODODO2 FOR DISCHARGE OF STORM WATER ASSOCIATED WITH CONSTRUCTION ACTIVITY MAY SUBMIT A NOTICE OF TERMINATION WHEN THEY MEET ONE OF THE FOLLOWING CONTEXT.

A THE CONSTRUCTION PROJECT HAS BEEN CONPLETED AND THE FOLLOWING CONDITIONS HAVE BEEN MET. ALL ELEMENTS OF THE STORM WATER POLLUTION PREVENTION PLAN HAVE BEEN COMPLETED; CONSTRUCTION MATERIALS AND EQUIPMENT MARTIENANCE WASTE HAVE BEEN DISFOSED OF PROPERLY, THE STE IS IN COMPLANCE MARTEDANCE MISTE NAME BEEN USISABL D'ANDELT, HE SUIE IS ME COMPUT META ALL LOCAL STUDIU MARTE MANAGEMENT REQUIREMENTS HELLIONE ERGISON/SEDMENT CONTROL REQUIREMENTS AND THE APPROPRIATE USE PERMITS HAME BEEN GETAINED: MOI A POST-CONSTRUCTION STORM WATER OPERATION AND MANAGEMENT PLAN IS IN PLACE.

B. CONSTRUCTION ACTIVITIES HAVE BEEN SUSPENDED, EITHER TEMPORARILY OR INDEPENTELY AND THE FOLLOWING CONDITIONS HAVE BEEN INTE! ALL ELEMENTS OF THE STORM IMMER FOLLOWING PREVENTION FLAN HAVE BEEN GENELED, CONSTRUCTION IMMERIAS AND COMPRIENT MANTEMAKE MASTE HAVE BEEN DISORDED OF PROFENSY. ALL DEMANEE AREAS AND OTHER AREAS OF POINTIAL EROSION AND STABILIZED, AN OPERATION AND MAINTENANCE PLAN FOR EROSION AND SEMENT CONTROL IS IN FLAGS, AND THE STRE IS IN COMPLIANCE WITH ALL LOCAL STORM WATER MANAGEMENT DEMANDEMENT ENVILONME ENDOL SEMENT CONTROL IS COMPLETION. REDUREMENTS INCLUDING EROSION/SEDMENT CONTROL RECURREMENTS. THE DATE CONSTRUCTION ACTIVITIES WERE SUSPENDED, AND THE EXPECTED DATE CONSTRUCTION ACTIVITIES WILL START UP AGAIN SHOULD BE PROMPED.

C. CONSTRUCTION STE CAN NOT DISCHARGE STORM WATER TO WATERS OF THE UNITED STATES, PLEASE INDICATE IF ALL STORM WATER IS RETAINED ON STE OR IF STORM WATER IS COLLECTED OFFSITE.

D. DISCHARGE OF CONSTRUCTION STORM WATER FROM THE SITE IS NOW SUBJECT TO ANOTHER NODES GENERAL PERMIT OR AN INDIMUMUA NEDES PERMIT. THE GENERAL PERMIT OR INDIMUMUA PERMIT NEDES NUMBER AND DATE COVERAGE BEGAN SHOULD BE

E. THERE IS A NEW OWNER OF THE IDENTIFIED SITE. IF OWNERSHIP OR OPERATION OF THE FACULTY HAS BEEN TRANSFERRED THEN THE PREVIOUS OWNER MUST SUBMIT A NOTICE OF TERMINATION AND THE NEW OWNER MUST SUBMIT A NOTICE OF INTENT FOR COVERAGE UNDER THE GENERAL PERMIT. THE DATE OF TRANSFER AND INFORMATION ON THE NEW OWNER SHOULD BE PROVIDED. NOTE THAT THE PREVIOUS OWNER MAY BE UABLE FOR DISCHARCE FROM THE STE UNTIL THE REW OWNER FILES A NOTICE OF INTENT FOR COVERAGE UNDER THE GENERAL PERMIT.

6. SEDMENT CONTROL BUP'S ARE REQUIRED AT APPROPRIATE LOCATIONS ALONG THE SITE PERIMETER AND AT ALL OPERATIONAL INTERNAL INLETS TO THE STORM DRAIN SYSTEM AT ALL TIMES.

The innection of the second of the product of the product of the control of the control of the control of the product of the control second of the control second of the control of the co

B. THE OUTLETS OF ALL SEDMENT BASINS, TRAPS, AND LOCATIONS OF ARTIFICIALLY CANCENTRATED FLOW SHALL BE PROMOLD WITH OUTLET PROTECTION TO PREVENT EROSION AND SCOUR.

AND SCUUR. 8. INSPECTIONS SHALL BE PERFORMED BEFORE AND AFTER STORM EVENTS AND ONCE EXCH 24-HOUR PERIOD DURING EXTENDED STORM EVENTS TO DERTIFY BMP EFFECTIVENESS AND IMPLEMENT REPAINS OR DESIGN CHANGES AS SOON AS FEASIBLE, DEPENDING ON FED. CONDITIONS, EQUIPMENT, MATEMALS, AND WORKERS MUST BE AVAILABLE FOR RAPID RESIGNEE TO FAILURES AND BENERGENCES, ALL CORRECTIVE AVAILABLE FOR RAPID RESIGNEE TO FAILURES AND BENERGENCES, ALL CORRECTIVE MAINTENANCE TO BIMP'S SHALL BE PERFORMED AS SOON AS POSSIBLE AFTER THE CONCLUSION OF EACH STORM, DEPENDING UPON WORKER SAFETY.

10, FOR EACH INSPECTION, A QUALIFIED PERSON SHALL COMPLETE AN INSPECTION CHECKLIST CONTAINING THE FOLLOWING MUMMUM INFORMATION: INSPECTION DATE, WEATHER INFORMATION (BEGINNING/ADD OF STORM EVENT, DURATION, THE SINCE LAST STORM, APPROXIMATE RAINFALL IN INCHES). DESCRIPTION OF INADEQUATE BIMP'S, LIST OF INSPECTOR'S NAME, ITTLE, SIGNATURE, AND QUALIFICATIONS

11. INDIVIDUALS RESPONSIBLE FOR SWPPP, IMPLEMENTATION, AND PERMIT COMPLIANCE SHALL BE APPROPRIATELY TRAINED. THIS INCLUDES THOSE PERSONNIEL RESPONSIBLE FOR SHALL BE APPROVANTELY INVALUE. HIS INCLUES THOSE PERSONNEL RESPONSEDE FOR INSTALLING, INSPECTION, MANTENANCE, AND REPAR TO BIM'S, THOSE RESPONSEDE FOR OVERSEEING, REVISING, AND AMERIAND THE SHIPP SHALL ALSO DOCUMENT THEIR TRANSME. THE QUALBED PERSON SHALL ATTEND THE PRE-CONSTRUCTION MEETING. THE QUALIFIED PERSON SHALL HAVE INFOMEDEE AND TRANSMO OF THE MITTI AND DIFORCEMENT OF SWIPP'S AND BUP'S AND BE FROMELY TRANSD TO CONJUCT INSPECTIONS AND FREPARE REPORTS OF THE CONSTRUCTION STE WITH RESPECT TO THE OTY'S MUNICIPAL CODE/ORDINANCES AND THE SHIPP.

12 THE CONTRACTOR SHALL MAINTAIN A COPY OF THE SUPPP AT THE CONSTRUCTION SITE, WHICH SHALL BE PROVIDED, UPON REQUEST, TO THE RIMODE OR CITY PERSONNEL THE SWAPP IS CONSIDERED A REPORT THAT SHALL BE AVAILABLE TO THE PUBLIC BY THE DATA ON DESCRIPTION OF THE OPEN AND ADDRESS OF THE OPEN OF THE OPE RWOCH UNDER SECTION 308(B) OF THE CLEAN WATER ACT.

13. RECORDS OF ALL INSPECTIONS, COMPLIANCE CERTIFICATIONS, NONCOMPLIANCE REPORTING, SWPPP AND JAY OTHER DOCUMENTS OPERATED AS PART OF SWPPP, MUST BE RETAINED

14. A CONCRETE WASHOUT SHALL BE INSTALLED FOR ALL PROMECTS THAT PROPOSE CONCRETE TO BE MORED ON STE OR DELIVERED FROM A BATCH PLANT. THE CONCRETE WASHOUT CANORER TO BE MODE OF SHE OF DEDUCTOR FORM A BAIGH PLANT. HE CONCRETE HISSING SHALL BE LOCATED A MINIMUM OF SOF FORM ANY DRAMANGE PRESIDUTIER OF NATURAL DRAMAGE FEATURES OF WATER GODIES AND INCORPORATE AN IMPERMEABLE LIMER (6 MIL MIN) TO CONTAIN THE RECORD VOLUME ALL DIGED CONCRETE WASTES SHALL BE BROKED INTO MANAGEMET PRESS AND DESOED OF IN A PROPER MANNER. THE CONTRACTOR OF QUILIFIED PERSON SHALL LOCATE CONCRETE WASHOUTS IN THIS PRESCRIBED MANNER AS CONSTRUCTION

WHITE RESIDENTIAL LOT GRADING

SDP NO. 268982, MHPA BOUNDARY LINE NO. 268982 **EROSION CONTROL/BMP NOTES**

SWPPP NOTES (CONTINUED)

15. THE QUALIFIED FERSON SHALL CONDUCT RECULAR INSPECTIONS OF THE PROJECT SYE IN ACCORDANCE WITH RECOMMENDIATIONS OUTLINED IN THE SIMPP. EACH INSPECTION SHALL BE DOCUMENTED IN THE FORM OF WRITEIN REPORTS RETAINED OWNERS. ALL REPORTS SHALL BE MADE AVAILABLE TO THE CITY OF SAN DIEGO AND RINGOE REPRESENTATIVES UPON REQUEST.

THE INTERNATION OF A CONTRACT IN THE ACCOUNT IN TENALS AND EXAMPLET ON HAND FOR UNFORESEEN STRATIONS SUCH AS DAMAGE TO UNDERGOUND WATER AND SEDIER UTILITIES WHEREBY FLOWS MAY EDIERTE EROSION AND SEDIMENT POLLUTION.

17. "The permittee or designee shall provide evidence of coverage under the general construction national pollutiant discharge elamation system permit, in the form of a notice of initiant (ng) field with the state water resources control board, prior to the issuance of any construction PERMITS.

LA SECTION AND EROSION CONTROLS MAY BE REMOVED ONLY WHEN CONTROLIONY UPSTREAM AREAS BECOME STABILIZED OR ARE MANAGED UPSTREAM (I.E., SINGE-LOT SEDMIENT CONTROLS) AND AS LONG AS SEDMIENT LADEN RIMIGTE MUL, NOT DISCHARGE REVOL THE STE.

19, INHEN FUTURE WORK BY THE DEVELOPER NOT SHOWN ON THIS PLAN IS TO BE PERFORMED, THE SMPPP SHALL BE AMENDED TO INCLUDE SAID WORK AND ANY ADDITIONAL WATER QUALITY CONTROL MEASURES REQUIRED. 20. WHEN OWNERSHIP CHANGES FOR PORTIONS OF THE SITE OR THE LIMITS OR NATURE OF WORK ARE ALTERED, THE DEVELOPER SHALL FILE A CHANGE OF INFORMATION (COI) OR A REVISED NOTICE OF INTENT (NOI), RESPECTIVELY, WITH THE RINGCO AND SHIFCO, RESPECTIVELY.

21. THIS PLAN SHALL BE IN EFFECT UNTIL ALL DISTURBED AREAS ARE PERMANENTLY STABILIZED, TRANSFERRED TO NEW OWNERSHIP, OR DEVELOPED UNDER FUTURE PLANS WITH AN NEW NO. SWEFF, AND WORD NUMBER

PERMANENT POST-CONSTRUCTION BMP NOTES

1. OPERATION AND MAINTENANCE SHALL BE SECURED BY AN EXECUTED AND RECORDED STORM WATER MANAGEMENT AND DISCHARGE CONTROL MAINTENANCE AGREEMENT (SWMDCMA), COVENANTS CONDITIONS AND RESTRICTONS (CCRYS), OR ANOTHER MECHANISM APPROVED BY THE CITY ENGINEER, THAT ASSURES ALL PERMANENT BINP'S MILL BE MAINTAINED IN PERPETUITY, PER THE LAND DEVELOPMENT L STORM WATER STANDARDS

2. PERMANENT POST CONSTRUCTION BMP DEVICES SHOWN ON PLAN SHALL NOT BE NOVED OR MODIFIED WITHOUT THE APPROVAL OF THE CITY ENGINEER OR RESIDENT ENGINEER AND THE ENGINEER OF WORK.

EROSION AND SEDIMENT CONTROL NOTES

TOMPORARY EROSION/SEDIMENT CONTROL, PRIOR TO COMPLETION OF FINAL IMPROVEMENTS, SHALL BE PERFORMED BY THE CONTRACTOR OR QUALIFIED PERSON AS INDICATED BELOW:

1. ALL REQUIREMENTS OF THE CITY OF SAN DIEGO "LAND DEVELOPMENT MANUAL, STORM WATER STANDARDS" MUST BE INCORPORATED INTO THE DESIGN AND CONSTRUCTION OF THE PROPOSED GRADING/IMPROVEMENTS CONSISTENT WITH THE DESIGN ADD DURATING THE POLLUTION PREVENTION PLAN (SWPPP) AND/OR WATER POLLUTION CONTROL PLAN (WPCP) FOR CONSTRUCTION LEVEL BMP'S AND FOR PERMANENT POST CONSTRUCTION TREATMENT SONTROGREATING AND A DETAILS.

OF INCLT AS INDICATED ON DETAILS. 3. FOR INLETS LOCATED AT SUMPS ADJACENT TO TOP OF SLOPES, THE CONTRACTOR SHALL ENSURE THAT WATER DRAINING TO THE SUMP IS DIRECTED INTO THE INLET AND THAT A NIMUMU OF 1.00° FREEDOARD EXISTS AND IS MAINTAINED ABOVE THE TOP OF THE INLET. IF FREEDOARD IS NOT PROVIDED BY GRADING SHOWN ON THESE PLANS, THE CONTRACTOR SHALL PROVIDE IT WA TEMPORARY MEASURES, LE, GRAVEL BAGS OR DIRES. FOR CLEANUP OF SILT AND 4. THE CONTRACTOR OR QUALIFIED PERSON SHALL BE RESPONSIBLE FOR CLEANUP OF SILT AND MUD ON ADJACENT STREET(S) AND STORM DRAIN SYSTEM DUE TO CONSTRUCTION ACTIVITY.

5. THE CONTRACTOR OR QUALIFIED PERSON SHALL CHECK AND MAINTAIN ALL LINED AND UNLINED DITCHES AFTER EACH RAINFALL.

6. THE CONTRACTOR SHALL REMOVE SILT AND DEDRIS AFTER EACH MAJOR RAINFALL

7. EQUIPMENT AND WORKERS FOR EMERGENCY WORK SHALL BE MADE AVAILABLE AT ALL TIMES DURING THE RAINY SEASON. ALL NECESSARY MATERIALS SHALL BE STOCKPILED ON SITE AT CONVENIENT LOCATIONS TO FACILITATE RAPID CONSTRUCTION OF TEMPORARY DEVICES WHEN RAIN IS DURING THE RAVID.

CONTRACTOR SHALL RESTORE ALL REOSION/SEDIMENT CONTROL DEVICES TO WORKING 8. THE CONTRACTOR SHALL RESTORE ALL EROSION/SEDIMENT CONTROL DEVICES TO WORKING ORDER TO THE SATISFACTION OF THE CITY ENGINEER OR RESIDENT ENGINEER AFTER EACH RUN-OFF PRODUCING RAINFALL

9. THE CONTRACTOR SHALL INSTALL ADDITIONAL EROSION/SEDIMENT CONTROL MEASURES AS MAY BE REQUIRED BY THE RESIDENT ENGINEER DUE TO UNCOMPLETED GRADING OPERATIONS OR UNFORESEEN CIRCUMSTANCES, WHICH MAY ARISE.

10. THE CONTRACTOR SHALL BE RESPONSIBLE AND SHALL TAKE NECESSARY PRECAUTIONS TO PREVENT PUBLIC TRESPASS ONTO AREAS WHERE IMPOUNDED WATERS CREATE A HAZARDOUS

11. ALL EROSION/SEDIMENT CONTROL MEASURES PROVIDED PER THE APPROVED GRADING PLAN SHALL BE INCORPORATED HEREON, ALL EROSION/SEDIMENT CONTROL FOR INTERIM CONDITIONS SHALL BE DONE TO THE SATISFACTION OF THE RESIDENT ENGINEER.

12. ORADO AREAS AROUND THE PROJECT PRIMETER MUST DRAIN AWAY FROM THE FACE OF THE SLOPE AT THE CONCLUSION OF EACH WORKING DAY. 13. ALL REMOVABLE PROTECTIVE DEVICES SHOWN SHALL BE IN PLACE AT THE END OF EACH WORKING DAY WHEN RAIN IS HMINENT.

14. THE CONTRACTOR SHALL ONLY GRADE, INCLUDING CLEARING AND GRUBBING FOR THE AREAS. FOR WHICH THE CONTRACTOR OF QUALIFIED PERSON CAN PROVIDE EROSION/SEDIMENT CONTROL MEASURES.

IS. THE CONTRACTOR SHALL ARRANCE FOR WEEKLY MEETINGS DURING OCTOBER 1ST TO APRIL 30TH FOR PROJECT TEAM (GENERAL CONTRACTOR, QUALIFIED PERSON, EROSION CONTROL SUBCONTRACTOR IF ANY, ENGINEER OF WORK, OWNER/DEVELOPER AND THE RESIDENT ENGINEER) TO EVALUATE THE ADECUACY OF THE EROSION/SEDIMENT CONTROL MEASURES AND OTHER RELATED CONSTRUCTION ACTIVITIES.

MINIMUM POST-CONSTRUCTION MAINTENANCE PLAN

AT THE COMPLETION OF THE WORK SHOWN, THE FOLLOWING PLAN SHALL BE FOLLOWED TO ENSURE WATER QUALITY CONTROL IS MAINTAINED FOR THE LIFE OF THE PROJECT:

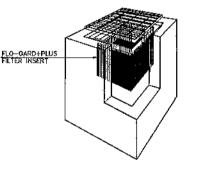
1. STABILIZATION: ALL PLANTED SLOPES AND OTHER VEGETATED AREAS SHALL BE INSPECTED PRIOR TO OCTOGER 1 OF EACH YEAR AND AFTER MAJOR RAINFALL EVENTS (NORE THAN ½ INCH) AND REPAIRED AND REPLANTED AS NEEDED UNTIL A NOTICE OF TERMINATION (NOT) IS FILED.

2. STRUCTURAL PRACTICES: DESILTING BASINS, DIVERSION DITCHES, DOWNDRAINS, INLETS, OUTLET PROTECTION MEASURES, AND OTHER PERMANENT WATER QUALITY AND SEDMENT AND EROSION CONTROLS SHALL BE INSPECTED PRIOR TO OCTOBER 1ST OF EACH YEAR AND AFTER MAJOR RAINFALL EVENTS (MORE THAN ½ INCH). REPARTS AND REPLACEMENTS SHALL BE MADE AS NEEDED AND RECORDED IN THE MAINTENANCE LOG IN

3. OPERATION AND MAINTENANCE, FUNDING: POST-CONSTRUCTION MANAGEMENT MEASURES ARE THE RESPONSIBILITY OF THE DEVELOPER UNTIL THE TRANSFER OF RESPECTIVE SITES TO HOME BUILDERS, INDIMUMAL OWNERS, HOMEOWNERS ASSOCIATIONS, SCHOOL DISTRICTS, OR LOCAL ACENCIES AND/OR GOVERNMENTS. AT THAT TIME, THE NEW OWNERS SHALL ASSUME RESPONSIBILITY FOR THEIR RESPECTIVE PORTIONS OF THE DEVELOPMENT.

PROPOSED OPERATION AND MAINTENANCE PROCEDURE DETAILS

	DAM RESPONSIBLE PARTY DESIGNEE PROPERTY OWNER/HOA/CITY/OTHER				
POST-CONSTRUCTION PERMANENT BMP'S	INSPECTION FREQUENCY	MAINTENANCE FREQUENCY	MAINTENANCE METHOD	SERVICE FREQUENCY	<u>.</u>
eroposed site design					
PROPOSED TREATMENT CONTROL					
PROPOSED SOURCE CONTROL					



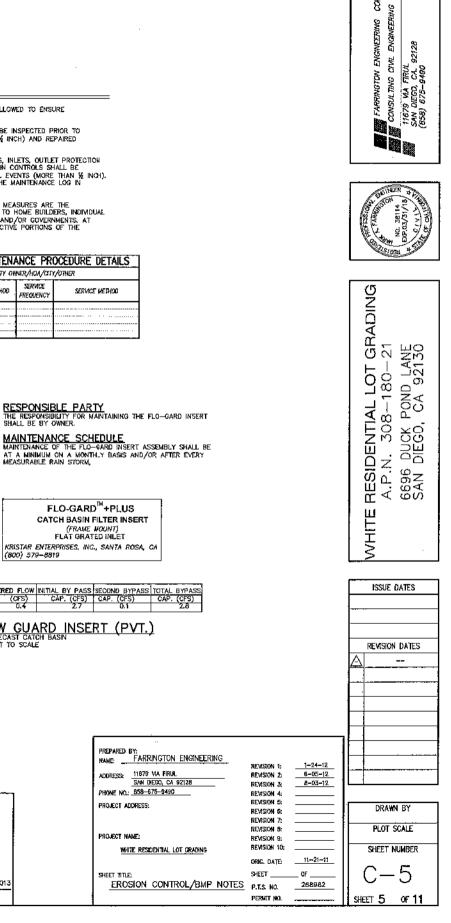
FLO-GARD[™]+PLUS CATCH BASIN FILTER INSERT (FRAME NOUNT) FLAT GRATED INLET KRISTAR ENTERPRISES, INC., SANTA ROSA, CA (800) 579-8819

MODEL NO. INLET ID GRATE OD SOLIDS STORAGE FILTERED FLOW INITIAL BY PASS SECOND BYPASS TOTAL BYPASS FGP-12F (IN x IN) (IN x IN) CAPACITY (CU FT) (CFS) CAP. (CFS) CAP

DETAIL "C"~FLOW GUARD INSERT (PVT.) NOT TO SCALE

FARRINGTON ENGINEERING CONSULTANTS, INC. CONSULTING CIVIL ENGINEERING 11679 VIA FIRUL SAN DIEGO, CA. 92128 (858) 875-9490

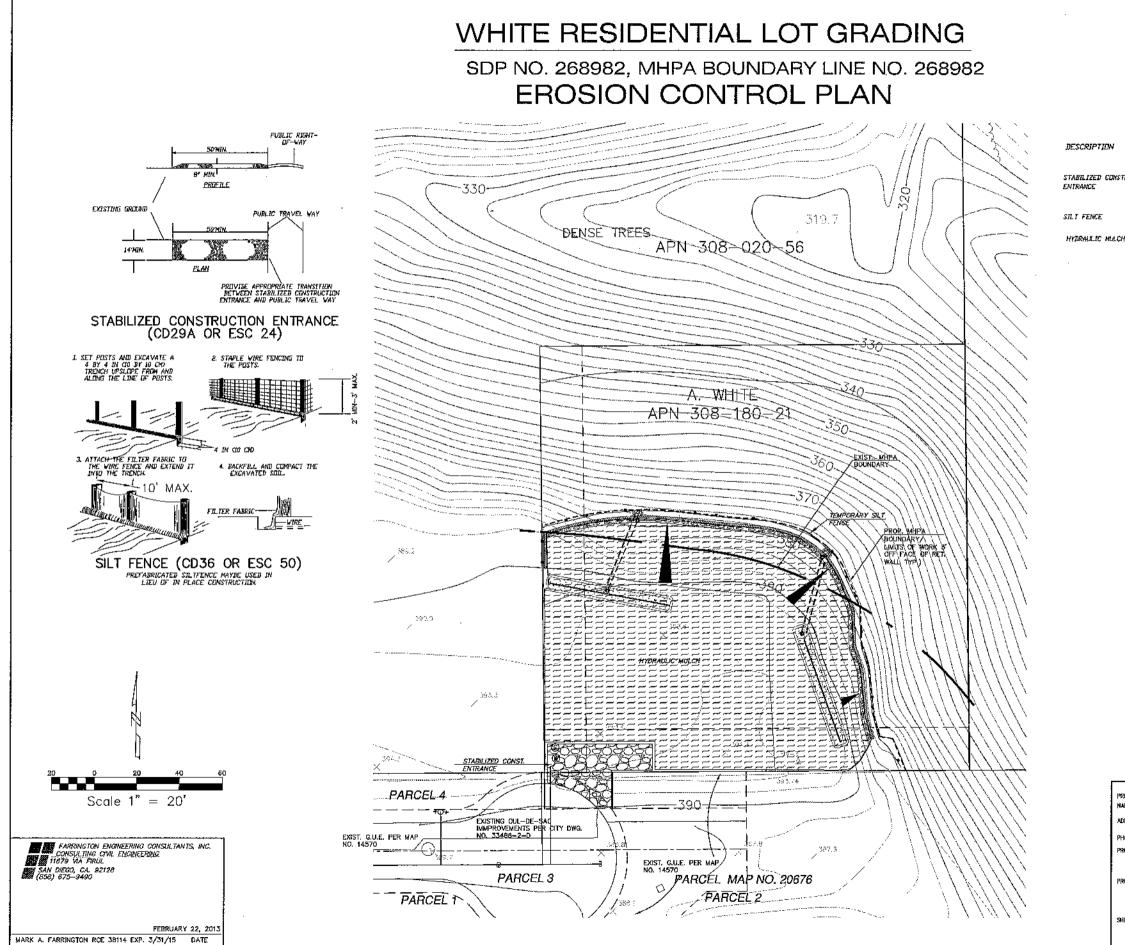
FEBRUARY 22, 2013 MARK A. FARRINGTON RCE 38114 EXP. 3/31/15 DATE



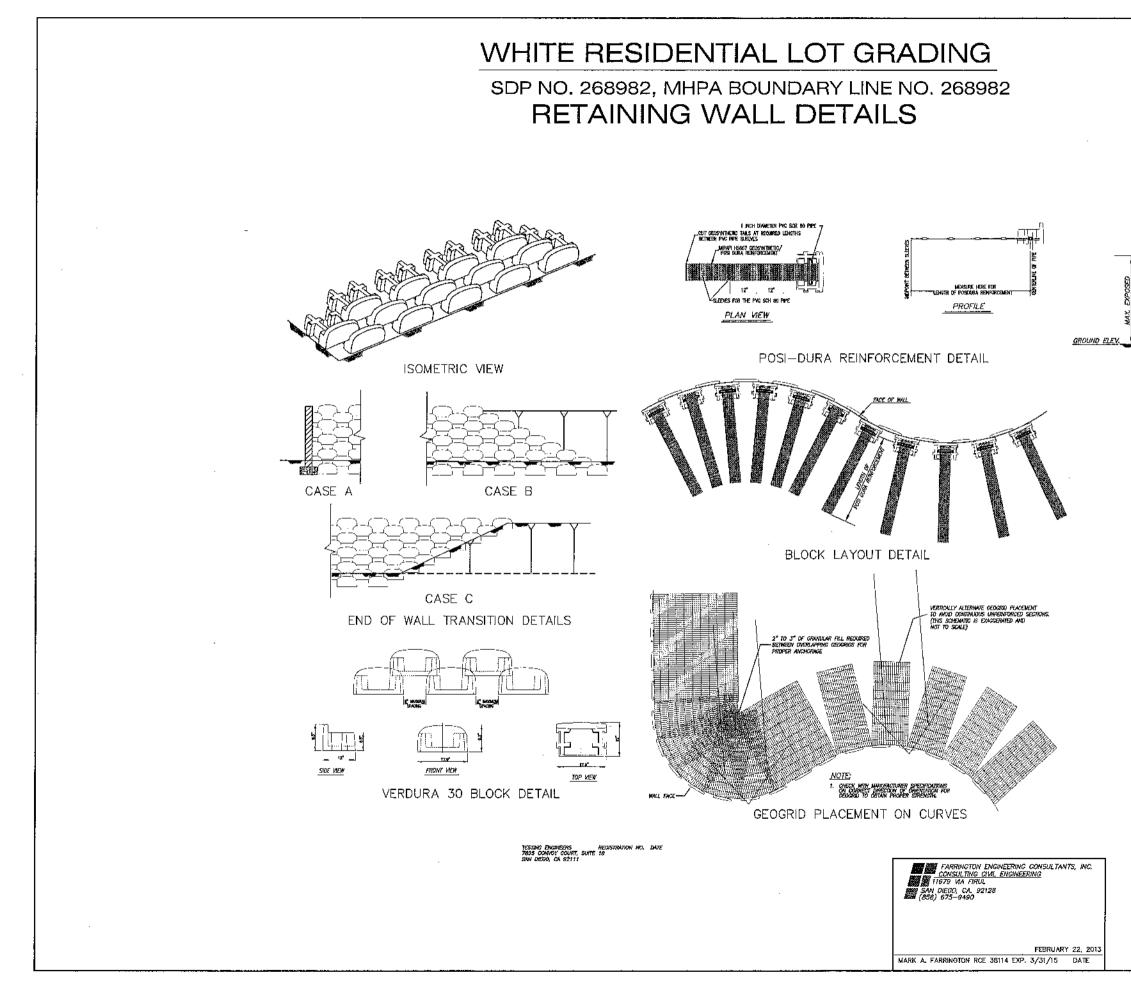
ATTACHMENT **~**1

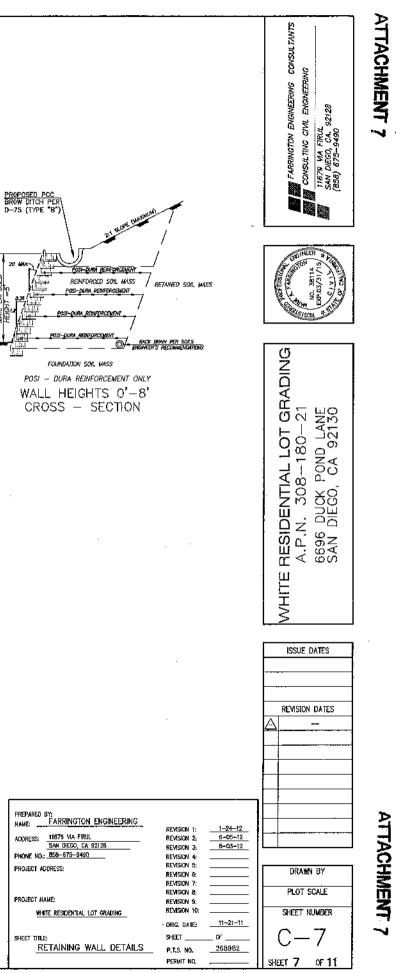
SERVICE METHOD

ATTACHMENT ~



ATTACHMENT 8 92128 š 11679 MA FIRUL SAN DIEGO, CA. 9 (858) 675-9490 ~ GTOW LEGEND STANDARD DRAVING SYMBERL ARR STABILIZED CONSTRUCTION CD29A DR ESC 24 **a** 📷 📷 CB36 DR ESC 50 222222 SS-3 RESIDENTIAL LOT GRADING A.P.N. 308–180–21 6696 DUCK POND LANE SAN DIEGO, CA 92130 NHITE ISSUE DATES REVISION DATES PREPARED BY; NAME: FARRINGTON ENGINEERING ATTACHMENT REVISION 1: <u>1-24-12</u> REVISION 2: <u>6-05-12</u> REVISION 3: <u>8-03-12</u> ADDRESS: 11679 VIA FIRUL SAN DIEGO, CA 92128 REVISION 2: REVISION 3: PHONE NO.: 858-675-8490 REVISION 4: REVISION 5: 11-15-12 PROJECT ADDRESS: DRAWN BY REVISION 6 REVISION 7: REVISION B: PLOT SCALE PROJECT NAME: REVISION 9: REVISION 10: SHEET NUMBER WHITE RESIDENTIAL LOT GRADING 11-21-11 ORIG. DATE: ~ C-6SHEET _ SHEET TITLE: EROSION CONTROL PLAN 268982 P.T.S. NO. Permit No. SHEET 6 OF 11





BRUSH MANAGEMENT NOTES ZONE ONE REQUIREMENTS

- (1) THE REQUIRED ZONE ONE WIDTH SHALL BE PROVIDED BETWEEN ELAMMABLE VEGETATION AND ANY STRUCTURE AND SHALL BE MEASURED FROM THE EXTERIOR OF THE STRUCTURE TO THE VEGETATION.
- (2) ZONE ONE SHALL CONTAIN NO HABITABLE STRUCTURES STRUCTURE THAT ARE DIRECTLY ATTACHED TO HABITABLE STRUCTURES, OR OTHER COMBUSTIBLE CONSTRICTION THAT PROVIDES A MEANS FOR TRANSMITTING FIRE TO THE HABITABLE STRUCTURES. STRUCTURES SUCH AS FENCES, WALL, AND NON-HABITABLE GAZEBOS THAT ARE LOCATED WITHIN BRUSH MANAGEMENT ZONE ONE SHALL BE OF NONCOMBUSTABLE CONSTRUCTION.
- (3) PLANTS WITHIN ZONE ONE SHALL BE PRIMARILY LOW-GROWING AND LESS THAN 4 FEET IN HEIGHT WITH THE EXCEPTION OF TREES. PLANTS SHALL BE LOW-FUEL AND FIRE-RESISTIVE.
- (4) TREES WITHIN ZONE ONE SHALL BE LOCATED AWAY FROM STRUCTURES TO A MINIMUM DISTANCE OF 10 FEET AS MEASURED FROM THE STRUCTURES TO THE DRIP LINE OF THE TREE AT MATURITY IN ACCORDANCE WITH THE LANDSCAPE STANDARDS OF THE LAND DEVELOPMENT MANUAL
- (3) PERMANENT IRRIGATION IS REQUIRED FOR ALL PLANTING AREAS WITHIN ZONE ONE EXCEPT AS FOLLOWS:
 - (A) WHEN PLANTING AREAS CONTAIN ONLY SPECIES THAT DO NOT GROW TALLER THAN 24 INCHES IN HEIGHT, OR
 - (B) WHEN PLANTING AREAS CONTAIN ONLY NATIVE OR NATURALIZED SPECIES THAT ARE NOT SUMMER DORMANT AND HAVE A MAXIMUM HEIGHT AT PLANT MATURITY LESS THAN 24 INCHES,
- (6) ZONE ONE IRRIGATION OVER SPRAY AND RUNDER SHALL NOT BE ALLOWED INTO ADJACENT AREAS OF NATIVE OR NATURALIZED VEGETATION.
- (1) ZONE ONE SHALL BE MAINTAINED ON A REGULAR BASIS BY PRUNING AND THINNING PLANTS, CONTROLLING WEEDS, AND MAINTAINING IRRIGATION SYSTEMS.

ZONE TWO REQUIREMENTS:

- (I) THE REQUIRED ZONE TWO WIDTH SHALL BE PROVIDED BETWEEN ZONE ONE AND THE UNDISTURBED, FLAMMABLE VEGETATION, AND SHALL BE MEASURED FROM THE EDGE OF ZONE ONE THAT IS FARTHEST FROM THE HABITABLE STRUCTURE. TO THE EDGE OF THE UNDISTURBED VEGETATION
- (2) NO STRUCTURES SHALL BE CONSTRUCTED IN ZONE TWO.
- (3) WITHIN ZONE TWO, SO PERCENT OF THE PLANTS OVER 19 INCHES IN HEIGHT SHALL BE CUT AND CLEARED TO A HEIGHT OF SIX INCHES.
- (4) WITHIN ZONE TWO, ALL PLANTS REMAINING AFTER 50 PERCENT ARE OUT AND CLEARED SHALL BE PRUNED TO REDUCE FUEL LOADING IN ACCORDANCE WITH THE LANDSCAPE STANDARDS IN THE LAND DEVELOPMENT MANUAL,
- (5) THE FOLLOWING STANDARDS SHALL BE USED WHERE ZONE TWO AREA IS PROPOSED TO BE PLANTED WITH NEW PLANT MATERIAL INSTEAD OF CLEARING EXISTING NATIVE OR NATURAL LIZED VEGETATION.
 - (A) ALL NEW PLANT MATERIAL FOR ZONE TWO SHALL BE NATIVE OR NATURALIZED, LOW-FUEL, AND FIRE-RESISTIVE. NO NONNATIVE PLANT MATERIAL MAY BE "LANTED IN ZONE TWO EITHER INCIDE THE MIPA OR IN THE GOADTAL OVERLAY ZONE, ADJAGENT TO AREAS CONTAINING SENSITIVE BIOLOGICAL RESOURCES.
 - (B) NEW PLANTS SHALL BE LOW-GROWING WITH A MAXMUM HEIGHT AT MATURITY OF 24 INCHES. SINGLE SPECIMENS OF FIRE-RESISTANT NATIVE TREES MAY EXCEED THIS LIMITATION IF THEY ARE LOCATED TO REDUCE THE CHANGE OF TRANSMITTING FIRE FROM NATIVE OR NATURALIZED VEGETATION TO HABITABLE STRUCTURES
 - (C) ALL NEW ZONE TWO PLANTINGS SHALL BE TEMPORARILY "RRIGATED UNTIL ESTABLISHED. PERMANENT IRRIGATION IS NOT ALLOWED IN ZONE TWO. ONLY LOW-FLOW, LOW-GALLONAGE SPRAY HEADS MAY BE USED IN ZONE TWO. OVER SPRAY AND RUNOFF FROM THE IRRIGATION SHALL NOT DRIFT OR FLOW INTO ADJACENT AREAS OF NATIVE OR NATURALIZED VEGETATION.
 - (D) WHERE ZONE TWO IS BEING REVEGETATED AS REQUIRED OF SECTION 142.0411(a), REVEGETATION SHALL COMPLY WITH THE SPACING STANDARDS IN THE LAND DEVELOPMENT MANUAL. FIFTY PERCENT OF THE PLANTING AREA SHALL BE PLANTED WITH MATERIAL THAT DOES NOT GROW TALLER THAN 24 INCHES. THE REMAINING PLANTING AREA MAY BE PLANTED WITH TALLER MATERIAL, BUT THIS MATERIAL SHALL BE MAINTAINED IN ACCORDANCE WITH THE REQUIREMENTS FOR EXISTING PLANT MATERIAL IN ZONE TWO.
- (6) ZONE TWO SHALL BE MAINTAINED ON A REGULAR BASIS BY PRUNING AND THINNING PLANTS, CONTROLLING WEEDS, AND MAINTAINING ANY TEMPORARY IRRIGATION SYSTEM
- (1) BMZ 2 WIDTH IS ONLY REDUCED BELOW 35' WHEN AN EXTENDED BMZ I OF 19' IS PROVIDED; THIS MODIFICATION TO THE BRUSH MANAGEMENT REGULATIONS (142.0412) IS ALTERNATIVE COMPLIANCE BY THE APPROVAL OF THE FIRE CHIEF (142,04)2().

BRUSH MANAGEMENT ZONE DEPTH ZONE DEPTH 35 2 65' NOTE: THE ZONE THO WIDTH MAY BE DECREASED BY I-1/2 FEET FOR EACH I FOOT INCREASE IN ZONE ONE WIDTH UP TO A MAXIMUM REDUCTION OF SO FEET OF ZONE TWO WIDTH

MINIMIZE THE POTENTIAL DAMAGE OR LOSS OF PROPERTY FROM BRUSH FIRES AND OTHER NATURAL HAZARDS SUCH AS EROSION AND SLOPE FAILURES. BECAUSE EACH PROPERTY IS UNIQUE ESTABLISHING A PRECISE MAINTENANCE SCHEDULE IS NOT FEASIBLE. HOWEVER, FOR EFFECTIVE FIRE AND WATERSHED MANAGEMENT, PROPERTY OWNERS SHOULD EXPECT TO PROVIDE MAINTENANCE ACCORDING TO EACH BRUSH MANAGEMENT ZONE. YEAR-ROUND MAINTENANCE ZONE I ZONE 2: SEASONAL MAINTENANCE


ALL ORNAMENTAL PLANTINGS SHOULD BE KEPT WELL WATERED AND ALL IRRIGATION WATER SHOULD DRAIN TOWARD THE STREET. RAIN GUTTERS AND DRAINAGE PIPES SHOULD BE CLEANED REGULARLY AND ALL LEAVES REMOVED FROM THE ROOF BEFORE THE FIRE SEASON BEGINS ALL PLANTING, PARTICULARLY NON-IRRIGATED NATIVES AND LARGE TREES SHOLL D BE REAL ARLY PRINED TO F. IMINATE DEAD FILE'S TO REDUCE EXCESSIVE FUEL, AND TO PROVIDE ADEQUATE SPACE BETWEEN PLANTS AND STRUCTURES

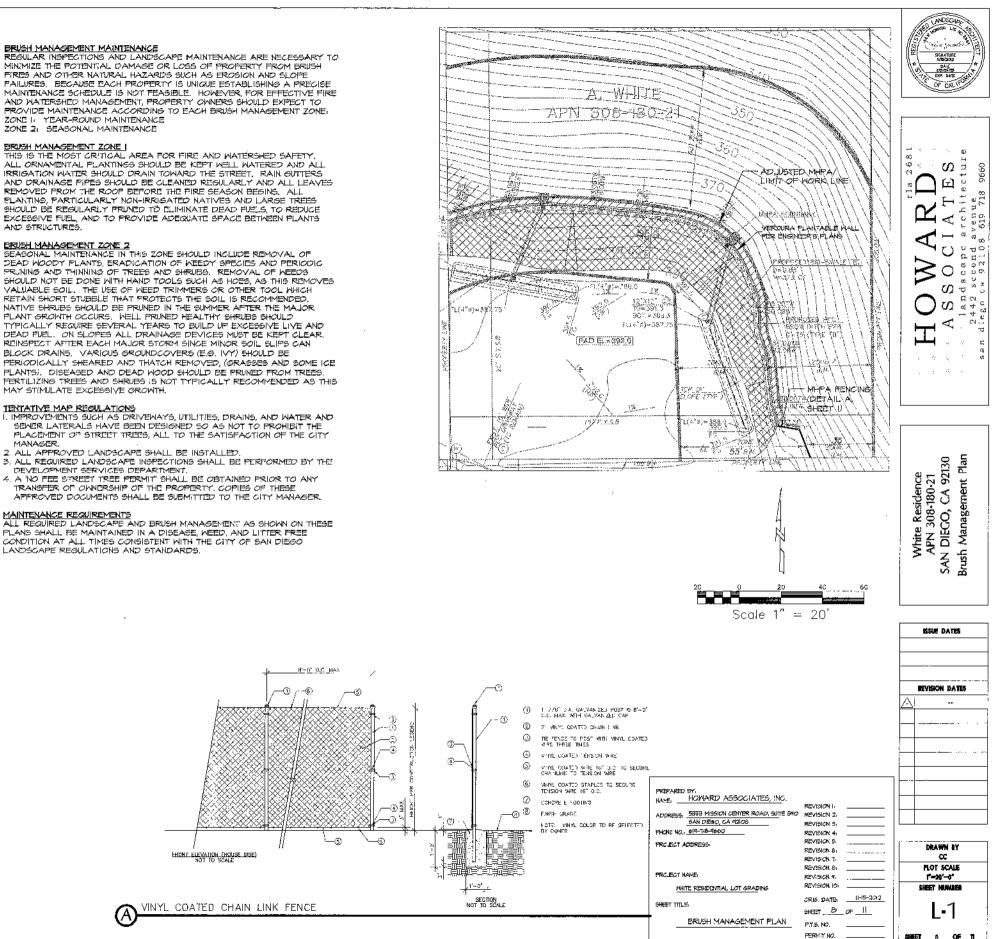
DEAD WOODY PLANTS, ERADICATION OF NEEDY SPECIES AND PERIODIC PRINING AND THINNING OF TREES AND SHRUBS, REMOVAL OF WEEDS SHOULD NOT BE DONE WITH HAND TOOLS SUCH AS HOES, AS THIS REMOVES VALUABLE SOLL. THE USE OF WEED TRIMMERS OR OTHER TOOL WHICH RETAIN SHORT STUBBLE THAT PROTECTS THE SOIL IS RECOMMENDED NATIVE SHRUBS SHOULD BE PRUNED IN THE SUMMER AFTER THE MAJOR PLANT GROWTH OCCURS, WELL PRINED HEALTHY SHRUBS SHOULD TYPICALLY REQUIRE SEVERAL YEARS TO BUILD UP EXCESSIVE LIVE AND DEAD FUEL. ON SLOPES ALL DRAINAGE DEVICES MUST BE KEPT CLEAR, REINSPECT AFTER EACH MAJOR STORM SINCE MINOR SOIL SLIPS CAN BLOCK DRAINS VARIOUS GROUNDCOVERS (E.G. IVY) SHOULD BE PERIODICALLY SHEARED AND THATCH REMOVED, (GRASSES AND SOME ICE PLANTS), DISEASED AND DEAD WOOD SHOULD BE PRUNED FROM TREES. FERTILIZING TREES AND SHRUBS IS NOT TYPICALLY RECOMMENDED AS THIS 1AY STIMULATE EXCESSIVE GROWTH,

TENTATIVE MAP REGULATIONS

- IMPROVEMENTS SUCH AS DRIVEWAYS, UTILITIES, DRAINS, AND WATER AND SEWER LATERALS HAVE BEEN DESIGNED SO AS NOT TO PROHIBIT THE PLACEMENT OF STREET TREES, ALL TO THE SATISFACTION OF THE CITY MANAGER,
- 2. ALL APPROVED LANDSCAPE SHALL BE INSTALLED. 3. ALL REQUIRED LANDSCAPE INSPECTIONS SHALL BE PERFORMED BY THE DEVELOPMENT SERVICES DEPARTMENT
- 4. A 'NO FEE STREET TREE PERMIT' SHALL BE OBTAINED PRIOR TO ANY TRANSFER OF OWNERSHIP OF THE PROPERTY. COPIES OF THESE APPROVED DOCUMENTS SHALL BE SUBMITTED TO THE CITY MANAGER

MAINTENANCE REQUIREMENTS ALL REQUIRED LANDSCAPE AND BRUSH MANAGEMENT AS SHOWN ON THESE PLANS SHALL BE MAINTAINED IN A DISEASE, WEED, AND LITTER FREE CONDITION AT ALL TIMES CONSISTENT WITH THE GITY OF SAN DIEGO LANDSCAPE REGULATIONS AND STANDARDS.





ATTACHMENT

~

ATTACHMENT

~

IRRIGATION LEGEND 1. Infigation systems are SYMBO: MFR. MODEL DESCRIPTION RADIUS P.S.I. G.P.M. to be installed in accordance with the oriteria and standards of the City of San Diego Landscape Ordinance RAIN BIRD 1812-SAM-PRS-12F-PCS POP-UP SHRUB SPRAY T зо 2.6 San Diego Land Development Manual Landscape RAIN BIRD 1812-SAM-PRS-12T-PCS POP-UP SHRUB SPRAY 30 VARIES Standards.' RAIN BIRD 1812-SAM-PRS-12H-PCS POP-UP SHRUB SPRAY 30 1.3 a permanent, below-grade irrigation system. The 4 RAIN BIED (812-SAM-PRS-15Q-PCS POPULE SHELLS SERAY 30 0.97 system ∇ BAIN BIRD 1812-SAM-PRS-15H-PCS POP-UP SHOUB SPOAT 30 1.85 15 \odot them in a healthy, disease-resistant condition. HUNTER PGH - ADV - 01 POP-UP SHRUE BOTOR 25 50 2 HUNTER PGH - ADV - 04 POP-UP SHRUB ROTOR 251 50 1.6 (5) HUNTER PGH - ADV - 05 POP-UP SHRUE ROTOR 50 2.0 301 ര HUNTER POH - ADV - 06 POR-UP SHELLS BOTOR 35' 50 27 Ð HUNTER ACZ-075-25 REMOTE CONTROL ZONE KIY - SIZE PER PLAN WITH BATTERY OPERATED CONTROLLER . RAINDIRD ASVE ANTISIPHON REMOTE CONTROL VALVE; SIZE PER PLAN WITH BATTERY OPERATED CONTROLLER KING BROS, KEI-BTU BALL VALVE, SIZE PER LINE ► INSTALL IN STANDARD ROUND VALVE BOX LASCO - PVC CLASS 200 LATERAL LINE - BURY 12" - MIN. SIZE 374" _-----LASCO PVC SCH 40 MAINLINE - BURY 18" - MIN. SIZE -" LASCO PVC CLASS 200 BROWNLINE - ON SURFACE (TEMPORARY) - MIN, SIZE 3/4" STAKE BROWNLINE @ 72" C.C. MIN. (NOT SHOWN) - RAINDIRD XB-D5PC SINGLE OUTLET XEAIBUG EMITTERS FOR WALL IRRIGATION ID-INCH LINEAR LENGTH OF WRE, COLLED) TAQ: RAIN BIRD YO SERIES - GPM_DEMAND -WATERPROOF CONNECTION: RAW BIRD SPLICE-1 (1 OF 2) ALVE SIZE -CONTROL ZONE KIT: RAIN BIRD XACZ-100-PI (INCLUDES: 100-ASYF ANTI-SIP*ON VALVE, IN-LINE (INCSOUNC MEQUIATING FICTOR) ľ¥ IRRIGATION NOTES PVD SCH 83 UNION I THE IRRIGATION FLAN IS DIAGRAMMATIC. ALL IRRIGATION FOURMENT SHALL BE LOCATED IN

ъГ

(A)

തിരിന

F)

FLANTING AREAS ONLY, UNLESS NOTED OTHERNISE, REFER TO THE IRRIGATION LEGEND AND DETAILS FOR EQUIPMENT AND INSTALLATION.

2. CONTRACTOR SHALL KLEP THE PREMISES CLEAN AND FREE OF EXCESS EQUIPMENT, MATERIALS, AND RUBBISH INCIDENTAL TO WORK OF THIS SECTION, 3. A. ALL RISERS SHALL BE P.Y.C. SCHEDULE BO.

A. ALL MIRE FITTINGS SHALL BE R.V.G. SCHEDULE 40. A. ALL WIRE SHALL BE ANS-UF, DIRECT BURIAL TYPE, AND ALL SPLICES AND CONNECTIONS SHALL BE MADE WITH PEN-TITE CONNECTORS OR EQUAL. EACH VALVE ON A CONTROLLER SHALL HAVE A SEPARATE WIRE COLOR. ALL WIRES SHALL BE INSTALLED WITH TWO (2) FEET OF EXCESS WIRE (COLLED) AT THE END OF EACH WIRE RUN. B. CONTROL WIRE SHALL BE BUNDLED AND PLACED BENEATH MAINLINE

5. BACKFLOW PREVENTION DEVICES SHALL BE LOCATED AS IND GATED ON THE IRRIGATION

PLAN. INSTALLATION CHALL CONFORM TO LOCAL GOVERNING CODES AND RESULATIONS AND MANUFACTURER'S SPECIFICATIONS. 6. CHECK VALVES SHALL BE USED WHERE INDICATED AND WHERE NECESSARY TO PREVENT WATER FLOW FROM LOWER ELEVATION HEADS WHEN SYSTEM IS TURNED OFF,

ALL PRESSURE MAINLINES AND LATERAL LINES SHALL BE BROWNLINE, ON-GRADE, INSTALLATION.

8. ALL AUTOMATIC VALVES SHALL BE LOCATED WITHIN SHRUB AREAS. BALL VALVES SHALL BE LOCATED IN SEPARATE VALVE BOXES. 4. ALL MAINLINE AND LATERAL LINES SHALL BE SLEEVED WITH RVC. SCHEDULE BO TWICE THE

DIAMETER OF THE SLEEVED LINE WHERE IT PASSES UNDER PAYED AREAS, SLEEVES OVER A BROW DITCH SHALL BE GALVANIZED STEEL TWICE THE DIAMETER OF THE SLEEVED LINE. IO. AUTOMATIC CONTROLLERS SHALL BE SIZE AND TYPE AS NAMED, AND INSTALLED WHERE INDICATED ON IRRIGATION PLAN, CONTROL MIRES SHALL BE SLEEVED IN ELECTRICAL CONDUCT TO MAINLINE 120 YOLT SERVICE TO CONTROLLER SHALL BE PROVIDED BY THE OWNER.

II. PRIOR TO BACKFILLING IRRIGATION TRENCHES: A. ALL MAINLINES IN THE SYSTEM SHALL BE CAPPED AND PRESSURE TESTED AT 125 P.S.I. FOR A PERIOD OF FOUR HOURS. ANY LEAKS FOUND SHALL BE CORRECTED BY REMOVING THE LEAKING FIPE OR FITTINGS AND INSTALLING NEW MATERIAL IN IT'S PLACE. B. ALL LATERALS SHALL BE PRESSURE TESTED AT DESIGN PRESSURE FOR ONE HOUR.

C. THE CONTRACTOR SHALL NOT ALLOW NOR CAUSE ANY OF HIS WORK TO BE COVERED UNTIL IT HAS BEEN INSPECTED, TESTED AND APPROVED BY THE OWNER'S AUTHORIZED REPRESENTATIVE

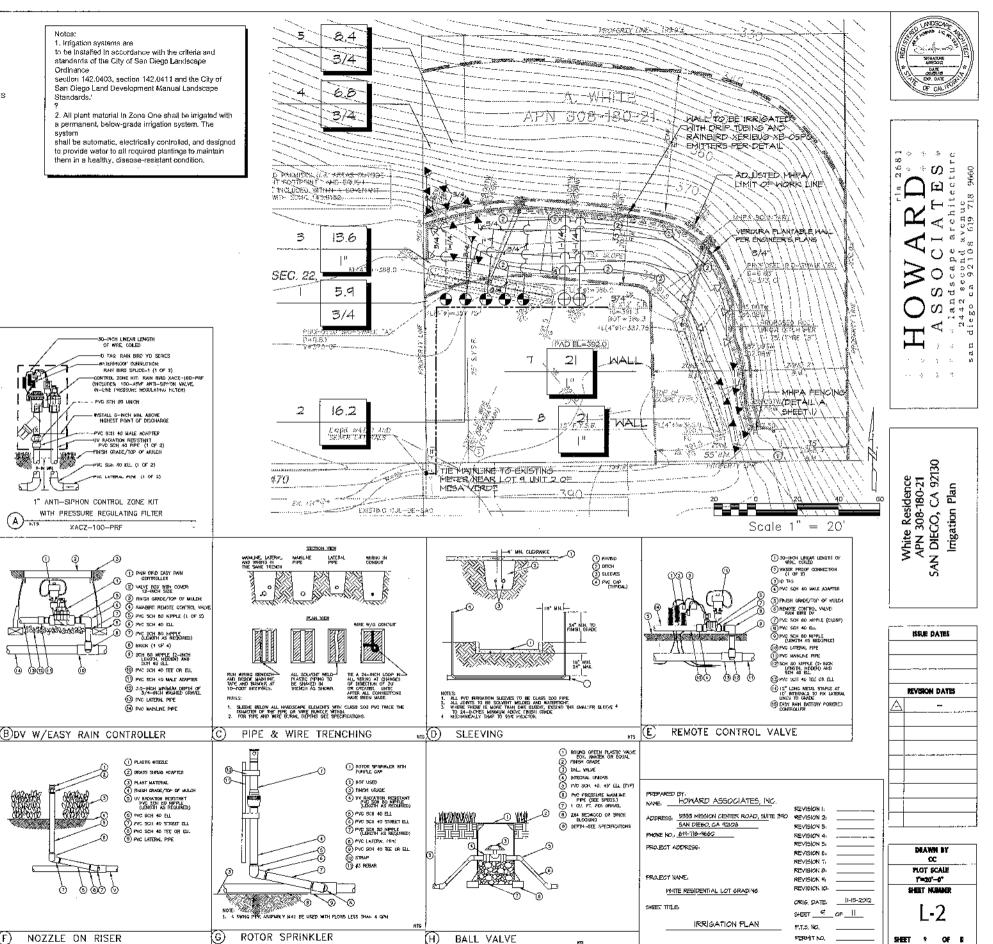
IRRIGATION CONTRACTOR SHALL ADJUST ALL HEADS TO PROVIDE EVEN COVERAGE AND TO

KEEP SPRAY OFF BUILDINGS, WALKWAYS, WALLS, AND DRIVES, 13. WHEN THE SPRINKLER SYSTEM IS COMPLETED, THE CONTRACTOR, IN THE PRESENCE OF THE OWNER'S AUTHORIZED REPRESENTATIVE, SHALL PERFORM A COVERAGE TEST OF WATER AFFORDED THE PLANTING AREAS TO ENSURE IT IS COMPLETE AND ADEQUATE. THE CONTRACTOR SHALL FURNISH ALL MATERIALS AND PERFORM ALL WORK REQUIRED TO CORRECT ANY INADEQUACES OF COVERAGE AT HIS OWN COST. IRRIGATION CONTRACTOR SHALL MAINTAIN THE SYSTEM FOR A PERIOD OF SIXTY (60) DAYS AND SHALL WATER ON A DAILY BASIS. 14. PRIOR TO FINAL ACCEPTANCE, THE CONTRACTOR SHALL FURNISH TO THE OWNER A COMPLETE 'AS-BUILT' DRAWING ON SEPIA AND THREE PRINTS SHOWING EXACT LOCATIONS OF ALL ITEMS INSTALLED

IS. PRIOR TO FINAL ACCEPTANCE, THE IRRIGATION CONTRACTOR SHALL PLACE A LAMINATED, REDUCED COPY OF THE AS-BUILT IRRIGATION PLAN, COLOR-CODED AS TO COVERAGE AREAS FOR EACH VALVE, IN THE CONTROLLER ENCLOSURE. 16. THE IRRIGATION CONTRACTOR SHALL GUARANTEE THE ENTIRE IRRIGATION SYSTEM TO BE

FREE OF DEFECTS IN WORKMANSHIP AND MATERIALS FOR A PERIOD OF ONE (I) YEAR FROM FINAL ACCEPTANCE BY THE OWNER.


WATER CONSERVATION INFORMATION MARA: 200,655 GALLONS/YEAR ETHU: BO,259 GALLONS/YEAR



ATTACHMENT

ATTACHMENT

~

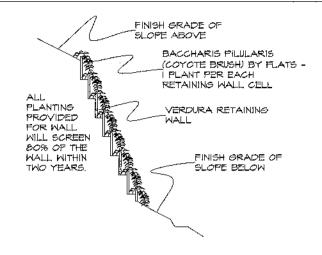


NTS

ASS DUICK DISCONNECT ROUND VALVE BOX AND FLUSH ON LID VISH GRADE C BALL VALVL (F X F) X FIP SCH. 40 PVC ELL H BC PVC NIPPLE NOTH AS REQUIRED 4' CPUSIGE GRAVEL SUMP CU. FI:		CF CAL TON
X HP SCH. 40 PVC ELL C LATERAL LINE PIPE P X MIPT SCH. 40 PVC TING WHEN FLUSHING THE SYSTEM, IT HOSE TO BRASS QUICK VECT AND DIRECT. TO NEAREST NLET.		WARD ^{rla 2681} SOCIATES * ndscspc architecture 2 second avenue ca 92108 619 718 9660
NTS		<pre>* * HO * * * AS * * * AS * * * * AS * * * * 18 n * * * * 18 n * * * * * *</pre>
HOSE END		White Residence APN 308-180-21 SAN DIECO, CA 92130 Imigation Notes and Details
NTS		
PREPARED BY: NAHEI HOWARD ASSOCIATES, INC. ADDRESS, 1983 MISSION CONTER ROAD, SUITE 840 SAN DIBSO. CA 42:03 PHORE NO. 644-712-4660 PROJECT ADDRESS.	REVISION I:	DRAWH BY CC PLOT SCALE T=20-9"
HHIE READENT AL LOT GRADING SHEET TITLE IRRIGATION NOTES AND DETAILS	REVISION 103 ORIG, DATE: SHEET: OF P.T.S. NO PER-VIT NO	L+3

ATTACHMENT 7

ATTACHMENT 7



Plantable Retaining Wall Detail Not to Scale

PLANTING NOTES

I. THE CONTRACTOR SHALL PROTECT IN PLACE ALL EXISTING PLANTER AREAS AND PLANT MATERIAL AS INDICATED ON THE PLANS OR AS SPECIFIED IN THE FIELD BY THE LANDSCAPE ARCHITECT. 2. THE PLANTING PLAN IS DIAGRAMMATIC, ALL PLANT LOCATIONS ARE

APPROXIMATE 3. APPLY A CONTACT HERBICIDE, WHERE WEEDS ARE PRESENT, PER MANUFACTURER'S SPECIFICATIONS, A MINIMUM OF TEN DAYS PRIOR TO COMMENCEMENT OF ANY PLANTING OR IRRIGATION WORK. NEEDS,

INCLUDING THEIR ROOTS, SHALL BE ALLOWED TO COMPLETELY DIE BACK BEFORE PROCEEDING WITH WORK. 4. SUBMIT A SOLL SAMPLE AND A PLANT LIST TO THE "SOLL AND PLANT

LABORATORY" IN SANTA ANA, CA, PRIOR TO ANY PLANTING. SUBMIT THE SOIL TEST TO THE LANDSCAPE ARCHITECT AND FOLLOW THE SOIL LABORATORY'S RECOMMENDATIONS PRIOR TO PLANTING. 5. ALL AREAS WITH A GRADIENT OF 6.1 OR LESS TO BE PLANTED SHALL BE

CROSS-RIPPED TO A DEPTH OF SIX INCHES AND SHALL HAVE THE Following Amendments spread evenly and thoroughly blended in (QUANTITIES ARE PER LOOD SE);

A. 3 CUBIC YARDS NITROGEN FORTIFIED REDWOOD SHAVINGS

B. 100 POUNDS AGRICULTURAL GYPSUM


D. 15 POINDS IRON SULFATE D. 25 POUNDS IG-6-8 SLOW RELEASE FERTILIZER.

PLEASE NOTE THAT THE AMENDMENTS MAY CHANGE, BASED ON THE SOIL ANALYSIS.

6. EACH PLANT SHALL RECEIVE AGRIFORM PLANT TABLETS AS FOLLOWS. EACH RETAINING CELL (1) 21 GRAM

EACH RETAINING CELL (I) 21 ORAM 1. PLANT BACKFLIS, SHALL BE 50% SITE SOIL AND 50% NITROGEN FORTIMED REDWOOD SHAVINGS BY VOLUME. 8. PLANTS SHALL BE INSTALLED FER PLANTING DETAILS PROVIDED IN THESE PLANS, PLANT MATERIAL SHALL NOT BE ROOT BOUND. PLANTS SHALL EXHIBIT HEALTHY GROWTH AND BE FREE OF DISEASES AND PESTS. 4. ALL PLANTS SHALL BE GUARANTEED BY THE CONTRACTOR AS TO GROWTH AND HEALTH FOR A PERIOD OF SIXTY DAYS FOLLOWING COMPLETION OF THE MAINTENANCE PERIOD AND FINAL ACCEPTANCE OF THE PROJECT BY THE OWNER OR OWNER'S REPRESENTATIVE, THE CONTRACTOR, WITHIN IS DAYS OF NOTIFICATION BY THE LANDSCAPE ARCHITECT OR OWNER, SHALL REMOVE AND REPLACE ALL GUARANTEED PLANT MATERIALS WHICH FOR ANY REASON FAIL TO MEET THE REQUIREMENTS OF THE GUARANTEE, REPLACEMENT SHALL BE MADE WITH PLANT MATERIALS AS INDIGATED OR SPECIFIED ON THE ORIGINAL PLANS, AND ALL SUCH REPLACEMENT MATERIALS SHALL BE GUARANTEED AS SPECIFIED FOR THE

ALL PLANTABLE WALLS AND ANY GRADED, DISTURBED OR ERODED AREAS THAT WILL NOT BE PERMANENTLY PAVED, COVERED BY STRUCTURE OR PLANTED FOR A PERIOD OVER 90 CALENDAR DAYS, PLOS THE AREAS DELINEATED BY THE SYMBOL AT LEFT, SHALL BE HYDROSEEDED WITH THE TEMPORARILY IRRIGATED SLOPE HYDROSEED MIX AS SPECIFIED BELOW



HYDROSEEDING NOTES

I. GENERAL SPECIFICATIONS

ALL SLOPES INDICATED ON THE PLANS TO BE HYDROSEEDED SHALL BY HYDROSEEDED PER THE FOLLOWING NOTES

II. HYDORESEEDING MIXTURES AND RATES OF APPLICATION

(SEE ABOVE)

III EYDROSEEDING SUSPENSION OR SLURRY COMPOSITION

A. SEED MIXTURE @ REQ. RATE PER ACRE.

B. CONWEB OR EQUAL VIRGIN WOOD CELLULOSE FIBER MULCH - 2000 POUNDS/ACRE.

C. ECOLOGY CONTROL M-BINDER - 150 POUNDS/ACRE

N. APPLICATION PROCEDURES AND EQUIPMENT A. EQUIPMENT. HYDRAULIC EQUIPMENT USED FOR THE APPLICATION OF THE SEED AND SLURRY OF PREPARED FIBER MILCH SHALL BE OF THE "SUPER HYDROSEEDER" TYPE. THIS EQUIPMENT SHALL HAVE A BUILT-IN AGITATION SYSTEM AND OPERATING CAPACITY SUFFICIENT TO AGITATE, SUSPEND AND HOMOGENEOUSLY MIX A SLURRY CONTAINING NOT LESS THAN 40# OF FIBER MULCH FOR LACH 100 GALLONS OF WATER.

THE SUIRRY DISTRIBUTION LINES SHALL BE LARGE ENOUGH TO PREVENT STOPPAGE AND SHALL BE THE SULART DISKIDUTION LINES SHALL BE LARGE INCOURT TO FREVENT STOPFADE AND SHALL BE EQUIPPED WITH A SET OF HYDRAULIC SPRAY NOZLES WHICH WILL PROVIDE A CONTINUOUS NON-FLUCTUATING DISCHARGE. THE SURRY TANK SHALL HAVE A MINIMUM CAPACITY OF 1500 GALLONS AND SHALL BE MOUNTED ON A TRAVELING UNIT, EITHER SELF-PROFELLED OR DRAWN BY A SEPARATE UNIT, WHICH WILL PLACE THE SLURRY TANK SPRAY NOZZLES WITHIN SUFFICIENT PROXIMITY TO THE AREAS TO BE SEEDED.

B. PREPARATION. THE SLURRY PREPARATION SHALL TAKE PLACE AT THE SITE OF WORK AND SHALL BEGIN BY ADDING WATCR TO THE TANK WHEN THE ENGINE IS AT HALF-THROTTLE. WHEN THE WATCR LEVEL HAS REACHED THE HEIGHT OF THE AGITATOR SHAFT, GOOD RECIRCULATION SHALL BE ESTABLISHED AND, AT THIS TIME, THE SEED SHALL BE ADDED FOLLOWED BY THE FIBER MULCH.

FIBER MULCH SHALL ONLY BE ADDED TO THE MIXTURE AFTER THE SEED AND WHEN THE TANK IS AT LEAST ONE-THIRD (1/3) FILLED WITH WATER.

THE ENGINE THROTTLE SHALL BE OPENED TO FULL SPEED WHEN THE TANK IS HALF-FILLED WITH WATER. ALL THE FIBER MULCH SHALL BE ADDED BY THE TIME THE TANK IS TWO THIRDS (2/3) TO THREE FOURTHS (3/4) FULL. SPRAYING SHALL COMMENCE IMMEDIATELY WHEN THE TANK IS FULL.

C. APPLICATION. THE OPERATOR SHALL SCRATT THE AREA WITH A UNFORM, VISIBLE COAT BY USING THE GREEN COLOR OF THE FIBER MULCH AS A GUIDE. THE SLURRY SHALL BE APPLIED IN A SWEEPING MOTION, IN AN ARCHED STREAM SO AS TO FALL LIKE RAIN, ALLOWING THE WOOD FIBERS TO BUILD ON EACH OTHER, CONTINUE APPLICATION UNTIL A GOOD COAT IS ACHIEVED AND THE MATERIAL IS SPREAD AT THE REQUIRED RATE PER ACRE.

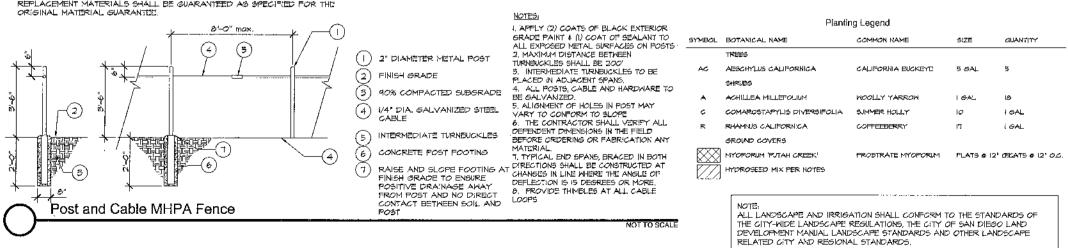
D. ALL BARE SPOTS SHALL BE RESERVED WITH SAME HYDROSEED AND SUSPENSION COMPOSITION WITHIN THIRTY (30) DAYS TO THE SATISFACTION OF THE OWNER.

200 SF. (0.007 ACKED LICATED PER TAR SE-MONDALACRES DISTRIBED BIOLOGY REPORT INGTALL CABLE FENCE-PER-DETAIL BELOW ALONG ENTIRE 14.1 Ŕ 12"X12" CJ 70%331.3 207.5.339.3 FL(4**)=?8,7.1 PAD EL-392.0) 1878.03.8 - 17 19 19 9 g


Additional Notes:

1. Per the biology report, native plant community is a mix of Scrib cak chaparra/ and disturbed, m Scole-1'2. No Invasive non-mative plant species shall be introduced within 100 feet of MHPA. Property owner shall be responsible for long term maintenance of all lancscaped areas shown on this plan. 4. The 4:1 slopes established by the approved grading plan are designed to be planted and maintained as a visual transition from adjacent natural open space to the development pad. A mix of native and visually compatible non-native trees, shrubs and groundcovers have been grouped into informal arrangements to blend with the natural landscape. Trees and large shrubs have been placed to soften and screen the building.

the proposed native landscaping on-site. All existing, invasive plant species, including vegetative parts and root systems, shall be completely removed from the premises when the combination of species type, location, and surrounding environmental conditions provides a means for the species to invade other areas of native plant material that are on or off of the premises. 6. Acadia spp. and Cortadoria spp. have been designated 'mest invasive' and are present on the Property. Both of these invasive species occur in the existing disturbed areas of the Property, and will likely be removed by grading. Any individuals of these species romaining on the Property must be removed hefore Installation of landscaping. 6. All non-native invasive plants (shown with * la Appendix A of the Biological Report) shall be removed from the premises per LDC Section 142.0403(b)(2) and shall be replaced with the native ground cover species listed on this sheet.



NO SEED SUBSTITUTIONS WILL BE ALLOWED WITHOUT PRIOR EXPRESS WRITTEN AUTHORIZATION FROM THE LANDSCAPE ARCHITECT. ALL SEEDS ARE AVAILABLE AT 5 # 5 SEEDS - (805) 684-0436



ATTACHMENT

9660

120 D, rt

d n

Planting I and

ATTACHMENT

0816, DATE: 1145-2012 SHEET <u>(</u> *o*≓ <u>||</u>

PLOT SCALE

1-20'-0"

HEET HUMBE

L-4

SHEET IN OF T

REVIAUX 1

REVISION 6.

REVISION 4

P.75. NO. PERMIT NO.

REVISION (0)

FROLECT NAME:

SHEET TITLE:

NHITE RESIDENTIAL LOT GRADING

PLANTING PLAN

:

WHITE RESIDENCE

PROJECT NO. 268982

Project Design Guidelines

(under separate cover)

ATTACHMENT 9

Fisher, John

From: Sent: To: Subject: Sea Breeze Properties, LLC [gary@seabreezeproperties.com] Wednesday, February 20, 2013 4:54 PM Fisher, John Re: PTS#268982 White Residence

that will be fine

Gary Levitt gary@seabreezeproperties.com 3525 Del Mar Heights Road # 246 San Diego, CA 92130 <u>Tel:-</u> (858) 361-8555

On Feb 20, 2013, at 4:46 PM, Fisher, John wrote:

Gary,

If I state in the Report to the Hearing Officer the following:

<u>Community Planning Group Recommendation</u> – The Del Mar Mesa Community Planning Group stated that since the proposed project is nearly identical to the previously approved project at this site, the Group recommends approval of the proposed project.

Does this summarize the Group's position?

Thank you,

jЕ

John S. Fisher, RLA No. 2995 Development Project Manager Development Services Department City of San Diego 1222 First Avenue, MS 301 San Diego, CA 92101

(619) 446-5231

jsfisher@sandiego.gov

Correspondents should assume that all communication to or from this address is recorded and may be reviewed by third parties.

PROJECT DATA SHEET				
PROJECT NAME:	White Residence			
PROJECT DESCRIPTION:	Single family residence			
COMMUNITY PLAN AREA:	Del Mar Mesa			
DISCRETIONARY ACTIONS:	Site Development Permit			
COMMUNITY PLAN LAND USE DESIGNATION:	Estate Residential and Resource-Based Open Space			
ZONING INFORMATION:				
ZONE: AR-1-				
HEIGHT LIMIT: 30 foo	_			
FLOOR AREA RATIO: NA.	1 1 acros, respectively.			
MAXIMUM LOT COVERAGE 9	6: 10 and 20 percent, respect	ivelv		
FRONT SETBACK: 25 fee		ž		
SIDE SETBACK: 20 fee	et.			
STREETSIDE SETBACK: NA				
REAR SETBACK: 25 fee				
PARKING: 2 parking spaces required.				
<u>ADJACENT</u> <u>PROPERTIES</u> :	LAND USE DESIGNATION & ZONE	EXISTING LAND USE		
NORTH:	Resource-Based Open Space	Resource-Based Open Space		
SOUTH:	Estate Residential	Estate Residential		
EAST:	Resource-Based Open Space	Resource-Based Open Space		
WEST:	Estate Residential	Estate Residential		
DEVIATIONS OR None. VARIANCES REQUESTED:				
COMMUNITY PLANNING GROUP RECOMMENDATION:	The Del Mar Mesa Community Planning Group stated that since the proposed project is nearly identical to the previously approved project at this site, the Group recommends approval of the proposed project.			