

# Report to the Hearing Officer

DATE ISSUED: October 10, 2018 REPORT NO. HO-18-102

HEARING DATE: October 17, 2018

SUBJECT: MPF 7540 Trade Street, Process Three Decision

PROJECT NUMBER: <u>585637</u>

OWNER/APPLICANT: Gerald and Jessica Medina, Owner/Sarmad Hallak, Applicant

#### **SUMMARY**

<u>Issue</u>: Should the Hearing Officer approve a Marijuana Production Facility located at 7540 Trade Street within the Mira Mesa Community Plan area?

<u>Staff Recommendation</u>: Approve Conditional Use Permit No. 2066146.

<u>Community Planning Group Recommendation</u>: On August 20, 2018, the Mira Mesa Community Planning Group voted 13-0-0 to approve the proposed project (Attachment 7).

<u>Environmental Review</u>: This project was determined to be categorically exempt from the California Environmental Quality Act (CEQA) pursuant to Section 15303 (New Construction or Conversion of Small Structures). This project is not pending an appeal of the environmental determination. The environmental exemption determination for this project was made on July 20, 2018, and the opportunity to appeal that determination ended August 3, 2018.

#### **BACKGROUND**

The 11.42-acre site of the proposed project is located at 7540 Trade Street in the IL-2-1 Zone of the Mira Mesa Community Plan (Attachment 1). The project site is designated Light Industrial in the Miramar Subarea of the Mira Mesa Community Plan (Attachment 2). The Light Industrial designation is intended for manufacturing, storage, warehousing, distribution and similar uses. The Miramar Subarea encourages a mix of light industrial and specialized commercial uses. The IL Zones are intended to permit a range of uses, including nonindustrial uses in some instances. Specifically, the IL-2-1 allows a mix of light industrial and office uses with limited commercial. The site was developed with industrial-office buildings in 1974 (Attachment 3). All the surrounding parcels are located in the IL-2-1 Zone and the existing uses are consistent with the Industrial designation of the community plan. The project site is designated Industrial Employment by the Land Use and Community Planning Element of the General Plan. The proposed project will promote

the policies of the General Plan in that Marijuana Production Facilities would create jobs and encourage commerce within the San Diego region.

Marijuana Production Facilities (MPFs) are restricted to forty City-wide, within light and heavy industrial zones. MPFs require compliance with San Diego Municipal Code (SDMC), Section 141.1004, which require a 1,000-foot separation, measured between property lines, from resource and population-based City parks, churches, child care centers, playgrounds, City libraries, minor-oriented facilities, residential care facilities, and schools. MPFs also require a minimum distance requirement of 100 feet from a residential zone. Security requirements include lighting, security cameras, alarms and a security guard. The security guard must be licensed by the State of California and be present on the premises during business hours. MPFs must also comply with SDMC Chapter 4, Article 2, Division 15 which provides guidelines for lawful operation.

#### DISCUSSION

#### **Project Description**

The project proposes a Conditional Use Permit pursuant to SDMC section 126.0303 to operate a MPF within an existing 5,548-square foot, two-story building, located at 7540 Trade Street, within a 123,045 square-foot complex, comprised of twenty-six buildings. The 11.42-acre site is located within the IL-2-1 Zone of the Mira Mesa Community Plan. The MPF operation would include administrative facilities, manufacturing, packaging and labeling, and distribution.

The MPF project proposes to utilize the existing space for a lobby, restrooms, administrative facilities, manufacturing areas, packaging and labeling, and distribution area. No exterior building alterations would occur. The proposed MPF is subject to specific operation requirements as set forth in SDMC Section 141.1004, including security requirements. The proposed improvements will require the Owner/Permittee to obtain a change of use/occupancy building permit consistent with all California Codes and Regulations in effect at the time of building permit, satisfactory to the Building Official. Public improvements would include the removal and replacement of the existing uplifted and damaged sidewalk with curb and gutter, and the reconstruction of the two existing driveways per current City Standards, satisfactory to the City Engineer. The facility is also subject to State of California statues and regulations.

#### Conclusion

City staff has reviewed the proposed project and all issues identified through the review process have been resolved in conformance with adopted City Council policies and regulations of the Land Development Code. The design of the proposed project complies with all development regulations of the IL-2-1 Zone and no deviations are required to approve the project. Staff has provided draft findings (Attachment 4) to support the proposed project and draft conditions of approval (Attachment 5). Staff is recommending the Hearing Officer approve the project as presented.

#### **ALTERNATIVES**

1. Approve Conditional Use Permit No. 2066146, with modifications.

2. Deny Conditional Use Permit No. 2066146, if the findings required to approve the project cannot be affirmed.

Respectfully submitted,

Cherlyn Cac

Development Project Manager

### Attachments:

- 1. Project Location Map
- 2. Community Plan Land Use Map
- 3. Aerial Photograph
- 4. Draft Resolution with Findings
- 5. Draft Permit with Conditions
- 6. Environmental Exemption
- 7. Community Planning Group Recommendation
- 8. Ownership Disclosure Statement
- 9. Project Plans

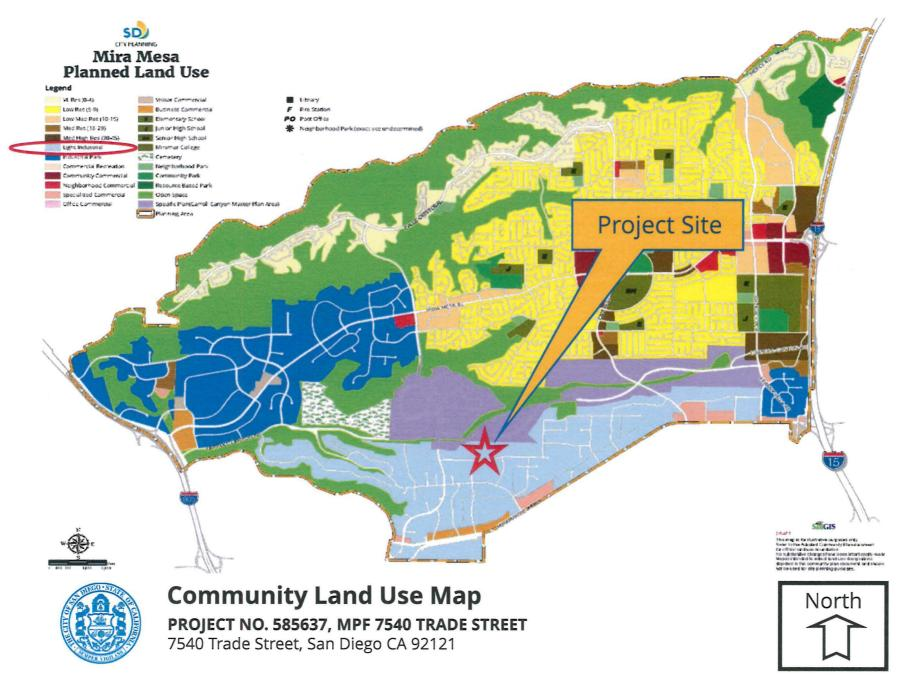




# **Project Location Map**

**PROJECT NO. 585637, MPF 7540 TRADE STREET** 7540 Trade Street, San Diego CA 92121










# **Aerial Photograph**

PROJECT NO. 585637, MPF 7540 TRADE STREET

7540 Trade Street, San Diego CA 92121



# HEARING OFFICER RESOLUTION NO. \_\_\_\_\_\_ CONDITIONAL USE PERMIT NO. 2066146 MPF 7540 TRADE STREET - PROJECT NO. 585637

WHEREAS, GERALD D. MEDINA and JESSICA MEDINA, Husband and Wife as Community

Property with Right of Survivorship, Owner, and SARMAD HALLAK, an Individual, Permittee, filed an application with the City of San Diego for a permit to operate a Marijuana Production Facility within an existing two-story, 5,548 square-foot building within a 123,045 square-foot industrial-commercial office complex, comprised of twenty-six buildings (as described in and by reference to the approved Exhibits "A" and corresponding conditions of approval for the associated Permit No. 2066146), on portions of a 11.42-acre site;

WHEREAS, the project site is located at 7540 Trade Street in the IL-2-1 Zone of the Mira Mesa Community Plan;

WHEREAS, the project site is legally described as Parcel 25, Parcel Map No. 9637, in the City of San Diego, County of San Diego, State of California, being a division of Parcel 1 of Parcel Map No. 2972, being a portion of Lot 7 of G-W Industrial Park Unit No. 2, in the County of San Diego, State of California, according to Map thereof No. 7674, filed in the Office of the County Recorder of San Diego County, June 26, 1973, more particularly described in Quitclaim Deed recorded October 24, 2008, as Document No. 2008-0556965, of Official Records of the San Diego County Recorder's Office;

WHEREAS, on July 20, 2018, the City of San Diego, as Lead Agency, through the Development Services Department, made and issued an Environmental Determination that the project is exempt from the California Environmental Quality Act (CEQA) (Public Resources Code Section 21000 et seq.) under CEQA Guideline Section 15303 (New Construction or Conversions of Small Structures) and there was no appeal of the Environmental Determination filed within the time period provided by San Diego Municipal Code Section 112.0520;

WHEREAS, on October 17, 2018, the Hearing Officer of the City of San Diego considered Conditional Use Permit No. 2066146 pursuant to the Land Development Code of the City of San Diego;

NOW, THEREFORE, BE IT RESOLVED by the Hearing Officer of the City of San Diego as follows:

That the Hearing Officer adopts the following written Findings, dated October 17, 2018.

#### A. CONDITIONAL USE PERMIT [SDMC Section 126.0305]

- 1. Findings for all Conditional Use Permits:
  - a. The proposed development will not adversely affect the applicable land use plan.

The proposed project requests a Conditional Use Permit to operate a Marijuana Production Facility (MPF) in an existing two-story, 5,548 square-foot building within an industrial-commercial office complex, comprised of twenty-six buildings. The proposed project is located at 7540 Trade Street on a 11.42-acre site in the IL-2-1 Zone of the Mira Mesa Community Plan.

The site is designated for Light Industrial uses in the Miramar Subarea of the Mira Mesa Community Plan. The Light Industrial designation is intended to accommodate manufacturing, storage, warehouse, distribution, and similar uses. The Miramar Subarea was foreseen in the community plan to be developed with a mix of light industrial and specialized commercial uses. All the surrounding parcels are located in the IL-2-1 Zone and the existing uses are consistent with the Industrial designation of the community plan. The IL-2-1 Zone allows a mix of light industrial and office uses with limited commercial. The project site is designated Industrial Employment by the Land Use and Community Planning Element of the General Plan. The proposed project will promote the policies of the General Plan in that Marijuana Production Facilities would create jobs and encourage commerce within the San Diego region. The proposed MPF, an industrial use, is a compatible use for this location with a Conditional Use Permit and is consistent with the community plan. Therefore, the proposed MPF will not adversely affect the applicable land use plan.

 The proposed development will not be detrimental to the public health, safety, and welfare.

The proposed MPF will be located at 7540 Trade Street in an existing two-story, 5,548 square-foot building within an industrial-commercial office complex, comprised of twenty-six buildings. The project proposes interior improvements including a lobby, restrooms, administrative facilities, manufacturing areas, packaging and labeling, and distribution area. The proposed improvements will require the Owner/Permittee to obtain a change of use/occupancy building permit consistent with all California Codes

and Regulations in effect at the time of building permit, satisfactory to the Building Official. Public improvements would include the removal and replacement of the existing uplifted and damaged sidewalk with curb and gutter, and the reconstruction of the two existing driveways per current City Standards, satisfactory to the City Engineer.

MPFs are restricted to forty City-wide, within light and heavy industrial zones. MPFs require compliance with San Diego Municipal Code (SDMC), Section 141.1004 (a), which require a 1,000-foot separation, measured between property lines from, resource and population-based City parks, churches, child care centers, playgrounds, City libraries, minor-oriented facilities, residential care facilities, and schools. MPFs also require a minimum distance requirement of 100 feet from a residential zone. The proposed MPF complies with the separation requirements between uses set forth in SDMC Section 141.1004 (a). The proposed MPF is subject to specific operational requirements as set forth in SDMC Section 141.1004, including security requirements, such as lighting, security cameras, alarms, and a security guard. The security guard must be licensed by the State of California and be present on the premises during business hours. MPFs must also comply with SDMC Chapter 4, Article 2, Division 15 which provides guidelines for lawful operation.

The proposed project will be required to comply with the development conditions as described in the Conditional Use Permit No. 2066146, which includes various conditions and referenced exhibits of approval relevant to achieving project compliance with applicable regulations of the SDMC. Such conditions are necessary to avoid adverse impacts to the health, safety and general welfare of persons residing or working in the surrounding area. The Project will comply with the development conditions in effect for the subject property as described in the permit, and other regulations and guidelines pertaining to the subject property per the SDMC. Prior to issuance of any construction permits for the proposed development, construction plans will be reviewed for compliance with all Building, Electrical, Mechanical, Plumbing and Fire Code requirements. The Conditional Use Permit No. 2066146 will be valid for five years and may be revoked if the Owner or Permittee violates the terms, conditions, lawful requirements, or provisions of the Permit. Therefore, the proposed development will not be detrimental to the public health, safety and welfare.

c. The proposed development will comply with the regulations of the Land Development Code including any allowable deviations pursuant to the Land Development Code.

The proposed MPF will be located at 7540 Trade Street in an existing two-story, 5,548 square-foot building within an industrial-commercial office complex, comprised of twenty-six buildings. The 11.42-acre site is located in the IL-2-1 Zone of the Mira Mesa Community Plan area. The site was developed in 1974. The project proposes interior improvements including a lobby, restrooms, administrative facilities, manufacturing areas, packaging and labeling, and distribution area.

MPFs are allowed in the IL-2-1 Zone with a Conditional Use Permit. The proposed use requires compliance with San Diego Municipal Code (SDMC), Section 141.1004 and

Chapter 4, Article 2, Division 15. Pursuant to SDMC Section 141.1004 (a), MPFs are subjected to separation requirements including a 1,000-foot separation from resource and population-based City parks, churches, child care centers, playgrounds, City libraries, minor-oriented facilities, residential care facilities, and schools. There is also a minimum distance requirement of 100 feet from a residential zone. The proposed MPF complies with the separation requirements between uses. The proposed MPF is subject to specific operational requirements for security, as referenced in Conditional Use Permit No. 2066146, in lighting, security cameras, alarms, and a security guard. The security guard must be licensed by the State of California and be present on the premises during business hours. MPFs must also comply with SDMC Chapter 4, Article 2, Division 15 which provides guidelines for lawful operation.

The proposed MPF is consistent with all land development regulations relevant for the site and the use. No deviations are required or requested to approve the Conditional Use Permit. Therefore, the proposed MPF will comply with the regulations of the Land Development Code.

#### d. The proposed use is appropriate at the proposed location.

The proposed project requests a Conditional Use Permit to operate a MPF in an existing two-story, 5,548 square-foot building within an industrial-commercial office complex, comprised of twenty-six buildings. The proposed project is located at 7540 Trade Street on a 11.42-acre site in the IL-2-1 Zone of the Mira Mesa Community Plan. The site is designated for Light Industrial uses in the Miramar Subarea of the Mira Mesa Community Plan. The Light Industrial designation is intended to accommodate manufacturing, storage, warehouse, distribution, and similar uses. The Miramar Subarea was foreseen in the community plan to be developed with a mix of light industrial and specialized commercial uses. All the surrounding parcels are located in the IL-2-1 Zone and the existing uses are consistent with the Industrial designation of the community plan. The IL-2-1 Zone allows a mix of light industrial and office uses with limited commercial. The project site is designated Industrial Employment by the Land Use and Community Planning Element of the General Plan. The proposed project will promote the policies of the General Plan in that Marijuana Production Facilities would create jobs and encourage commerce within the San Diego region. The proposed MPF, classified as industrial, is consistent with the community plan designation and zone.

The proposed MPF is consistent with all land development regulations relevant for the site and the use. No deviations are required or requested to approve the Conditional Use Permit. The proposed MPF is a compatible use for this location with a Conditional Use Permit. Therefore, the proposed MPF is an appropriate use at the proposed location.

The above findings are supported by the minutes, maps and exhibits, all of which are incorporated herein by this reference.

BE IT FURTHER RESOLVED that, based on the findings hereinbefore adopted by the Hearing Officer, Conditional Use Permit No. 2066146 is hereby GRANTED by the Hearing Officer to the referenced Owner/Permittee, in the form, exhibits, terms and conditions as set forth in Permit No. 2066146, a copy of which is attached hereto and made a part hereof.



RECORDING REQUESTED BY

CITY OF SAN DIEGO DEVELOPMENT SERVICES PERMIT INTAKE, MAIL STATION 501

WHEN RECORDED MAIL TO PROJECT MANAGEMENT PERMIT CLERK MAIL STATION 501

**INTERNAL ORDER NUMBER: 24007606** 

SPACE ABOVE THIS LINE FOR RECORDER'S USE

# CONDITIONAL USE PERMIT NO. 2066146 MPF 7540 TRADE STREET, PROJECT NO. 585637 HEARING OFFICER

This Conditional Use Permit No. 2066146 ("Permit") is granted by the Hearing Officer of the City of San Diego to Gerald D. Medina and Jessica Medina, Husband and Wife as Community Property with Right of Survivorship, and Sarmad Halak an Individual, Permittee, pursuant to San Diego Municipal Code [SDMC] section 126.0305. The 11.4 Acre site is located at 7540 Trade Street in the IL-2-1 Zone within the Mira Mesa Community Plan. The project site is legally described as: Parcel 25, Parcel Map No. 9637, in the City of San Diego, County of San Diego, State of California, being a division of Parcel 1 of Parcel Map No. 2972, being a portion of to 17 of G. Windustrial Park Unit No. 2, in the County of San Diego, State of California, according to Map thereof No. 7674, filed in the Office of the County Recorder of San Diego County, June 26, 1973, more particularly described in Quitclaim Deed recorded October 24, 2008, as Document No. 2008 0556965, of Official Records of the San Diego County Recorder's Office.

Subject to the terms and conditions set forth in this Permit, permission is granted to Owner and Permittee to operate a Marijuana Production Facility described and identified by size, dimension, quantity, type, and location on the approved exhibits [Exhibit "A"] dated October 17, 2018, on file in the Development Services Department.

#### The project shall include:

- a. Operation of a 5,548 square-foot Marijuana Production Facility in existing two-story building at 7540 Trade Street within a 123,045 square-foot industrial-commercial office complex, comprised of twenty-six buildings. The operation shall include requirements consistent with the State of California Statues and the California Departments of Consumer Affairs and Public Health regulations;
- b. The Marijuana Production Facility operations include a lobby, offices, restrooms, administrative facilities, manufacturing, packaging & labeling, and distribution of cannabis;
- c. Landscaping (planting, irrigation and landscape related improvements);

- d. Off-street parking; and
- e. Public and private accessory improvements determined by the Development Services Department to be consistent with the land use and development standards for this site in accordance with the adopted community plan, the California Environmental Quality Act [CEQA] and the CEQA Guidelines, the City Engineer's requirements, zoning regulations, conditions of this Permit, and any other applicable regulations of the SDMC.

#### **STANDARD REQUIREMENTS:**

- 1. This Permit must be utilized within thirty-six (36) months after the date on which all rights of appeal have expired. If this permit is not utilized in accordance with Chapter 12, Article 6, Division 1 of the SDMC within the 36-month period, this permit shall be void unless an Extension of Time has been granted. Any such Extension of Time must meet all SDMC requirements and applicable guidelines in effect at the time the extension is considered by the appropriate decision maker. This permit must be utilized by November 1, 2021.
- 2. This Permit and corresponding use of this site shall expire on November 1, 2023. The Owner/Permittee may request that the expiration date be extended in accordance with SDMC Section 141.1004(h).
- 3. No permit for the construction, occupancy, or operation of any facility or improvement described herein shall be granted, nor shall any activity authorized by this Permit be conducted on the premises until:
  - a. The Owner/Permittee signs and returns the Permit to the Development Services Department; and
  - The Permit is recorded in the Office of the San Diego County Recorder.
- 4. While this Permit is in effect, the subject property shall be used only for the purposes and under the terms and conditions set forth in this Permit unless otherwise authorized by the appropriate City decision maker.
- 5. This Permit is a covenant running with the subject property and all of the requirements and conditions of this Permit and related documents shall be binding upon the Owner/Permittee and any successor(s) in interest.
- 6. The continued use of this Permit shall be subject to the regulations of this and any other applicable governmental agency.
- 7. The Owner/Permittee shall secure all necessary construction permits. The Owner/Permittee is informed that to secure these permits, substantial building modifications and site improvements may be required to comply with applicable building, fire, mechanical, and plumbing codes, and State and Federal disability access laws.

- 8. Construction plans shall be in substantial conformity to Exhibit "A." Changes, modifications, or alterations to the construction plans are prohibited unless appropriate application(s) or amendment(s) to this Permit have been granted.
- 9. All of the conditions contained in this Permit have been considered and were determined necessary to make the findings required for approval of this Permit. The Permit holder is required to comply with each and every condition in order to maintain the entitlements that are granted by this Permit.

If any condition of this Permit, on a legal challenge by the Owner/Permittee of this Permit, is found or held by a court of competent jurisdiction to be invalid, unenforceable, or unreasonable, this Permit shall be void. However, in such an event, the Owner/Permittee shall have the right, by paying applicable processing fees, to bring a request for a new permit without the "invalid" conditions(s) back to the discretionary body which approved the Permit for a determination by that body as to whether all of the findings necessary for the issuance of the proposed permit can still be made in the absence of the "invalid" condition(s). Such hearing shall be a hearing de novo, and the discretionary body shall have the absolute right to approve, disapprove, or modify the proposed permit and the condition(s) contained therein.

The Owner/Permittee shall defend indemnify, and hold harmless the City, its agents, officers, and employees from any and all claims, actions, proceedings, damages, judgments, or costs, including attorney's fees, against the City of its agents, officers, or employees, relating to the issuance of this permit including, but not limited to, any action to attack, set aside, void, challenge, or annul this development approval and any environmental document or decision. The City will promptly notify Owner Permittee of any claim, action, or proceeding and, if the City should fail to cooperate fully in the defense, the Owner/Permittee shall not thereafter be responsible to defend, indemnify, and hold harmless the City or its agents, officers, and employees. The City may elect to conduct its own defense, participate in its own defense, or obtain independent legal counsel in defense of any claim related to this indemnification. In the event of such election, Owner/Permittee shall pay all of the costs related there of including without limitation reasonable attorney's fees and costs. In the event of a disagreement between the City and Owner/Permittee regarding litigation issues, the City shall have the authority to control the litigation and make litigation related decisions, including, but not limited to, settlement or other disposition of the matter. However, the Owner/Permittee shall not be required to pay or perform any settlement unless such settlement is approved by Owner/Permittee.

#### **BUILDING OFFICIAL REQUIREMENTS:**

11. Prior to the commencement of operations granted by this Permit, the Owner/Permittee shall obtain a change of use/occupancy building permit consistent with all California Codes and Regulations in effect at the time of building permit, satisfactory to the Building Official.

#### **PLANNING/DESIGN REQUIREMENTS:**

- 12. All automobile, motorcycle, and bicycle parking spaces must be constructed and provided in accordance with the requirements of the SDMC. All on-site parking stalls and aisle widths shall be in compliance with requirements of the City's Land Development Code and shall not be converted and/or utilized for any other purpose, unless otherwise authorized in writing by the appropriate City decision maker in accordance with the SDMC.
- 13. The Owner/Permittee shall provide and maintain 10 feet by 10 feet visibility triangle area on both sides of each driveway, measured along the property line on Trade Street. No obstacles higher than 36 inches shall be located within this area (e.g. walls, columns signs, and landscape).
- 14. All operations, including all equipment and storage shall be conducted indoors within a secured structure. Greenhouses are prohibited.
- 15. Lighting shall be provided to illuminate the immediate surrounding area of the facility, including parking lots and adjoining sidewalks. Lighting shall be hooded or or ented so as to deflect light away from adjacent properties.
- 16. Security shall include operable cameras, alarms, and a security guard. The security guard shall be licensed by the State of California and be present on the premises during business hours. The security guard shall only be engaged in activities related to providing security for the facility, except on an incidental basis.
- 17. The name and emergency contact phone number of an operator or manager shall be posted outside the marijuana production facility in a location visible to the public from the public right-of-way in character size at least two inches in height. The permittee shall provide this contact information to the San Diego Police Department. The operator or manager shall also be available 24 hours a day to address public nuisance complaints and interact with local, state, and federal law enforcement authorities.
- 18. Other than the contact progration, a marijuana production facility shall limit signage on the exterior of the property visible from the public right-of-way to the address.
- 19. The Marijuana Production facility must comply with Chapter 4, Article 2, Division 15 of the San Diego Municipal Code, including obtaining a Marijuana Production Facility Permit, and Background Checks and Reporting Convictions.
- 20. The retail sale of marijuana and marijuana products shall only be conducted by a marijuana outlet in accordance with Section 141.0504. A marijuana production facility is prohibited from providing marijuana and marijuana products to any person other than another marijuana production facility, a testing lab, or a marijuana outlet.
- 21. The Marijuana Production Facility, adjacent public sidewalks, and areas under the control of the Owner/Permittee shall be maintained free of litter and graffiti at all times.

- 22. The Owner/Permittee shall provide daily removal of trash, litter, and debris. Graffiti shall be removed from the premises within 24 hours.
- 23. The Owner/Permittee shall provide an odor absorbing ventilation and exhaust system capable of minimizing excessive or offensive odors emanating outside of the permitted facility, to the satisfaction of the Development Services Department.

#### **LANDSCAPING - BRUSH MANAGEMENT REQUIREMENTS:**

- 24. The Owner/Permittee shall implement the following requirements in accordance with the Brush Management Program shown on Exhibit "A" on file in the Development Services Department.
- 25. The Brush Management Program shall be based on a standard Zone One of 35-feet in width and a Zone Two of 65-feet in width, extending out from the structure towards the native/naturalized vegetation, consistent with SDMC §142.0412. Zone One shall range from 30-feet to 56-feet in width with a corresponding Zone Two of 40-feet to 50-feet in width, exercising Zone Two reduction options under SDMC §142.0412(f).
- 26. Prior to issuance of any construction permits, a complete set of Brush Management Construction Documents shall be submitted for approval to the Development Services Department and the Fire Marshall. The construction documents shall be in substantial conformance with Exhibit "A" and shall comply with the Uniform Fire Code, M.C. 55.0101; the Land Development Manual, Landscape Standards; and the Land Development Code, Landscape Regulations Section 142.0412 (Ordinance 19413).
- 27. Within Zone One, combustible accessory structures, including, but not limited to decks, trellises, gazebos, et cetera, shall not be permitted while non-combustible accessory structures may be approved within the designated Zone One area, subject to Fire Marshall and Development Services Department approval.
- 28. Prior to final inspection, the approved Brush Management Program shall be implemented. The Brush Management Program shall be maintained at all times in accordance with the City of San Diego's Land Development Manual, Landscape Standards.
- 29. The Owner/Permittee shall be responsible for the maintenance of all landscape improvements shown on the approved plan, including in the right-of-way, unless long-term maintenance of said landscaping will be the responsibility of a Landscape Maintenance District or other approved entity. All required landscape shall be maintained consistent with the Landscape Standards in a disease, weed, and litter free condition at all times. Severe pruning or "topping" of trees is not permitted.
- 30. If any required landscape, including existing or new plantings, hardscape, landscape features, indicated on the approved construction document plans is damaged or removed during demolition or construction, the Owner/Permittee shall repair and/or replace in kind and equivalent size per the approved documents to the satisfaction of the Development Services Department within 30 days of damage or Certificate of Occupancy.

#### **ENGINEERING REQUIREMENTS:**

- 31. Prior to the issuance of any construction permit, the Owner/Permittee shall assure by permit and bond the relocation of the removal and replacement of the existing uplifted and damaged sidewalk, curb & gutter, per current City Standards, adjacent to the site on Trade Street, satisfactory to the City Engineer.
- 32. Prior to the issuance of any construction permit, the Owner/Permittee shall assure, by permit and bond, the reconstruction of the two existing driveways (30-foot wide) per current City Standards, adjacent to the site on Trade Street, satisfactory to the City Engineer.
- 33. Prior to the issuance of any construction permit, the Owner/Permittee shall obtain an Encroachment Maintenance Removal Agreement, from the City Engineer, for the one (1) curb outlet (D-25), landscape & irrigation, and backflow preventer in the Trade Street Right-of-Way.
- 34. Prior to the issuance of any construction permit, the Owner/Permittee shall obtain an Encroachment Maintenance Removal Agreement from the City Engineer, for private surface improvements in the existing City Water Easement as shown in the approved Exhibit A'.
- 35. Prior to the issuance of any construction permit, the Owner/Permittee shall incorporate Construction and Permanent Storm Water Best Management Practices necessary to comply with current City of San Diego Storm Water Standards Manual and with Chapter 14, Article 2, Division 1 (Grading Regulations) of the SDMC, into the construction plans or specifications, satisfactory to the City Engineer.
- 36. Prior to the issuance of any construction permit, the Owner/Permittee shall submit a Water Pollution Control Plan (WPCP). The WPCP shall be prepared in accordance with the guidelines in Part 2 Construction BMP Standards Chapter 4 of the City's Storm Water Standards.

### INFORMATION ONLY:

- The issuance of this discretionary permit alone does not allow the immediate commencement or continued operation of the proposed use on site. Any operation allowed by this discretionary permit may only begin or recommence after all conditions listed on this permit are fully completed and all equired ministerial permits have been issued and received final inspection.
- Any party on whom fees, dedications, reservations, or other exactions have been imposed as
  conditions of approval of this Permit, may protest the imposition within ninety days of the
  approval of this development permit by filing a written protest with the City Clerk pursuant to
  California Government Code-section 66020.
- This development may be subject to impact fees at the time of construction permit issuance.
- Cannabis businesses that operate or provide services within the City of San Diego are liable for a monthly gross receipts tax. As referenced in San Diego Municipal Code Section 34.0103 (b),

### **ATTACHMENT 5**

taxable activities include but are not limited to, transporting, manufacturing, cultivating, packaging, or retail sales of cannabis and any ancillary products in the City. For additional information, contact the Office of the City Treasurer at 619-615-1580.

APPROVED by the Hearing Officer of the City of San Diego on October 17, 2018 and Resolution Number HO-XXXX.



#### **ATTACHMENT 5**

Permit Type/PTS Approval No.: Conditional Use Permit No. 2066146

Date of Approval: October 17, 2018

AI	JT	ТН	FI	V	TI(	CA	17	E	)	B١	/ T	H	ΙF	C	IT	Υ	(	)F	S	A	N	Γ	DIE	-(-	iO	) [	F	VF	1	O	P١	ΛI	= N	JT	<	FF	٤٧	110	F	5	D	F	PA	٩F	T	M	FI	V	Т

Cherlyn Cac
Development Project Manager

NOTE: Notary acknowledgment must be attached per Civil Code section 1189 et seq.

**The undersigned Owner/Permittee**, by execution hereof, agrees to each and every condition of this Permit and promises to perform each and every obligation of Owner/Permittee hereunder.

GERALD D. MEDINA AND JESSICA MEDINA, Husband and Wife as Community Property with Right of Survivorship

Owner

Name:
Title:

Name:

Name:
Title:

SARMAD HALLAK,

Permittee

By \_\_\_\_\_\_ Name: Title:

**NOTE: Notary acknowledgments** 

must be attached per Civil Code section 1189 et seq.



	NOTICE	OF EXEMPTION								
(Check one or both	Recorder/County Clerk P.O. Box 1750, MS A-33 1600 Pacific Hwy, Room 260 San Diego, CA 92101-2400  Office of Planning and Research 1400 Tenth Street, Room 121 Sacramento, CA 95814	FROM:	City of San Diego Development Services Department 1222 First Avenue, MS 501 San Diego, CA 92101							
Project Name	: MPF 7540 Trade Street	1	<b>Project No.:</b> 585637							
Project Locat	ion-Specific: The project is located at 7	'540 Trade Street,	San Diego, CA 92121.							
Project Locat	ion-City/County: San Diego/San Diego	D								
Marijuana Pro Trade Street. T extraction, dis licensed outlet Lands, FAA Pat 1, and Airport	<b>Description of nature and purpose of the Project:</b> The project proposes a Conditional Use Permit (CUP) for a Marijuana Production Facility (MPF) to operate within an existing 5,548 square-foot building located at 7540 Trade Street. The 11.42-acre site is in the Mira Mesa Community Plan area. Project operations would include the extraction, distillation, production and packaging, and distribution of cannabis products to State of California licensed outlets. The site is designated Light Industrial and is zoned IL-2-1. Overlays include: Prime Industrial Lands, FAA Part 77 Noticing Area for MCAS Miramar (485'), Airport Influence Area for MCAS Miramar Review Area 1, and Airport Land Use Compatibility Overlay Zone for MCAS Miramar.									
Name of Publ	lic Agency Approving Project: City of	San Diego								
Name of Pers	on or Agency Carrying Out Project:	Sarmad Hallak 1621 Vista Vered El Cajon, CA 920 619-873-8500								
( ) Ministe ( ) Declar ( ) Emerg	s: (CHECK ONE) erial (Sec. 21080(b)(1); 15268); ed Emergency (Sec. 21080(b)(3); 15269 ency Project (Sec. 21080(b)( 4); 15269 ( erical Exemption: CEQA Section 15303 (	b)(c))	n or Conversion of Small Structures)							

**Reasons why project is exempt:** The City of San Diego conducted an environmental review that determined the project would not have the potential for causing a significant effect on the environment. The project, as described above, meets the criteria set forth in CEQA Section 15303 (c) which allows for the conversion of existing small structures from one use to another where only minor modifications are made in the exterior of the structure. In urbanized areas, the exemption also applies to up to four such commercial buildings not exceeding 10,000 square feet in floor area on sites zoned for such use if not involving the use of significant amounts of hazardous substances where all necessary public services and facilities are available and the surrounding area is not environmentally sensitive. The exceptions listed in CEQA Section 15300.2 would not apply.

**Lead Agency Contact Person:** Anna L. McPherson AICP **Telephone:** (619) 446-5276

## **ATTACHMENT 6**

If filed by applicant:		
1. Attach certified document of exemption finding	7.	
2. Has a notice of exemption been filed by the pub	blic agency approving t	he project? ( ) Yes ( ) No
It is hereby certified that the City of San Diego has de	termined the above ac	tivity to be exempt from CEQA
(mah. More		July 23, 2018
	/Program Manager	
Signature/Title		Date
Check One:		
(X) Signed By Lead Agency	Date Received	for Filing with County Clerk or OPR:
( ) Signed by Applicant		

1.	Robert Mixon	6.	Jeff Stevens	11.	Julia Schriber	16.	Bari Vaz
2.	Craig Radke	7.	Ted Brengel	12.	Wayne Cox	17.	Albert Lee
3.	Bruce Brown	8.	Marv Miles	13.	Tom Derr	18.	Chris Morrow
4.	Joe Punsalan	9.	Jon Labaw	14.	Craig Jackson	19.	Justin Mandelbaum
5.	Kent Lee	10.	Ralph Carolin	15.	Michael Linton	20.	

(HIGHLIGHTED INDICATES ATTENDANCE)

#### **Mira Mesa Community Planning Group Minutes**

Date/Time: Monday, August 20, 2018, 7:00pm

Location: Mira Mesa Public Library, 8405 New Salem Street, San Diego CA 92126

#### Call to Order/Confirm quorum:

- 1. Non-Agenda Public Comments: None.
- 2. Modifications to the Agenda.
  - 1. City Council report by Luis Pallera moved to first on the agenda.
- 3. Adopt Previous Meeting Minutes (Action). Approved unanimously.
- 4. Report of the Chair
  - 1. All staff reports have been received for MPF's
  - 2. Community plan update 3 year process
    - 1. Existing conditions report Please take a look
  - 3. 3 Roots project
    - 1. Looked at low income housing portion of the project
      - Due to financial constraints, it was not possible to spread out the low income housing site areas
    - 2. Will be asking for approval in October
  - 4. Mira Mesa marketplace signs approved
  - 5. No environmental review required for any MPF
- Old Business
  - 1. Mira Mesa Community Plan Update Alex Frost
    - 1. Community workshop on Oct 11
    - 2. Please see the website for documents and the presentation that was shown Planmiramesa.org
  - 2. Mesa Rim Climbing Center/Project No. 607546 Glenn Linthicum (Action)
    - 1. Built in 2009 Existing use was 80% gym, 20% office use;
    - 2. Action: Jon Labaw/Chris Morrow; Approved 13-0-0
  - 3. 4930 Directors Place Substantial Conformance Review Michael Asaro (Action)
    - 1. HCP Life Science Public traded REIT Life Science focus

- 2. 600,000 Sorrento Mesa SF
- 3. 5 story building uses all FAR
- 4. Ratio of Lab to Office space? Generally speaking 50/50
- 5. City response to SCR?
  - 1. Landscaping/Storm Water/Brush Management
- 6. Concern from Flightpath?
  - 1. Compatible with 1996 plan (APZ 2)
- 7. Action: Ted Brengel/Craig Jackson; Approved 13-0-0
- 4. MPF Subcommittee Report Craig Jackson
  - 1. None adequately addressed impacts to community
- 5. MPF 585533 7542 Trade Street (Action) Jessica McElfresh
  - 1. Manufacturing/Distribution
  - 2. Closed loop system/carbon dioxide
  - 3. 7350 SF, Existing Building
  - 4. Improve driveway and update parking to current code
  - 5. Comments
    - 1. Is the site operational currently?
      - 1. Not for over a month
    - 2. Any studies done on volatility/safety issues?
      - 1. Yes, can provide as requested
    - 3. Can you have multiple licenses for uses?
      - 1. Yes
    - 4. Is same air filtration system going to be in place?
      - 1. Yes, same method, but needs to be fixed
    - 5. Ted Brengel/Chris Morrow Note odors have been reports, condition that odor control be improved. Acceptable subject to odor mitigation control. (As reported by adjacent businesses) 13-0-0 Approved.
- 6. MPF 585617 9212 Mira Este Ct (Action) Gina Austin
  - 1. This is an existing location for medical manufacturing/distribution
  - 2. Adding Production to use type
  - 3. 15,950 SF
  - 4. Seeking CUP approval
  - 5. Will use butane
  - 6. Craig Jackson Unacceptable due to inadequate information
    - Action: Ted Brengel/Chris Morrow move to approve provided that more information is given on butane safety(12-1-0) (Craig Jackson voted against) Approved
- 7. MPF 585651 7755 Arjons Drive (Action) Marty Reed
  - 1. Manufacturing
  - 2. Action: Motion to approve Jon Labaw/Chris Morrow 12-0-0 Approved
- 8. MPF 585503 7745 Arjons Drive (Action) Gina Austin
  - 1. Cultivation/Distribution
  - 2. 12,393 SF
  - 3. No volatile solids
  - 4. Action: Jon Labaw/Bari Vaz (13-0-0) Approved
- 9. MPF 585486 7740 Formula Place (Action) Joe Esposito
  - 1. Use: Bakery
  - 2. Action: Jon Labaw/Craig Jackson; 12-0-0 Approved

- 10. MPF 585583 7830 Trade Street (Action) Joe Esposito
  - 1. Use: Bakery
  - 2. Minor site improvements (screening)
  - 3. Action: Craig Jackson/Jon Labaw; 12-0-0 Approved
- 11. MPF 585509 5752 Oberlin Drive Suite #111 (Action) Bert Telles
  - 1. CUP permit
  - 2. 964 SF
  - 3. Use: Laboratory
  - 4. Negative pressure design HVAC system
  - 5. Acceptable with a condition that a minor oriented business is not within the 1000' radius. 5627 Oberlin. Action: Jon Labaw/Craig Radke; 12-0-0 Approved
- 12. MPF 585637 7540 Trade Street (Action) Jessica McElfresh
  - 1. Non volatile manufacturing/distribution
  - 2. 5,557 SF
  - 3. Not operating currently
  - 4. Action: Craig Jackson/Justin Mandelbaum; Motion to approve 13-0-0.
- 13. MPF 585402 9938 Mesa Rim Road (Action) Kent Costi
  - 1. Use: Cultivation/Manufacturing
  - 2. 14,000 SF
  - 3. Ethanol Drying system
  - 4. Action: Ted Brengel/Jon Labaw; 12-0-0 Approved
- 14. MPF 585902 7720 Kenamar Court (Action) Jessica McElfresh
  - 1. Distribution/Cultivation/Manufacturing
  - 2. 60,431 SF
  - 3. Minor site improvements
  - 4. Action: Craig Jackson Move to defer to next month because of the inadequacy of information provided.
- 6. New Business none
- 7. Elected Officials/Government Agencies no reports
- 8. Announcements: None.
- 9. Reports: None.
- 10. Adjourn 9:30 PM.



City of San Diego Development Services 1222 First Ave., MS 302 San Diego, CA 92101 (619) 446-5000

# Ownership Disclosure Statement

FORM

**DS-318** 

October 2017

Approval Turn Charles and	to how for hims of	approval(s) requested: \(\sigma\) Neighborhoo	d Uso Permit	Coastal Developm	ent Permit
<ul> <li>Neighborhood Development I</li> </ul>	Permit 🗆 Site De	evelopment Permit	ment Permit	Conditional Use P	ermit 3 Variance
		***************************************			86637
1		nufacturing/Distribution	Project No	j. Pur city ose omy	The state of
Project Address: 7540 Trade Stre	ec San Diego, 9212	: I			***************************************
Specify Form of Ownership!	and Canava Inlea		***************************************		
Specify Form of Ownership/Le	•	al – What State?Corpora	te Identificatio	n No.	
☑ Partnership ☑ Individual	ty or an acrier				
By signing the Ownership Discle with the City of San Diego on towner(s), applicant(s), and other individual, firm, co-partnership, with a financial interest In the a individuals owning more than 1 officers. (A separate page may be a signature is required of at least notifying the Project Manager ownership are to be given to the accurate and current ownership	the subject proper financially Interjoint venture, as application. If the O% of the shares be attached if necessrong the part one of the part any changes in e Project Manage	the owner(s) acknowledge that an apperty with the Intent to record an encurested persons of the above reference is sociation, social club, fraternal organize applicant includes a corporation or its. If a publicly-owned corporation, includes an encure its an encure it and its and its analysis of the nonprofit organization or as the property owners. Attach additional pages ownership during the time the application of the least thirty days prior to any publicly result in a delay in the hearing process.	imbrance againg property. A cation, corpora cartnership, in ude the name irganization or ustee or beneges if needed. Cation is being ic hearing on	nst the property. If financially intereste ation, estate, trust, reclude the names, till, stitles, and addres a trust, list the name afficiary of the nonfore. The application processed or consideration of the consideration of the processed or consideration.	Please list below the d party includes any eceiver or syndicate tles, addresses of all sees of the corporate les and addresses of profit organization. It is responsible for sidered. Changes in
Property Owner					***************************************
Name of Individual: Medina Gera		ly Trust	3 Owner	☐ Tenant/Lessee	☐ Successor Agency
Street Address: 3860 Riviera Drive	#401		···········	······································	
City: San Diego				State: CA	Zip: 92109
Phone No.: 858-257-0200		Fax No.:	A Email: ger	y@platnetinc.com	***************************************
Signature:	When	LASSICATION	ADate:	1113117	
Additional pages Attached:	☐ Yes	No	7		
Applicant	40+144-244-444-444-444-444-444-444-444-444-			***************************************	***************************************
Name of Individual: Sarmad Halla	k		Owner	☐ Tenant/Lessee	☐ Successor Agency
Street Address: 1621 Vista Vereda			***************************************	***************************************	***************************************
City: El Cajon	***************************************		***************************************	State: CA	Zip: 92019
Phone No.: 619-873-8500		Fax No.:	Email: hall	ak823@gmail.com	
Signature:	TYMIK		Date:	11/13/17	
Additional pages Attached:	☐ Yes	a No			***************************************
Other Financially Interested Pe	rsons:		***************************************		
Name of Individual:	***************************************		Owner	☐ Tenant/Lessee	☐ Successor Agency
Street Address:					
				State:	Zip:
Phone No.:		Fax No.:	Email:	***************************************	
Signature:					
Additional pages Attached:	☐ Yes	□No			



# **Conditional Use Permit Marijuana Production Facility**

# 7540 Trade Street San Diego, CA 92121



General Notes	Governing Building Codes	Project Ir	nformation	Scope of Work	Sheet I	ndex
I am the designer/owner in responsible charge of this tenant	All construction, including material and workmanship shall conform to the following Collifornia Building Codes:	Project Address:	7540 Trade Street San Diego, CA 92121	Convert existing single-story with mezzanine floor, 5,548 SF     Manufacturing Warehouse into new 5,548 SF Marijuana	Sheet Name	Revision Issue Date # Issue Date
improvement. I have inspected the site/premises and determined that existing conditions are in full compliance with current site accessibility requirements to the extent required by law.  Print name: Kent Coston  Signature:  2. If the city building inspection determines non-compliance with any acessibility provisions, a complete detailed reused plans clearly showing all existing non-complying conditions and the proposed modifications to meet current accessibility requirements (including site plan, floor plans, details, and etc.) will be submitted to the department for review and approval.  3. Provide building address numbers, visible and legible from the street or road fronting the property per FHPS Policy P-00-6 (UFC 901.4.4).  4. Existing Gate to remain open during business hours.  5. This project proposes no soil disturbance and no development improvements outside the existing building footprint for this Discretionary Review and therefore does not require any permanent storm water Best Management Practices.  6. The Marijuana Production Facility will implement an odor suppression system to address potential odor impacts. This will include Carbon Filters on all exhaust and return Duct.	conform to the following California Building Codes:  a. 2016 California Building Code (Title 24 Part 2) b. 2016 California Residential Code (Title 24 Part 3.5) c. 2016 California Electrical Code (Title 24 Part 3.9) d. 2016 California Bernamical Code (Title 24 Part 4.9) e. 2016 California Plumbing Code (Title 24 Part 5.9) f. 2016 California Energy Code (Title 24 Part 6.9) g. 2016 California Fire Code (Title 24 Part 9.9) h. 2016 California Building Energy Efficiency Standards  2. Wherever code or California Building Code (CBC) is referred in the following general notes or other note sections, it shall imply the CBC code with governing agency amendments.	CA, being a division of Parce portion of Lot 7 of G-W Indus San Diego, State of Californi	343-061-25-00  7, in the City of San Diego, State of all 1 of Parcel Map #2972 being a strial Park Unit No. 2, the Country of a, according to Map thereof #7674, ty Recorder of San Diego County, June  1974  IL-2-1  PID #5, Date: 1979  Airport Influence Area(AIA) Fire Brush Zones 300' Buffer Fire Hazard Severity Zone Prime Industrial Land Residential Tandem Parking FAA Part 77 Noticing Area Airport Influence Area-Review Area 1 MCAS Miramar 500' to 505'- site elevation 370'	Production Facility.  2. Enlarge existing restrooms & relocate existing plumbing fixtures to comply with CBC Accessibility Codes. New shower room.  3. No new floor area proposed.  4. No proposed exterior modifications to existing building.	Architectural  A0.0 Cover Sheet  A0.1 Stormwater Checklist  A0.2 Allowable Area Analysis  A1.0 Transit Map  A1.1 Site Plan  A1.2 Enlarged Site Plan  A1.3 Parking Plan  A1.4 Brush Management Plan  A1.5 Brush Management Notes  A1.6 Site Details  A2.0 Accessibility Plans  A3.0 Existing Floor Plans  A3.1 Proposed First Floor Plan  A3.2 Proposed Second Floor Plan  A3.3 Operation Plan  A4.0 Existing Exterior Elevations  A5.0 Enlarged Floor Plans	12/01/2017 12/01/2017 03/13/18 01/22/18 12/01/2017 03/27/18 03/29/18 03/29/18 05/17/18 01/22/18 12/01/2017 12/01/2017 12/01/2017 12/01/2017 12/01/2017 12/01/2017 12/01/2017
7. The exhaust carbon scrubber to address any release of odors from operations and the project's HVAC system shall be designed in manner with positive and negative air flow consistent industry standards and the California Building Code.	Vicinity Map	Environmentally Sensitive Lands:     Sensitive Biologic     Resources:     Steep Hillsides:     Coastal Beaches:     Sensitive Coastal Bluffs:	No No No No	Project Directory	COSTON ARCHITEC INCORPO	TS RATED WEED ARCHITE
Per the City of San Diego Street Design Manual, minimum parkway width configuration shall be 10 feet.	awd	100-Year Floodplain: Historic District:	No No	Owner: Gerald & Jessica Medina	4	C-2987 08/2019
	Mira Mesa C	Designated Historic:  Geologic Hazard Categories:	No 53	3860 Riviera Drive, #401 San Diego, CA 92019 Contact:	Conditional U	
	The Hard and Salar	Earthquake Fault Buffer:  Existing Occupancy:  Proposed Occupancy:	No F-1, B F-1, B	Applicant: Sarmad Hallak	Marijuana Produ 7540 Trad	uction Facility e Street
	Miramar Rd Miramar Rd	Existing Use: Proposed Use: Construction Type:	Manufacturing Marijuana Production Facility VB	1621 Vista Vereda El Cajon, CA 92019 Contact: Sarmad Hallak 619-873-8500	San Diego,	
	7540 Trade St.	Site Area:	497,646 SF (11.42 Acres)	Aughiteat	DATE	Revision Schedule
	Wilama	Total Contract				
	Milania	Site FAR:	0.25	Architect: Coston Architects Incorporated	12/01/2017	
	Nobel Dr 188		120 (27 )		12/01/2017 DRAWN CR	

3,842 SF / 497,646 SF = 0.01

7% 34,130 SF / 497,646 SF = 0.07 THESE DRAWINGS AND THE IDEAS REPRESENTED HEREIN ARE THE PROPERTY OF COSTON ARCHITECTS INCORPORATED. ANY USE OF OR DUPLICATION IS PROHIBITED WITHOUT THE EXPRESS WRITTEN PERMISSION OF COSTON ARCHITECTS INCORPORATED. NOTIFY COSTON ARCHITECTS INCORPORATED IMMEDIATELY OF ANY DISCREPANCY IN DIMENSIONAL, WRITTEN, OR GRAPHIC INFORMATION CONTAINED IN THESE DRAWINGS.

5/21/2018 10:50:48 AM

BIM 360://1738-7540 Trade SL CUP/1738-7540 Trade SL

# City of San Diego Development Services 1222 First Ave., MS-302 Sar Dego, CA 92(1) (619: 446-5002) Applicability Checklist Applicability Checklist Applicability Checklist October 2016

FORM

Project Acdress: 7540 Trade St., San Diego CA 92121

Project Number (for City Use Only):

SECTION 1. Construction Storm Water BMP Requirements:

All construction sites are required to implement construct on BMPs in accordance with the performance standards in the Storm Water Standards Manual. Some sites are additionally required to obtain coverage uncer the State Construction General Fermit (CGP), which is administered by the State Water Resources Contro Soard.

# For all projects complete PART A: If project is required to submit a SWPPP or WPCP, continue to PART B.

#### PART A: Determine Construction Phase Storm Water Requirements.

. Is the project subject to California's statewide General NPDE5 permit for Storm Water Discharges Associated with Construction Activities, also known as the State Construction General Permit (CGP)\* (Typically projects with land disturbance greater than or equal to 1 acre.)

#### Yes: SWPPP required, skip questions 2-4 X No: next question

. Does the project propose construction or demolition activity, including but not limited to, cleaning, grading, grubbing, excavation, or any other activity resulting in ground disturbance and contact with storm water runoff?

#### Yes; WPCP required, skip 3-4

No; next question

Does the project propose routine maintenance to maintain original line and grade, hydraulic capacity, or original purpose of the facility? (Projects such as pipeline/utility replacement)

### Yes; WPCP required, skip 4

No: next guestion . Does the project only include the following Permit types listed below:

- Electrical Permit, Fire Alarm Permit, Fire Sprinkler Permit, Plumbing Permit, Sign Permit, Mechanica Permit, Sign Permit, Sign Permit, Mechanica Permit, Sign Permit, Sign Permit, Mechanica Permit, Sign Permit, Mechanica Permit, Sign Permit, Mechanica Permit, Sign Permit, Sign Permit, Mechanica Permit, Sign Permit, S
- Individual Right of Way Permits that exclusively include only ONE of the following activities: water service, sewer lateral, or utility service.
- Right of Way Permits with a project footprint less than 150 linear feet that exclusively include only ONE of the following activities; curb rarrp, sidewalk and driveway apron replacement, pot holing, curb and gutter replacement, and retaining wall encroachments.

Yes: no document required

Check one of the boxes below, and continue to PART B:

If you checked "Yes" for question 1, a SWPPP is REQUIRED. Continue to PART B

If you checked "No" for question 1, and checked "Yes" for question 2 or 3, a WPCP is REQUIRED. If the project proposes less than 5,000 square feet of ground disturbance AND has less than a 5"-oot elevation charge over the entire project area, a Mirror WPCP may be required instead. Continue to PART B.

If you checked "No" for all questions 1-3, and checked "Yes" for question 4 PART B does not apply and no document is required. Continue to Section 2.

northe City's construction RMP requirements as well as CGP requirements can be found at

6 C tys construction BMP requirements as one on an arrangement of the Transferrent pattern editions of the Construction of

Page 2 of 4 City of San Diego • Development Services • Storm Water Requirements Applicability Checklist

This prioritization must be completed within this form, noted on the plans, and included in the SWPPP or WPCP. The city reserves the right to adjust the priority of projects both before and after construction. Construction projects are assigned an inspection frequency based on if the project has a "high threat to water quality." The City has aligned the local definition of high threat to water quality to the risk determination approach of the State Construction General Permit (CGP). The CGP determines risk level based on project specific serior definent risk and receiving water risk. Additional inspection is required for projects within the Areas of Special Biological Significance (ASBS) watershed. NOTE: The construction priority does NOT change construction BMP requirements that apply to projects; rather, it determines the frequency of inspections that will be conducted by city staff.

Complete PART B and continued to Section	12	
--	----	--

0	a. Projects located in the ASBS watershed
6-32-32	

ASBS

High Priority a. Projects 1 acre or more determined to be Risk Level 2 or Risk Level 3 per the Construction General Permit and not located in the ASBS watershed.

b. Projects 1 acre or more determined to be LUP Type 2 or LUP Type 3 per the Construction General Permit and not located in the ASBS watershed.

#### 

a. Projects 1 acre or more but not subject to an ASBS or high priority designation.

b. Projects determined to be Risk Level 1 or LUP Type 1 per the Construction General Permit and not located in the ASBS watershed

a. Projects requiring a Water Pollution Control Plan but not subject to ASBS, high, or medium priority designation.

#### SECTION 2. Permanent Storm Water BMP Requirements.

Additional information for determining the requirements is found in the Storm Water Standards Manual.

PART C: Determine if Not Subject to Permanent Storm Water Requirements.

Projects that are considered maintenance, or otherwise not categorized as "new development projects" or "redevelopment projects" according to the Storm Water Standards Manual are not subject to Permanent Storm Water SMPs.

If "yes" is checked for any number in Part C, proceed to Part F and check "Not Subject to Perma-nent Storm Water BMP Requirements".

If "no" is checked for all of the numbers in Part C continue to Part D.

Does the project only include interior remodels and/or is the project entirely within an existing enclosed structure and does not have the potential to contact storm water? Yes No Does the project only include the construction of overhead or underground utilities without creating new impervious surfaces? Yes No

Does the project fall under routine maintenance? Examples include, but are not limited to: roof or exterior structure surface replacement, resurfacing or reconfiguring surface parking lots or existing roadways without expanding the impervious footprint, and routine replacement of damaged pavement (grinding, overlay, and posthole repair). Yes No

Clear Page 2

#### City of San Diego • Development Services • Storm Water Requirements Applicability Checklist Page 3 of 4

#### PART D: PDP Exempt Requirements.

PDP Exempt projects are required to implement site design and source control BMPs.

If "yes" was checked for any questions in Part D, continue to Part F and check the box labeled "PDP Exempt."

If "no" was checked for all questions in Part D, continue to Part E.

- 1. Does the project ONLY include new or retrofit sidewalks, bicycle lanes, or trails that:
- Are designed and constructed to direct storm water runoff to adjacent vegetated areas, or other non-erodible permeable areas? Or;
- Are designed and constructed to be hydraulically disconnected from payed streets and roads? Or:
- Are designed and constructed with permeable pavements or surfaces in accordance with the Green Streets guidance in the City's Storm Water Standards manual?

☐ Yes; PDP exempt requirements apply ☐ No; next question

Does the project ONLY include retrofitting or redeveloping existing paved alleys, streets or roads designed and constructed in accordance with the Green Streets guidance in the City's Storm Water Standards Manual

Yes; PDP exempt requirements apply No; project not exempt.

#### PART E: Determine if Project is a Priority Development Project (PDP).

Projects that match one of the definitions below are subject to a a Storm Water Quality Management Plan (SWQMP).

# If "yes" is checked for any number in PART E, continue to PART F and check the box labeled "Pri-ority Development Project".

If "no" is checked for every number in PART E, continue to PART F and check the box labeled "Standard Development Project".

New Development that creates 10,000 square feet or more of impervious surface collectively over the project site. This includes commercial, industrial, residential, mixed-use, and public development projects on public or private land. Yes No

Redevelopment project that creates and/or replaces 5,000 square feet or more of impervious surfaces on an existing site of 10,000 square feet or more of impervious surfaces. This includes commercial, industrial, residential, mixed-use, and public cevelopment projects on public or private land. Yes No

New development or redevelopment of a restaurant. Facilities that sell prepared foods and drinks for consumption, including stationary lunch counters and refreshment stands selling prepared foods and drinks for immediate to consumption (SIC 5812), and where the land cevelopment creates and/or replace 5,000 square feet or more of impervious surface. Tyes TNo

New development or redevelopment on a hillside. The project creates and/or replaces 5,000 square feet or more of impervious surface (collectively over the project site) and whithe development will grade on any natural slope that is twenty-five percent or greater. Yes No

New development or redevelopment of a parking lot that creates and/or replaces 5,000 square feet or more of impervious surface (collectively over the project site).

New development or redevelopment of streets, roads, highways, freeways, and driveways. The project creates and/or replaces 5,000 square feet or more of impervious surface (follectively over the project site.) Yes No

Clear Page 3

Dives Divin

Page 4 of 4 City of San Diego · Development Services · Storm Water Requirements Applicability Checklist

New development or redevelopment Services - storm Water Requirements Applicability Chi. New development or redevelopment discharging directly to an Environmentally Sensitive Area. The project creates and/or replaces 2,500 square feel of impervious surface (collectively over project sire), and discharges directly to an Environmentally Sensitive Area (ESA). "Discharging directly to" includes flow that is conveyed overland a distance of 200 feet or less from the project to the ESA or conveyed in a pipe or open channel any distance as an isolated flow from the project to the ESA (i.e. not commingled with flows from adjacent lands). Yes No

New development or redevelopment projects of a retail gasoline outlet (RGO) that create and/or replaces 5,000 square feet of impervious surface. The development project meets the following criteria: (a) 5,000 square feet or more or (b) has a projected Average Daily Traffic (ADT) of 100 or more vehicles over day. Yes No

New development or redevelopment projects of an automotive repair shops that creates and/or replaces 5,000 square feet or more of impervious surfaces. Developmen projects categorized in any one of Standard Industrial Classification (SiC) codes 5013, 5014, 5541, 7532-7534, or 7536-7539. TYPS T NO 13.0. Other Pollutant Generating Project. The project is not covered in the categories above, results in the disturbance of one or more acres of land and is expected to generate pollutants post construction, such as fertilizers and episticides. This does not include projects creating less than 5,000 of of impervious surface and where added landscaping does not require regular use of pesticides and fertilizers, such as logic stabilization using rather plants. Calculation of the square footage of impervious surface need not include linear pathways that are for infrective which we such as emergency maintenance access or bicycle pedestrain use, if they are built with pervious surfaces of it they sheet flow to surrounding pervious surfaces.

#### PART F: Select the appropriate category based on the outcomes of PART C through PART E.

The project is NOT SUBJECT TO DEPMANENT STORM WATER REQUIREMENTS

	the project of the Poblaci To I Editorated Product The Regulations.	1.01
2.	The project is a <b>STANDARD DEVELOPMENT PROJECT.</b> Site design and source control BMP requirements apply. See the <u>Storm Water Standards Manual</u> for guidance.	
3.	The project is PDP EXEMPT. Site design and source control BMP requirements apply. See the <u>Storm Water Standards Manual</u> for guidance.	
4.	The project is a PRIORITY DEVELOPMENT PROJECT. Site design, source control, and structural poliutant control BMP requirements apply. See the <u>Storm Water Standards Manual</u>	П

Kent Coston	Agent	
Name of Owner or Agent (Flerse Print)	Title	
	04/02/2018	
Signature	Date	
-		

Clear Page 4 Clear Form

### Storm Water Quality Notes

- 1. The contractor shall be responsible for cleanup of all silt & mud on adjacent street(s), due to construction vehicles or any other construction BMP's which may compromise Storm Water Quality within any street(s). A stabilized construction exit may be required to prevent construction vehicles or equipment from tracking mud or silt onto the street.
- 2. All stockpiles of soil &/or building materials that are intended to be left for a period greater than 7 calendar days are to be covered. All removable BMP devices shall be in place at the end of each working day when 5 day rain probability forecast exceeds 40%.
- 3. A concrete washout shall be provided on all projects which propose the construction of any concrete improvements which are to be poured in place on site.
- 4. The contractor shall restore all erosion/sediment control devices to working order after each run-off producing rainfall or after any material breach in effectiveness
- 5. All slopes that are created or disturbed by construction activity must be protected against erosion and sediment transport at all times.
- 6. The storage of all construction materials and equipment must be protected against any potential release of pollutants into the





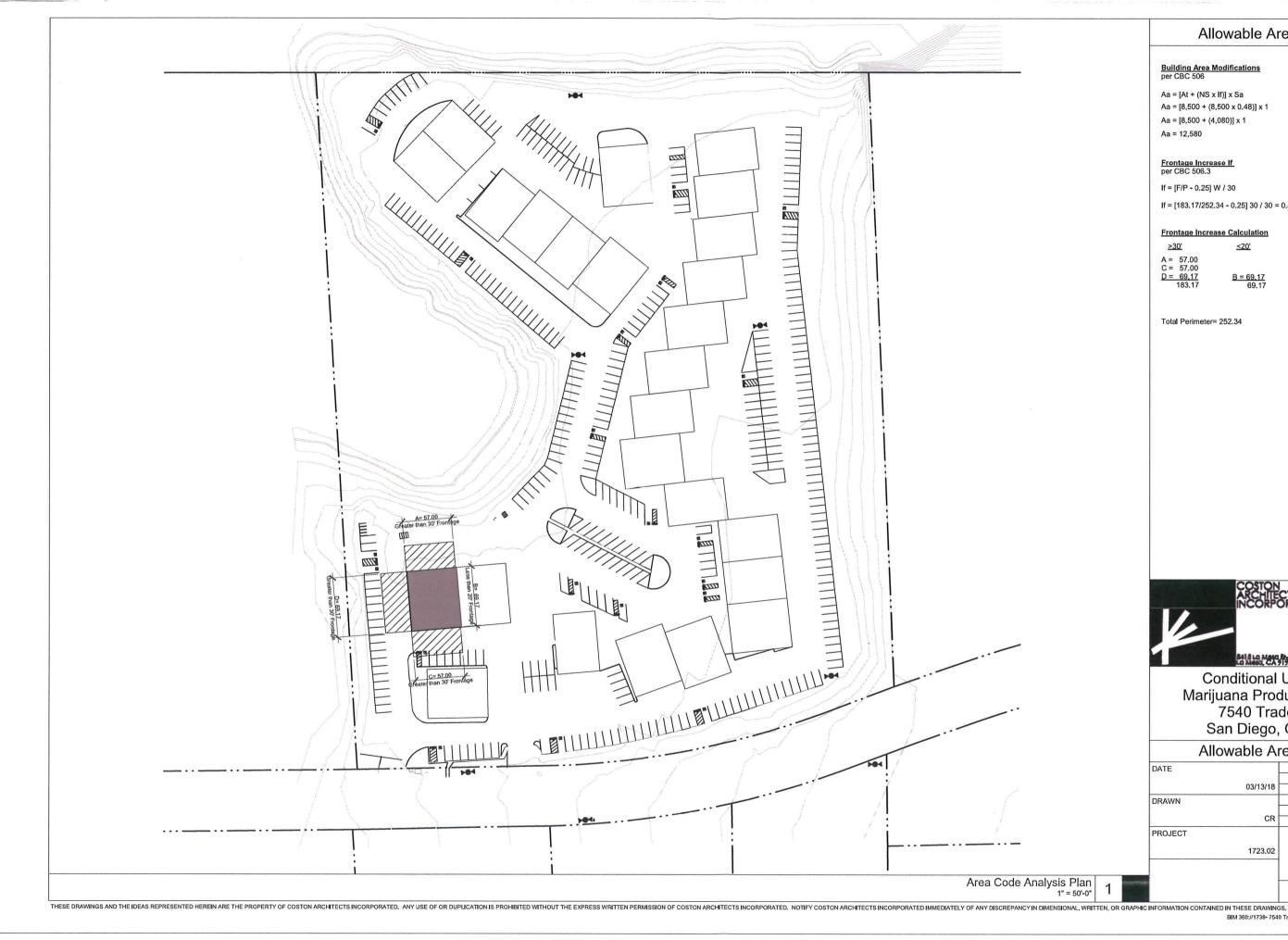
Conditional Use Permit Marijuana Production Facility 7540 Trade Street San Diego, CA 92121

Stormwater	Checklist
Ctomwator	CHOOKIIO

DATE	Revision Schedule
12/01/2017	
DRAWN	
CR	
PROJECT	
1723.02	A0.1
	2 OF 15

THESE DRAWINGS AND THE IDEAS REPRESENTED HERBIN ARE THE PROPERTY OF COSTON ARCHITECTS INCORPORATED. ANY USE OF OR DUPLICATION IS PROHIBITED WITHOUT THE EXPRESS WRITTEN PERMISSION OF COSTON ARCHITECTS INCORPORATED IMMEDIATELY OF ANY DISCREPANCY IN DIMENSIONAL, WRITTEN, OR GRAPHIC INFORMATION CONTAINED IN THESE DRAWINGS.

5/21/2018 10:50:48 AM



Allowable Area Analysis

Building Area Modifications per CBC 506

 $Aa = [At + (NS \times If)] \times Sa$  $Aa = [8,500 + (8,500 \times 0.48)] \times 1$  $Aa = [8,500 + (4,080)] \times 1$ Aa = 12,580

Frontage Increase If

If = [F/P - 0.25] W / 30

If = [183.17/252.34 - 0.25] 30 / 30 = 0.48

Frontage Increase Calculation

A = 57.00 C = 57.00 D = 69.17 183.17

B = 69.17 69.17

Total Perimeter= 252.34



Conditional Use Permit Marijuana Production Facility 7540 Trade Street

San Diego, CA 92121 Allowable Area Analysis

DATE		Revision Schedule
0	3/13/18	
DRAWN		
	CR	
PROJECT		
1	723.02	A0.2
		OF

(E) Building per plan (No Work Proposed)

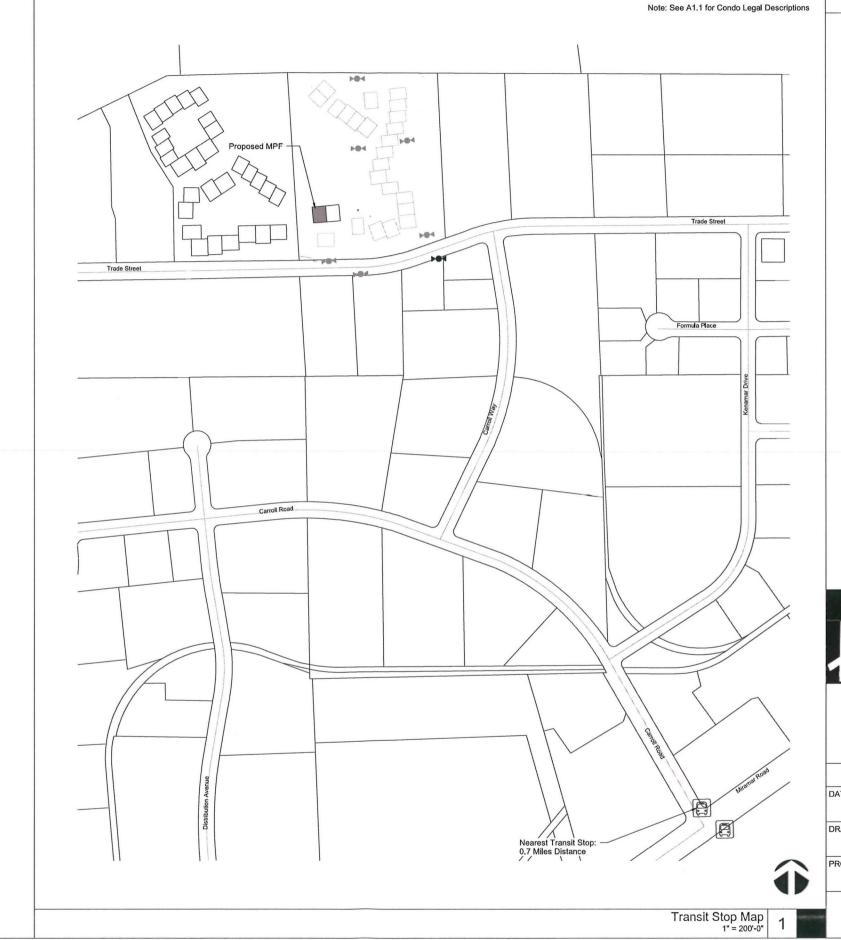
Legend

Limit of Work

(E) Transit Stop

(E) Fire Hydrant

104



COSTON ARCHITECTS INCORPORATED

Kent Cost
C-2982
GEO AR

Kent Cost
C-2982
GEO AR

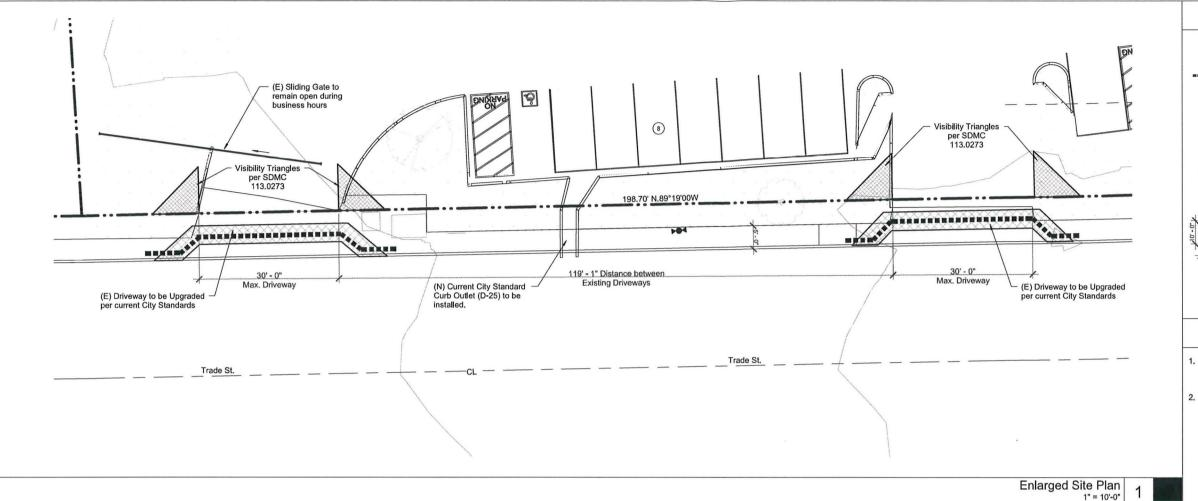
Kent Cost
C-2982
GEO AR

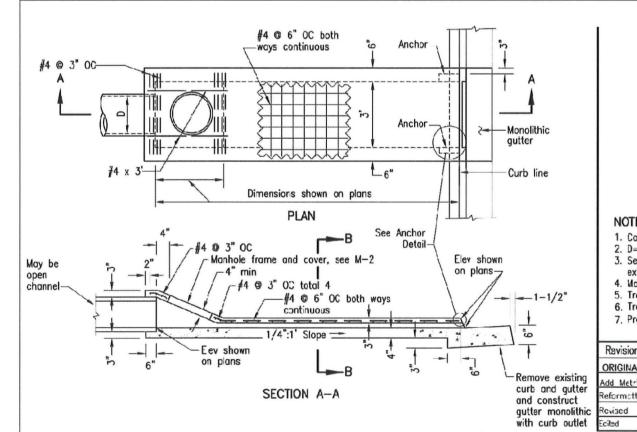
C-29

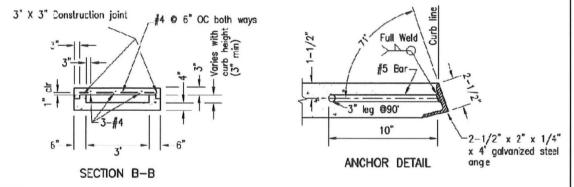
Conditional Use Permit Marijuana Production Facility 7540 Trade Street San Diego, CA 92121

Transi	t Map
DATE	Revision Schedule
01/22/18	
DRAWN	
CR	
PROJECT	
1723.02	A1.0
	A110
	2 05 4









#### NOTES

- 1. Concrete shall be 560-C-3250.
- 2. D=inside diameter of pipe or depth of channel.
- 3. Section to be sloped laterally with top conforming to the grades of the existing sidewalk and curb.
- 4. Manhole frame and cover may be deleted with open channel.
- 5. Trowel finish top surface and reproduce markings of existing sidewalk and curb.
- 6. Trowel finish floor of outlet.
- 7. Provide 1/4" tooled groove in top slob in line with back of curb

100	ue	74 (00)60	groov	e in top slob in line with buck of curb.	
on	Ву	Approved	Date	SAN DIEGO REGIONAL STANDARD DRAWING	RECOMMENDED BY THE SAN DIEGO REGIONAL STANDARDS COMMITTEE
AL		Kercheval	12/75	ONI DIEGO REGIONAL CIANDAND DIAWNO	MAT A
tric		T.Stanton	03/03		1 tunton 7/26/2012
ttec		T.Stonton	04/06	CURB OUTLET - TYPE A	Chairperson R.C.E. 19246 Date
		T.Stanton	1/08		DRAWING D-25
	S.S.	T. Fegelo	03/11		NUMBER U-25



Accessible path of travel with 98" min. vertical clearance at access aisles serving accessible parking spaces per CBC 11B-501. Minimum 80" vertical clearance along all accessible routes and within all accessible spaces per CBC 11B-307.4 All Accessible route surface will consists of stable, firm, and slip-resistant material per CBC 11B-302.1.

(E) Landscape Area

(E) Concrete Path

(E) Fire Hydrant

Visibility Triangle per SDMC 113.0273. No obstruction including solid walls in the Visibility Area shall exceed 3'-0" in height. Plant Material, other than trees, within the public right-of-way that is locating within the visibility areas shall not exceed 0'-24" in height, measured from the top of the adjacent curb.

#### Notes

- Per SDMC Section 142-0560(j)(6), there shall be at least a 45-foot length of full height curb between driveways serving the same
  - All damaged/unaligned portions of sidewalk along the entire project site in the Trade St. right of way to be replaced per current City



LEGEND ON PLANS



Conditional Use Permit Marijuana Production Facility 7540 Trade Street San Diego, CA 92121

En	large	d S	ite	Plar	-

DATE		Rev	ision Sche	edule
	03/27/18			
DRAWN				
	CR			
PROJECT				
	1723.02		1	2
		5	OF	15

THESE DRAWINGS AND THE IDEAS REPRESENTED HERBIN ARE THE PROPERTY OF COSTON ARCHITECTS INCORPORATED. ANY USE OF OR DUPLICATION IS PROHIBITED WITHOUT THE EXPRESS WRITTEN PERMISSION OF COSTON ARCHITECTS INCORPORATED IMMEDIATELY OF ANY DISCREPANCY IN DIMENSIONAL, WRITTEN, OR GRAPHIC INFORMATION CONTAINED IN THESE DRAWINGS.

# Site Parking Calculations

Туре	Area	Required Regulations per per 1,000 SF	Min. Parking Required per Area/ 1,000 SF x Required Regulation
Retail Land Use (LU)	3,396	5.0	17
Business (LU)	63,953	3.3	211
Light Manufacturing (LU)	24,734	2.5	61.8
Marijuana Production Facility (LU)	5,548	2.5	13.9
		Total Required Parking Total Existing Parking	304 353

Note: All Area Totals for Site Buildings per PID #5

# Site Accessibility Parking Requirements

(Per CBC Table 11B-208.2 & 11B-208.4)

Existing Parking Spaces: Required ADA Spaces: Existing ADA Spaces: Required ADA Van Accessible Spaces: Existing ADA Van Accessible Spaces:
Proposed ADA Van Accessible Space:

# Additional Site Parking Requirements

Requirement	Regulations	Calculation	Total Required	Total Existing	Total Proposed
Short-Term Bicycle	Per SDMC 142.C530(e)(1): SF/1,000 x .1 or 2 required; Whichever is greater	5.548 SF/1,000 x 0.1= .05	2	0	2
Long-Term Bicycle	Per SDMC 142.C530(e)(1): 5% of Total Parking or 2 Spaces; Whichever is greater	14 x .05= 0.7	2	0	2
Motorcycle	Per SDMC 142.0533: 2% of Total Parking or 2 Spaces; Whichever is greater	14 x .02= 0.28	2	0	2
Zero Emissions	Per SDMC 142.0530: 8% of Total Parking	14 x .08= 1.12	2	0	2
Electrice Vehicle Charging Station	Per Table CGBSD 5.106.5.3.3	N/A	1	0	1

Note: The Parking Requirements for the Proposed Development is 14 Spaces.

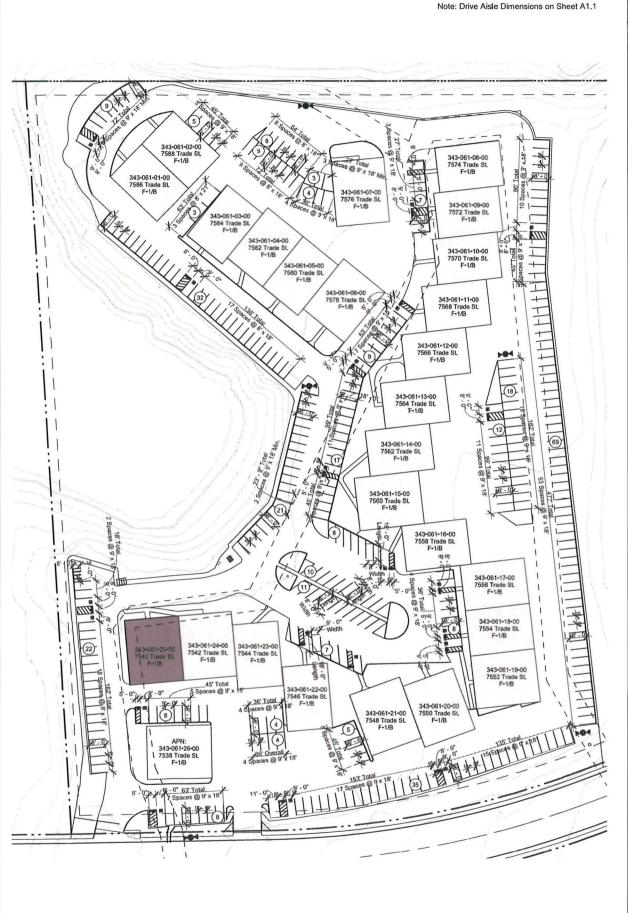
# **Proposed Development Parking Requirements**

		Total	ADA Parking Requirements	
Use	Calculation	Spaces	(Per CBC Table 11B-208.2 & 11B-208.4)	
Light Manufacturing:	5,548 SF/1,000 x 2.5	14	Existing Standard Spaces:	14
(Proposed Development)			Required ADA Spaces:	1
			Required ADA Van Accessible Spaces:	1
Required Parking:		14	Proposed ADA & ADA Van Accessible Spaces:	1
Existing Parking:		14		

# **Compact Parking**

Compact Stalls Provided: Compact Stalls Proposed:

Note: Site Parking Dimensions are a minimum of 8'  $\times$  18' and a maximum of 9'  $\times$  18'. No Compact Stalls are Provided.



Notes

Enlarged Parking Plan





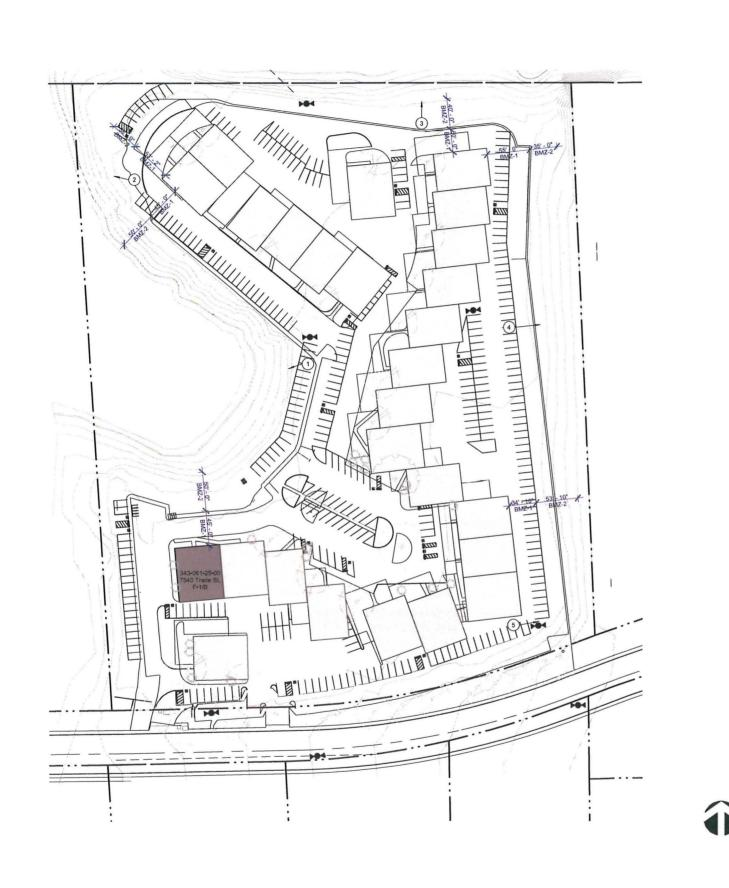
Conditional Use Permit Marijuana Production Facility 7540 Trade Street San Diego, CA 92121


Parking Plan

03/29/18 DRAWN PROJECT 1723.02

Parking Plan 1" = 50'-0"

5/21/2018 10:50:53 AM







Proposed Manufacturing Production Facility

Property Line

Limit of Brush Management Zone 1 or 2

## **General Notes**

- Brush Management Requirements per SDMC Section 142.0412
- Existing Vegetation outside of development limits to remain.
- If any required landscape indicated on the approved construction document plans is damaged or removed during demollilon or construction, it shall be repaired and/or replaced in kind and equivalent size per the approved documents to the satisfaction of the Development Services Department within 30 days of damage.

## Site Analysis

Total Parcel: 5,548 SF

Brush Management Zone 1: 93,977 SF (2.2 Acres)

Brush Management Zone 2: 200,742 SF (4.6 Acres)

### BMZ Basis of Design



Brush Management Zone One width is measured from the exterior of the structure to the area of naturalized vegetation. Brush Management Zone Two width is measured from the edge of Zone One to native-naturalized vegetation sufficient to maintain 65 feet of defendable space.







Conditional Use Permit Marijuana Production Facility 7540 Trade Street San Diego, CA 92121

# Brush Management Plan

Revision Schedule 03/30/18 DRAWN CR PROJECT 1723.02

Brush Management Plan 1" = 60'-0"

THESE DRAWINGS AND THE IDEAS REPRESENTED HERBIN ARE THE PROPERTY OF COSTON ARCHITECTS INCORPORATED. ANY USE OF OR DUPLICATION IS PROHIBITED WITHOUT THE EXPRESS WRITTEN PERMISSION OF COSTON ARCHITECTS INCORPORATED IMMEDIATELY OF ANY DISCREPANCY IN DIMENSIONAL, WRITTEN, OR GRAPHIC INFORMATION CONTAINED IN THESE DRAWINGS.

8/17/2018 1:47:27 PM BIM 360://1738- 7540 Trade St. CUP/1738- 7540 Trade St.CUP 2019.rvt

OF

City of San Diego BMZ Notes

Section III: Brush Management 3-1 Brush Management- Description

Fire safety in the landscape is achieved by reducing the readily flammable fuel adjacent to structures. This can be accomplished by pruning and thinning of native and naturalized vegetation, revegetation with low fuel volume plantings or a combination of the two.Implementing brush management in an environmentally appropriate manner requires a reduction in the amount and continuity of highly flammable fuel while maintaining plant coverage for soil protection. Such a transition will minimize the visual, biological and erosion impacts while reducing the risks of wildland fires.

**Brush Management Maintenance Notes** 

3-2 Brush Management- Requirements

3.2-1 Basic Requirements- All Zones
3.2-1.01 For zone two, plants shall not be cut below six inches.

3.2-1.02 Debris and trimmings produced by thinning and pruning shall be removedfrom the site or if left, shall be converted into mulch by a chipping machine and evenly dispersed, non-irrigated, to a maximum depth of 6 inches. 3.2-1.03 Trees and large tree form shrubs (e.g., Oaks, Sumac, Toyon) which are being retained shall be pruned to provide clearance of three times the height of the under story plant material or six feet whichever is higher (Figure 3-1). Dead and excessively twiggy growth shall

3.2-1.04 All plants or plant groupings except cacti, succulents, trees and tree-form shrubs shall be separated by a distance three times the height of the tallest adjacent plants (Figure 3-1). 3.2-1.05 Maximum coverage and area limitations as stated herein shall not apply to indigenous native tree species (i.e., Pinus, Quercus, Platanus, Salix and

3.2-2 Zone 1 Requirements - All Structures

3.2-2.01 Do not use, and remove if necessary, highly flammable plant materials (see Appendix "B").

3.2-2.02 Trees should not be located any closer to a structure than a distance equal to the tree's mature spread.

3.2-2.03 Maintain all plantings in a succulent condition.

3.2-2.04 Non-irrigated plant groupings over six-inches in height may be retained provided they do not exceed 100 square feet in area and their combined coverage does not exceed 10 percent of the total Zone 1 area. 3.2-3 Zone 2 Requirements - All Structures

3.2-3.01 Individual non-irrigated plant groupings over 24 inches in height may be retained provided they do not exceed 400 square feet in area and their combined coverage does not exceed 30 percent of the total Zone 2 II. BRUSH MANAGEMENT PROGRAM ~ In conjunction with the Brush Management Plan, provide a Brush Management Program with the following notes:

**Brush Management Maintenance Notes** 

B) Brush Management Program, additional Maintenance Notes (provide

 General Maintenance ~ Regular inspections and landscape maintenance are necessary to minimize the potential damage or loss of property from brush fires and other natural hazards such as erosion and slope failures. Because each property is unique establishing a precise maintenance schedule is not feasible. For effective fire and watershed management, however, property owners should expect

to provide maintenance according to each brush management zone: Zone
1: Year-round maintenance, Zone 2: Seasonal maintenance, Brush management activities are prohibited within coastal sage scrub, maritime succulent scrub, and coastal sage-chaparral habitats from March 1 through August 15, except where documented to the satisfaction of the City Manager that the thinning would be consistent with conditions of species coverage described in the City of San Diego's MSCP Subarea

2. Brush Management Zone 1 ~ This is the most critical area for fire and watershed safety. All ornamental plantings should be kept well watered and any irrigation run-off should drain toward the street. Rain gutters and drainage pipes should be cleaned regularly and all leaves removed from the roof before the fire season begins. All planting, particularly nonirrigated natives and large trees should be regularly pruned to eliminate dead fuels, to reduce excessive fuel and to provide adequate space between plants and structures.

3. Brush Management Zone 2 ~ Seasonal maintenance in this zone should include removal of dead woody plants, eradication of weedy species and periodic pruning and thinning of trees and shrubs. Removal of weeds should not be done with hand tools such as hoes, as this disturbs valuable soil. The use of weed trimmers or other tools which retain short stubble that protects the soil is recommended. Native shrubs should be

pruned in the summer after the major plant growth occurs. Well pruned healthy shrubs should typically require several years to build up excessive live and dead fuel. On slopes all drainage devices must be kept clear. Re-inspect after each major storm since minor soil slips can block drains. Various groundcovers should be periodically sheared and thatch removed. Diseased and dead wood should be pruned from trees. Fertilizing trees and shrubs is not typically recommended as this may stimulate excessive growth.
4. Long-term Maintenance Responsibility ~ All Landscaping / Brush

Management within the Brush Management Zone(s) as shown on these plans shall be the responsibility of \_\_\_Sarmad Hallack\_\_\_. The Brush Management Zone areas shall be maintained free of debris and litter and all plant material shall be maintained in a healthy growing condition.

(a) Zone One Requirements

(1) The required Zone One width shall be provided between native or naturalized vegetation and any structure and shall be measured from the exterior of the structure to the vegetation

(2) Zone One shall contain no habitable structures, structures that are directly attached to habitable structures, or other combustible construction that provides a means for transmitting fire to the habitable structures. Structures such as fences, walls, palapas, play structures, and non-habitable gazebos that are located within brush management Zone One shall be of noncombustible, one hour fire-rated or heavy

(3) Plants within Zone One shall be primarily low-growing and less than 4 feet in height with the exception of trees. Plants shall be low-fuel and

(4) Trees within Zone One shall be located away from structures to a minimum distance of 10 feet as measured from the structures to the drip line of the tree at maturity in accordance with the Landscape Standards of the Land Development Manual

(5) Permanent irrigation is required for all planting areas within Zone One

(A) When planting areas contain only species that do not grow taller than 24 inches in height, or (B) When planting areas contain only native or naturalized species

that are not summer-dormant and have a maximum height at plant maturity of less than 24 inches.

(6) Zone One irrigation overspray and runoff shall not be allowed into adjacent areas of native or naturalized vegetation.

(7) Zone One shall be maintained on a regular basis by pruning and thinning plants, controlling weeds, and maintaining irrigation systems. (h) Zone Two Requirements

(1) The required Zone Two width shall be provided between Zone One and the undisturbed, native or naturalized vegetation, and shall be measured from the edge of Zone One that is farthest from the habitable structure, to the edge of undisturbed vegetation.

(2) No structures shall be constructed in Zone Two (3) Within Zone Two, 50 percent of the plants over 24 inches in height

shall be cut and cleared to a height of 6 inches. (4) Within Zone Two, all plants remaining after 50 percent are reduced in height, shall be pruned to reduce fuel loading in accordance with the Landscape Standards in the Land Development Manual. Non-native plants shall be pruned before native plants are pruned

(5) The following standards shall be used where Zone Two is in an area previously graded as part of legal development activity and is proposed to be planted with new plant material instead of clearing

existing native or naturalized vegetation:
(A) All new plant material for Zone Two shall be native, low-fuel, and fire-resistive. No non-native plant material may be planted in Zone Two either inside the MHPA or in the Coastal Overlay Zone, adjacent to areas containing sensitive biological

(B) New plants shall be low-growing with a maximum height at maturity of 24 inches. Single specimens of fire resistive native trees and tree form shrubs may exceed this limitation if they are located to reduce the chance of transmitting fire from native or naturalized vegetation to habitable structures and if the vertical distance between the lowest branches of the trees and the top of adjacent plants are three times the height of the adjacent plants to reduce the spread of fire through ladder

(C) All new Zone Two plantings shall irrigated temporarily until established to the satisfaction of the City Manager. Only lowflow, low-gallonage spray heads may be used in Zone Two.

Overspray and runoff from the irrigation shall not drift or flow into adjacent areas of native or naturalized vegetation. Temporary irrigation systems shall be removed upon approved establishment of the plantings. Permanent irrigation is not allowed in Zone Two

(D) Where Zone Two is being revegetated as a requirement of Section 142.0411(a), revegetation shall comply with the spacing standards in the Land Development Manual. Fifty percent of the planting area shall be planted with material that does not grow taller than 24 inches. The remaining planting area may be planted with taller material, but this material shall be maintained in accordance with the requirements for existing plant material in Zone Two.

(6) Zone Two shall be maintained on a regular basis by pruning and thinning plants, removing invasive species, and controlling weeds. (7) Except as provided in Section 142.0412(i), where the required Zone One width shown in Table 142-04H cannot be provided on premises with existing structures, the required Zone Two width shall be increased by one foot for each foot of required Zone One width that cannot be provided.



Conditional Use Permit Marijuana Production Facility 7540 Trade Street San Diego, CA 92121

Brush N	<i>l</i> lanager	ment Notes
DATE		Revision Schedule
	05/17/18	
DRAWN		
	Author	
PROJECT		
	1723.02	A1.5
		7110
		OF

THESE DRAWINGS AND THE IDEAS REPRESENTED HERRIN ARE THE PROPERTY OF COSTON ARCHITECTS INCORPORATED. ANY USE OF OR DUPLICATION IS PROHIBITED WITHOUT THE EXPRESS WRITTEN PERMISSION OF COSTON ARCHITECTS INCORPORATED IMMEDIATELY OF ANY DISCREPANCY IN DIMENSIONAL. WRITTEN, OR GRAPHIC INFORMATION CONTAINED IN THESE DRAWINGS.

8/17/2018 1:47:27 PM BIM 360://1738-7540 Trade St. CUP/1738-7540 Trade St.CUP 2019.rvt

**Accessibility Details** 17" Reflectorized sign, 70 sq. in. min, with International Symbol of accessibility in white on a dark blue background, Sign shall state in 1" high letters: permanently posted adjacent to and visible from each stall "Unauthorized vehicles parked in designated accessible spaces not displaying distinguishing placards or special license plates issued for persons with disabilities will be Locate signs to maintain unobstructed view of sign when vehicles are parked in space. PARKING towed away at the owner's expense. Towed vehicles may be ONLY MIN. FINE \$250 or by telephoning VAN ACCESSIBLE (blank spaces to be filled in with appropriate information as a permanent part of the sign) Provide at Van Accessible space only Sign to comply with CBC 11B-502.8 Signs to comply with CBC 11B-502.6 Accessible Parking Sign 1 1/2" = 1'-0" Accessible Parking Tow Away Sign 1 1/2" = 1'-0" Width=9' - 0" Accessible Aisle= 8' - 0" Width = 9' - 0" sign per 3/A4.3.4 Accessible access aisle Where Occured Blue border Blue hatched lines at 36" on White Lettering, 12" 36"x36" International Symbol of Accessibility in white on a blue background, centered in stall **PARKING** ADA Parking 1/4" = 1'-0"

COSTON
ARCHITECTS
INCORPORATED

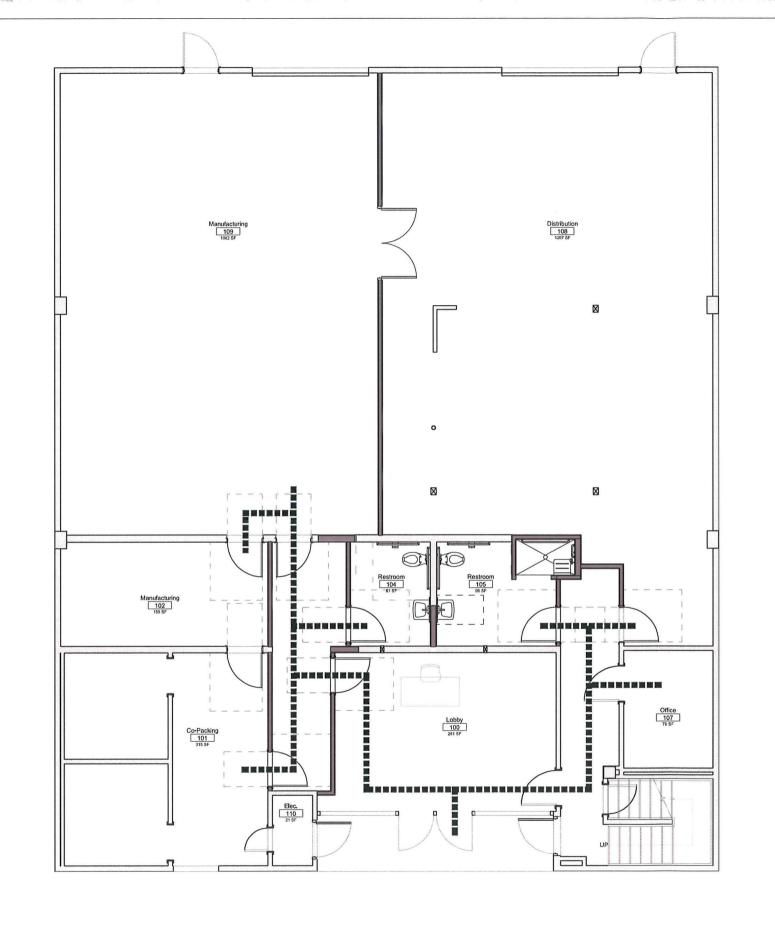
BAI & LO MANO BAYO SLATE +
LO MANO, CA 91940

Conditional Use Permit Marijuana Production Facility 7540 Trade Street San Diego, CA 92121

Site D	etails
DATE	Revision Schedule
01/22/18	
DRAWN	
CR	
PROJECT	
1723.02	A1.6
	A1.0
	8 OF 15

THESE DRAWINGS AND THE IDEAS REPRESENTED HERBIN ARE THE PROPERTY OF COSTON ARCHITECTS INCORPORATED. ANY USE OF OR DUPLICATION IS PROHIBITED WITHOUT THE EXPRESS WRITTEN PERMISSION OF COSTON ARCHITECTS INCORPORATED IMMEDIATELY OF ANY DISCREPANCY IN DIMENSIONAL, WRITTEN, OR GRAPHIC INFORMATION CONTAINED IN THESE DRAWINGS.

5/21/2018 10:50:55 AM



Notes Legend

All accessible spaces shall be served by at least as many accessible means of egress as required means of egress per CBC 1015.1 or CBC 1021.1

Egress doors shall be readily operable from the egress side without the use of a key or special knowledge of effort per CBC

3. 2.1% maximum cross slope for each ramp run and landing.

All ramp run surfaces shall contain stable, firm, and slip-resistant ramp run surfaces shall contain stable, irrin, and silp-resist material with no changes in level other than running slope or cross slope per CBC 11B-302.1 and CBC 11B-405.4.

All required elements shall comply with reach ranges per CBC

Electrical switches and receptacle outlets shall be located within reach ranges per CBC 11B-308 except low reach shall be measured from the bottom of the outlet box and high reach shall be measured to the top of the outlet box.

7. Any carpet shall comply with CBC 11B-302.2.

Provide knee and toe clearance at accessible elements per CBC

An accessible route with running slope exceeding 5% requires an accessible ramp per CBC 11B-403.3.

Room designation signs, where provided, shall comply with CBC

Accessible routes serving seating areas widths to be as follows, per CBC 11B-403.5.1.:
 36" min to each accessible space

- 36" wide aisle serving tables or seats on one side - 44" wide aisle serving tables or seats on both sides

Required clearances at doors & openings per CBC 11B-404.2.4.1 & 11B-404.2.4.2.

Detectable warning surfaces shall contrast visually with adjacent walking surfaces either light-on-dark or dark-on-light. The material used to provide contrast shall be an integral part of the surface per Section 11B-705.1.1.3

Only approved DSA-AC detectable warning products and directional surfaces shall be installed as provided in the California Code of Regulations (CCR), Title 24, Part 1, Chapter 5, Article 2, 3, and 4 per Section 11B705.3.

Accessible path of travel with 98" min, vertical clearance per CBC 11B-501. Accessible route surface will consists of stable, firm, and slip-resistant material per CBC 11B-302.1. Minimum 80" vertical clearance along all accessible routes and within all accessible spaces per CBC 11B-307.4

Existing Wall to Remain

New Wall per plan



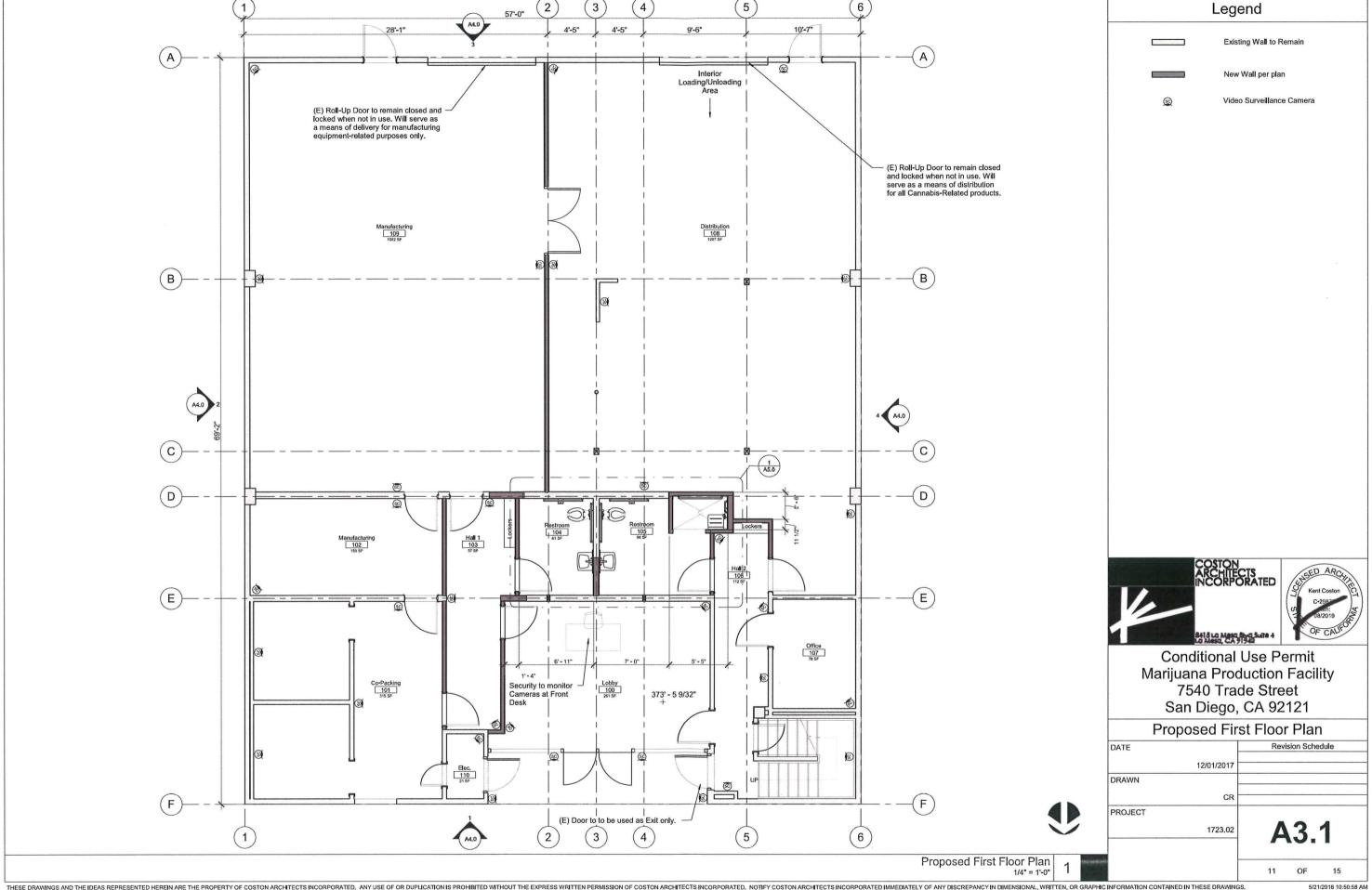
Conditional Use Permit Marijuana Production Facility 7540 Trade Street San Diego, CA 92121

	Accessibility	y Plans
DATE		Revision Schedule
	12/01/2017	
DRAWN		
	CR	
PROJECT		
	1723.02	A2.0
		/ 1210

First Floor Accessibility Plan 1/4" = 1'-0"

ATTACHMENT 9 Legend Existing Wall or Fixture to be Demolished per plan Existing Wall to Remain 394' - 4" Top of Parapet 373' - 5 9/32" **Notes** 394' - 4" Top of Parapet (E) Exhaust Vent 394' - 4" Top of Parapet (E) Door to to be used as Exit only. -Existing First Floor Plan
1/8" = 1'-0" Existing Roof Plan Conditional Use Permit Marijuana Production Facility 7540 Trade Street \_\_\_\_\_ San Diego, CA 92121 **Existing Floor Plans** (E) Office (E) Office Revision Schedule DATE 382' - 4" 12/01/2017 DRAWN PROJECT (E) Stairs 1723.02 Existing Second Floor Plan

1/8" = 1'-0"



THESE DRAWINGS AND THE IDEAS REPRESENTED HEREIN ARE THE PROPERTY OF COSTON ARCHITECTS INCORPORATED. ANY USE OF OR DUPLICATION IS PROHIBITED WITHOUT THE EXPRESS WRITTEN PERMISSION OF COSTON ARCHITECTS INCORPORATED IMMEDIATELY OF ANY DISCREPANCY IN DIMENSIONAL, WRITTEN, OR GRAPHIC INFORMATION CONTAINED IN THESE DRAWINGS.

(2)

(3)

THESE DRAWINGS AND THE IDEAS REPRESENTED HEREIN ARE THE PROPERTY OF COSTON ARCHITECTS INCORPORATED. ANY USE OF OR DUPLICATION IS PROHIBITED WITHOUT THE EXPRESS WRITTEN PERMISSION OF COSTON ARCHITECTS INCORPORATED IMMEDIATELY OF ANY DISCREPANCY IN DIMENSIONAL, WRITTEN, OR GRAPHIC INFORMATION CONTAINED IN THESE DRAWINGS.

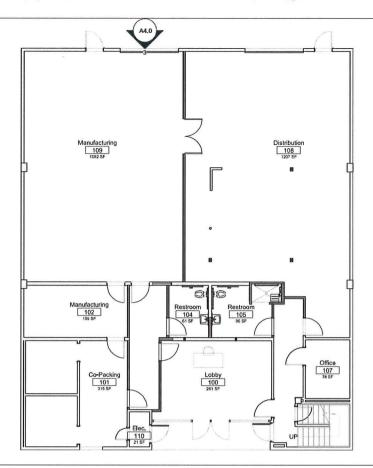
5/21/2018 10:50:59 AND THE IDEAS REPRESENTED HEREIN ARE THE PROPERTY OF COSTON ARCHITECTS INCORPORATED. ANY USE OF OR DUPLICATION IS PROHIBITED WITHOUT THE EXPRESS WRITTEN PERMISSION OF COSTON ARCHITECTS INCORPORATED. NOTIFY COSTON ARCHITECTS INCORPORATED. MOTIFY COSTON ARCHITECTS INCORPORATED. NOTIFY COSTON ARCHITECTS INCORPORATED. ANY USE OF OR DUPLICATION IS PROHIBITED WITHOUT THE EXPRESS WRITTEN PERMISSION OF COSTON ARCHITECTS INCORPORATED. NOTIFY COSTON ARCHITECTS INCORPORATED. NOTIFY COSTON ARCHITECTS INCORPORATED. ANY USE OF OR DUPLICATION IS PROHIBITED WITHOUT THE EXPRESS WRITTEN PERMISSION OF COSTON ARCHITECTS INCORPORATED. NOTIFY COSTON ARCHITECTS INCORPORATED. NOTIFY COSTON ARCHITECTS INCORPORATED. ANY USE OF OR DUPLICATION IS PROHIBITED WITHOUT THE EXPRESS WRITTEN PERMISSION OF COSTON ARCHITECTS INCORPORATED. NOTIFY COSTON ARCHITECTS INCORPOR

Proposed Second Floor Plan
1/4" = 1'-0"

(6)

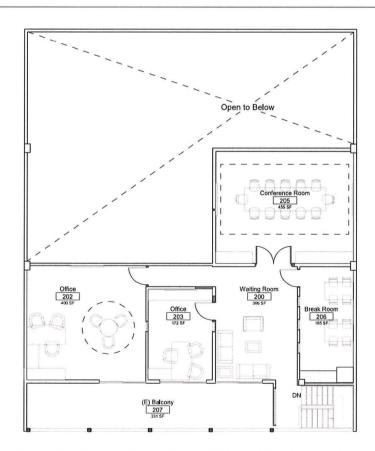
5/21/2018 10:50:59 AM

12 OF





First Floor Operation Plan





### Second Floor Operation Plan 1/8" = 1'-0"

# Operation Schedule

Number	Name	Area	Description	Number of Employee
100	Lobby	261 SF	Will serve as a Security check-in for employees and visitors with controlled access to all other areas. No Cannabis operations or tasks relating to will take place.	1
101	Co-Packing	315 SF	Operations will include that the finished Cannabis product will be sorted, filled & packaged in secure containments and labeled accordingly for retail sales.	2
102	Manufacturing	159 SF	Will involve placing oven dried raw Cannabis in the extraction system & conducting extraction using solvents that are then filtered and heated into gas forms.	3
103	Hall 1	57 SF		
104	Restroom	61 SF	For employee use only. No Cannabis operations or tasks relating to will take place.	
105	Restroom	96 SF	For employee use only. No Cannabis operations or tasks relating to will take place.	
106	Hall 2	112 SF		
107	Office	78 SF	For employee administrative tasks only. No Cannabis manufacturing will take place.	
108	Distribution	1207 SF	Employees will manage incoming shipments of Raw Cannabis and outgoing shipments of Retail Packaged Cannabis. The area is large enough to fit a delivery van. All deliveries will be added to inventory, inspected & weighed.	
109	Manufacturing	1082 SF	Will involve placing oven dried raw Cannabis in the extraction system & conducting extraction using solvents that are then filtered and heated into gas forms.	3
110	Elec.	21 SF		
117	Staircase	47 SF		
200	Waiting Room	306 SF	Will serve as a waiting area for visiting clients. No Cannabis manufacturing will take place.	
202	Office	400 SF	For employee administrative tasks only. No Cannabis manufacturing will take place.	1
203	Office	172 SF	For employee administrative tasks only. No Cannabis manufacturing will take place.	1
204	Hall	40 SF		
205	Conference Room	455 SF	For employee administrative tasks only. No Cannabis manufacturing will take place.	
206	Break Room	185 SF	For employee administrative tasks only. No Cannabis manufacturing will take place.	
207	(E) Balcony	331 SF	For employee use only. No Cannabis operations or tasks relating to will take place.	

### Notes

1. Max Number of Employees working on site per shift:

8:00-5:004:00-12:003 Employees
12:00 - 8:003 Employees

- Hours/Days of Operation:
   24 hrs/day, 7 days/week
- 3. Expected Shift Schedules: 8:00-5:00 4:00-12:00 12:00-8:00
- Expected Number, type & Schedule of Deliveries per day:
   Distributor deliveries will occur as needed 1-3 times
  - Armored vehicles to make deliveries. Deliveries will consist of distributing Cannabis product in bulk Delivery schedule will vary during non-peak traffic
- 5. Delivery Vehicle Dimensions: 18' x 6'-6" x 6'-8"





Conditional Use Permit Marijuana Production Facility 7540 Trade Street San Diego, CA 92121

TE		Revision Schedule	
	01/22/18		
AWN			
	CR	40-10-4-10-10-10-10-10-10-10-10-10-10-10-10-10-	
OJECT			

Operation Plan

1723.02

A3.3

OF

THESE DRAWINGS AND THE IDEAS REPRESENTED HEREIN ARE THE PROPERTY OF COSTON ARCHITECTS INCORPORATED. ANY USE OF OR DUPLICATION IS PROHIBITED WITHOUT THE EXPRESS WRITTEN PERMISSION OF COSTON ARCHITECTS INCORPORATED IMMEDIATELY OF ANY DISCREPANCY IN DIMENSIONAL, WRITTEN, OR GRAPHIC INFORMATION CONTAINED IN THESE DRAWINGS.

5/21/2018 10:51:00 AM BIM 360://1738- 7540 Trade St. CUP/1738- 7540 Trade St.CUP 2019.rvt

