CITY HEIGHTS URBAN GREENING AGENDA

Plan Elements:

Urban Forestry

Stormwater Capture

6:00PM Introduction

6:10PM Review of Public Input Events

6:20PM Discussion: Candidate Corridors

Complete Streets Design

6:50PM Discussion: Pilot Projects

Public Space Connectivity

7:35PM Next Steps

Streets Sustainable



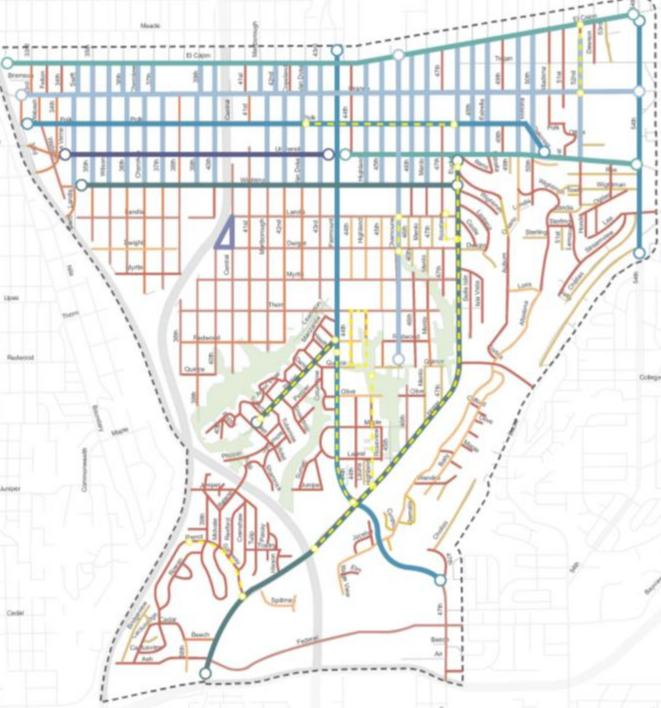








Monitor





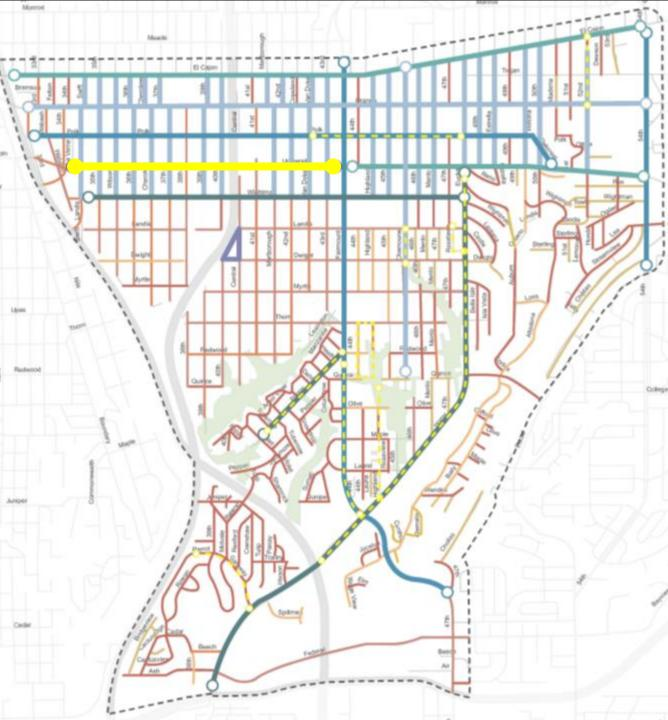
of Commerce Street Main











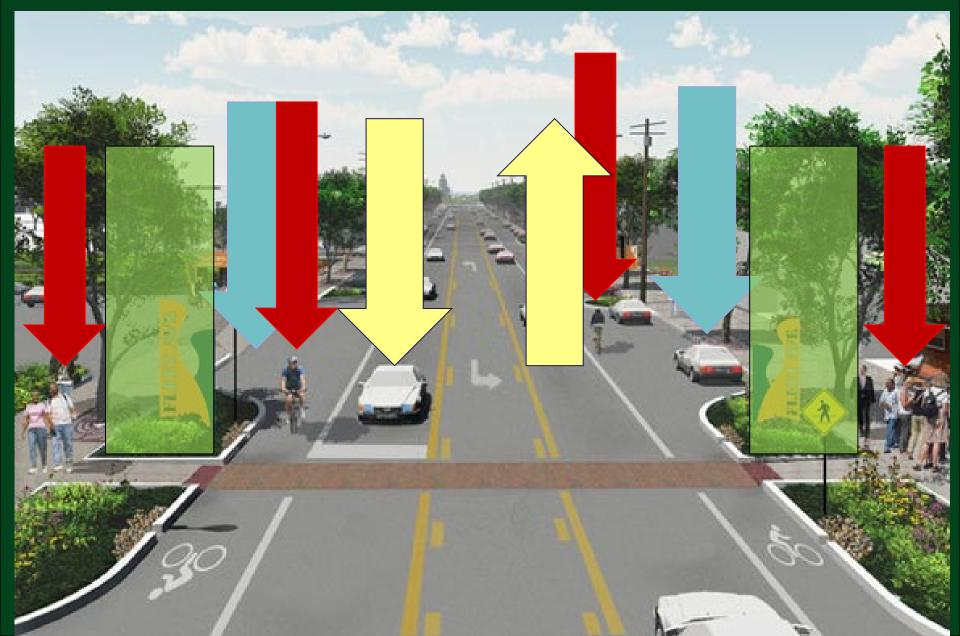
Main Street of Commerce



Corridor Commercial



Commercial Corridor



S Transportation Active





















Monitor





Active Transportation Street



Connectors Community

ullet

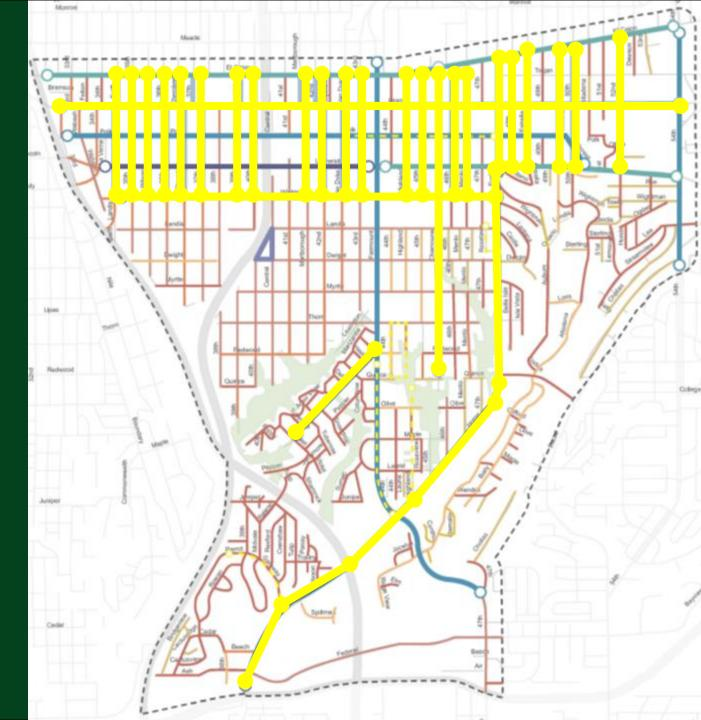
PriorityUrbanForestry

 Stormwater capture

> Increase permeable areas

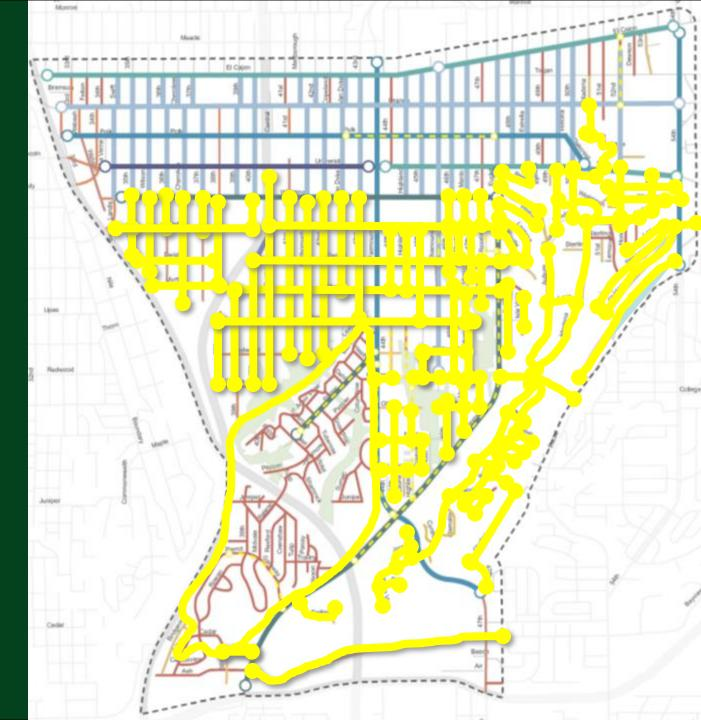
 On-street parking

• Minimize curb cuts



Priorities

- Urban Forestry
- Stormwater capture
- Slow traffic bicycle & pedestrian focus
- Maximize
 public space
- Minimize curb cuts



40 foot ROW Priority

- Urban Forestry
- Stormwater capture
- Slow traffic bicycle & pedestrian focus
- Maximize
 public space
- Minimize curb cuts



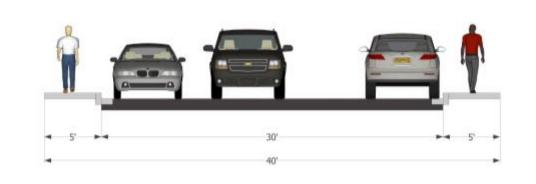
48 foot ROW Priority

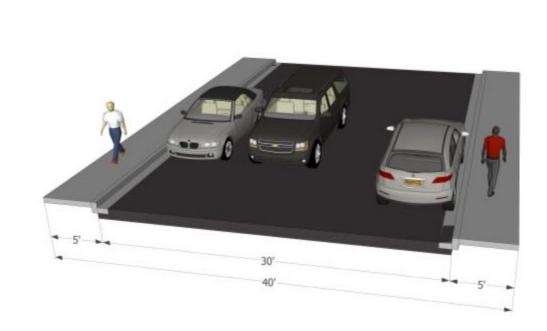
- Urban Forestry
- Stormwater capture
- Slow traffic bicycle & pedestrian focus
- Maximize
 public space
- Minimize curb cuts





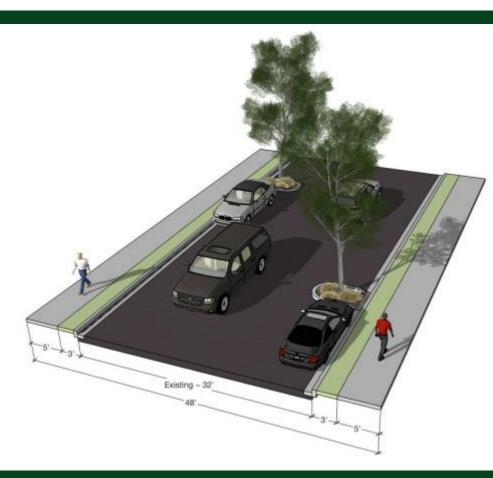
- No changes
- Existing curb to curb = 30 ft
- Yield condition





- 32 ft curb to curb
- Pop outs to allow for stormwater capture
- Trees & pop outs reduce traffic speed & define parking areas
- Added trees and planting give environmental benefits

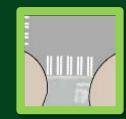













56 foot ROW Priority

- Urban Forestry
- Stormwater capture
- Slow traffic bicycle & pedestrian focus
- Maximize
 public space
- Minimize curb cuts



56' ROW

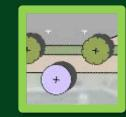
- 36 ft curb to curb
- Pedestrian Focus
- Enhanced Planting Zone
- Pop outs to allow for stormwater capture
- Trees & pop outs reduce traffic speed & define parking areas
- Added trees and planting give environmental benefits







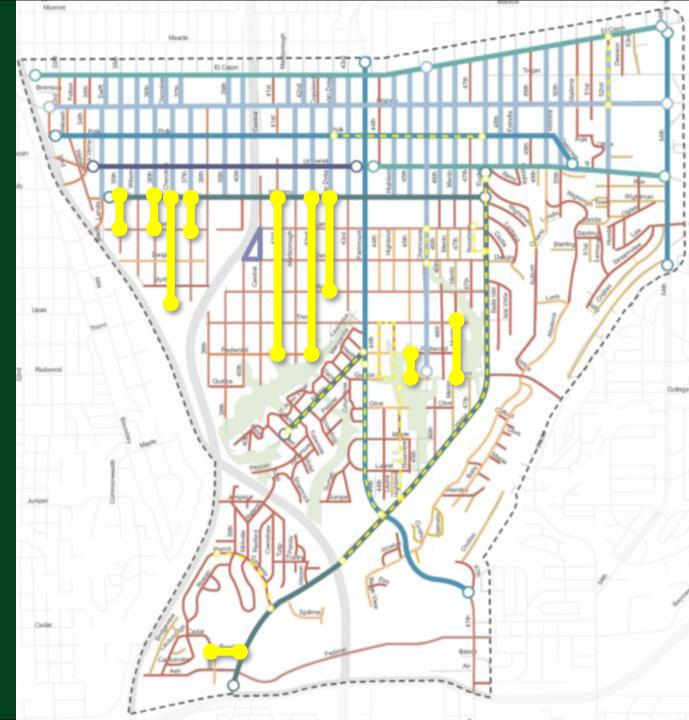




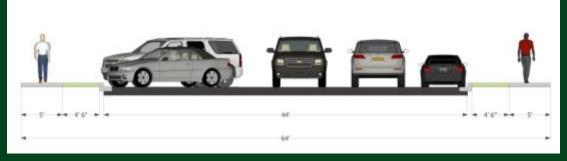


64 foot ROW Priority

- Urban Forestry
- Stormwater capture
- Slow traffic bicycle & pedestrian focus
- Maximize
 public space
- Minimize curb cuts



- Pedestrian Focus
- Enhanced Planting Zone
- Pop outs to allow for stormwater capture
- Trees & pop outs reduce traffic speed & define parking areas
- Added trees and planting give environmental benefits

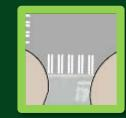






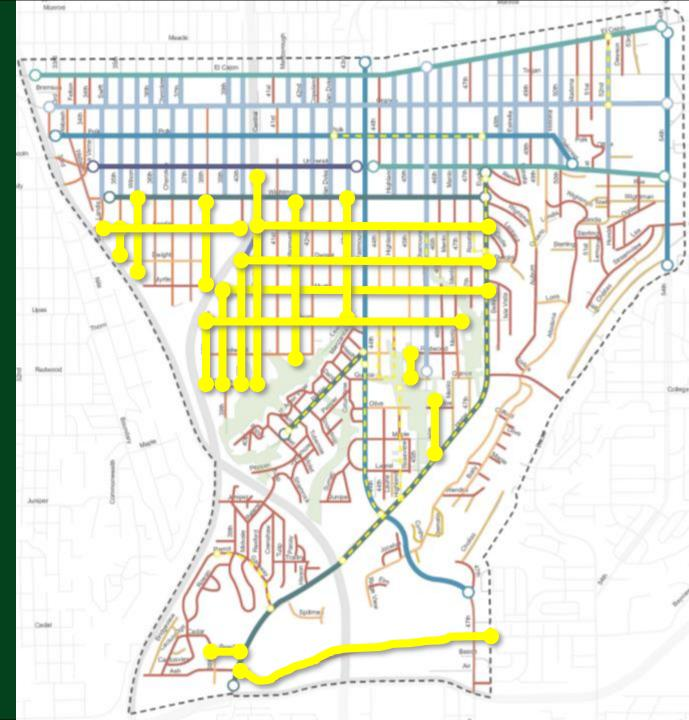






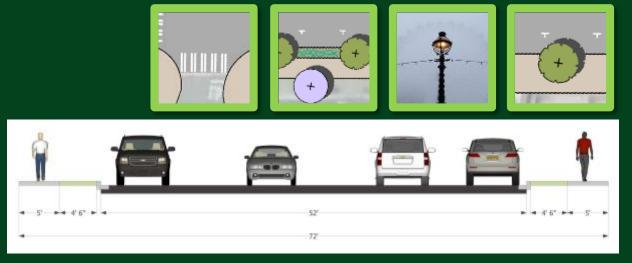
72 foot ROW Priority

- Urban Forestry
- Stormwater capture
- Slow traffic bicycle & pedestrian focus
- Maximize
 public space
- Minimize curb cuts



- More intense vehicular use
- Adds angled parking in existing curb to curb
- Enhanced Planting Zone
- Pop outs to allow for stormwater capture
- Trees & pop outs reduce traffic speed & define parking areas

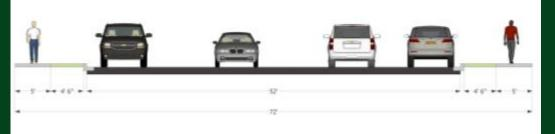
Added trees and planting give environmental benefits





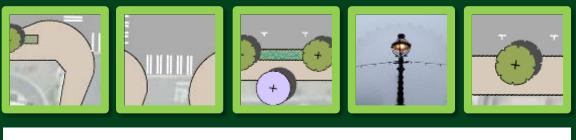
- More intense vehicular use
- Lane diet to enhance planting zone & pedestrian zone
- Pop outs to allow for stormwater capture
- Trees & pop outs reduce traffic speed & define parking areas
- Added trees and planting give environmental benefits







- More intense uses in the street
- Lane diet to add bicycle lane
- Enhanced Pedestrian & Planting Zones
- Pop outs to allow for stormwater capture
- Trees & pop outs reduce traffic speed & define parking areas
- Added trees and planting give environmental benefits







Projects Pilot

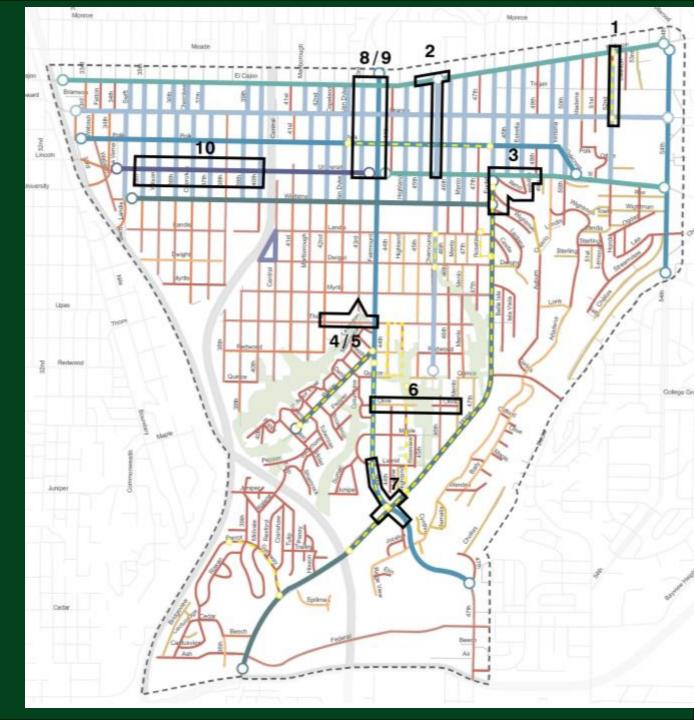
1. 52nd ST

2.

3.

4.

- Chamoune Ave & Hoover High Access
- Euclid & University Ave
- Creating a public space at 43rd & Thorne
- 5. 43rd to Thorne connecting to Fairmount
- 6. Olive between Fairmount and Menlo
- 7. Fairmount between Laurel and Home
- 8. 43rd as a one way street
- 9. Fairmount as a one way street
- 10. University Ave (Mercado District)



Pilot Projects

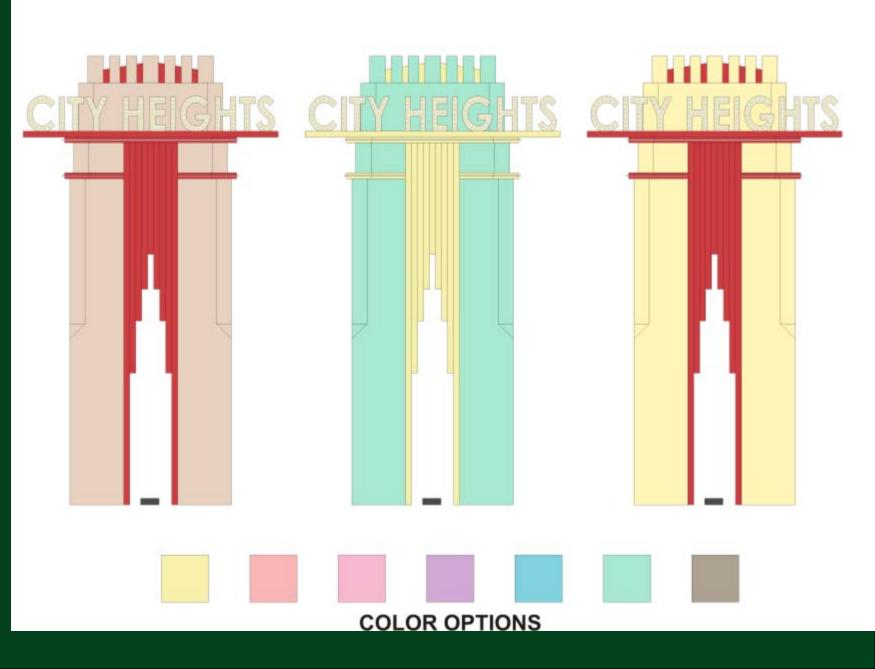




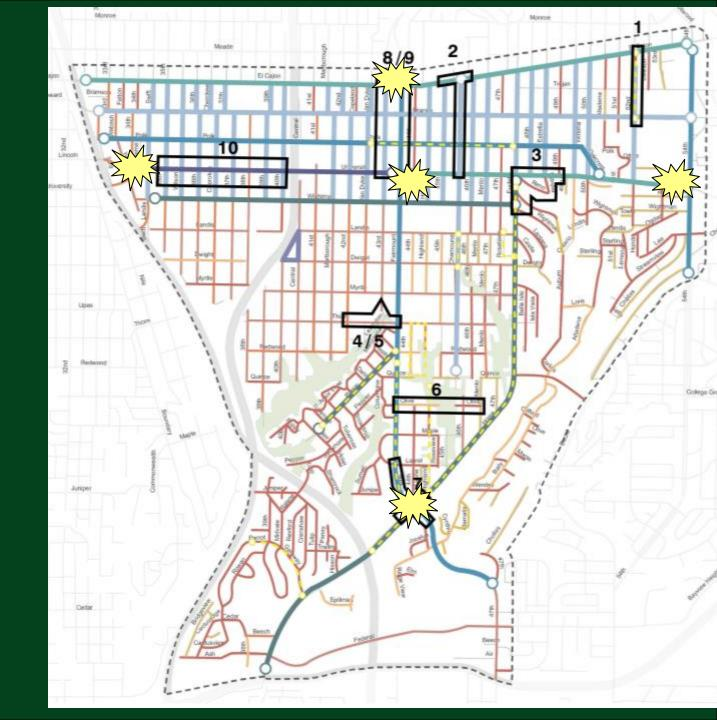
9'-0"



Pilot Projects



Pilot Projects



University & Wabash





University & 54th




Fairmount & Home



Fairmount & El Cajon Blvd

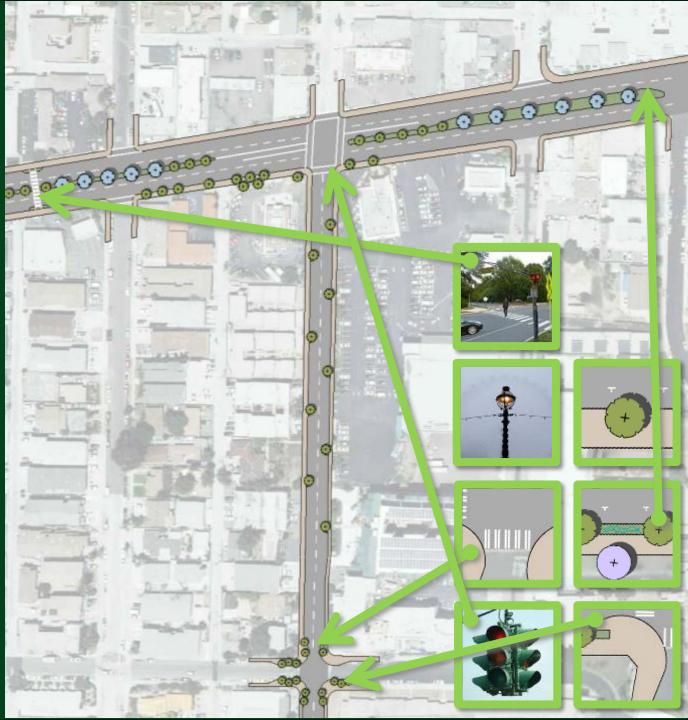


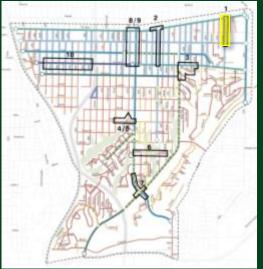
Near University & Fairmount



Projects Pilot

- 52nd ST
- Added planted median
- Planting pop outs to narrow roadway
- Bulb outs at intersection to narrow crossing distance



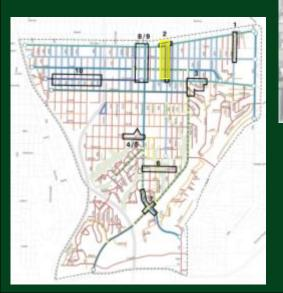


Pilot Projects

Chamoune Ave & El Cajon Blvd

2.

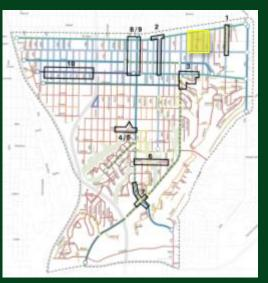
- Bulb outs at Chamoune & El Cajon Blvd
- Full Signal & Bulb outs at 45th St







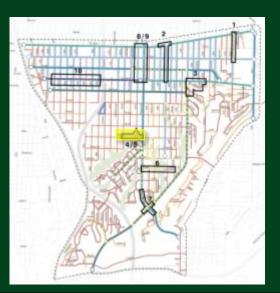
- 3. Euclid & University Ave
 - Reno Drive one way street with angled parking
 - Public Space at Auburn Dr
 - Plaza at University & Eucild
 - Signal intersection at Estrella Ave







- Creating a public space at 43rd & Thorne
- 5. 43rd to Thorne connecting to Fairmount
 - A Class I bike lane
- Public space that connects to the Ocean Discover Institute
- Full intersection at 43rd/Throne & Fairmount Intersection

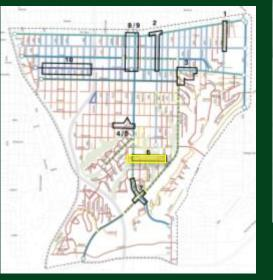




Pilot Projects

6.

- Olive between Fairmount and Menlo
- Connect Olive thru the canyon
- Allow access along Menlo





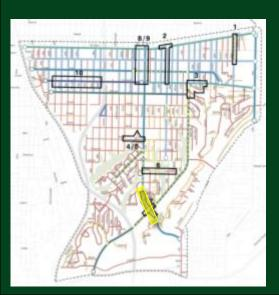
+

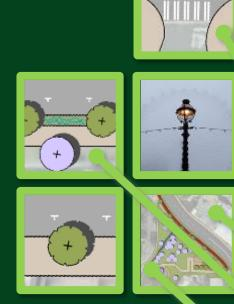
Projects Pilot

Fairmount between Laurel and Home

7.

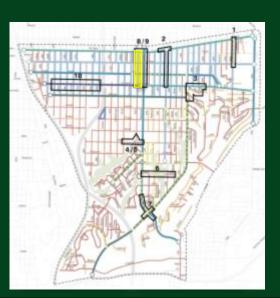
- Lane diet to accommodate a planted median
- Public space on east side of Fairmount
- Entry Opportunity







- 8. 43rd as a one way street
- 9. Fairmount as a one way street
 - One way in each direction
 - Two lanes of travel
 - On-street parking
- Class II on Fairmount
- Class III on 43rd

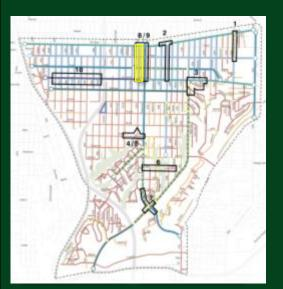




Pilot Projects

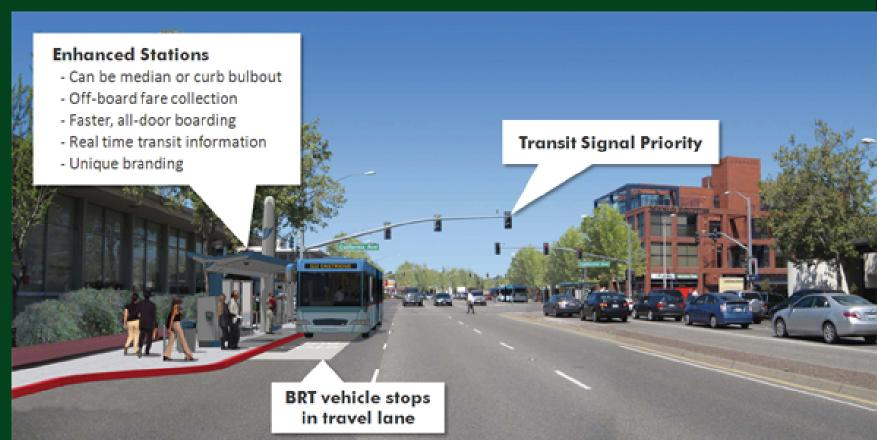
8/9

BRT on El Cajon Blvd



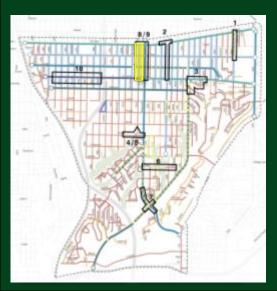


Pilot Projects



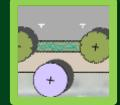


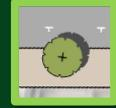
- 43rd as a one way street
- Fairmount as a one way street







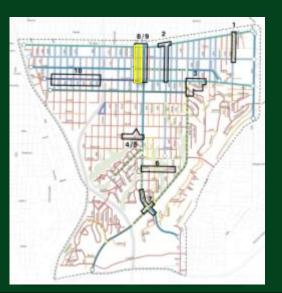








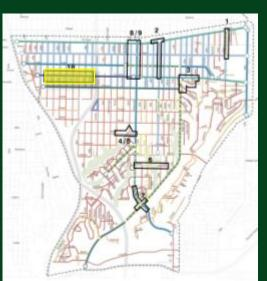
Pilot Projects 8/9

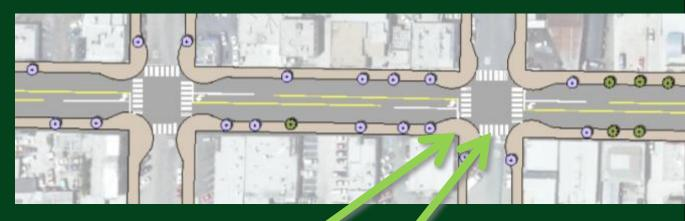




10. University Ave (Mercado District)

- Lane diet to accommodate a planted median
- Public space on east side of Fairmount
- Entry Opportunity











CITY HEIGHTS URBAN GREENING NEXT STEPS

Plan Elements:

Draft Street Tree Master Plan

Workshop 3: Draft Review & Comment

Urban Forestry

Stormwater Capture

Draft Plan

Complete Streets Design

Comment & Review Period

Public Space Connectivity

Final Plan