

FRIENDS OF BALBOA PARK

Jack Carpenter, René Smith, Task Force Co-Chairs

PURPOSE

Goal

To identify potential P&C partial solutions

Request

A determination by P&R on implementing any of these solutions

Next Steps

Should P&R favor any of these recommendations, Friends of Balboa Park will work closely with appointed staff to develop implementation plans



BACKGROUND

For decades, various studies have analyzed these issues for Balboa Park.

In 2019, Friends volunteered to take a leadership role in studying solutions to the Park's parking and circulation problems by establishing a working group of Parks & Recreation and park organizations' leadership.

Knowing that "everything is connected", we purposely opted to: focus on the achievable to obtain "small victories"; be alert to the Balboa Park "Framework for the Future"; and, assist in developing transition strategies to the medium and longer term.





BACKGROUND (CONT.)

Over several months, with inclusive attendance at two stakeholder meetings, Discovery and Research & Analysis phases were completed.

We are now ready to move to the Implementation Phase.





CONTRIBUTORS

TASK FORCE CO-CHAIRS

Jack Carpenter
Friends of Balboa Park, FAIA

René Smith US Navy (Ret.)

John Bolthouse Friends of Balboa Park

Peter ComiskeyBalboa Park Cultural Partnership

Charlie Daniels
Parks & Recreation Department

Pete Ellsworth Legler Benbaugh Foundation Vicki Estrada Estrada Land Planning

Tomas Herrera-MishlerBalboa Park Conservancy (formerly)

Mario Llanos
Parks & Recreation Department

David MarshallFriends of Balboa Park, AIA, NCARB

SUPPORT

Micah Parzen Museum of Us

Melissa Peterman Comic-Con Museum

David Rice San Diego Zoo Global, FAIA


Roger Showley Committee of One Hundred

Ron Buckley George Franck Alan Hoffman Neil Larson Alan Nevin Jennifer Padilla Robert Thiele

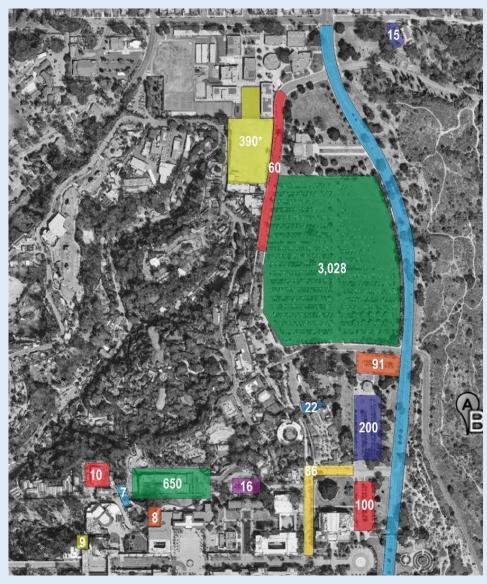
RESEARCH AND ANALYSIS

BALBOA PARK PARKING SPACE COUNT — CENTRAL MESA (2021)

Various restrictions apply

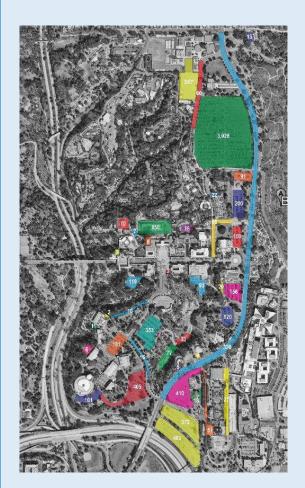


North of El Prado

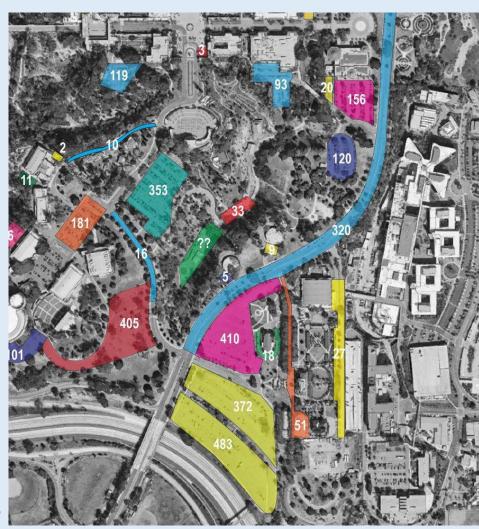


BALBOA PARK PARKING SPACE COUNT — CENTRAL MESA (2021)

Various restrictions apply



South of El Prado



BALBOA PARK PARKING AND CIRCULATION SOLUTIONS	Туре		Studies		Α	В	С	D	E	F
	, , , , , , , , , , , , , , , , , , ,									Impacts
				Soul of		Plan	Environmental	Cost to	Effort to	to
		Jones &	Tilghman	San	In the	Amendment	Consequences/	Construct.	Get	Current
		Jones	& Civitas	1	Plans?	Needed?	CEQA	Fundability	Approved	Users
Physical Changes								Í		
1 - Add Parking Behind Aerospace Museum	SP				No	3	1	1	3	3
2 - Restripe Balboa Drive to add more Parking	SP				No	5	5	5	5	3
3 - North Palisades Parking/Plaza - remove parking	SP				Yes	5	5	3	1	5
4 - More Potential Joint Use of Zoo Employee Structure	PM				No	5	5	5		
5 - Add Parking in Morley Field Vacant Areas	SP				No	3	3	5	3	5
6 - Add Parking on Arizona Landfill	SP				No	5	5	5	5	3
7 - Add Parking/reconfigure Golden Hill Recreation Area	SP				No	3	5	3	1	3
8 - Add Lot O Parking - a: surface, b: garage	SP/PS				Yes	5/1	5/3	3/1	1/1	1/1
9 - Add Parking in Lower Inspiration Point Area - a: surface, b: garage	SP/PS	P1, P11			Yes	5	5/3	5/1	5/3	5/5
10- Reconfigure 6th Ave bridge to make more Ped Friendly	Ped				Yes	5	5/	3	5/	3
11- Lose Lanes and Restripe 6 th Avenue to Add more Parking	SP				N/A	N/A	3	5	1	1
12- Close Laurel Street Bridge and add Shuttle	PM/TR				No	1	3	5	1	1
13- Build Organ Pavilion Parking Structure	PS	P11			Yes	5	5	1	1	5
14- Widen Park Blvd Bridge over I-5 to add Pedestrian and Green Spaces	SP				N/A	N/A	5	1	1	5
15- Lose Lanes and Restripe Park Blvd to add Parking	SP				No	N/A	3	5	1	3
16- Close Florida Drive and add Parking at north and south ends	SP/PM				Yes	5	3	5	3	1
17- Build Lawn Bowling Structure	PS	P11			No	1	5	1	1	5
18- Build Dog Park Area Structure	PS	P11			No	1	5	1	1	5
19- Build Structure Behind Comic Con	PS	P11			No	1	5	1	1	5
20- Build Gold Gulch Structure	PS	P11			No	1	5	1	1	5
21- Build Inspiration Point Structure	PS	P11			No	1	5	1	1	5
22- Build Pepper Grove Structure	PS	P11			No	1	5	1	1	5
23- Build Archery Range Structure	PS	P11			No	1	5	1	1	5
24- Build Park Blvd Promenade Structure	PS	P11			Yes	5	5	1	1	5
25- Move B Street Yard and Build Structure/Parking	PS				Yes	5	5	3	5	1
26- Build 14 th Street to Balboa Park Promenade	SP				N/A	N/A	1	1	1	1
27- Build Freeway Lid over I-5 and add Parking Structure	PS	P11			N/A	N/A	1	1	1	1
,										
Туре		Cr	iteria				"B,C,D" Rankir			"F" Rank
Surface Improvements/ Parking SP			Project is in Master/F				5 = Low Ranking or NO			5 = High I
Parking Structure/Bridge Improvements PS		·			3= Medium Ranking or Maybe			3 = Mediu		
Management PM		Environmental Consequences			es C	1 = High Ranki	ng or YES		1= Low o	
Transit TR			Cost to C	onstruct		D				
Pedestrian PED					"E" Ranking 1			"G" Rank		
		Impacts to Existing Us			Users	F	5 = BP Cttee/F	&R Board		5 = Little
			Politics				3= Medium Rar	nking or Mayl	be	3 = Typic

	Turno		Studies		^	В	С		E	F	
	Туре		Studies		Α	В	C	D	E		
				Soul of		Plan		Contac	Effort to	Impacts	
		Jones &	Tilghman		In the	Amendment	Environmental	Cost to Construct.	Get	to Current	
		Jones &	& Civitas		Plans?	Needed?		Fundability	Approved	Users	
		Jones	& Civitas	Diego	Fidils:	Needed:	consequences	runuability	Approved	osers	
Management, Organizational and Technological Changes											
28- Restrictive Time Limits on Close-in Parking	PM	P2			Yes	5	5	5	1	3	
29- Implement real time parking availability signage	PM	P4			No	5	5	3	5	5	
30- Discourage Non-Park usage of Lots [Navy/SDCCD/SDHS]	PM	P5			No	5	1	5	1	5	
31- Flexible shuttle system/Multi-modal Park transit	PM, TR	P8	S1-S9		No	5	5	3	1	5	
32- Supplement shuttle with small capacity, on-demand vehicles	PM,TR	P9			No	5	5	3	1	5	
33- Support private sector group transportation	TR	C17			No	5	5	5	5	5	
34- Support connections to regional transportation	TR	C18			No	5	5	5	1	5	
35- Manage Employee Parking	PM		PM1-6		No	5	5	3	3	3	
36 - Protect Convenient Visitor Parking	PM		VP1-5		No	5					
37- Enforcement and Methods	PM		E1-3		No	5					
Туре						anking 1 to			Criteria		
Surface Improvements/ Parking SF						Ranking or NC				is in Mast	
Parking Structure/Bridge Improvements PS						3= Medium Ranking or Maybe			Plan Amendments		
Management PN					1 = High	Ranking or YE	S		Environ	mental Co	
Transit									Cost to	Construct	
					"E" Ranking 1 to 5			Effort to get Appro			
					5 = BP Cttee/P&R Board			Impacts to Existing			
					3= Medium Ranking or Maybe			Politics			
					1 = Mayo	r/City Council					
					"F" Rank	ing 1 to 5					
					5 = High	Beneficial Imp					
					3 = Medium or Neutral Impacts						
					1= Low 0	or Negative Im	oacts				
						king 1 to 5					
						Pushback Like	<u>, </u>				
					3 = Typic	al Pushback E	xpected				

BALBOA PARK PARKING AND CIRCULATION DECISION TREE

"Low-hanging fruit"

EXAMPLE: Stay tuned – coming shortly

"Mid-hanging fruit"

EXAMPLE: Improve and expand transportation options to and within the Park

• "High-hanging fruit" (not achievable in the near term)

EXAMPLE: New parking garage(s)



CURRENT STATUS

- Much of this research was done prior to the COVID-19 pandemic.
- Caveats:
 - The recession may attract large numbers of vehicle-supported tourists from nearby population centers looking for an inexpensive alternative to a vacation on a cruise ship or airplane.
 - Also, there may be increased use by locals driving and avoiding any public transportation and shared ride services coupled with a resurgence of interest post-pandemic.
- We present all potential important projects but recommend initiating efforts on the "low hanging fruit."

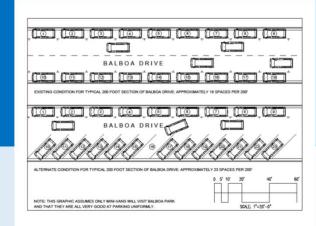
Low-Hanging Fruit

Achievable within three years



Upgrading Existing Lots

- Restripe Balboa Drive into diagonal spaces that could add over 100 spaces
- Restripe/pave additional spaces in the Federal Lot
- Restripe lot behind Spreckels Lot (consider diagonal parking with reduced lanes and reduced number of disabled spaces) and behind (to west of) Starlight Bowl
- Expand parking behind the Air & Space Museum





Additional parking spaces



Parking Control

- Revisit changing No Parking hours to end at 9:00 AM on select Central Mesa parking lots to discourage downtown vehicular parking:
 - Candidate parking lots: Federal, Pepper Grove, Spreckels, Fleet, Spanish Village, Natural History
- Change parking in the Alcazar and Casa de Balboa lots to permit only and increase Handicap parking spaces

Parking Control (cont.)

- Pursue the installation of variable-pricing "smart" parking meters:
- On the East side of Sixth Avenue between Date and Upas Street
- On Park Boulevard between Interstate 5 and Upas Street

Ensure that all net revenues are devoted to parking and circulation projects in Balboa Park





Candidate locations in Balboa Park:

- East side of Sixth Avenue between
- Date and Upas Street
- Park Boulevard between Interstate 5 and Upas Street

Add Vehicular Pick-up / Drop-Off Locations


 Designate certain areas for Transportation Network Companies (TNCs) such as Uber/Lyft ride-sharing pickup and drop-off

Possible locations

- Between Comic-Con Museum (Federal Building) and Municipal Gym in North Palisades
- West Prado between Sixth Avenue and Cabrillo Bridge
- Village Place at Globe Way
- Alcazar Garden lot
- Plaza de California

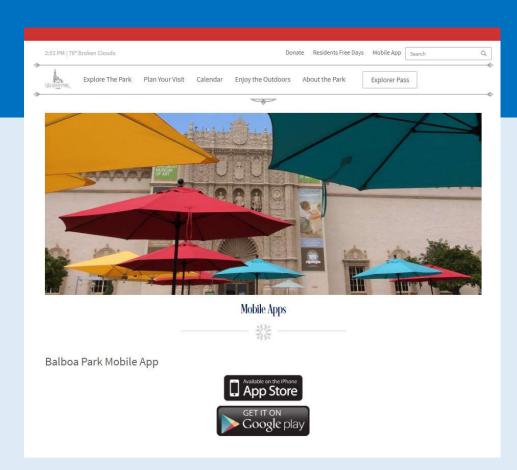
Park Lighting and Safety

- There is a direct connection between lighting, safety and the sense of security that will bring more visitors to the park at night which will reduce crime.
- Comic-Con and other attractions intend to expand their hours into the evening time.
- Good, safe levels of lighting between attractions will improve safety.
- There is a detailed 1997 Lighting analysis plan for the Central Mesa that is a building block for incremental improvements.



Improved Visitor Parking Information

- Install sensors in parking lots
- Expand and improve the Balboa Park website and APP to reflect the above new information
- Better accommodate new computers and smart phones for finding available parking
- Facilitate use by hotel concierges




MEDIUM-HANGING FRUIT

Mid-term solutions achievable in 3 to 5 years



Discourage Lot Use by Non-Park Users

- Discourage use of Inspiration Point lots by:
 - Downtown workers;
 - Naval Hospital patients, personnel;
 - Students, faculty and staff at San Diego High School and City College
- Could include time limits and parking permits



Improve and Expand Park Shuttle Service

- Expand intrapark shuttle routes to
 - West Mesa
 - San Diego Zoo
 - East Mesa
 - Downtown parking lots and garages including SDHS and SDCCD.
- Introduce pedestrian and handicapfriendly shuttle service on the Prado serving all the park's cultural institutions
- Must be driven by outside funding sources





Better Community Access

- Better park signage for wayfinding, landmark and parking
- Extend FRED free shuttles to the park
- Institute specially branded MTS bus service to Balboa Park
- Obtain definitive information regarding transportation needs and uses by underserved communities



Employee & Volunteer Parking

Require park institution employees and volunteers to park at non-prime lots by providing sufficient shuttle service and security





LONG-TERM SOLUTIONS

Achievable beyond 5 years

The world of transportation is fluid, dynamic. We only need look at the past 10 years of change to realize the humility needed to forecast the next 10, 20 or more years.



LONG-TERM SOLUTIONS

- Garages
 - Approved Spreckels lot and Promenade
 - Conceptual Gold Gulch, Federal Lot or Inspiration Point
- Improve Park Access
 - Cover sections of I-5 "freeway lids"
 - Install a Balboa Park Trolley Line
 - Create the Nolen Parkway and improve 6th Avenue
 - Install a bridge to the East Mesa
 - Complete the Gateways project

Thank you


Background Information

Low-Hanging Fruit Discussion



MEDIUM-HANGING FRUIT Questions?





PRIOR STUDIES

Balboa Park Parking, Parking Management and Circulation References

Type/Name	Date	Approved?	Location
Official City of San Diego			
Documents			
Jones & Jones			
BP Master Plan Update / J&J comments	2002		San Diego Regional Economic Development Corporation. Notes and Comments. Mike Stepner. November 7, 2002.
Discovery Report	2003		https://friendsofbalboapark.org/wp-content/uploads/2020/02/balboa-park_discovery-phase-white-paper-2003.pdf August, 2003
Findings & Options White Paper	2003		https://friendsofbalboapark.org/wp-content/uploads/2020/02/jonesjones.whitepaper 2003- 9 opt.pdf
Preliminary Draft Plan	2003		Public Forum 3. October 3, 2003. Detailed Presentation materials.
BP Transit/Shuttle/Parking Mgt Workshop	2003		December 18, 2003. Source unknown. [Note: includes discussion bus ridership information as well as surface parking and tram information.]
Balboa Park land use, circulation, and parking study, Final Report Jones & Jones	2004		Discovery report: https://c100.org/resources/jones%26jones.whitepaper 2003-8 opt.pdf https://friendsofbalboapark.org/wp-content/uploads/2018/03/balboa-park-land-use-circulation-parking-study jonesjones-2004.pdf See White Paper and Appendices at same site
Appendices	2004		https://friendsofbalboapark.org/wp-content/uploads/2020/02/jones-jones-2004-study-appendices.pdf Summary of previous plans and transportation analysis particularly germane.
Balboa Park land use, circulation, and parking study, City Report to the Planning Commission	2004	Yes	Report No. PC-04-042. February 11, 2004
Letter to Planning Commission, Re: Jones & Jones study	2004	No	Hecht Solberg Robinson Goldberg Bagley, November 8, 2004. San Deigo Zoo Employee Parking lot. Richmond Street location. Neighbor noise concerns.
Balboa Park land use, circulation, and parking study, City Report to the Planning Commission	2004		Report No. PC-04-085. November 18, 2004. Notes: (1) Generally corresponds with initial DRAFT Project Definition, April 29, 2004; (2) Next step was for Planning Commission to initiate amendments to the various plans. I do not see further action by Planning Commission. Investigate further.
Tilghman & Civitas			
BP Parking Mgt Action Plan	2005		Apparently a product of BP Cultural Partnership, October 6, 2005. [Next steps included: Complete employee survey update and confirm Naval Hospital demand.
User Survey Report	2007		BPCP analysis. Morey Group. Funded by Legler Benbough & SD Foundation. [Note: Overwhelmingly positive results regarding visitor satisfaction. Conflicting desires- more parking and more park space.

PRIOR STUDIES (CONT.)

Soul of San Diego	
The Future of Balboa Park: 2008 See below: S	oul of San Diego report
Funding, Management and	
Governance, Balboa Park	
Committee.	
	v.sandiego.gov/sites/default/files/legacy/park-and-
Full report and abbreviated recreation/g	df/bptf/1.thesoulofsandiego-january2008.pdf
report <u>https://balb</u>	<u>oaparkconservancy.org/wp-content/uploads/2016/05/The-Future-of-Balboa-Park.pdf</u>
Balboa Park Plans	
Plaza de Panama Project	
	ring letter. March 15, 2011. [Note: Detained information regarding structure, ns, circulation
PdP Final EIR 2012 https://www	v.sandiego.gov/sites/default/files/dsderp_pts233958_02.pdf
PdP Final EIR Addendum 2016 Yes https://www	v.sandiego.gov/sites/default/files/dsderp_pts516820_01.pdf
	v.sandiego.gov/sites/default/files/legacy/planning/programs/parkplanning/.pdf Note:
	only available in paper copy currently
Zoo Promenade Plans Myriad docu	ments. Only those of direct interest to this effort included below
Balboa Park Master Plan 1992 https://www	v.sandiego.gov/sites/default/files/bpmasterplan 0.pdf [Note that there are various
amendment	s to the Master Plan through 2012 relating to Zoo Promenade and Plaza de Panama.]
East Mesa Precise Plan 1993 Yes Note: report	only available in paper copy currently
Inspiration Point Precise Plan 1998 No Note: report DRAFT	only available in paper copy currently
Balboa Park & Other	
Organization Documents	
	nsulting Services Report – presentation notes to BP Committee August 1, 2002.
	to determine anything further about the source and use of this effort at this time.]
	paparkconservancy.org/project/economic-impact-study/
September, 2017, Balboa Park	sapanteensen anapten <u>a, projecty soonemie impact staarji</u>
Conservancy and San Diego	
State University.	
	San Diego County Taxpayers Assn by CIC research, Inc., August 26, 2003
Zoo and Wild Animal Park on	
San Diego Regional Economy	
5 5 7	c1.squarespace.com/static/5af07fd050a54f8fc370c748/t/5b593f7503ce645f31d837b
	10050/201805+Final+Zoo+Economic+Impact+Study.pdf
,	m Society, The Umbrella Committee. Our Heritage, Our Resource, Our Future, Our
,	,,

PRIOR STUDIES (CONT.)

Governing Urban Park Conservancies	2009		A Review of Board Structure and Roles at Six Major City Park Conservancies. October, 2009. Funded by Legler Benbough Foundation
Linking the Park to the Bay	2008		Univ. of Okla & New School of Arch+ Design. Mike Stepner
Publications			
The High Cost of Free Parking, Donald Shoup, 2005, Planners Press, Chicago, IL	2005	N/A	San Diego Public Library
Design with Nature	1969		Ian L. McHarg, Doubleday & Co, Garden City, NY. San Diego Library Circuit
The RSVP cycles: creative processes in the human environment	1969		Lawrence Halprin, George Brazilier, N.Y., N.Y. San Diego Library Circuit
Parking Best Practices	2011		A review of zoning regulations and policies in select US and International Cities, NYC Dept. of City Planning, Transportation Division, 2011
Regional Parking Management Toolbox			SANDAG, Kimley Horn, Date unknown but post 2013.

Extractions and Comments from Various Reports

Official City of San Diego Documents

Balboa Park land use, circulation, and parking study, City Report to the Planning Commission 2004 Yes Report No. PC-04-042.

Appendix A, p. ii: Plans for the Zoo expansion indicate an increase in attendance of 33% by year 2020.

p.xiii: "... report clear and repeated incidents where the lack of transit access and the current lack of parking are a regular limitation on the use and scheduling of cultural and recreational activities."

p. xx: "The Planning Commission will be the only advisory body to take any action on this Study, in the form of authorization to initiate plan amendments." [MAKES ONE WONDER WHAT HAPPENED THEN.]

Attachment: Discovery Phase White Paper, p.6: Picture of Todd Gloria participating in the Workshop. [IT IS SAFE TO ASSUME THAT WHEREVER AM GLORIA WORKS NEXT, BALBOA PARK AND THE "LESSONS" OF THE 200-2006 STUDIES WILL BE ON HIS MIND.]

Balboa Park land use, circulation, and parking study, City Report to the Planning Commission 2004 Report No. PC-04-085. November 18, 2004.

P. 7 Recommendations in three groups. Longer term projects requiring further study and plan amendments. Anticipated to be completed within 10 years. Second group requires no plan amendments and smaller in scale require minimal or no additional funding. Short term 3 – 5 years. Third are longer term improvements will be addressed in future plan amendments.

PRIOR STUDIES (CONT.)

Balboa Park Organizations Documents

BP Community Forum White Paper 2002 BP Millennium Society, The Umbrella Committee. Our Heritage, Our Resource, Our Future, Our Stewardship

C3 Participated with concerned citizens to present a path forward, including updating the Master and Precise Plans. Then CM Toni Atkins spoke at length... "like the governance; and certainly the master plan update; and whatever we decide to do in terms of traffic circulation; a zoo proposal... has to include parking and traffic circulation whether we talk about the organ pavilion and parking there ... I really don't like to waste my time on plans that we're not going to use ... maintenance and deferred maintenance and the revenue stream." V, p.12, 15, 16, VI, 8.

"They found counter to people's expectations, that every park that has eliminated cars has increased it's safety and decreased its crime rate, because it turns out more people will be using the park if it's less dominated by cars. Peter Harnik [who was present], p.V,4.



Additional parking 97 more spaces

Low-Hanging Fruit (cont.)


We call this reachable "Low Hanging Fruit" – that which:

- Those efforts to undertake now to prepare for the next phase, "medium hanging fruit."
- Can be achieved with minimal financial resources, capital impact on the park, delay, and by building support within the community.



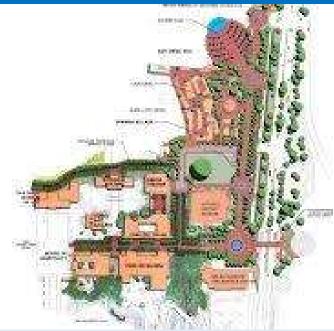
Low-Hanging Fruit

- After several quality comprehensive reports with similar findings as ours, it is apparent that funding sources, community support and political will and leadership remain a major hurdle in accomplishing the needed changes for parking and circulation in Balboa Park.
- The items that make impact on parking and circulation that cost less and are less constrained.



Garages

- Build the <u>approved</u> garage beneath Spreckels lot, and/or
- Build the <u>approved</u> underground parking garage at the **Promenade**, the initial plans for which have been funded by the San Diego Zoo, and/or...
- Build what are currently <u>conceptual</u> garages in Gold Gulch, Federal lot, and/or Inspiration Point





Improve Park Access

- Cover sections of Interstate 5 to reconnect the park to downtown and use some of the space for parking garages and usable parkland ("freeway lids");
- Install a "Balboa ParkTrolley Line," either rail or rubber-tired, between the downtown (San Diego Convention Center?) and Balboa Park;





Improve Park Access (Cont.)

- Improve park access by the Nolen Parkway and 6th Avenue.
- Extend access to the East Mesa via El Prado with new footbridge;
- Accommodate surge parking on the East Mesa.
- Strengthen the image of the Park with completion of the Gateway Project.

