#### SECTION 5 – POTENTIAL WATERSHED ACTIVITIES

#### 5.0 POTENTIAL WATERSHED ACTIVITIES

Based on the Watershed Prioritization and Activity Implementation Strategy presented in the previous sections, the City has identified a set of future potential watershed activities to be implemented. These watershed activities are further targeted to priority Sectors (Sectors 1 through 6) in these watersheds. The LID BMPs are also been targeted to sites owned by the City. These activities range from Tier I Outreach and Enforcement activities to Tier III Erosion and Sediment Control BMPs. The City will plan on implementing these potential watershed activities based on effectiveness assessments of projects implemented in the previous years (indicated in Section 4.0) and also implement additional watershed activities as needed to meet the TMDL requirements.

The Table 5-1 describes the future potential activities and the tentative implementation year. The table further defines required education activities and special studies leading to the design, operation, maintenance and effectiveness monitoring of these projects. The maps following the table present the future potential watershed activities by watershed. These maps show possible locations of future BMPs. The City is undergoing a property assessment of additional possible City-owned sites. In addition, the City will evaluate these possible other sites as part of the conceptual design process that includes a geotechnical investigation. The lists of activities shown on these maps are identified in the Map Activity Index provided before these maps.

The following tables are to be used as guidance and will require periodic modification based on available resources, results of site selection evaluation, findings from the effectiveness assessment of the initial watershed activities, and water quality and source studies completed to address results of the identified data gaps. These tables are therefore a working document that should be updated as these data become available.

YEAR	REQUIRED PERMIT ACTIVITIES	REQUIRED PERMIT EDUCATION ACTIVITIES	DESIGN AND O&M ACTIVITIES FOR PERMIT PROJECTS	SPECIAL STUDIES AND EFFECTIVENESS MONITORING ACTIVITIES
2007	<ul> <li>go Bay Watershed - Chollas</li> <li>1. Increase frequency and use vacuum type sweeping in targeted routes – one new truck and dedicated route in Sectors 1 &amp; 2</li> </ul>	<ol> <li>Conduct Outreach Activities in Target Street Sweeping Areas of Sectors 1 and 2</li> </ol>	<ul> <li>Design of additional Green Lot – Project #3A - porous pavements and bio- retention area – parking lot and green belt area – Memorial Park</li> <li>Designate inlet(s) – Project #12A- along aggressive street sweeping route in Sector 2 for pilot inlet insert trash separator device and bacteria filter BMP (Abtech)</li> </ul>	Conduct Baseline Effectiveness Assessment Monitoring for Street Sweeping
2008	<ol> <li>Conduct increased inspection and fact finding of top source groups for metals - metal related industries and auto related facilities in Sectors 1&amp; 2</li> <li>Conduct Trash Cleanups</li> <li>Implement pilot inlet trash separator device and bacteria filter BMP in area of aggressive street sweeping (Abtech Device) – Project #12A -Sector 2</li> </ol>	<ol> <li>Conduct pilot programs in residential areas where vacuum assisted street sweeping is being conducted – target behaviors related to bacteria/trash</li> <li>Conduct baseline survey of target residential areas where TMDL and Permit "Green Lot and Green Mall" projects are planned in Sectors 1 and 2.</li> <li>Initiate Pilot Programs for priority commercial sources - metal related industries and auto related facilities</li> </ol>	<ul> <li>Continue increased frequency and use of vacuum assisted street sweeper in Sectors 2 and 1.</li> <li>Complete Design of Green Lot Project #3 – porous pavements and bio- retention area – parking lot and green belt area (parking lot next to ocean view and 30<sup>th</sup> street in Sector 1)</li> <li>Complete Design of trash separation devices in target inlets along aggressive street sweeping route – Project #12- Sector 2</li> <li>Complete Design of Restoration and Bioretention Area at 30<sup>th</sup></li> </ul>	<ul> <li>Develop Watershed Activity Assessment Database and Tools.</li> <li>Coordinate with SUSMP Design Standards for LID and City Design Standards</li> <li>Conduct sampling to develop pollutograph for design storm</li> <li>Conduct Baseline Effectiveness Assessment Monitoring for Tier I and II activities</li> <li>Coordinate with Port on source study of auto related facilities</li> <li>Support product substitution campaigns targeting metals</li> </ul>

YEAR	REQUIRED PERMIT ACTIVITIES	REQUIRED PERMIT EDUCATION ACTIVITIES	DESIGN AND O&M ACTIVITIES FOR PERMIT PROJECTS	SPECIAL STUDIES AND EFFECTIVENESS MONITORING ACTIVITIES
			Street Canyon (Ash and Bancroft Streets) – Project #18	
2009	<ol> <li>Conduct increased inspection and fact finding of municipal facilities in Sectors 1&amp; 2</li> <li>Conduct Increase Inspections and fact finding in eating and drinking establishments in Sectors 1 &amp; 2</li> <li>Implement 'Green Lot' Project #3A– Porous pavement and infiltration vault in Memorial park – Sector 1</li> </ol>	<ol> <li>Continue pilot programs in residential areas where vacuum assisted street sweeping is being conducted – target behaviors related to bacteria/trash</li> <li>Conduct outreach and pilot programs in residential areas where TMDL and Permit "Green Lot and Green Mall" projects are planned in Sectors 1 and 2 – target bacteria/trash.</li> <li>Conduct Pilot Programs for priority commercial sources - metal related industries and auto related facilities – target behaviors related to metals</li> </ol>	<ul> <li>Continue increased frequency and use of vacuum assisted street sweeper in Sectors 2 and 1.</li> <li>Continue increased inspection of top source groups for metals - metal related industries and auto related facilities in Sectors 1&amp; 2</li> <li>O&amp;M of pilot trash separator device and bacteria filter – Project #12A</li> <li>Design of additional trash segregation and pilot inlet media filter BMP along route of aggressive street sweeping – Project #12B – Sector 2</li> </ul>	<ul> <li>Continue development of Database structure, Query tool and reporting tool.</li> <li>Conduct second year of sampling to develop pollutograph for design storm</li> <li>Conduct Effectiveness Assessment Monitoring</li> <li>Conduct source study in residential areas</li> <li>Continue support of product substitution targeting metals</li> </ul>
2010	<ol> <li>Implement Green Lot – Project #3 – porous pavements and bio-retention area – parking lot and green belt area (parking lot next to ocean view and 30<sup>th</sup> street in Sector 1)</li> <li>Implement trash separation devices in target inlets along aggressive street sweeping</li> </ol>	<ol> <li>Conduct outreach and pilot programs in residential areas where TMDL and Permit "Green Lot and Green Mall" projects are planned in Sectors 1 and 2 – target bacteria/trash.</li> <li>Complete Pilot Programs for priority commercial sources -</li> </ol>	<ul> <li>Continue increased frequency and use vacuum type sweeping in targeted routes – Third Year -one new truck and dedicated route</li> <li>Continue increased inspection of top source groups for metals - metal related industries and auto</li> </ul>	<ul> <li>Enter data and reformatting</li> <li>Continue Effectiveness Assessment Monitoring</li> <li>Continue product substitution initiatives</li> <li>Complete development of pollutograph for design storm</li> <li>Complete source study in residential areas (Sector 1)</li> </ul>

YEAR	REQUIRED PERMIT ACTIVITIES	REQUIRED PERMIT EDUCATION ACTIVITIES	DESIGN AND O&M ACTIVITIES FOR PERMIT PROJECTS	SPECIAL STUDIES AND EFFECTIVENESS MONITORING ACTIVITIES
	route – Project #12 - Sector 2 3. Implement restoration and bioretention area in 30 <sup>th</sup> Street Canyon (Ash & Bancroft Streets).	<ul> <li>metal related industries and auto related facilities – target behaviors related to metals</li> <li>3. Complete pilot programs in residential areas where vacuum assisted street sweeping is being conducted – target behaviors related to bacteria/trash</li> </ul>	<ul> <li>related facilities in Sectors 1&amp; 2</li> <li>Continue increased inspection and fact finding of municipal facilities in sectors 1&amp; 2</li> <li>Continue Increase Inspections and fact finding in eating and drinking establishments in Sectors 1 &amp; 2</li> <li>Maintain Green Lot – Project #3 – Memorial Park</li> <li>O&amp;M of pilot trash separator device and bacteria filter – Project #12A</li> <li>O&amp;M of trash separator devises in Sector 1 – Project #12</li> </ul>	
2011	<ol> <li>Modify codes to include baseline BMPs for top source groups – metals related industries and commercial auto related facilities – use feedback from Outreach Pilot Programs to emphasize the behaviors that have the highest probability of changing with highest reduction of impact</li> <li>Modified design standards for LID based on SUSMP design</li> </ol>	<ol> <li>Conduct pilot programs in residential areas where vacuum assisted street sweeping is being conducted – target behaviors related to bacteria/trash</li> <li>Initiated Pilot Programs for eating and drinking establishments in Sectors 1 and 2 – target behaviors related to bacteria</li> <li>Initiate Pilot Programs for Municipal facilities – Sectors</li> </ol>	<ul> <li>Continue increased inspection of top source groups for metals - metal related industries and auto related facilities in Sectors 1&amp; 2</li> <li>Continue increased inspection and fact finding of municipal facilities in Sectors 1&amp; 2</li> <li>Continue Increase Inspections and fact finding in eating and drinking</li> </ul>	<ul> <li>Enter data and Reformatting</li> <li>Continue Effectiveness Assessment Monitoring</li> <li>Continue – support existing product substitution initiatives and initiate work – groups for additional product substitution legislation. Evaluate potential for localized ban of products that increase trash in waters.</li> <li>Continue source study in residential areas - Sectors 2 &amp; 4</li> </ul>

YEAR	REQUIRED PERMIT ACTIVITIES	REQUIRED PERMIT EDUCATION ACTIVITIES	DESIGN AND O&M ACTIVITIES FOR PERMIT PROJECTS	SPECIAL STUDIES AND EFFECTIVENESS MONITORING ACTIVITIES
	<ul> <li>standards</li> <li>3. Add an additional vacuum type sweeper to targeted routes in Sectors 1 and 3</li> <li>4. Implement additional trash segregation and pilot inlet media filter devices along routes of aggressive street sweeping – Project #12B – Sector 2</li> </ul>	<ol> <li>1 and 2 – target metals, pesticides</li> <li>Initiate pilot programs in residential areas where green projects implemented – target behaviors related to runoff reduction and pesticide use</li> </ol>	establishments in Sectors 1 & 2 • Maintain Green Lot – Project #3 – Memorial Park	
Mission	<b>Bay Watershed – Tecolote Cre</b>	eek/Rose Canyon/Miramar		
2007		<ul> <li>Initiate baseline survey of target residential area for LID projects</li> </ul>	<ul> <li>Design of 'Green Street' – Project #1 - infiltration/vegetated strips and porous sidewalk on city street in residential area</li> </ul>	<ul> <li>Coordinate with copermittees on source study of eating and drinking establishments</li> <li>Initiate design and coordination for rain barrels at Rose Canyon Maintenance Yard.</li> </ul>
2008	<ol> <li>Conduct increased inspection of eating and drinking establishment in priority area and fact finding on current practices that may result in bacteria loading.</li> <li>Install Rain Barrels at Rose Canyon Maintenance Yard</li> <li>Trash Cleanups in Canyon Areas</li> </ol>	<ol> <li>Conduct baseline survey of target residential area for LID project and outreach</li> <li>Conduct baseline survey and initiate pilot program to target residential areas on activities that control bacteria loading</li> </ol>	<ul> <li>Design of 2 diversions and flap gates at Visitor's Center and Cudahy Creek         <ul> <li>CBI Grant</li> </ul> </li> <li>Design of Bacteria treatment BMP with gross pollutants removal and control of bacteria load Project #1a</li> </ul>	Coordinate with copermittees on source study of eating and drinking establishments

YEAR	REQUIRED PERMIT ACTIVITIES	REQUIRED PERMIT EDUCATION ACTIVITIES	DESIGN AND O&M ACTIVITIES FOR PERMIT PROJECTS	SPECIAL STUDIES AND EFFECTIVENESS MONITORING ACTIVITIES
2009	<ol> <li>Conduct increased inspections and fact funding – next 2 top source priorities</li> <li>Implement 'Green Street' – Project #1 -infiltration/vegetated strips and porous sidewalk on city street in residential area</li> <li>Trash Cleanups in Canyon Areas</li> </ol>	<ol> <li>Continue pilot program to target residential area for new LID project with focus on behaviors related to bacteria and water usage</li> <li>Conduct pilot program on eating and drinking establishments – targeting behaviors related to bacteria loading and water usage</li> </ol>	Design additional 'Green Street' – Project #2 - infiltration/vegetated strips and porous sidewalk on city street in residential area	<ul> <li>Coordinate with copermittees on source study of eating and drinking establishments</li> <li>Conduct baseline effectiveness monitoring</li> </ul>
2010	<ol> <li>Conduct increased inspections and fact funding – next 2 top source priorities</li> <li>Increase frequency and use vacuum type sweeping in targeted routes -1 new truck and dedicated route</li> <li>Implement 2 diversions and flap gates at Visitor's Center and Cudahy Creek – CBI Grant</li> <li>Implement Bacteria treatment BMP with gross pollutants removal and control of bacteria load Project #1a</li> </ol>	<ol> <li>Continue pilot program to target residential area for new LID project with focus on behaviors related to bacteria and water usage</li> <li>Conduct pilot program on eating and drinking establishments – targeting behaviors related to bacteria loading and water usage Continue pilot program to target residential area for new LID project with focus on behaviors related to bacteria and water usage</li> </ol>	<ul> <li>Maintain Existing Green Streets – Project #1</li> </ul>	<ul> <li>Coordinate with copermittees on source study of eating and drinking establishments</li> <li>Conduct effectiveness assessment monitoring</li> </ul>
2011	<ol> <li>Conduct increased inspections and fact finding of the next 2 source priorities (municipal facilities and auto related facilities)</li> </ol>	<ol> <li>Conduct outreach of revised codes to next source priorities -sector 1</li> <li>Conduct outreach of revised codes to next source priorities</li> </ol>	<ul> <li>Maintain Existing Green Streets – Project #1</li> <li>Maintain existing Bacteria treatment BMP with gross pollutants removal and</li> </ul>	Conduct effectiveness assessment monitoring

YEAR	REQUIRED PERMIT ACTIVITIES	REQUIRED PERMIT EDUCATION ACTIVITIES	DESIGN AND O&M ACTIVITIES FOR PERMIT PROJECTS	SPECIAL STUDIES AND EFFECTIVENESS MONITORING ACTIVITIES
	<ol> <li>Implement additional 'Green Street' – Project #2 - infiltration/vegetated strips and porous sidewalk on city street in residential area</li> </ol>	–Sector 2	<ul> <li>control of bacteria load Project #1a</li> <li>Second Year of Increase frequency and use vacuum type sweeping in targeted routes -1 new truck and dedicated route</li> </ul>	
Mission	Bay Watershed – La Jolla Sho	ores ASBS		
2007		<ul> <li>Initiate baseline survey of target residential community for LID</li> </ul>	<ul> <li>Design of four dry weather diversions per City Engineer Plan (Grant Funded)</li> </ul>	
2008	<ol> <li>Conduct increased inspection of eating and drinking establishment in priority area and fact finding on current practices that may result in bacteria loading</li> <li>Installation of 4 dry weather diversions – Consolidated Grant</li> </ol>	<ol> <li>Conduct baseline survey of target residential area for LID project and outreach</li> <li>Conduct baseline survey and outreach to target residential areas on activities that control bacteria loading and water use</li> </ol>	<ul> <li>Design remaining 2 diversions of dry weather flow or first flush effective on targeted areas – Project #4</li> <li>Design upgrades to Avenida de la Playa outfall and Culvert - Project #5</li> </ul>	<ul> <li>Conduct sampling to develop pollutograph for design storm (La Jolla shores ASBS)</li> <li>Coordinate with copermittees on source study of eating and drinking establishments and auto related facilities</li> <li>Conduct baseline effectiveness assessment monitoring</li> <li>Conduct sediment source and characterization study to develop approach to sediment reduction</li> <li>Conduct air deposition study to determine metals contribution</li> </ul>
2009	<ol> <li>Installation of dry weather diversions – Consolidated Grant</li> </ol>	<ol> <li>Conduct pilot programs of target residential area for LID project and outreach to target residential areas on activities</li> </ol>	<ul> <li>Maintain Dry Weather Diversions – Project #2</li> <li>Continue increased inspection of eating and</li> </ul>	<ul> <li>Conduct sampling to develop pollutograph for design storm (La Jolla shores ASBS)</li> <li>Coordinate with copermittees on</li> </ul>
	2. Conduct Increased Inspections of Auto-related facilities.	that control bacteria loading and runoff	drinking establishment in priority area and fact finding	source study of eating and drinking establishments and auto related

YEAR	REQUIRED PERMIT ACTIVITIES	REQUIRED PERMIT EDUCATION ACTIVITIES	DESIGN AND O&M ACTIVITIES FOR PERMIT PROJECTS	SPECIAL STUDIES AND EFFECTIVENESS MONITORING ACTIVITIES
2010	<ol> <li>Increase frequency and use vacuum type sweeping in targeted routes – 1 new truck and dedicated routes (La Jolla shores drive and collectors)</li> <li>Installation of dry weather diversions and upgrades to Ave. del la Playa diversion – CBI Grants</li> </ol>	<ol> <li>Conduct pilot programs of eating and drinking establishments on activities that control bacteria loading and runoff</li> <li>Conduct pilot programs of target residential area for LID project and outreach to target residential areas on activities that control bacteria loading and runoff</li> <li>Conduct pilot programs of eating and drinking establishments on activities that control bacteria loading and runoff</li> </ol>	<ul> <li>on current practices that may result in bacteria loading</li> <li>Maintain Dry Weather Diversions – Project #2</li> <li>Continue increased inspection of eating and drinking establishment in priority area and fact finding on current practices that may result in bacteria loading</li> </ul>	<ul> <li>facilities</li> <li>Conduct baseline effectiveness assessment monitoring</li> <li>Conduct sediment source and characterization study to develop approach to sediment reduction</li> <li>Continue to conduct air deposition study to determine metals contribution</li> <li>Coordinate with copermittees on source study of eating and drinking establishments and auto related facilities</li> <li>Conduct effectiveness assessment monitoring</li> </ul>

YEAR	REQUIRED PERMIT ACTIVITIES	REQUIRED PERMIT EDUCATION ACTIVITIES	DESIGN AND O&M ACTIVITIES FOR PERMIT PROJECTS	SPECIAL STUDIES AND EFFECTIVENESS MONITORING ACTIVITIES
2011	<ol> <li>Implement runoff reduction incentive program – rebate on smart irrigation systems</li> <li>Implement runoff reduction program and bacteria reduction program along Avenida del la Playa based on source study and pilot outreach activities – coordinate with businesses and provide incentives to reduce</li> </ol>	<ol> <li>Conduct pilot programs of target residential area for LID project and outreach to target residential areas on activities that control bacteria loading and runoff</li> <li>Conduct pilot programs of eating and drinking establishments on activities that control bacteria loading and runoff</li> </ol>	<ul> <li>Maintain Dry Weather Diversions – Project #2</li> <li>Continue increased inspection of eating and drinking establishment in priority area and fact finding on current practices that may result in bacteria loading</li> <li>Second Year - Increase frequency and use vacuum type sweeping in targeted routes – 1 new truck and dedicated routes (La Jolla shores drive and collectors)</li> </ul>	<ul> <li>Coordinate with copermittees on source study of eating and drinking establishments and auto related facilities</li> <li>Conduct effectiveness assessment monitoring</li> </ul>

YEAR	REQUIRED PERMIT ACTIVITIES	REQUIRED PERMIT EDUCATION ACTIVITIES	DESIGN AND O&M ACTIVITIES FOR PERMIT PROJECTS	SPECIAL STUDIES AND EFFECTIVENESS MONITORING ACTIVITIES
San Die	go River Watershed			
2007		<ul> <li>Initiate baseline surveys of target residential areas</li> </ul>		
2008	<ol> <li>Conduct Increased Inspections and Fact Finding of Eating and Drinking Establishments in prioritized area to identify and address practices that may result in bacteria loading.</li> <li>Conduct increased inspection of animal facilities in priority area to identify and address practices that may result in bacteria loading.</li> <li>Trash Cleanups</li> </ol>	<ol> <li>Conduct Baseline Surveys of Target Residential Areas for activities that may result in bacteria loading</li> <li>Conduct baseline surveys of target community and businesses for sediment</li> </ol>	<ul> <li>Design Erosion and sediment Control BMPs for erosion control – Project #2.</li> </ul>	<ul> <li>Conduct Source Survey and update inventory Coordinate with other Copermittees on Source Studies</li> <li>Initiate sediment source study and integrate with hydro-modification program</li> <li>Identify restoration opportunities that can be linked to sediment control and hydro-modification projects.</li> </ul>
2009	<ol> <li>Conduct Increased Inspection and Fact Finding of Commercial Landscaping and Golf Courses – target sediment</li> <li>Conduct Increased Inspection and Fact Finding of Projects Subject to SUSMPS and Municipal Facilities (parks) – target sediment</li> <li>Trash Cleanups</li> </ol>	<ol> <li>Continue to Conduct Baseline Surveys of Target Residential Areas for bacteria loading</li> <li>Continue to Conduct baseline surveys of target community and businesses for sediment</li> </ol>	<ul> <li>Continue Increased Inspections and Fact Finding of Eating and Drinking Establishments in prioritized areas to identify and address practices that may result in bacteria loading.</li> <li>Continue increased inspection of animal facilities in priority area to identify and address practices that may result in bacteria loading.</li> <li>Design Green Mall – Project #3</li> </ul>	<ul> <li>Conduct Source Survey and update inventory Coordinate with other Copermittees on Source Studies</li> <li>Conduct sediment source study and integrate with hydro-modification program</li> <li>Identify restoration opportunities that can be linked to sediment control and hydro-modification projects.</li> </ul>
2010	1. Expand Increased Inspection of Commercial Landscaping, Golf	1. Conduct outreach of Target Residential Area where runoff	<ul> <li>Continue Increased Inspections and Fact</li> </ul>	<ul> <li>Conduct Source Survey and update inventory</li> </ul>

Table 5-1. Summary of Current and Potential Future Permit Watershed Activities
City of San Diego

YEAR	REQUIRED PERMIT ACTIVITIES	REQUIRED PERMIT EDUCATION ACTIVITIES	DESIGN AND O&M ACTIVITIES FOR PERMIT PROJECTS	SPECIAL STUDIES AND EFFECTIVENESS MONITORING ACTIVITIES
	Courses, Projects Subject to SUSMPs and Municipal Facilities – target sediment 2. Install 2 Erosion and sediment Control BMPs for erosion control – Project #2. 3. Implement Runoff Reduction program in target community and commercial area - Provide incentives for use of weather- based irrigations systems and zero-scapes	reduction program will be initiated – target behaviors that lead to over-irrigation and urban runoff 2. Conduct pilots on golf courses, parks, and commercial landscaping – target behaviors that lead to sediment loading 3. Outreach to Community for "Green Mall" – target behaviors that lead to over irrigation.	<ul> <li>Finding of Eating and Drinking Establishments in prioritized area to identify and address practices that may result in bacteria loading.</li> <li>Continue increased inspection of animal facilities in priority area to identify and address practices that may result in bacteria loading.</li> <li>Continue Increased Inspection and Fact Finding of Commercial Landscaping and Golf Courses – target sediment</li> <li>Continue Increased Inspection and Fact Finding of Projects Subject to SUSMPS and Municipal Facilities (parks) – target sediment</li> <li>Design of restoration project that also addresses sediment control and hydro- modification.</li> </ul>	<ul> <li>Coordinate with other Copermittees on Source Studies</li> <li>Conduct sediment source study and integrate with hydro-modification program</li> <li>Identify additional restoration opportunities that can be linked to sediment control and hydro- modification projects.</li> </ul>
2011	<ol> <li>Expand Increased Inspection of Commercial Landscaping, projects subject to SUSMPS, Golf Courses and Municipal Facilities</li> <li>Implement Green Mall – porous pavement and Bioretention</li> </ol>	<ol> <li>Conduct pilots at eating and drinking establishments and animal facilities that target behaviors that lead to bacteria loading</li> <li>Conduct outreach of Target Residential Area where runoff</li> </ol>	<ul> <li>Maintain 2 Erosion and sediment Control BMPs for erosion control – Project #1.</li> <li>Continue Increased Inspections where effective</li> <li>Continue runoff reduction</li> </ul>	<ul> <li>Complete Source Survey and update inventory</li> <li>Coordinate with other Copermittees on Source Studies</li> <li>Complete sediment source study and integrate with hydro-modification program</li> </ul>

YEAR	REQUIRED PERMIT ACTIVITIES	REQUIRED PERMIT EDUCATION ACTIVITIES	DESIGN AND O&M ACTIVITIES FOR PERMIT PROJECTS	SPECIAL STUDIES AND EFFECTIVENESS MONITORING ACTIVITIES
	area – Project #3	<ul> <li>reduction program will be initiated – target behaviors that lead to over-irrigation and urban runoff</li> <li>3. Conduct pilots on golf courses, parks and commercial landscaping – target behaviors that lead to sediment loading</li> <li>4. Outreach to Community for "Green Mall" – target behaviors that lead to over irrigation.</li> </ul>	program – incentives for weather-based irrigation systems and zero-scapes	<ul> <li>Identify additional restoration opportunities that can be linked to sediment control and hydro- modification projects.</li> </ul>
Los Per	asquitos Watershed			
2007		<ul> <li>Initiate baseline survey of priority residential area for bacteria related activities (dog waste, landscaping, trash management, nuisance flows)</li> </ul>		
2008	<ol> <li>Conduct increased inspection of eating and drinking establishment in priority area and fact finding on current practices that may result in bacteria loading</li> <li>Conduct increased inspection of animal related facilities in priority area and fact finding on current practices that may result in bacteria loading</li> <li>Trash Cleanups</li> </ol>	<ol> <li>Conduct baseline survey of priority residential area for bacteria related activities (dog waste, landscaping, trash management, nuisance flows)</li> <li>Conduct baseline survey of commercial landscaping and conduct outreach in priority drainage area of planned sediment control BMPs targeting activities that lead to sediment loading</li> </ol>	<ul> <li>Design Erosion and sediment Control BMP Projects (2) in prioritized area – Project #1</li> </ul>	<ul> <li>Conduct survey and update source inventory of eating and drinking facilities and animal related facilities in priority areas – data entry</li> <li>Coordination w/ other Copermittees on Source Studies – Animal Related Facilities</li> <li>Study of Sedimentation sources and coordination with hydromodification program to prioritize projects</li> <li>Development of Erosion and Sediment Control and Peak Flow Management Program – Include study of restoration opportunities that</li> </ul>

YEAR	REQUIRED PERMIT ACTIVITIES	REQUIRED PERMIT EDUCATION ACTIVITIES	DESIGN AND O&M ACTIVITIES FOR PERMIT PROJECTS	SPECIAL STUDIES AND EFFECTIVENESS MONITORING ACTIVITIES
2009	<ol> <li>Conduct Increase Inspections of Commercial Landscaping, Golf Courses, and Municipal facilities in priority area and fact finding on current practices that may result in sediment loading</li> <li>Trash Cleanups</li> </ol>	<ol> <li>Continue baseline and conduct pilot studies to residence in prioritized area for bacteria related activities (dog waste, landscaping, trash management, nuisance flows)</li> <li>Continue baseline survey of residences and commercial landscaping and conduct pilots in priority drainage area for behaviors that lead to sediment load.</li> </ol>	Design of "Green Mall" Project #5	<ul> <li>can be combined with peak flow management projects</li> <li>Conduct Survey and update inventory of eating and drinking facilities, animal related facilities, commercial landscape facilities in priority areas</li> <li>Source Study for Bacteria Loading to Verify Prioritized Sources</li> <li>Continue Study of Sedimentation Issues and Prelim. Design of Erosion and Sediment Control and Peak Flow Management Project to address sediment load to creek – stabilize areas of canyons and provide retention basin within City property – combine with possible restoration opportunities</li> <li>Conduct Baseline Effectiveness Monitoring of Community targeted for Rain Barrel Project and outreach for bacteria and sediment load activities</li> <li>Conduct baseline effectiveness monitoring of Erosion and sediment Control BMP to measure sediment removal and to assess bacteria re-</li> </ul>
2010	<ol> <li>Install Erosion and sediment Control BMP Projects (2) in prioritized area to reduce sediment load – device and maintenance to also address bacteria re-growth issues – Project #1</li> </ol>	<ol> <li>Conduct outreach in targeted residential community on low impact approaches using rain barrels and low impact gardening</li> <li>Conduct outreach to eating and drinking establishments</li> </ol>		<ul> <li>growth addressed.</li> <li>Continue to conduct Survey and update inventory of priority sources - eating and drinking facilities, animal related facilities, commercial landscape facilities, municipal facilities in priority areas</li> <li>Conduct Effectiveness Assessment</li> </ul>

YEAR	REQUIRED PERMIT ACTIVITIES	REQUIRED PERMIT EDUCATION ACTIVITIES	DESIGN AND O&M ACTIVITIES FOR PERMIT PROJECTS	SPECIAL STUDIES AND EFFECTIVENESS MONITORING ACTIVITIES
	<ol> <li>Expand Increased Inspections of Animal Facilities, Eating and Drinking Establishments in additional prioritized areas to reduce bacteria loading</li> <li>Implement Rain Barrels/Low Impact Garden Project in Target Residential Area (approximately 250 residences) to reduce flows (peak discharge) and sediment/ bacteria loading – Project #3</li> </ol>	<ul> <li>and Commercial Landscaping on new codes and program of increased inspections</li> <li>3. Conduct outreach to community for proposed "Green Mall" project</li> </ul>		Monitoring of Community targeted for Rain Barrel Project and outreach for bacteria and sediment load activities
2011	<ol> <li>Expand increased inspection of commercial landscaping, municipal facilities and golf courses in additional target areas to reduce sediment load</li> <li>Implementation of "Green Mall" project in prioritized area at a location that includes commercial development – Project #5</li> </ol>	<ol> <li>Continue to conduct outreach in targeted residential community on low impact approaches using rain barrels and low impact gardening</li> <li>Continue to conduct outreach to eating and drinking establishments and Commercial Landscaping on new codes and program of increased inspections</li> </ol>	<ol> <li>Maintain Erosion and sediment Control BMP Projects (2) in prioritized area to reduce sediment load – device and maintenance to also address bacteria re-growth issues – Project #1</li> </ol>	<ul> <li>Conduct Effectiveness Assessment Monitoring of Community targeted for Rain Barrel Project (Project #3) and outreach for bacteria and sediment load activities</li> <li>Conduct Effectiveness Assessment Monitoring of Sediment Control Project #4 to measure load reduction achieved.</li> </ul>
	guito Watershed			
2007		<ul> <li>Initiate baseline survey of priority residential area for bacteria related activities (dog waste, landscaping, trash management, nuisance flows)</li> </ul>		
2008	<ol> <li>Conduct increased inspection of eating and drinking establishment in priority area and fact finding on current</li> </ol>	<ol> <li>Conduct baseline survey of priority residential area for bacteria related activities (dog waste, landscaping, trash</li> </ol>	<ul> <li>Conduct study and design bacteria load reduction project in target drainage area – debris and Trash</li> </ul>	<ul> <li>Conduct survey and update source inventory of eating and drinking facilities and animal related facilities in priority areas – data entry</li> </ul>

YEAR	REQUIRED PERMIT ACTIVITIES	REQUIRED PERMIT EDUCATION ACTIVITIES	DESIGN AND O&M ACTIVITIES FOR PERMIT PROJECTS	SPECIAL STUDIES AND EFFECTIVENESS MONITORING ACTIVITIES
	practices that may result in bacteria loading 2. Trash Cleanups	<ul> <li>management, nuisance flows)</li> <li>2. Conduct baseline survey of commercial landscaping regarding behaviors that lead to sediment loading and conduct outreach in priority drainage area of planned sediment control BMPs</li> </ul>	<ul> <li>segregation Devices with Aggressive Street</li> <li>Sweeping and increased</li> <li>removal from streets –</li> <li>Project #1</li> <li>Design of Bacteria</li> <li>Treatment BMP Project #2</li> <li>to address bacteria load to</li> <li>creek</li> </ul>	<ul> <li>Coordination w/ other Copermittees on Source Studies – Eating and Drinking Establishment</li> <li>Prelim. Design of Bacteria Treatment BMP Project</li> </ul>
2009	<ol> <li>Conduct Increase Inspections of Commercial Landscaping, Golf Courses, and Municipal facilities in priority area and fact finding on current practices that may result in nutrient loading</li> <li>Expand Increased Inspections of Animal Facilities, Eating and Drinking Establishments in additional prioritized areas to reduce bacteria and nutrient loading</li> </ol>	<ol> <li>Continue baseline and conduct pilots in prioritized residential areas for bacteria related activities (dog waste, landscaping, trash management, nuisance flows)</li> <li>Conduct baseline survey of commercial landscaping, golf courses, and municipal facility and conduct pilot studies in priority drainage area. Conduct outreach – target behaviors that lead to nutrient loading and over-irrigation</li> </ol>		<ul> <li>Conduct Survey and update inventory of eating and drinking facilities, animal related facilities, commercial landscape facilities in priority areas</li> <li>Data Entry for Effectiveness Assessment of Outreach Programs</li> <li>Data Entry for Effectiveness of Increased Inspections.</li> <li>Conduct Study of runoff reduction program to be initiated in 2011 – Project #3.</li> <li>Conduct Baseline Effectiveness Monitoring of Community targeted for Runoff Reduction program using weather-based irrigation controls and zero-scapes.</li> </ul>
2010	<ol> <li>Implement bacteria load reduction project in target drainage area – debris and Trash segregation Devices with Aggressive Street Sweeping and increased removal from streets – Project #1</li> <li>Install Bacteria Treatment BMP</li> </ol>	<ol> <li>Conduct outreach in targeted residential community on low impact approaches using low impact gardening and weather-based irrigation controllers.</li> <li>Conduct pilot programs for eating and drinking</li> </ol>	<ul> <li>Design of Project #4 - Bacteria Treatment BMP Project to address bacteria load to creek</li> </ul>	<ul> <li>Continue to conduct Survey and update inventory of priority sources - eating and drinking facilities, animal related facilities, commercial landscape facilities, municipal facilities in priority areas</li> <li>Data Entry for Effectiveness Assessment of Outreach Programs</li> </ul>

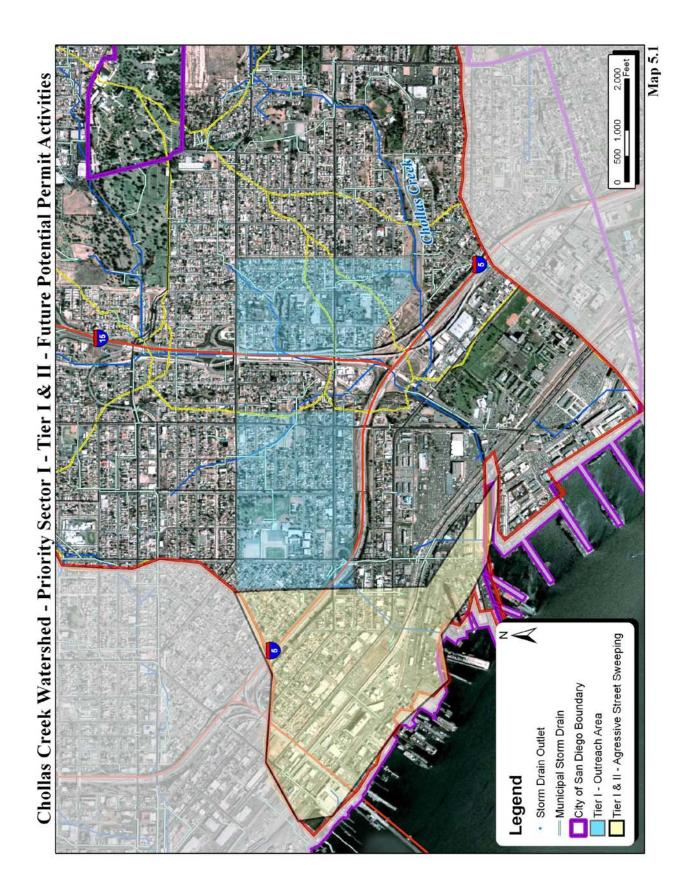
YEAR	REQUIRED PERMIT ACTIVITIES	REQUIRED PERMIT EDUCATION ACTIVITIES	DESIGN AND O&M ACTIVITIES FOR PERMIT PROJECTS	SPECIAL STUDIES AND EFFECTIVENESS MONITORING ACTIVITIES
	Project #2 in prioritized area to reduce bacteria load.	establishments targeting behaviors that lead to bacteria loading and nuisance flows		<ul> <li>Data Entry for Effectiveness of Increased Inspections.</li> <li>Conduct Effectiveness Assessment Monitoring of bacteria Control (Project #2) to measure load reduction achieved.</li> </ul>
2011	<ol> <li>Expand increased inspection of commercial landscaping, municipal facilities and golf courses in additional target areas to reduce nutrient load</li> <li>Implement Runoff Reduction Program – Provide \$500 Rebate on Weather-Based Irrigation Systems – IT Controllers – Approx. 100 homes to reduce dry weather flows and bacteria loading – Project #3</li> </ol>	<ol> <li>Continue to conduct outreach in targeted residential community on low impact approaches using weather- based irrigation controller and low impact gardening</li> <li>Continue to conduct pilot programs for eating and drinking establishments targeting behaviors that lead to bacteria loading and nuisance flows</li> <li>Conduct pilots on Commercial Landscaping on new codes and program of increased inspections</li> </ol>	<ul> <li>Maintain Projects #1 and #2         <ul> <li>Trash segregation Devices with Aggressive Street Sweeping and Bacteria Treatment BMP Project</li> </ul> </li> </ul>	<ul> <li>Conduct Effectiveness Assessment Monitoring of Community targeted for Runoff Reduction program using weather-based irrigation controls and zero-scapes – Project #3</li> <li>Conduct Effectiveness Assessment Monitoring of bacteria Control Project #2 to measure load reduction achieved.</li> <li>Data Entry for Effectiveness Assessment of Outreach Programs</li> <li>Data Entry for Effectiveness of Increased Inspections.</li> </ul>
	Watershed			
2007				
2008	<ol> <li>Conduct Increased Inspections and Fact Finding of Auto- Related Facilities in Prioritized Area to determine potential source and identify and address practices that are resulting in pollutant loading (metals &amp; TSS).</li> <li>Conduct Increased Inspections</li> </ol>	<ol> <li>Conduct baseline and outreach to community where aggressive street sweeping planned.</li> <li>Conduct baseline survey of priority residential area for bacteria related activities (dog waste, landscaping, trash management, nuisance flows)</li> </ol>	<ul> <li>Design of trash segregation devices on select section of proposed aggressive street sweeping - Project #1</li> </ul>	<ul> <li>Conduct survey and update source inventory of Auto-related facilities in priority areas – data entry</li> <li>Conduct survey and update source inventory of eating and drinking establishments – data entry</li> <li>Data Entry for Effectiveness Assessment of Outreach Programs</li> <li>Data Entry for Effectiveness of</li> </ul>

YEAR	REQUIRED PERMIT ACTIVITIES	REQUIRED PERMIT EDUCATION ACTIVITIES	DESIGN AND O&M ACTIVITIES FOR PERMIT PROJECTS	SPECIAL STUDIES AND EFFECTIVENESS MONITORING ACTIVITIES
2009	<ul> <li>and Fact Finding of Eating and Drinking Establishments in prioritized area to identify and address practices that may result in bacteria loading.</li> <li>1. Expand Increased Inspections</li> </ul>	<ol> <li>Continue to conduct baseline</li> </ol>	Design of "Green Mall"	<ul> <li>Increased Inspections.</li> <li>Conduct survey and update source</li> </ul>
	<ul> <li>and Fact Finding of Auto- related facilities in Prioritized Area to determine potential source and identify and address practices that are resulting in pollutant loading (metals and TSS).</li> <li>Expand Increased Inspections and Fact Finding of Eating and Drinking Establishments in prioritized area to identify and address practices that may result in bacteria loading.</li> </ul>	<ul> <li>and outreach to community where aggressive street sweeping planned.</li> <li>Continue to conduct baseline survey of priority residential area for bacteria related activities (dog waste, landscaping, trash management, nuisance flows</li> </ul>	project located in industrial area – targeted at auto- related businesses and reduction of metals Project #2	<ul> <li>inventory of Auto-related facilities in priority areas – data entry</li> <li>Conduct survey and update source inventory of eating and drinking establishments – data entry</li> <li>Data Entry for Effectiveness Assessment of Outreach Programs</li> <li>Data Entry for Effectiveness of Increased Inspections.</li> </ul>
2010	<ol> <li>Implement Aggressive Street Sweeping in Prioritized Sector – Project #4</li> <li>Install trash segregation devices on select section of proposed aggressive street sweeping – Project #1</li> </ol>	<ol> <li>Continue outreach to community where aggressive street sweeping implemented and conduct outreach of priority residential area for bacteria related activities (dog waste, landscaping, trash management, nuisance flows</li> <li>Conduct pilot on auto-related facilities targeting behavior that leads to metals loading</li> </ol>		<ul> <li>Conduct survey and update source inventory of Auto-related facilities in priority areas – data entry</li> <li>Conduct survey and update source inventory of eating and drinking establishments – data entry</li> <li>Data Entry for Effectiveness Assessment of Outreach Programs</li> <li>Data Entry for Effectiveness of Increased Inspections.</li> </ul>

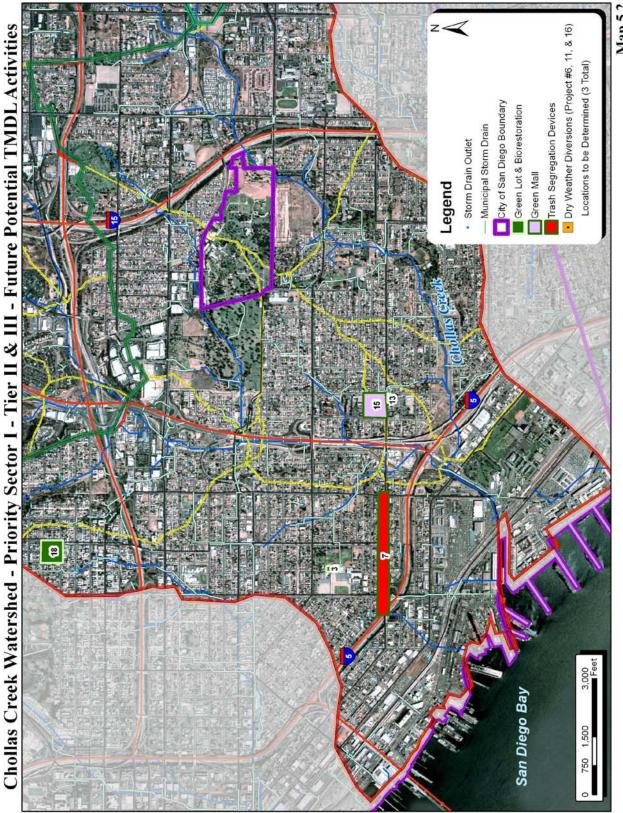
YEAR	REQUIRED PERMIT ACTIVITIES	REQUIRED PERMIT EDUCATION ACTIVITIES	DESIGN AND O&M ACTIVITIES FOR PERMIT PROJECTS	SPECIAL STUDIES AND EFFECTIVENESS MONITORING ACTIVITIES
2011	<ol> <li>Implementation of "Green Mall" project – Project #2</li> <li>Conduct increase inspections of Municipal facilities</li> </ol>	<ol> <li>Conduct outreach to community and businesses where the "green mall" project located in industrial area – targeted at auto-related businesses and reduction of metals.</li> <li>Implement outreach to auto- related facilities, eating and drinking establishments and municipal facilities of new codes.</li> </ol>	<ul> <li>O&amp;M of trash segregation devises – Project #1</li> <li>Continue aggressive street sweeping- Project #4</li> </ul>	<ul> <li>Data Entry for Effectiveness Assessment of Outreach Programs</li> <li>Data Entry for Effectiveness of Increased Inspections.</li> <li>Data Entry for Green Mall and Street Sweeping Activities.</li> </ul>

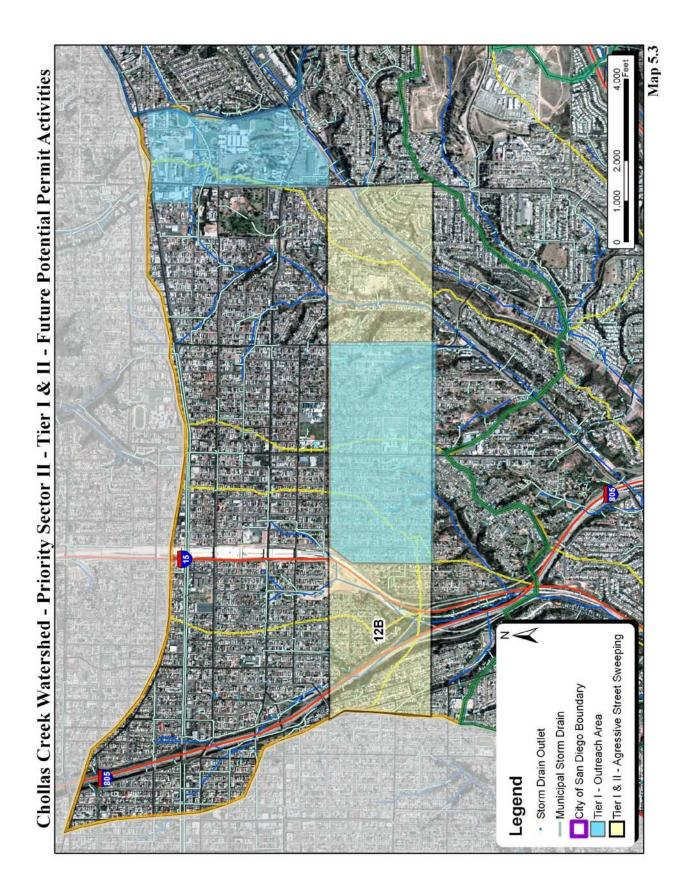
#### San Diego Bay Watershed Management Area - Chollas Creek Watershed

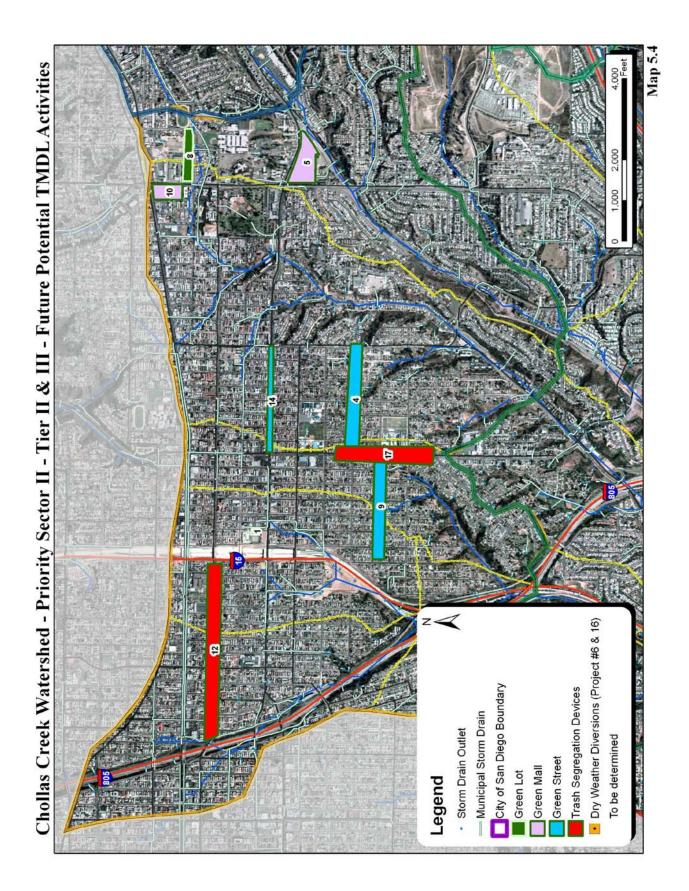
			San Diego Bay Watershed -	San Diego Bay Watershed - Chollas Creek - Map Activity Index			
Tier	Map	Project #	Type of Project	Address	Property owner	Current Use	Start Year
Tier I	4.1		Outreach for Green Mall	Sector 1			2007
Tier I	5.1		Outreach for Trash Segregation	Sector 1			2010
Tier I	5.3		Outreach for Green Mall and Green Lot	Sector 1			2010
Tier I	5.1		Outreach for Trash Segregation	Sector 1			2010
Tier I	5.1		Outreach for Green Mall and Green Lot	Sector 2			2010
Tier II	4.1		Street Sweeping	Sector 1	NA	Street	2007
Tier II	4.5		Street Sweeping	Sector 2	NA	Street	2007
Tier II	5.1		Street Sweeping	Sector 1	AN	Street	2010
Tier II	5.4	1	Green Lot	41st, University - Polk (Sector 2)		Parking Lot	2010
Tier II	4.2	2	Green Mall	Dalbergia St. (Sector 1)	City	Street	2009
Tier II	4.2	3A	LID Infiltration Project	Oceanview & 30th (Sector 1)	City	Memorial Park	2009
Tier II	4.2	3	Green Lot	Oceanview & 30th (Sector 1)	City	Parking Lot	2010
Tier II	5.4	4	Green Street	Highland Ave. (Sector 2)	City	Street	2010
Tier II	5.4	5	Green Mall	54th St (Sector 2)		Commercial	2010
Tier II	5.4	∞	Green Lot	54th St. (Sector 2)	City	Parking Lot	2011
Tier II	5.4	6	Green Street	Myrtle Ave (Sector 2)	City	Street	2011
Tier II	5.4	10	Green Mall	North 54th St. (Sector 2)		Commercial	2011
Tier II	5.3	12B	Street Sweeping (New Vac Truck)	Sector 2	City	Street	2011
Tier II	5.2	13	Green Lot	National Ave (Sector 1)	City	Parking Lot	2011
Tier II	5.4	14	Green Street	University Ave (Sector 2)	City	Street	2011
Tier II	5.2	15	Green Mall	National Ave (Sector 1)	City	Commercial	2011
Tier III	5.2	9	Diversions	Sector 1	AN	Storm Drain	2010
Tier III	5.4	9	Diversions	Sector 2	AN	Storm Drain	2010
Tier II	5.2	7	Trash Segregation	National & 28th (Sector 1)	City	Street	2010
Tier III	5.2	11	Diversions	Sector 1	NA	Storm Drain	2011
Tier III	5.2	11	Diversions	Sector 2	NA	Storm Drain	2011
Tier II	5.4	12	Trash Segregation	Orange Ave (Sector 2)		Street	2010
Tier II	5.4	12A	Trash Segregation	Abtech(Hillcrest Avenue) Sector 2	City	Street	2008
Tier III	5.2	16	Diversions	Sector 1	NA	Storm Drain	2011
Tier III	5.4	16	Diversions	Sector 2	NA	Storm Drain	2011
Tier II	5.4	17	Trash Segregation	Fairmount Ave. (Sector 2)	City	Street	2011
Tier II	5.2	18	LID Infiltration Project	Ash & Bancroft St	City	Commercial	2010
* Yellow H	lighlighted Proj	Yellow Highlighted Projects indicate Permit Acti	ermit Activities				
* Non Higł	hlighted Zone ii	* Non Highlighted Zone indicate TMDL Activities	Activities				
*Green Hi	Green Highlighting indicates Initial	ates Initial Activities	rities				
*Orange H	Orange Highlighting indicates	icates Future Potential	otential Activities				
						1	1



5-20









#### SECTION 5 – POTENTIAL WATERSHED ACTIVITIES

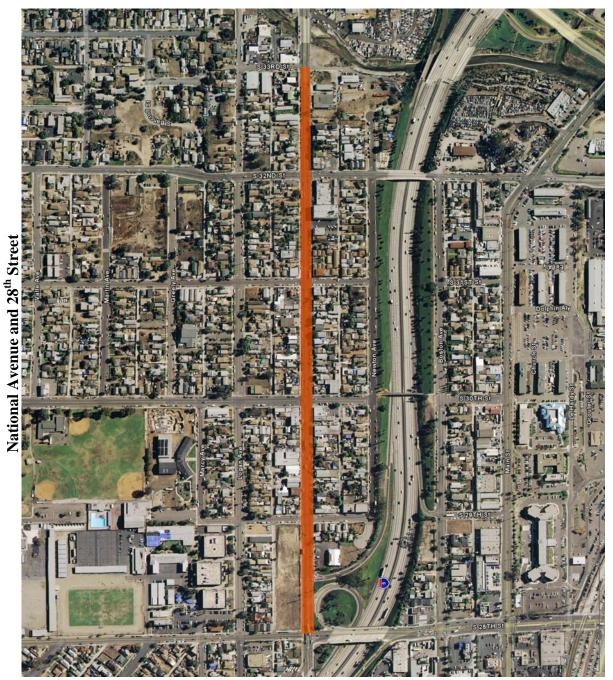




**Map 5.7** 







#### **SECTION 5 – POTENTIAL WATERSHED ACTIVITIES**

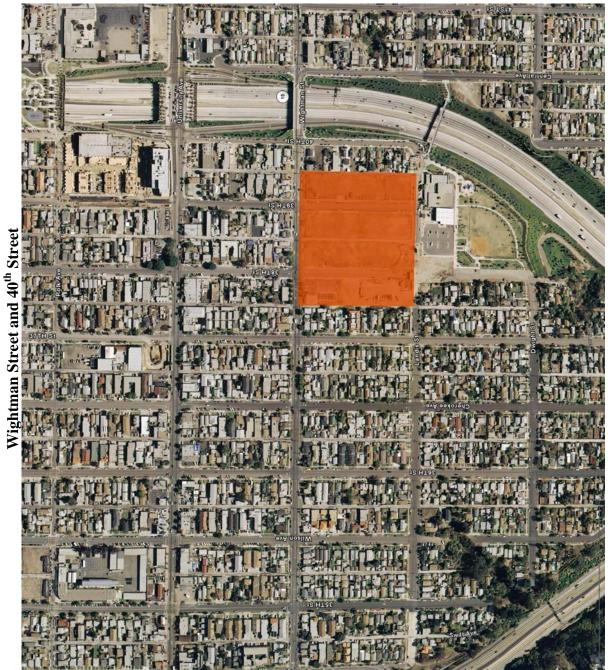


National Avenue and 35<sup>th</sup> Street





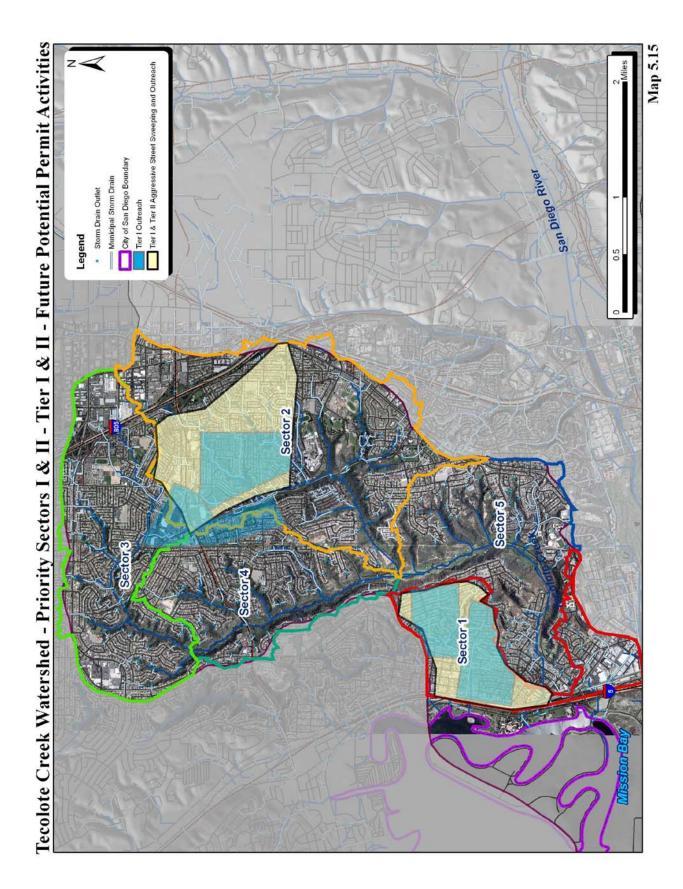
#### SECTION 5 – POTENTIAL WATERSHED ACTIVITIES

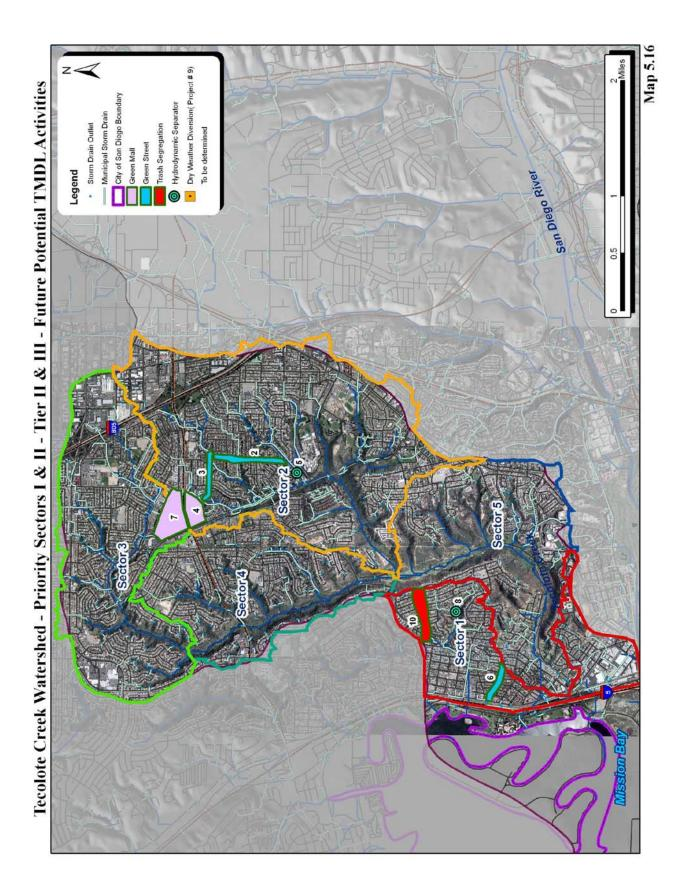


#### Mission Bay Watershed Management Area - Tecolote Creek Watershed

Tier	Map	Project #	Type of Project	ype of Project Address Prope	<b>Property owner</b>	Current Use	Start Year
Tier I	4.8		Outreach for Green Street	Sector 2			2008
Tier I	5.15		Outreach for Green Street	Sector 2			2010
Tier I	5.15		Outreach for Trash Segregation	Sector 1			2010
Tier I	5.15		Outreach for Green Mall	Sector 1			2010
Tier I	5.15		Outreach for Green Street	Sector 1			2010
Tier I	4.8	11	Rain Barrels	Rose Canyon	City	Maintenance Yard	2008
Tier II	5.15		Street Sweeping	Sector 1	City	Street	2010
Tier II	5.15		Street Sweeping	Sector 2	City	Street	2011
Tier II	4.9	1	Green Street	Mt. Abernathy	City	Street	2009
Tier II	5.16	2	Green Street	Auberndale Ave (sector 2)	City	Street	2011
Tier II	5.16	с	Green Street	Mt Aguilar Ave (sector 2)	City	Street	2010
Tier II	5.16	4	Green Mall	Balboa & Genesee (sector 2)		Commercial	2010
Tier II	5.16	9	Green Street	Chicago (sector 1)	City	Street	2011
Tier II	5.16	7	Green Mall	Balboa & Genesee N (sector 2)		Commercial	2011
Tier III	5.16	8	Erosion and Sediment Control	Sector 1	NA	Storm Drain	2011
Tier III	4.9		Trash Cleanups	Sector 2	NA		2009
Tier III	5.16	5	Erosion and Sediment Control	Sector 2	NA	Storm Drain	2010
Tier III	5.16	6	Diversions	Visitors Center	NA	Storm Drain	2010
Tier III	5.16	6	Diversions	Cudahy Creek	NA	Storm Drain	2010
Tier III	5.16	10	Trash Segregation	Huxley (sector 1)	City	Street	2011
* Yellow F	Highlighted F	Yellow Highlighted Projects indicate Perm	cate Permit Activities				
* Non Hig	hlighted Zor	* Non Highlighted Zone indicate TMDL Activ	MDL Activities				
*Green H	ighlighting in	*Green Highlighting indicates Initial Activitie	al Activities				
*Orange h	<b>Highlighting</b>	*Orange Highlighting indicates Future Poter	ture Potential Activities				

#### SECTION 5 – POTENTIAL WATERSHED ACTIVITIES



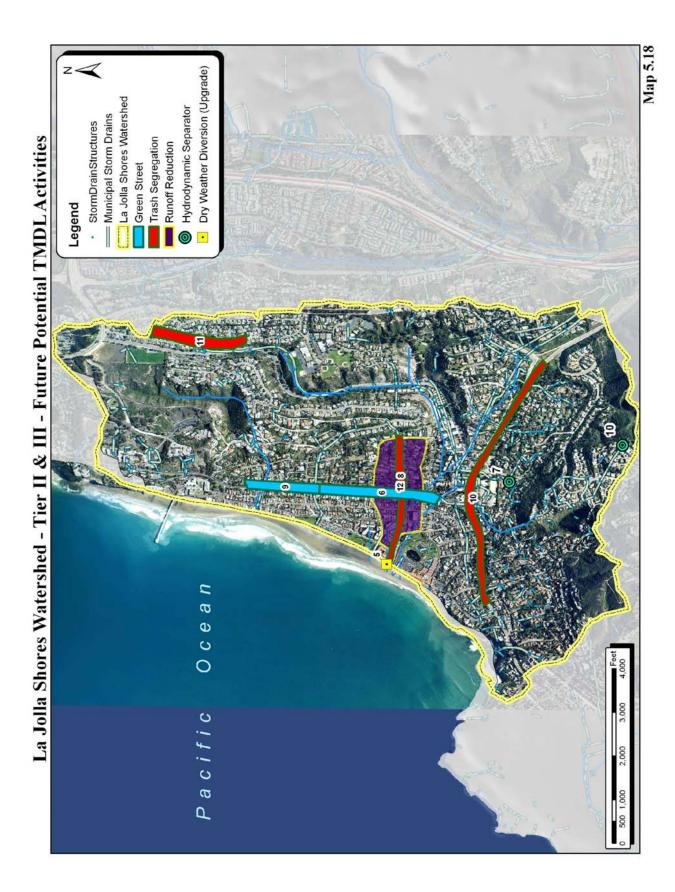


### Mission Watershed Management Area – La Jolla Shores ASBS Watershed

CondentCondentCondentCondentLa JollaLa JollaStreet2010La JollaEristMAStreet2011First Half Kellogg parking lotCityParking Lot2008Erist Half Kellogg parking lotCityParking Lot2008Scond Half Kellogg parking lotCityStreet2011Jolla Shores/Torrey PinesCityStreet2011La Jolla Shores/Torrey PinesCityStreet2011La Jolla Shores/Torrey PinesCityStreet2011Jolla Shores/Torrey PinesCityStreet2011Jolla Shores/Torrey PinesResidential CommunityStreet2011Avenida De La PlayaResidential CommunityResidences2011Jolla Shores/Torrey PinesNAStorm Drain2008La Jolla Beach & Tennis ClubNAStorm Drain2008La Jolla ShoresNAStorm Drain2009La Jolla ShoresNAStorm	Map Project #	Proje	ct #		Mission Bay Watershed - La Jolla Shores - Map Activity index ype of Project Address	lex Property owner	Current Use	Start Year
La JollaLa JollaNAStreetLa JollaErst Half Kellogg parking lotCityParking LotErst Half Kellogg parking lotSecond Half Kellogg parking lotCityParking LotSecond Half Kellogg parking lotSecond Half Kellogg parking lotCityParking LotSecond Half Kellogg parking lotCityParking LotStreetLa Jolla Shores- NorthResidential CommunityResidencesStreetLa Jolla Shores- NorthResidential CommunityResidencesStreetLa Jolla Shores- NorthResidential CommunityResidencesStreetAvenida De La playaResidential CommunityResidencesStreetAvenida De La playaNAStorm DrainNAStorm DrainI dolla ShoresNANAStorm DrainNAI a Jolla ShoresNAStorm DrainNAStorm DrainI a Jolla ShoresNANAStorm DrainNAI a Jolla ShoresNAStorm DrainNAStorm DrainI a Jolla ShoresNAStorm DrainStorm DrainI a Jolla ShoresNAStorm DrainStorm Drain <td< th=""><th>4.10 Outreach for Green Lot</th><th>4</th><th>4</th><th></th><th></th><th></th><th></th><th>2008</th></td<>	4.10 Outreach for Green Lot	4	4					2008
La Jolla     NA     Street       La Jolla     NA     Street       La Jolla     First Half Kellogg parking lot     City     Parking Lot       Second Half Kellogg parking lot     City     Parking Lot       Second Half Kellogg parking lot     City     Parking Lot       La Jolla Shores/Torrey Pines     City     Parking Lot       La Jolla Shores/Torrey Pines     City     Street       La Jolla Shores/Torrey Pines     City     Street       La Jolla Shores/Torrey Pines     City     Street       La Jolla Shores-North     Residential Community     Residences       Avenida De La playa     Residential Community     Residences       Avenida De La playa     Residential Community     Residences       La Jolla Beach & Tennis Club     NA     Stom Drain       La Jolla Shores     NA     Stom Drain	5.17 Outreach for Green Street	4	4					2010
Illa     NA     Street       Half Kellogg parking lot     City     Parking Lot       Ind Half Kellogg parking lot     City     Parking Lot       Ind Half Kellogg parking lot     City     Parking Lot       Illa Shores/Torrey Pines     City     Street       Illa Shores/Torrey Pines     City     Street       Illa Shores/Torrey Pines     City     Street       Illa Shores/Torrey Pines     Residential Community     Residences       Illa Shores     North     Residential Community     Street       Illa Shores     North     Residences     Incential Community       Intervery Pines Rd     NA     Storm Drain       Illa Beach & Tennis Club     NA     Storm Drain       Intervery Pines Rd     NA     Storm Drain       Intervery Pines Rd     NA     Storm Drain       Intervery Pines Rd     NA     Storm Drain       Intervery Intervery     NA     Storm Drain       Intervery     NA     S	5.17 Street Sweeping (New Vac truck)	Street Sweeping (New Vac tru	Street Sweeping (New Vac tru	uck)	La Jolla	NA	Street	2010
Half Kellogg parking lotCityParking LotInd Half Kellogg parking lotCityParking LotInd Shores/Torrey PinesCityStreetInd Shores-Torrey PinesCityStreetInd Shores-Torrey PinesCityStreetInd Shores-NorthResidential CommunityResidencesInd Shores - NorthResidential CommunityResidencesInd Shores - NorthResidential CommunityResidencesInd Shores - NorthResidential CommunityResidencesInd Shores Rd & Charlotte StNAStorm DrainInd Beach & Tennis ClubbNAStorm DrainInd ShoresNAStorm DrainInd ShoresNAStorm DrainInd ShoresNAStorm DrainInd ShoresNAStorm DrainInd ShoresNAStorm DrainInd ShoresNAStorm DrainInd ShoresCityStorm DrainInd De La PlayaCityStorm DrainInd De La PlayaCitySto	5.17 Street Sweeping	Street Sweeping	Street Sweeping		La Jolla	NA	Street	2011
Ind Half Kellogg parking lotCityParking LotIall Shores/Torrey PinesCityStreetStreetIal Shores - NorthEesidencesStreetStreetIal Shores - NorthResidencesStreetStreetIal Shores - NorthResidencesStreetStreetIal Shores - NorthResidencesStorm DrainStorm DrainIda De La playaResidential CommunityResidencesInIf a De La playaNAStorm DrainInShores Rd & Charlotte StNAStorm DrainInShores North)NAStorm DrainInIal Shores (North)NAStorm DrainInIal Shores (North)NAStorm DrainInIal De La PlayaCityStorm DrainInIda De La PlayaCityStorm DrainInIdaCityStormStorm DrainIdaCity	4.11 1 Green Lot	1 Green Lot	Green Lot		First Half Kellogg parking lot	City	Parking Lot	2008
Olla Shores/Torrey Pines       City       Street         Olla Shores - North       Residential Community       Street         Ida Shores - North       Residential Community       Residences         Ida De La playa       Residential Community       Residences         Ida De La playa       Residential Community       Residences         If of De La playa       Residential Community       Residences         If of De La playa       NA       Storm Drain         Sy Pines Rd & Charlotte St       NA       Storm Drain         Sy Pines Rd & Charlotte St       NA       Storm Drain         Shores Cuth)       NA       Storm Drain         In Shores (North)       NA       Storm Drain         Ida De La Playa       NA       Storm Drain         Ida De La Playa       City       Storm Drain	5.18 3 Green Lot		Green Lot		Second Half Kellogg parking lot	City	Parking Lot	2009
Olla Shores - NorthCityStreetIda De La playaResidential CommunityResidencesida De La playaResidential CommunityResidencesTorrey Pines RdNAStorm DrainY Pines Rd & Charlotte StNAStorm DrainSy Pines Rd & Charlotte StNAStorm DrainSila Beach & Tennis ClubNAStorm DrainSila BracesNAStorm DrainSila ShoresNAStorm DrainIa Shores (North)NAStorm DrainIa De La Playa (Upgrade)CityStorm DrainIa De La PlayaCityStorm DrainIa De La PlayaStorm DrainIa De La PlayaStorm DrainIa De La PlayaStorm Drain <td>5.18 6 Green Street</td> <td>Green Stre</td> <td>Green Street</td> <td></td> <td>La Jolla Shores/Torrey Pines</td> <td>City</td> <td>Street</td> <td>2010</td>	5.18 6 Green Street	Green Stre	Green Street		La Jolla Shores/Torrey Pines	City	Street	2010
Residential CommunityResidencesida De La playaResidential CommunityResidencesTorrey Pines RdNAStorm Drainsy Pines Rd & Charlotte StNAStorm DrainshoresNAStorm Drainlia ShoresNAStorm Drainlia De La PlayaCityStorm Drainlida De La PlayaCityStorm Drainlida De La PlayaCityStorm DrainlidaCityStoretlidaCityStreetlidaCityStreet	5.18 9 Green Street		Green Street		La Jolla Shores - North	City	Street	2011
ida De La playaResidential CommunityResidencesTorrey Pines RdNAStorm DrainEy Pines Rd & Charlotte StNAStorm DrainEy Pines Rd & Charlotte StNAStorm DrainPila Beach & Tennis ClubNAStorm DrainIno Del OroNAStorm DrainSila ShoresNAStorm DrainIla Shores (North)NAStorm DrainIla Shores (North)NAStorm DrainIla Shores (North)NAStorm DrainIda De La Playa (Upgrade)CityStorm DrainIda De La PlayaCityStorm DrainIda De La PlayaCityStoretIdaCityStoret	5.18 12 Runoff Reduction Project		Runoff Reduction Project		TBD	Residential Community	Residences	2011
Torrey Pines RdNAStorm Drainey Pines Rd & Charlotte StNAStorm Drainey Pines Rd & Charlotte StNAStorm Drainolla Beach & Tennis ClubNAStorm Drainino Del OroNAStorm Drainino Del OroNAStorm Drainina ShoresNAStorm Drainila Shores (North)NAStorm Drainida De La Playa (Upgrade)NAStorm Drainida De La PlayaCityStorm Drainida De La PlayaCityStoretida De La PlayaCityStoretidaCityStoret	5.18 13 Runoff Reduction Project		Runoff Reduction Project		Avenida De La playa	Residential Community	Residences	2011
sy Pines Rd & Charlotte St       NA       Storm Drain         olla Beach & Tennis Club       NA       Storm Drain         ino Del Oro       NA       Storm Drain         ino Del Oro       NA       Storm Drain         olla Brores       NA       Storm Drain         olla Shores       NA       Storm Drain         olla Shores       NA       Storm Drain         olla Shores (North)       NA       Storm Drain         olla Shores (North)       NA       Storm Drain         olla Shores (North)       NA       Storm Drain         ida De La Playa (Upgrade)       NA       Storm Drain         ida De La Playa (Upgrade)       City       Street         ida De La Playa       City       Street         ida De La Playa       City       Street	4.11 2 Diversions		Diversions		1624 Torrey Pines Rd	NA	Storm Drain	2008
Alla Beach & Tennis Club     NA     Storm Drain       ino Del Oro     NA     Storm Drain       ino Del Oro     NA     Storm Drain       olla Shores     NA     Storm Drain       olla Shores (North)     NA     Storm Drain       ida De La Playa (Upgrade)     City     Street       ida De La Playa     City     Street       ida De La Playa     City     Street	4.11 2 Diversions		Diversions		Torrey Pines Rd & Charlotte St	NA	Storm Drain	2008
Ino Del Oro     NA     Storm Drain       Olla Shores     NA     Storm Drain       Olla Shores (North)     NA     Storm Drain       Olla Shores (North)     NA     Storm Drain       Ida De La Playa (Upgrade)     NA     Storm Drain       Ida De La Playa (Upgrade)     City     Storm Drain       Ida De La Playa     City     Street       Ida De La Playa     City     Street       Ida De La Playa     City     Street	4.11 2 Diversions		Diversions		La Jolla Beach & Tennis Club	NA	Storm Drain	2008
Alla Shores     NA     Storm Drain       Dila Shores (North)     NA     Storm Drain       Dila Shores (North)     NA     Storm Drain       Ida De La Playa (Upgrade)     NA     Storm Drain       Ida De La Playa     City     Storm Drain       Ida De La Playa     City     Street       Ida De La Playa     City     Street       Idae     City     Street	4.11 2 Diversions		Diversions		Camino Del Oro	NA	Storm Drain	2008
NIA     NA     Storm Drain       Ida De La Playa (Upgrade)     NA     Storm Drain       ida De La Playa     City     Storm Drain       ida De La Playa     City     Street       ida De La Playa     City     Street       ida De La Playa     City     Street	5.18 4 Diversions		Diversions		La Jolla Shores	NA	Storm Drain	2009
ida De La Playa (Upgrade) NA Storm Drain City Storm Drain ida De La Playa City Street dge City Street	5.18 4 Diversions		Diversions		La Jolla Shores (North)	NA	Storm Drain	2009
ida De La Playa City Storm Drain City Street City Street City Street	5.18 5 Diversions		Diversions		Avenida De La Playa (Upgrade)	NA	Storm Drain	2010
ida De La Playa City Street didge City Street	5.18 7 Erosion and Sediment Control	Erosion ar			TBD	City	Storm Drain	2010
ldge City Street Street	5.18 B Trash Segregation	Trash Seg	Trash Segregation		Avenida De La Playa	City	Street	2010
City Street	5.18 10 Trash Segregation	Trash Seg	Trash Segregation		TBD	City	Street	2011
	5.18 11 Trash Segregation	Trash Seg	Trash Segregation		Cliffridge	City	Street	2011
	Yellow Highlighted Projects indicate Permit Activities							
	Non Highlighted Zone indicate TMDL Activities	ne indicate TMDL Activities	ADL Activities					
	*Green Highlighting indicates Initial Activities							
	*Orange Highlighting indicates Future Potential Activities							



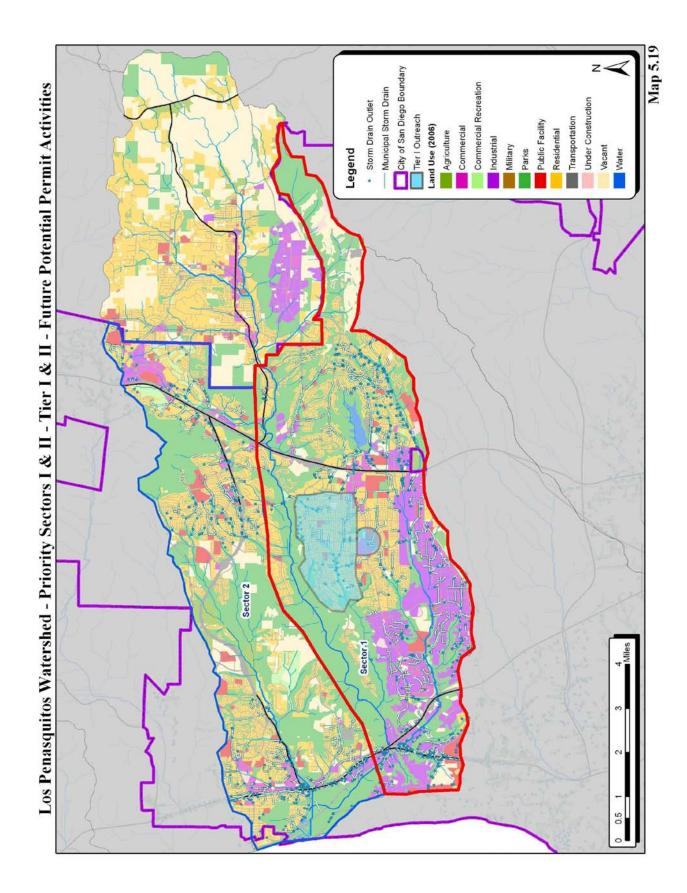
5-38

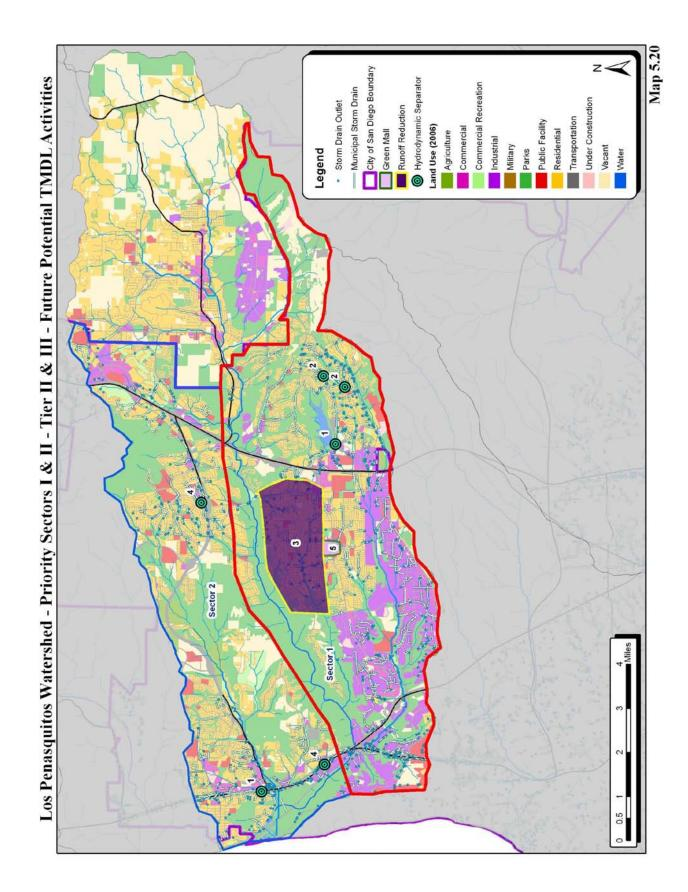


5-39

## Los Peñasquitos Watershed

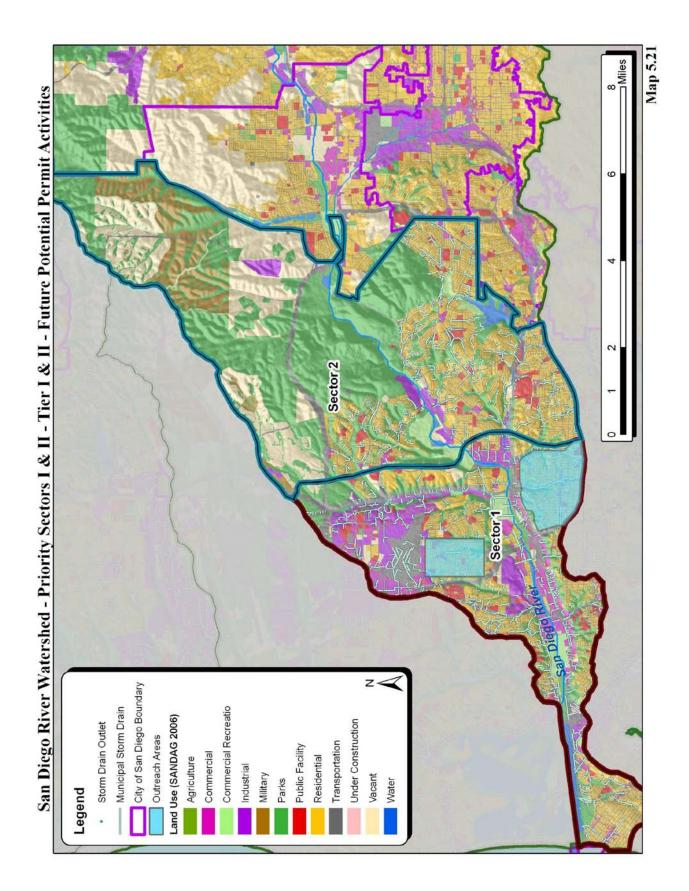
			Los Penaso	Los Penasquitos - Map Activity Index			
Tier	Map	Project #	Type of Project	Address	Property owner	Current Use Start Year	Start Year
Tier I	5.19		Outreach				2009
Tier I	5.19		Outreach for Runoff Reduction				2010
Tier I	5.19		Outreach for Green Mall				2010
Tier II	5.20	3	Runoff Reduction	Mira Mesa Blvd Sector 1	Residential Community	Residences	2010
Tier II	5.20	5	Green Mall	Mira Mesa Blvd Sector 1		Commercial	2011
Tier III	5.20	1	Erosion and Sediment Controls Scripps Lake - Sector 1	Scripps Lake - Sector 1	NA	Storm Drain	2010
Tier III	5.20	1	Erosion and Sediment Controls	and Sediment Controls Carmel Valley - Sector 2	NA	Storm Drain	2010
Tier III	5.20	2	Erosion and Sediment Controls	and Sediment Controls Avenida Magnifica - Sector 1	AN	Storm Drain	2010
Tier III	5.20	2	Erosion and Sediment Controls Timberlake - Sector 1	Timberlake - Sector 1	AN	Storm Drain	2010
Tier III	5.19	4	Erosion and Sediment Controls	and Sediment Controls Sorrento Valley -Sector 2	AN	Storm Drain	2011
Tier III	5.19	4	Erosion and Sediment Controls	and Sediment Controls Black Mountain Rd - Sector 2	AN	Storm Drain	2011
* Yellow H	ighlighted P	Yellow Highlighted Projects indicate Pern	cate Permit Activities				
* Non High	nlighted Zon	Non Highlighted Zone indicate TMDL Act	TMDL Activities				
*Green Hi	ghlighting in	*Green Highlighting indicates Initial Activiti	al Activities				
*Orange H	lighlighting i	indicates Fu	Orange Highlighting indicates Future Potential Activities				

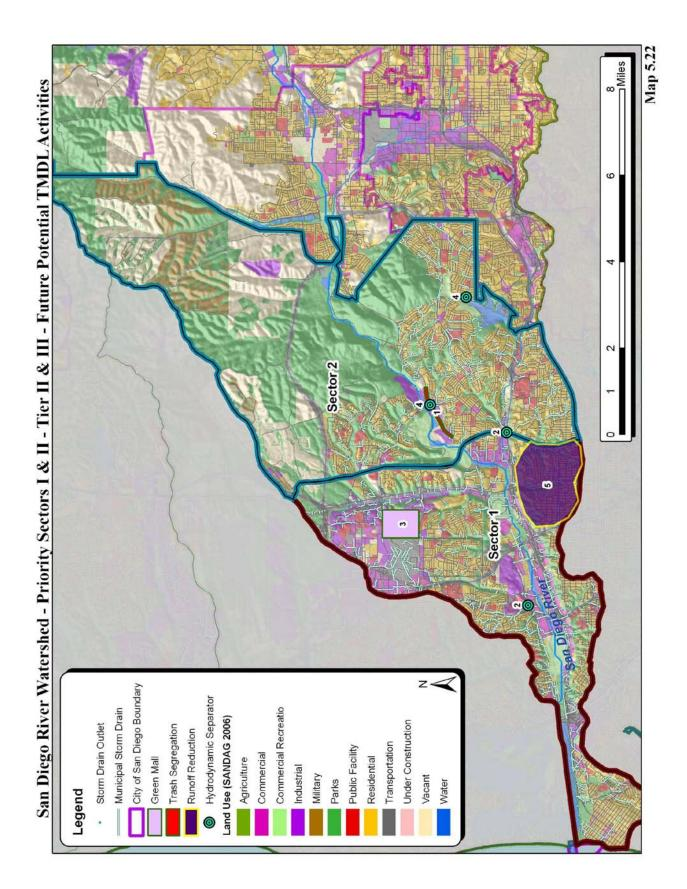




# San Diego River Watershed

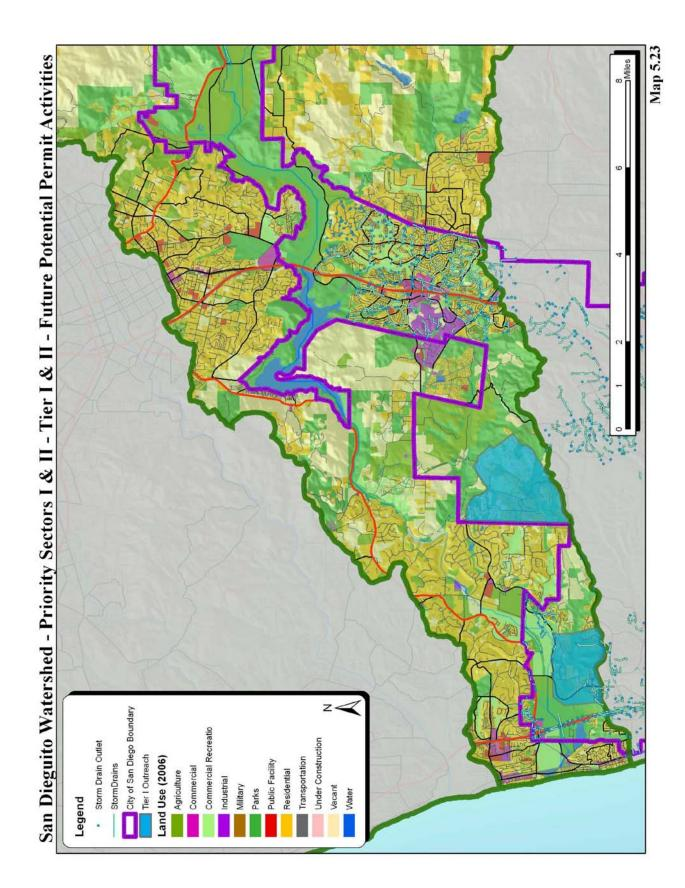
			San Diego R	San Diego River - Map Activity index			
Tier	Map	Project #	Type of Project	Address	<b>Property owner</b>	Current Use Start Year	Start Year
Tier I	5.21		Outreach for Green Mall	Sector 1			2010
Tier I	5.21		Outreach for Runoff Reduction	Sector 1			2010
Tier II	5.22	e	Green Mall	Balboa avenue and Ruffin		<b>Commercial</b>	2011
Tier II	5.22	5	Runoff Reduction	Sector 1	Residential Community	<b>Residences</b>	2010
Tier II	5.22	٢	Trash Segragation	Mission Gorge - sector 2	City	Street	2010
Tier III	5.22	2	Erosion and Sediment Controls Waring - Sector 2	Waring - Sector 2	NA	Storm Drain	2010
Tier III	5.22	2	Erosion and Sediment Controls  Murray Canyon - Sector 1	Murray Canyon - Sector 1	NA	Storm drain	2010
Tier III	5.22	4	Erosion and Sediment Controls Mission Gorge - Sector 2	Mission Gorge - Sector 2	NA	Storm Drain	2011
Tier III	5.22	4	Erosion and Sediment Controls  Lake Shore - Sector 2	Lake Shore - Sector 2	NA	Storm Drain	2011
* Yellow H	* Yellow Highlighted Projects indicate Perm	rojects indid	cate Permit Activities				
* Non High	* Non Highlighted Zone indicate TMDL Acti	e indicate T	TMDL Activities				
*Green Hi	*Green Highlighting indicates Initial Activities	dicates Initi	al Activities				
*Orange H	<u>Highlighting</u>	indicates Fu	Drange Highlighting indicates Future Potential Activities				

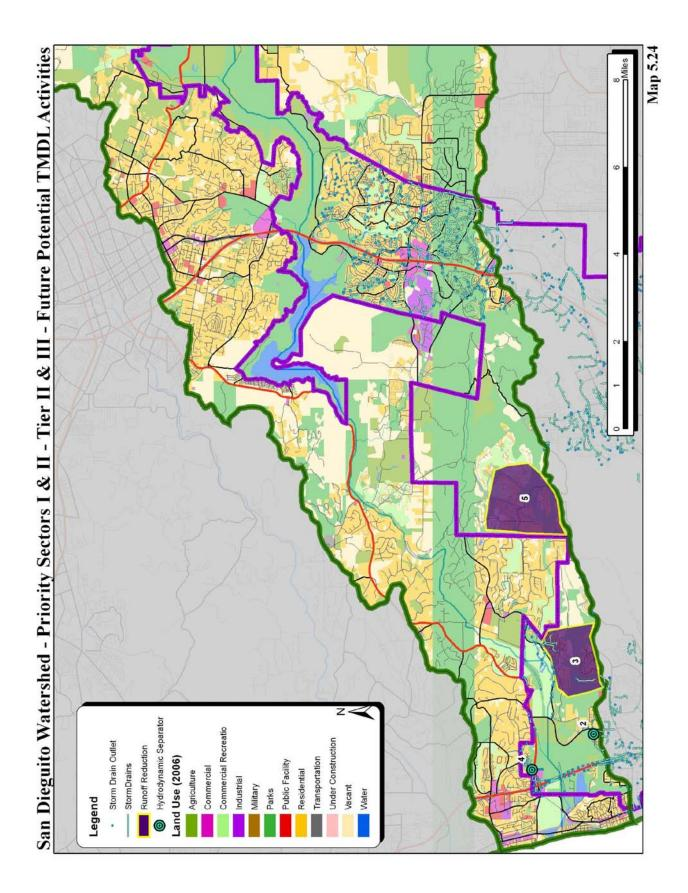




San Dieguito Watershed

	•					
Map	Project #	Type of Project	Address	Property owner	Current Use Start Year	<b>Start Year</b>
		Outreach for Trash Segregation				2010
		Outreach for Runoff Reduction				2010
5.24	3	Runoff Reduction	Sector 2	Sector 2 Residential Community Residences	Residences	2011
5.24	5	Runoff Reduction	Sector 2	Residential Community	Residences	2011
5.24	Ļ	Trash Segregation	Sector 2	City	Street	2010
5.24	2	Sediment and Peak Flow	Sector 2	NA	Storm Drain	2010
5.24	7	Erosion and Sediment Control	Sector 2	NA	Storm Drain	2011
nted P	* Yellow Highlighted Projects indicate	ate Permit Activities				
ed Zon	Non Highlighted Zone indicate TMDI	MDL Activities				
nting in	*Green Highlighting indicates Initial Activities	al Activities				
ghting i	<b>Drange Highlighting indicates Future</b>	ture Potential Activities				





**Tijuana Watershed** 

			Tijuana - Map Activity index	ivity index			
Tier	Map	Project #	Type of Project	Address	Address Property owner Current Use Start Year	<b>Current Use</b>	<b>Start Year</b>
Tier I	5.25		Outreach				2010
Tier II	5.26	2	Green Mall	Sector 2		Commercial	2011
Tier II	5.25		Street Sweeping	Sector 2	NA	Street	2010
Tier II	5.26	1	Trash Segregation	Sector 2	City	Street	2010
Tier II	5.26	3	Trash Segregation	Sector 2	City	Street	2011
* Yellow H	* Yellow Highlighted Projects indic		ate Permit Activities				
* Non Higł	* Non Highlighted Zone indicate <sup>1</sup>		MDL Activities				
*Green Hi	ghlighting in	Green Highlighting indicates Initia	al Activities				
*Orange H	Orange Highlighting indicates Fu		ture Potential Activities				

