City of San Diego

CONTRACTOR'S NAME: Pavement Coatings Co. ADDRESS: 10240 San Sevaine Way, Jurupa Valley, CA 91752 TELEPHONE NO.: 714-826-3011 Email: jwu@pavementrecycling.com CITY CONTACT: Ronald McMinn Jr, Contract Specialist, Email: RMcMinn@sandiego.gov Phone No. (619) 533-4618

D. Kachi / A. Parra / N.Donovan

BIDDING DOCUMENTS







FOR

SLURRY SEAL GROUP 2222

BID NO.:	K-22-2111-DBB-3
SAP NO. (WBS/IO/CC):	21005049
CLIENT DEPARTMENT:	2116
COUNCIL DISTRICT:	2, 3, 4, 8, 9
PROJECT TYPE:	ID

THIS CONTRACT WILL BE SUBJECT TO THE FOLLOWING:

- ➢ THE CITY'S SUBCONTRACTING PARTICIPATION REQUIREMENTS FOR SLBE PROGRAM
- ➢ PREVAILING WAGE RATES: STATE ∑ FEDERAL
- APPRENTICESHIP

BID DUE DATE:

2:00 PM

JULY 28, 2022

CITY OF SAN DIEGO'S ELECTRONIC BIDDING SITE, PLANETBIDS

http://www.sandiego.gov/cip/bidopps/index.shtml

ENGINEER OF WORK

The engineering Specifications and Special Provisions contained herein have been prepared by or under the direction of the following Registered Engineer:

Dh For City Engineer

6/13 202

Seal:



Date

TABLE OF CONTENTS

SECTION

PAGE

1.	REC	QUIRED DOCUMENTS SCHEDULE
2.	NO	TICE INVITING BIDS
3.	INS	TRUCTIONS TO BIDDERS7
4.	PEF	RFORMANCE AND PAYMENT BONDS
5.	ATT	TACHMENTS:
	A.	SCOPE OF WORK
	В.	RESERVED
	C.	EQUAL OPPORTUNITY CONTRACTING PROGRAM
	D.	PREVAILING WAGE
	E.	SUPPLEMENTARY SPECIAL PROVISIONS
		1. Appendix A - Notice of Exemption72
		2. Appendix B - Fire Hydrant Meter Program
		3. Appendix C - Materials Typically Accepted by Certificate of Compliance95
		4. Appendix D - Sample City Invoice with Cash Flow Forecast
		5. Appendix E - Sample Contractor's Daily Quality Control Inspection Reports
		6. Appendix F - Sample of Public Notice (SB1) Funded
		7. Appendix G - List of Proposed Work
		8. Appendix H - Overall Location Map
		9. Appendix I - Resurfacing Limit Maps
		10. Appendix J - Project Street List
		11. Appendix K - Advanced Construction Notice
	F.	RESERVED
	G.	CONTRACT AGREEMENT 159
6.	CEF	RTIFICATIONS AND FORMS

REQUIRED DOCUMENTS SCHEDULE DURING BIDDING AND AWARDING

The Bidder's attention is directed to the City's Municipal Code §22.0807(e), (3)-(5) for important information regarding grounds for debarment for failure to submit required documentation.

The specified Equal Opportunity Contracting Program (EOCP) forms are available for download from the City's web site at:

ITEM	DOCUMENT TO BE SUBMITTED	WHEN DUE	FROM
1.	Bid Bond (PDF via PlanetBids)	At Time of Bid	ALL BIDDERS
2.	Contractors Certification of Pending Actions	At Time of Bid	ALL BIDDERS
3.	Mandatory Disclosure of Business Interests	At Time of Bid	ALL BIDDERS
4.	Debarment and Suspension Certification for Prime Contractors	At Time of Bid	ALL BIDDERS
5.	Debarment and Suspension Certification for Subcontractors, Suppliers & Mfgrs	At Time of Bid	ALL BIDDERS
6.	Bid Bond (Original)	By 5PM 3 working days after bid opening	ALL BIDDERS
7.	SLBE Good Faith Effort Documentation	By 5 PM 3 working days after bid opening	ALL BIDDERS
8.	Form AA60 – List of Work Made Available	By 5 PM 3 working days after bid opening with Good Faith Effort (GFE) documentation	ALL BIDDERS
9.	If the Contractor is a Joint Venture: • Joint Venture Agreement • Joint Venture License	Within 10 working days of receipt by bidder of contract forms	AWARDED BIDDER
10.	Payment & Performance Bond; Certificates of Insurance & Endorsements; and Signed Contract Agreement Page	Within 10 working days of receipt by bidder of contract forms and NOI	AWARDED BIDDER
11.	Listing of "Other Than First Tier" Subcontractors	Within 10 working days of receipt by bidder of contract forms	AWARDED BIDDER

http://www.sandiego.gov/eoc/forms/index.shtml

NOTICE INVITING BIDS

- 1. **SUMMARY OF WORK:** This is the City of San Diego's (City) solicitation process to acquire Construction services for **Slurry Seal Group 2222.** For additional information refer to Attachment A.
- 2. **FULL AND OPEN COMPETITION:** This solicitation is subject to full and open competition and may be bid by Contractors on the City's approved Prequalified Contractors List. For information regarding the Contractors Prequalified list visit the City's web site: <u>http://www.sandiego.gov</u>.
- **3. ESTIMATED CONSTRUCTION COST:** The City's estimated construction cost for this project is **\$5,100,000.00.**
- 4. BID DUE DATE AND TIME ARE: JULY 28, 2022 at 2:00 PM.
- 5. **PREVAILING WAGE RATES APPLY TO THIS CONTRACT:** Refer to Attachment D.
- **6. LICENSE REQUIREMENT**: To be eligible for award of this contract, Prime contractor must possess the following licensing classifications: **A** or **C-12** or **C-32**
- **7. SUBCONTRACTING PARTICIPATION PERCENTAGES**: Subcontracting participation percentages apply to this contract.
 - **7.1.** The City has incorporated **mandatory** SLBE-ELBE subcontractor participation percentages to enhance competition and maximize subcontracting opportunities. For the purpose of achieving the mandatory subcontractor participation percentages, a recommended breakdown of the SLBE and ELBE subcontractor participation percentages based upon certified SLBE and ELBE firms has also been provided to achieve the mandatory subcontractor participation percentages:

1.	SLBE participation	7.3%

- 2. ELBE participation **7.8%**
- 3. Total mandatory participation**15.1%**
- **7.2.** The Bid may be declared non-responsive if the Bidder fails to meet the following requirements:
 - **7.2.1.** Include SLBE-ELBE certified subcontractors at the overall mandatory participation percentage identified in this document; OR
 - **7.2.2.** Submit Good Faith Effort (GFE) documentation, saved in searchable Portable Document Format (PDF), demonstrating the Bidder made a good faith effort to conduct outreach to and include SLBE-ELBE Subcontractors as required in this solicitation by 5 PM 3 Working Days after the Bid opening if the overall mandatory participation percentage is not met.

All submittals in searchable PDF shall be submitted electronically within the prescribed time identified in the contract documents via PlanetBids by invitation to the point of contact named in the bid provided by the Contract Specialist to all bidders.

8. AWARD PROCESS:

- **8.1.** The Award of this contract is contingent upon the Contractor's compliance with all conditions of Award as stated within these documents and within the Notice of Intent to Award.
- **8.2.** Upon acceptance of bids and determination of the apparent low bidder, the City will prepare the contract documents for execution within approximately 21 days of the date of the bid opening. The City will then award the contract upon receipt of properly signed Contract, bonds, and insurance documents.
- **8.3.** This contract will be deemed executed and effective only upon the signing of the Contract by the Mayor or his designee and approval as to form by the City Attorney's Office.
- **8.4.** The low Bid will be determined by the Base Bid.
- **8.5.** Once the low bid has been determined, the City may, at its sole discretion, award the contract for the Base Bid alone.

9. SUBMISSION OF QUESTIONS:

9.1. The Director (or Designee) of the Purchasing & Contracting Department is the officer responsible for opening, examining, and evaluating the competitive Bids submitted to the City for the acquisition, construction and completion of any public improvement except when otherwise set forth in these documents. Any questions related to this solicitation shall be submitted to:

RMcMinn@sandiego.gov

- **9.2.** Questions received less than 14 days prior to the date for opening of Bids may not be considered.
- **9.3.** Questions or clarifications deemed by the City to be material shall be answered via issuance of an addendum and posted to the City's online bidding service.
- **9.4.** Only questions answered by formal written addenda shall be binding. Oral and other interpretations or clarifications shall be without legal effect. It is the Bidder's responsibility to be informed of any addenda that have been issued and to include all such information in its Bid.

INSTRUCTIONS TO BIDDERS

1. PREQUALIFICATION OF CONTRACTORS:

- **1.1.** Contractors submitting a Bid must be pre-qualified for the total amount proposed, including all alternate items, prior to the date of submittal. Bids from contractors who have not been pre-qualified as applicable and Bids that exceed the maximum dollar amount at which contractors are pre-qualified may be deemed **non-responsive** and ineligible for award.
- **1.2.** The completed application must be submitted online no later than 2 weeks prior to the bid opening.
- **1.3.** Joint Venture Bidders Cumulative Maximum Bidding Capacity: For projects with an engineer's estimate of \$30,000,000 or greater, Joint Ventures submitting bids may be deemed responsive and eligible for award if the cumulative maximum bidding capacity of the individual Joint Venture entities is equal to or greater than the total amount proposed.
 - **1.3.1.** Each of the entities of the Joint Venture must have been previously prequalified at a minimum of \$15,000,000.
 - **1.3.2.** Bids submitted with a total amount proposed of less than \$30,000,000 are not eligible for Cumulative Maximum Bidding Capacity prequalification. To be eligible for award in this scenario, the Joint Venture itself or at least one of the Joint Venture entities must have been prequalified for the total amount proposed.
 - **1.3.3.** Bids submitted by Joint Ventures with a total amount proposed of \$30,000,000 or greater on a project with an engineer's estimate of less than \$30,000,000 are not eligible for Cumulative Maximum Bidding Capacity prequalification.
 - **1.3.4.** The Joint Venture designated as the Apparent Low Bidder shall provide evidence of its corporate existence and furnish good and approved bonds in the name of the Joint Venture within 14 Calendar Days of receipt by the Bidder of a form of contract for execution.
- **1.4.** Complete information and links to the on-line prequalification application are available at:

http://www.sandiego.gov/cip/bidopps/prequalification

1.5. Due to the City's responsibility to protect the confidentiality of the contractors' information, City staff will not be able to provide information regarding contractors' prequalification status over the telephone. Contractors may access real-time information about their prequalification status via their vendor profile on <u>PlanetBids</u>[™].

- 2. ELECTRONIC FORMAT RECEIPT AND OPENING OF BIDS: Bids will be received in electronic format (eBids) EXCLUSIVELY at the City of San Diego's electronic bidding (eBidding) site, at: http://www.sandiego.gov/cip/bidopps/index.shtml and are due by the date, and time shown on the cover of this solicitation.
 - **2.1. BIDDERS MUST BE PRE-REGISTERED** with the City's bidding system and possess a system-assigned Digital ID in order to submit and electronic bid.
 - **2.2.** The City's bidding system will automatically track information submitted to the site including IP addresses, browsers being used and the URLs from which information was submitted. In addition, the City's bidding system will keep a history of every login instance including the time of login, and other information about the user's computer configuration such as the operating system, browser type, version, and more. Because of these security features, Contractors who disable their browsers' cookies will not be able to log in and use the City's bidding system.
 - 2.3. The City's electronic bidding system is responsible for bid tabulations. Upon the bidder's or proposer's entry of their bid, the system will ensure that all required fields are entered. The system will not accept a bid for which any required information is missing. This includes all necessary pricing, subcontractor listing(s) and any other essential documentation and supporting materials and forms requested or contained in these solicitation documents.
 - 2.4. BIDS REMAIN SEALED UNTIL BID DEADLINE. eBids are transmitted into the City's bidding system via hypertext transfer protocol secure (https) mechanism using SSL 128-256 bit security certificates issued from Verisign/Thawte which encrypts data being transferred from client to server. Bids submitted prior to the "Bid Due Date and Time" are not available for review by anyone other than the submitter who has until the "Bid Due Date and Time" to change, rescind or retrieve its proposal should it desire to do so.
 - **2.5. BIDS MUST BE SUBMITTED BY BID DUE DATE AND TIME**. Once the bid deadline is reached, no further submissions are accepted into the system. Once the Bid Due Date and Time has lapsed, bidders, proposers, the general public, and City staff are able to immediately see the results on line. City staff may then begin reviewing the submissions for responsiveness, EOCP compliance and other issues. The City may require any Bidder to furnish statement of experience, financial responsibility, technical ability, equipment, and references.
 - **2.6. RECAPITULATION OF THE WORK**. Bids shall not contain any recapitulation of the Work. Conditional Bids may be rejected as being non-responsive. Alternative proposals will not be considered unless called for.

- **2.7. BIDS MAY BE WITHDRAWN** by the Bidder only up to the bid due date and time.
 - **2.7.1.** Important Note: Submission of the electronic bid into the system may not be instantaneous. Due to the speed and capabilities of the user's internet service provider (ISP), bandwidth, computer hardware and other variables, it may take time for the bidder's submission to upload and be received by the City's eBidding system. It is the bidder's sole responsibility to ensure their bids are received on time by the City's eBidding system. The City of San Diego is not responsible for bids that do not arrive by the required date and time.
- **2.8.** ACCESSIBILITY AND AMERICANS WITH DISABILITIES ACT (ADA) COMPLIANCE: To request a copy of this solicitation in an alternative format, contact the Purchasing & Contracting Department, Public Works Division Contract Specialist listed on the cover of this solicitation at least five (5) working days prior to the Bid/Proposal due date to ensure availability.

3. ELECTRONIC BID SUBMISSIONS CARRY FULL FORCE AND EFFECT:

- **3.1.** The bidder, by submitting its electronic bid, acknowledges that doing so carries the same force and full legal effect as a paper submission with a longhand (wet) signature.
- **3.2.** By submitting an electronic bid, the bidder certifies that the bidder has thoroughly examined and understands the entire Contract Documents (which consist of the plans and specifications, drawings, forms, affidavits and the solicitation documents), and that by submitting the eBid as its bid proposal, the bidder acknowledges, agrees to and is bound by the entire Contract Documents, including any addenda issued thereto, and incorporated by reference in the Contract Documents.
- **3.3.** The Bidder, by submitting its electronic bid, agrees to and certifies under penalty of perjury under the laws of the State of California, that the certification, forms and affidavits submitted as part of this bid are true and correct.
- **3.4.** The Bidder agrees to the construction of the project as described in Attachment "A-Scope of Work" for the City of San Diego, in accordance with the requirements set forth herein for the electronically submitted prices. The Bidder guarantees the Contract Price for a period of 120 days from the date of Bid opening. The duration of the Contract Price guarantee shall be extended by the number of days required for the City to obtain all items necessary to fulfill all conditions precedent.
- 4. **BIDS ARE PUBLIC RECORDS:** Upon receipt by the City, Bids shall become public records subject to public disclosure. It is the responsibility of the respondent to clearly identify any confidential, proprietary, trade secret or otherwise legally privileged information contained within the Bid. General references to sections of the California Public Records Act (PRA) will not suffice. If the Contractor does not provide applicable case law that clearly establishes that the requested information is exempt from the disclosure requirements of the PRA, the City

shall be free to release the information when required in accordance with the PRA, pursuant to any other applicable law, or by order of any court or government agency, and the Contractor will hold the City harmless for release of this information.

5. CONTRACTOR REGISTRATION AND ELECTRONIC REPORTING SYSTEM:

5.1. Prior to the Award of the Contract or Task Order, you and your Subcontractors and Suppliers must register with the City's web-based vendor registration and bid management system. For additional information go to:

http://www.sandiego.gov/purchasing/bids-contracts/vendorreg

- **5.2.** The City may not award the contract until registration of all subcontractors and suppliers is complete. In the event this requirement is not met within the time frame specified in the Notice of Intent to Award letter, the City reserves the right to rescind the Notice of Award / Intent to Award and to make the award to the next responsive and responsible bidder / proposer.
- **6. JOINT VENTURE CONTRACTORS:** Provide a copy of the Joint Venture agreement and the Joint Venture license to the City within 14 Calendar Days after receiving the Contract forms.

7. INSURANCE REQUIREMENTS:

- **7.1.** All certificates of insurance and endorsements required by the contract are to be provided upon issuance of the City's Notice of Intent to Award letter.
- **7.2.** Refer to sections 5-4, "INSURANCE" of the Supplementary Special Provisions (SSP) for the insurance requirements which must be met.
- **8. REFERENCE STANDARDS:** Except as otherwise noted or specified, the Work shall be completed in accordance with the following standards:

Title	Edition	Document Number
Standard Specifications for Public Works Construction ("The GREENBOOK") <u>http://www.greenbookspecs.org/</u>	2021	ECPI010122-01
City of San Diego Standard Specifications for Public Works Construction ("The WHITEBOOK")* https://www.sandiego.gov/ecp/edocref/greenbook	2021	ECPI010122-02
City of San Diego Standard Drawings* https://www.sandiego.gov/ecp/edocref/standarddraw	2021	ECPI010122-03
Citywide Computer Aided Design and Drafting (CADD) Standards https://www.sandiego.gov/ecp/edocref/drawings	2018	PWPI010119-04
California Department of Transportation (CALTRANS) Standard Specifications https://dot.ca.gov/programs/design/ccs-standard-plans-and-standard-specifications	2018	PWPI030119-05

Title	Edition	Document Number		
CALTRANS Standard Plans https://dot.ca.gov/programs/design/ccs-standard-plans-and-standard-specifications	2018	PWPI030119-06		
California Manual on Uniform Traffic Control Devices Revision 6 (CA MUTCD Rev 6) <u>https://dot.ca.gov/programs/safety-programs/camutcd/camutcd-files</u>	2014	PWPI060121-10		
NOTE: *Available online under Engineering Documents and References at: https://www.sandiego.gov/ecp/edocref/ *Electronic updates to the Standard Drawings may also be found in the link above				

- **9. CITY'S RESPONSES AND ADDENDA:** The City, at its discretion, may respond to any or all questions submitted in writing via the City's eBidding web site in the <u>form of an addendum</u>. No other responses to questions, oral or written shall be of any force or effect with respect to this solicitation. The changes to the Contract Documents through addenda are made effective as though originally issued with the Bid. The Bidders shall acknowledge the receipt of Addenda at the time of bid submission.
- **10. CITY'S RIGHTS RESERVED:** The City reserves the right to cancel the Notice Inviting Bids at any time, and further reserves the right to reject submitted Bids, without giving any reason for such action, at its sole discretion and without liability. Costs incurred by the Bidder(s) as a result of preparing Bids under the Notice Inviting Bids shall be the sole responsibility of each bidder. The Notice Inviting Bids creates or imposes no obligation upon the City to enter a contract.
- **11. CONTRACT PRICING:** This solicitation is for a Lump Sum contract with Unit Price provisions as set forth herein. The Bidder agrees to perform construction services for the City of San Diego in accordance with these contract documents for the prices listed below. The Bidder further agrees to guarantee the Contract Price for a period of 120 days from the date of Bid opening. The duration of the Contract Price guarantee may be extended, by mutual consent of the parties, by the number of days required for the City to obtain all items necessary to fulfill all contractual conditions.

12. SUBCONTRACTOR INFORMATION:

12.1. LISTING OF SUBCONTRACTORS. In accordance with the requirements provided in the "Subletting and Subcontracting Fair Practices Act" of the California Public Contract Code, the Bidder shall provide the NAME and ADDRESS of each Subcontractor who will perform work, labor, render services or who specially fabricates and installs a portion [type] of the work or improvement, in an amount in excess of 0.5% of the Contractor's total Bid. The Bidder shall also state within the description, whether the subcontractor is a CONSTRUCTOR, CONSULTANT or SUPPLIER. The Bidder shall state the DIR REGISTRATION NUMBER for all subcontractors and shall further state within the description, the PORTION of the work which will be performed by each subcontractor under this Contract. The Contractor shall list only one Subcontractor for each portion of the Work. The DOLLAR VALUE of the total Bid to be performed shall be stated for all subcontractors listed. Failure to comply with this requirement

may result in the Bid being rejected as **non-responsive** and ineligible for award. The Bidder's attention is directed to the Special Provisions – Section 3-2, "Self-Performance", which stipulates the percent of the Work to be performed with the Bidders' own forces. The Bidder shall list all SLBE, ELBE, DBE, DVBE, MBE, WBE, OBE, SDB, WoSB, HUBZone, and SDVOSB Subcontractors for which Bidders are seeking recognition towards achieving any mandatory, voluntary (or both) subcontracting participation goals.

Additionally, pursuant to California Senate Bill 96 and in accordance with the requirements of Labor Code sections 1771.1 and 1725.5, by submitting a bid or proposal to the City, Contractor is certifying that he or she has verified that all subcontractors used on this public work project are registered with the California Department of Industrial Relations (DIR). **The Bidder shall provide the name, address, license number, DIR registration number of any Subcontractor – regardless of tier** - who will perform work, labor, render services or specially fabricate and install a portion [type] of the work or improvement pursuant to the contract.

- 12.2. LISTING OF SUPPLIERS. Any Bidder seeking the recognition of Suppliers of equipment, materials, or supplies obtained from third party Suppliers towards achieving any mandatory or voluntary (or both) subcontracting participation goals shall provide, at a minimum, the NAME, LOCATION (CITY), DIR REGISTRATION NUMBER and the DOLLAR VALUE of each supplier. The Bidder will be credited up to 60% of the amount to be paid to the Suppliers for materials and supplies unless vendor manufactures or substantially alters materials and supplies, in which case, 100% will be credited. The Bidder is to indicate within the description whether the listed firm is a supplier or manufacturer. If no indication is provided, the listed firm will be credited at 60% of the listed dollar value for purposes of calculating the Subcontractor Participation Percentage.
- **12.3. LISTING OF SUBCONTRACTORS OR SUPPLIERS FOR ALTERNATES.** For subcontractors or suppliers to be used on additive or deductive alternate items, in addition to the above requirements, bidder shall further note "ALTERNATE" and alternate item number within the description.
- **13. SUBMITTAL OF "OR EQUAL" ITEMS:** See Section 4-6, "Trade Names" in The WHITEBOOK and as amended in the SSP.

14. AWARD:

- **14.1.** The Award of this contract is contingent upon the Contractor's compliance with all conditions precedent to Award.
- **14.2.** Upon acceptance of a Bid, the City will prepare contract documents for execution within approximately 21 days of the date of the Bid opening and award the Contract approximately within 7 days of receipt of properly executed Contract, bonds, and insurance documents.

- **14.3.** This contract will be deemed executed and effective only upon the signing of the Contract by the Mayor or his designee and approval as to form the City Attorney's Office.
- **15. SUBCONTRACT LIMITATIONS**: The Bidder's attention is directed to Standard Specifications for Public Works Construction, Section 3-2, "SELF-PERFORMANCE" in The GREENBOOK and as amended in the SSP which requires the Contractor to self-perform not less than the specified amount. Failure to comply with this requirement shall render the bid **non-responsive** and ineligible for award.
- **16. AVAILABILITY OF PLANS AND SPECIFICATIONS:** Contract Documents may be obtained by visiting the City's website: <u>http://www.sandiego.gov/cip/</u>. Plans and Specifications for this contract are also available for review in the office of the City Clerk or Purchasing & Contracting Department, Public Works Division.
- **17. ONLY ONE BID PER CONTRACTOR SHALL BE ACCCEPTED:** No person, firm, or corporation shall be allowed to make, file, or be interested in more than one (1) Bid for the same work unless alternate Bids are called for. A person, firm or corporation who has submitted a sub-proposal to a Bidder, or who has quoted prices on materials to a Bidder, is not hereby disqualified from submitting a sub-proposal or quoting prices to other Bidders or from submitting a Bid in its own behalf. Any Bidder who submits more than one bid will result in the rejection of all bids submitted.
- **18. SAN DIEGO BUSINESS TAX CERTIFICATE:** The Contractor and Subcontractors, not already having a City of San Diego Business Tax Certificate for the work contemplated shall secure the appropriate certificate from the City Treasurer, Civic Center Plaza, First floor and submit to the Contract Specialist upon request or as specified in the Contract Documents. Tax Identification numbers for both the Bidder and the listed Subcontractors must be submitted on the City provided forms within these documents.

19. BIDDER'S GUARANTEE OF GOOD FAITH (BID SECURITY) FOR DESIGN-BID-BUILD CONTRACTS:

- **19.1.** For bids \$250,000 and above, bidders shall submit Bid Security at bid time. Bid Security shall be in one of the following forms: a cashier's check, or a properly certified check upon some responsible bank; or an approved corporate surety bond payable to the City of San Diego for an amount of not less than 10% of the total bid amount.
- **19.2.** This check or bond, and the monies represented thereby, will be held by the City as a guarantee that the Bidder, if awarded the contract, will in good faith enter into the contract and furnish the required final performance and payment bonds.
- **19.3.** The Bidder agrees that in the event of the Bidder's failure to execute this contract and provide the required final bonds, the money represented by the cashier's or certified check will remain the property of the City; and the Surety agrees that it will pay to the City the damages, not exceeding the sum of 10% of the amount of the Bid, that the City may suffer as a result of such failure.

- **19.4.** At the time of bid submission, bidders must upload and submit an electronic PDF copy of the aforementioned bid security. Whether in the form of a cashier's check, a properly certified check or an approved corporate surety bond payable to the City of San Diego, the bid security must be uploaded to the City's eBidding system. By 5PM, 3 working days after the bid opening date, all bidders must provide the City with the original bid security.
- **19.5.** Failure to submit the electronic version of the bid security at the time of bid submission AND failure to provide the original by 5PM, 3 working days after the bid opening date shall cause the bid to be rejected and deemed **non-responsive**.

Due to circumstances related to Covid-19, until further notice, all original bid bond submittals must be received by 5 PM, 3 working days after bid opening.

Upon circumstances returning to normal business as usual, the original bid bond shall once again be due by 5 PM the day after bid opening.

Original Bid Bond shall be submitted to: Purchasing & Contracting Department, Public Works Division 1200 3rd Ave., Suite 200, MS 56P San Diego, California, 92101 To the Attention of the Contract Specialist on the Front Page of this solicitation.

20. AWARD OF CONTRACT OR REJECTION OF BIDS:

- **20.1.** This contract may be awarded to the lowest responsible and reliable Bidder.
- **20.2.** Bidders shall complete ALL eBid forms as required by this solicitation. Incomplete eBids will not be accepted.
- **20.3.** The City reserves the right to reject any or all Bids, to waive any informality or technicality in Bids received, and to waive any requirements of these specifications as to bidding procedure.
- **20.4.** Bidders will not be released on account of their errors of judgment. Bidders may be released only upon receipt by the City within 3 Working Days of the bid opening, written notice from the Bidder which shows proof of honest, credible, clerical error of a material nature, free from fraud or fraudulent intent; and of evidence that reasonable care was observed in the preparation of the Bid.
- **20.5.** A bidder who is not selected for contract award may protest the award of a contract to another bidder by submitting a written protest in accordance with the San Diego Municipal Code.

- **20.6.** The City of San Diego will not discriminate in the award of contracts with regard to race, religion creed, color, national origin, ancestry, physical handicap, marital status, sex or age.
- **20.7.** Each Bid package properly signed as required by these specifications shall constitute a firm offer which may be accepted by the City within the time specified herein.
- **20.8.** The City reserves the right to evaluate all Bids and determine the lowest Bidder on the basis of the base bid and any proposed alternates or options as detailed herein.

21. BID RESULTS:

- **21.1.** The availability of the bids on the City's eBidding system shall constitute the public announcement of the apparent low bidder. In the event that the apparent low bidder is subsequently deemed non-responsive or non-responsible, a notation of such will be made on the eBidding system. The new ranking and apparent low bidder will be adjusted accordingly.
- **21.2.** To obtain the bid results, view the results on the City's web site, or request the results by U.S. mail and provide a self-addressed, stamped envelope. If requesting by mail, be sure to reference the bid name and number. The bid tabulations will be mailed to you upon their completion. The results will not be given over the telephone.

22. THE CONTRACT:

- **22.1.** The Bidder to whom award is made shall execute a written contract with the City of San Diego and furnish good and approved bonds and insurance certificates specified by the City within 14 days after receipt by Bidder of a form of contract for execution unless an extension of time is granted to the Bidder in writing.
- **22.2.** If the Bidder takes longer than 14 days to fulfill these requirements, then the additional time taken shall be added to the Bid guarantee. The Contract shall be made in the form adopted by the City, which includes the provision that no claim or suit whatsoever shall be made or brought by Contractor against any officer, agent, or employee of the City for or on account of anything done or omitted to be done in connection with this contract, nor shall any such officer, agent, or employee be liable hereunder.
- **22.3.** If the Bidder to whom the award is made fails to enter into the contract as herein provided, the award may be annulled and the Bidder's Guarantee of Good Faith will be subject to forfeiture. An award may be made to the next lowest responsible and reliable Bidder who shall fulfill every stipulation embraced herein as if it were the party to whom the first award was made.

- **22.4.** Pursuant to the San Diego City Charter section 94, the City may only award a public works contract to the lowest responsible and reliable Bidder. The City will require the Apparent Low Bidder to (i) submit information to determine the Bidder's responsibility and reliability, (ii) execute the Contract in form provided by the City, and (iii) furnish good and approved bonds and insurance certificates specified by the City within 14 Days, unless otherwise approved by the City, in writing after the Bidder receives notification from the City, designating the Bidder as the Apparent Low Bidder and formally requesting the above mentioned items.
- **22.5.** The award of the Contract is contingent upon the satisfactory completion of the abovementioned items and becomes effective upon the signing of the Contract by the Mayor or designee and approval as to form by the City Attorney's Office. If the Apparent Low Bidder does not execute the Contract or submit required documents and information, the City may award the Contract to the next lowest responsible and reliable Bidder who shall fulfill every condition precedent to award. A corporation designated as the Apparent Low Bidder shall furnish evidence of its corporate existence and evidence that the officer signing the Contract and bond for the corporation is duly authorized to do so.
- **23. EXAMINATION OF PLANS, SPECIFICATIONS, AND SITE OF WORK:** The Bidder shall examine carefully the Project Site, the Plans and Specifications, other materials as described in the Special Provisions, Section 3-9, "TECHNICAL STUDIES AND SUBSURFACE DATA", and the proposal forms (e.g., Bidding Documents). The submission of a Bid shall be conclusive evidence that the Bidder has investigated and is satisfied as to the conditions to be encountered, as to the character, quality, and scope of work, the quantities of materials to be furnished, and as to the requirements of the Bidding Documents Proposal, Plans, and Specifications.
- **24. CITY STANDARD PROVISIONS:** This contract is subject to the following standard provisions. See The WHITEBOOK for details.
 - **24.1.** The City of San Diego Resolution No. R-277952 adopted on May 20, 1991 for a Drug-Free Workplace.
 - **24.2.** The City of San Diego Resolution No. R-282153 adopted on June 14, 1993 related to the Americans with Disabilities Act.
 - **24.3.** The City of San Diego Municipal Code §22.3004 for Contractor Standards.
 - **24.4.** The City of San Diego's Labor Compliance Program and the State of California Labor Code §§1771.5(b) and 1776.
 - **24.5.** Sections 1777.5, 1777.6, and 1777.7 of the State of California Labor Code concerning the employment of apprentices by contractors and subcontractors performing public works contracts.

- **24.6.** The City's Equal Benefits Ordinance (EBO), Chapter 2, Article 2, Division 43 of The San Diego Municipal Code (SDMC).
- **24.7.** The City's Information Security Policy (ISP) as defined in the City's Administrative Regulation 90.63.

25. PRE-AWARD ACTIVITIES:

- **25.1.** The contractor selected by the City to execute a contract for this Work shall submit the required documentation as specified herein and in the Notice of Intent to Award. Failure to provide the information as specified may result in the Bid being rejected as **non-responsive.**
- **25.2.** The decision that bid is non-responsive for failure to provide the information required within the time specified shall be at the sole discretion of the City.

PERFORMANCE BOND, LABOR AND MATERIALMEN'S BOND

FAITHFUL PERFORMANCE BOND AND LABOR AND MATERIALMEN'S BOND:

Pavement Coatings Co,	а	corporation	, as	principa	l, a	and
The Ohio Casualty Insurance Company,	а	corporation	aut	horized	to	do
business in the State of California, as Surety, hereby obligate the	mse	elves, their su	ccess	ors and a	ssig	ıns,
jointly and severally, to The City of San Diego a municipal corpo	ratio	on in the sum	n of <u>Fi</u>	ve Millior	<u>Th</u>	<u>ree</u>
Hundred Forty Two Thousand Nine Hundred Thirty Six	Do	ollars and l	Vinety	<u>y Seven</u>	Ce	<u>ents</u>
(\$5,342,936,97), for the faithful performance of the annexed co	ontra	act, and in th	ie sur	n of <u>Five</u>	Mill	ion
Three Hundred Forty Two Thousand Nine Hundred Thirty	Six	Dollars and	Nine	<u>ty Seven</u>	Ce	<u>ents</u>
(\$5,342,936.97), for the benefit of laborers and materialmen de	sign	ated below.				

Conditions:

If the Principal shall faithfully perform the annexed contract with the City of San Diego, California, then the obligation herein with respect to a faithful performance shall be void; otherwise it shall remain in full force.

If the Principal shall promptly pay all persons, firms and corporations furnishing materials for or performing labor in the execution of this contract, and shall pay all amounts due under the California Unemployment Insurance Act then the obligation herein with respect to laborers and materialmen shall be void; otherwise it shall remain in full force.

The obligation herein with respect to laborers and materialmen shall inure to the benefit of all persons, firms and corporations entitled to file claims under the provisions of Article 2. Claimants, (iii) public works of improvement commencing with Civil Code Section 9100 of the Civil Code of the State of California.

Changes in the terms of the annexed contract or specifications accompanying same or referred to therein shall not affect the Surety's obligation on this bond, and the Surety hereby waives notice of same.

The Surety shall pay reasonable attorney's fees should suit be brought to enforce the provisions of this bond.

The Surety expressly agrees that the City of San Diego may reject any contractor or subcontractor which may be proposed by Surety in fulfillment of its obligations in the event of default by the Principal.

The Surety shall not utilize the Principal in completing the improvements and work specified in the Agreement in the event the City terminates the Principal for default.

PERFORMANCE BOND, LABOR AND MATERIALMEN'S BOND (continued)

THE CITY OF SAN DIEGO

APPROVED AS TOFORM

Mara W. Elliott, City Attorney

Her By:

By:

Print Name: Berric Doringo Deputy Director Purchasing & Contracting Department

Print Name: Cassandra Mougin Deputy City Attorney

Date: 10/6/2022

Print Name:

Date:

Date: 10/28/2022

CONTRACTOR By:

22

Doug Ford, President

SURET) By:

Attorney-In-Fact

Print Name: Evett Lam

Date: August 17, 2022

<u>790 The City Drive South, Suite 200, Orange, CA 92</u>868 Local Address of Surety

(714) 634-5717

Local Phone Number of Surety

\$20,754.00

Premium

024261128

Bond Number

CALIFORNIA ALL-PURPOSE ACKNOWLEDGMENT

A notary public or other officer completing this certificate verifies only the identity of the individual who signed the document to which this certificate is attached, and not the truthfulness, accuracy, or validity of that document.

State of Ca	alifornia)	
County of	Riverside		_)	
On	8/22/2022	before me,	Corbin Tyler Pierce, Notary Public	
	Date		Here Insert Name and Title of the Officer	
personally	appeared	Dou	ug Ford	
	• •		Name(\$) of Signer(\$)	

who proved to me on the basis of satisfactory evidence to be the person(s) whose name(s) is/dre subscribed to the within instrument and acknowledged to me that he/she/th/ey executed the same in his/h/er/th/eir authorized capacity(ies), and that by his/h/er/th/eir signature(s) on the instrument the person(s), or the entity upon behalf of which the person(s) acted, executed the instrument.

I certify under PENALTY OF PERJURY under the laws of the State of California that the foregoing paragraph is true and correct.

WITNESS my hand and official seal.

Signature

Signature of Notary Public

Place Notary Seal Above

CORBIN TYLER PIERCE Notary Public - California

Riverside County Commission # 2342474

y Comm. Expires Jan 19, 2025

OPTIONAL -

Though this section is optional, completing this information can deter alteration of the document or fraudulent reattachment of this form to an unintended document.

Description of						
Title or Type of Document: Performance Bond			ond	Document Date: 8/17/2022		
Number of Pages: Signer(s) Other Than Named Above:						
Capacity(ies) (
Signer's Name:			Sign	Signer's Name:		
Corporate Officer - Title(s):				Corporate Officer — Title(s):		
Partner -	Limited	General	Pa	Partner – Limited General		
Individual	Attorne	y in Fact	🗌 Ine	dividual	Attorne	y in Fact
Guardian or Conservator		🗆 Tr	ustee	Guardia	n or Conservator	
Other:			0	ther:		
Signer Is Representing:					1	

©2014 National Notary Association • www.NationalNotary.org • 1-800-US NOTARY (1-800-876-6827) Item #5907

÷7

 \sim . • ÷

۰. .

· •... •, • . • ÷ : • • . . •: -• . •

•

• • •- • -----۰. · · .

•

.....

• 1. . . . ••

•. . . A Commission Commission States CORRIN FULER PIERCE Notary Public - California Riverside Councy Commission # 1347474 My Commission # 1347474

Frederich Charles and an and the states of

.

x.

•••

. 11. ¹ : • •

CALIFORNIA ALL-PURPOSE ACKNOWLEDGMENT

CIVIL CODE § 1189

A notary public or other officer completing this certificate verifies only the identity of the individual who signed the document to which this certificate is attached, and not the truthfulness, accuracy, or validity of that document.				
State of California)			
County of Orange)			
On_August 17, 2022	before me, Brigid Lopez, Notary Public			
Date	Here Insert Name and Title of the Officer			
personally appeared	vett Lam			
	Name(s) of Signer(s)			

who proved to me on the basis of satisfactory evidence to be the person(s) whose name(s) is/axe subscribed to the within instrument and acknowledged to me that he/she/they executed the same in his/her/their authorized capacity(kes), and that by his/her/their signature(s) on the instrument the person(s), or the entity upon behalf of which the person(s) acted, executed the instrument.

I certify under PENALTY OF PERJURY under the laws of the State of California that the foregoing paragraph is true and correct.



WITNESS my hand and official seal.

Signature Signature of Notary Public

Place Notary Seal Above

OPTIONAL

Though this section is optional, completing this information can deter alteration of the document or fraudulent reattachment of this form to an unintended document.

Description of	Attached Document				
Title or Type c	of Document:	Docu	ment Date:		
Number of Pa	Number of Pages: Signer(s) Other Than Named Above:				
Capacity(ies)	Claimed by Signer(s)				
Signer's Name		Signer's Name:			
Corporate O	fficer — Title(s):	Corporate Of	Corporate Officer — Title(s):		
	Limited General	Partner – Limited General			
Individual	Attorney in Fact	Individual	Attorney in Fact		
Trustee	Guardian or Conservator	□ Trustee	Guardian or Conservator		
Other:		Other:			
	esenting:	Signer Is Representing:			
	1				

©2014 National Notary Association • www.NationalNotary.org • 1-800-US NOTARY (1-800-876-6827) Item #5907



This Power of Attorney limits the acts of those named herein, and they have no authority to bind the Company except in the manner and to the extent herein stated.

> Liberty Mutual Insurance Company The Ohio Casualty Insurance Company West American Insurance Company

Certificate No: 8208193-971991

Attorney or email H

POWER OF ATTORNEY

KNOWN ALL PERSONS BY THESE PRESENTS: That The Ohio Casualty Insurance Company is a corporation duly organized under the laws of the State of New Hampshire, that Liberty Mutual Insurance Company is a corporation duly organized under the laws of the State of Massachusetts, and West American Insurance Company is a corporation duly organized under the laws of the State of Indiana (herein collectively called the "Companies"), pursuant to and by authority herein set forth, does hereby name, constitute and appoint, Brian A. McGoldrick, Brigid Lopez, Evett Lam, Marisella Rivera

all of the city of Placentia state of CA each individually if there be more than one named, its true and lawful attorney-in-fact to make, execute, seal, acknowledge and deliver, for and on its behalf as surety and as its act and deed, any and all undertakings, bonds, recognizances and other surety obligations, in pursuance of these presents and shall be as binding upon the Companies as if they have been duly signed by the president and attested by the secretary of the Companies in their own proper persons.

IN WITNESS WHEREOF, this Power of Attorney has been subscribed by an authorized officer or official of the Companies and the corporate seals of the Companies have been affixed thereto this 21st day of June 2022





The Ohio Casualty Insurance Company West American Insurance Company By:

David M. Carey, Assistant Secretary

Liberty Mutual Insurance Company

guarantees State of PENNSYLVANIA SS County of MONTGOMERY

etter of credi

(POA) verification inquiries, HOSUR@libertymutual.com value On this 21st day of June 2022 before me personally appeared David M. Carey, who acknowledged himself to be the Assistant Secretary of Liberty Mutual Insurance Company, The Ohio Casualty Company, and West American Insurance Company, and that he, as such, being authorized so to do, execute the foregoing instrument for the purposes therein contained by signing on behalf of the corporations by himself as a duly authorized officer. loan, lette r residual

IN WITNESS WHEREOF, I have hereunto subscribed my name and affixed my notarial seal at King of Prussia, Pennsylvania, on the day and year first above written.

PAS TARY PUP

mmonwealth of Pennsylvania - Notary Sea resa Pastella, Notary Public Montgomery County My commission evolves March 28, 2025 Commission number 1126044 nin Ar

By: Ilress Pastella, Notary Public

Not valid for mortgage, note, currency rate, interest rate or This Power of Attorney is made and executed pursuant to and by authority of the following By-laws and Authorizations of The Ohio Casualty Insurance Company, Liberty Mutual Insurance Company, and West American Insurance Company which resolutions are now in full force and effect reading as follows:

ARTICLE IV - OFFICERS: Section 12. Power of Attorney.

and/or Power of il 610-832-8240 Any officer or other official of the Corporation authorized for that purpose in writing by the Chairman or the President, and subject to such limitation as the Chairman or the President may prescribe, shall appoint such attorneys-in-fact, as may be necessary to act in behalf of the Corporation to make, execute, seal, acknowledge and deliver as surely bond ar ase call (any and all undertakings, bonds, recognizances and other surety obligations. Such attorneys-in-fact, subject to the limitations set forth in their respective powers of attorney, shall For bon please have full power to bind the Corporation by their signature and execution of any such instruments and to attach thereto the seal of the Corporation. When so executed, such instruments shall be as binding as if signed by the President and attested to by the Secretary. Any power or authority granted to any representative or attorney-in-fact under the provisions of this article may be revoked at any time by the Board, the Chairman, the President or by the officer or officers granting such power or authority.

ARTICLE XIII - Execution of Contracts: Section 5. Surety Bonds and Undertakings.

Any officer of the Company authorized for that purpose in writing by the chairman or the president, and subject to such limitations as the chairman or the president may prescribe, shall appoint such attorneys-in-fact, as may be necessary to act in behalf of the Company to make, execute, seal, acknowledge and deliver as surety any and all undertakings, bonds, recognizances and other surety obligations. Such attorneys-in-fact subject to the limitations set forth in their respective powers of attorney, shall have full power to bind the Company by their signature and execution of any such instruments and to attach thereto the seal of the Company. When so executed such instruments shall be as binding as if signed by the president and attested by the secretary.

Certificate of Designation - The President of the Company, acting pursuant to the Bylaws of the Company, authorizes David M. Carey, Assistant Secretary to appoint such attorneys-infact as may be necessary to act on behalf of the Company to make, execute, seal, acknowledge and deliver as surety any and all undertakings, bonds, recognizances and other surety obligations.

Authorization - By unanimous consent of the Company's Board of Directors, the Company consents that facsimile or mechanically reproduced signature of any assistant secretary of the Company, wherever appearing upon a certified copy of any power of attorney issued by the Company in connection with surety bonds, shall be valid and binding upon the Company with the same force and effect as though manually affixed.

I, Renee C. Llewellyn, the undersigned, Assistant Secretary, The Ohio Casualty Insurance Company, Liberty Mutual Insurance Company, and West American Insurance Company do hereby certify that the original power of attorney of which the foregoing is a full, true and correct copy of the Power of Attorney executed by said Companies, is in full force and effect and has not been revoked.

IN TESTIMONY WHEREOF, I have hereunto set my hand and affixed the seals of said Companies this 17th day of August 10. J.M.



LMS-12873 LMIC QCIC WAIC Multi Co 02/21

ATTACHMENTS

ATTACHMENT A

SCOPE OF WORK

SCOPE OF WORK

- 1. SCOPE OF WORK: Slurry Seal Group 2222 involves furnishing all labor, materials, equipment, services, and construction related to slurry seal work on existing paved roadways in various areas throughout the City of San Diego. The work includes: placement of rubber polymer modified slurry (RPMS), crack sealing, removal of humps & pavement irregularities, asphalt mill and pave, and dig-outs, pavement base repairs, milling and disposal of pavement fabric, development of a QA/QC plan that includes inspection and testing for asphalt and slurry work, replacing traffic signal detection loops and stub outs, adjusting existing City manhole frames and covers to grade, raising appurtenances to grade (water, sewer), raising survey monuments to grade, reconstructing survey monument boxes, street and sidewalk sweeping, removal and replacement of existing thermoplastic striping and markings/legends, traffic control drawings & permits, weed abatement, storm drain inlet protection, installation of inlet markings, sediment control, and possible night and weekend work. All work would occur within the public right-of-way (paved streets) or previously disturbed non-sensitive areas only, and outside of the City's Multiple Habitat Planning Area (MHPA). No sensitive vegetation would be impacted or removed. Storm Water Best Management Practices (BMPs) for erosion control preventing discharge, as well as Traffic Control Plan (TCP) would be implemented throughout construction.
 - **1.1.** The Work shall be performed in accordance with:
 - **1.1.1.** The Notice Inviting Bids, **Appendix G**, Striping Plans and the Striping and Signage plans provided in the link below, inclusive:
 - a) Appendix G List of Proposed Work
 - b) https://drive.google.com/drive/folders/1kkm1fhwkr9fzwoITcNTd684mSjCaUCLV?usp=sharing
- 2. LOCATION OF WORK: The location of the Work is as follows:

See Appendix H – Overall Location Map and Appendix I – Resurfacing Limit Maps

3. CONTRACT TIME: The Contract Time for completion of the Work shall be **110 Working Days**.

ATTACHMENT B

RESERVED

ATTACHMENT C

EQUAL OPPORTUNITY CONTRACTING PROGRAM

EQUAL OPPORTUNITY CONTRACTING PROGRAM (EOCP)

SECTION A - GENERAL REQUIREMENTS

A. INTRODUCTION.

- 1. This document sets forth the following specifications:
 - a) The City's general EOCP requirements for all Construction Contracts.
 - b) Special Provisions for Contracts subject to SLBE and ELBE requirements only.
- 2. Additional requirements may apply for state or federally funded projects.
- 3. These requirements shall be included as Contract provisions for all Subcontracts.
- 4. The City specified forms, instructions, and guides are available for download from the EOCP's web site at: <u>http://www.sandiego.gov/eoc/forms/index.shtml</u>

B. GENERAL.

- 1. The City of San Diego promotes equal employment and subcontracting opportunities.
- 2. The City is committed to ensuring that taxpayer dollars spent on public Contracts are not paid to businesses that practice discrimination in employment or subcontracting.
- 3. The City encourages all companies seeking to do business with the City to share this commitment.

C. DEFINITIONS.

- 1. For the purpose of these requirements: Terms "Bid" and "Proposal", "Bidder" and "Proposer", "Subcontractor" and "Subconsultant", "Contractor" and "Consultant", "Contractor" and "Prime Contractor", "Consultant" and "Professional Service Provider", "Suppliers" and "Vendors", "Suppliers" and "Dealers", and "Suppliers" and "Manufacturers" may have been used interchangeably.
- 2. The following definitions apply:
 - a) **Emerging Business Enterprise (EBE)** A for-profit business that is independently owned and operated; that is not a subsidiary or franchise of another business and whose gross annual receipts do not exceed the amount set by the City Manager and that meets all other criteria set forth in regulations implementing Municipal Code Chapter 2, Article 2, Division 36. The City Manager shall review the threshold amount for EBEs on an annual basis and adjust as necessary to reflect changes in the marketplace.
 - b) **Emerging Local Business Enterprise (ELBE)** A Local Business Enterprise that is also an Emerging Business Enterprise.

- c) **Minority Business Enterprise (MBE)** A certified business that is at least fifty-one percent (51%) owned by one or more minority individuals, or, in the case of a publicly owned business at least fifty-one percent (51%) of the stock is owned by one or more minority individuals; and (2) whose daily business operations are managed and directed by one or more minorities owners. Minorities include the groups with the following ethnic origins: African, Asian Pacific, Asian Subcontinent, Hispanic, Native Alaskan, Native American, and Native Hawaiian.
- d) **Women Business Enterprise (WBE)** A certified business that is at least fifty-one percent (51%) owned by a woman or women, or, in the case of a publicly owned business at least fifty-one percent (51%) of the stock is owned by one or more women; and (2) whose daily business operations are managed and directed by one or more women owners.
- e) **Disadvantaged Business Enterprise (DBE)** a certified business that is at least fifty-one percent (51%) owned by socially and economically disadvantaged individuals, or, in the case of a publicly owned business at least fifty-one percent (51%) of the stock is owned by one or more socially and economically disadvantaged individuals; and (2) whose daily business operations are managed and directed by one or more socially and economically disadvantaged owners.
- f) Disabled Veteran Business Enterprise (DVBE) A certified business that is at least fifty-one percent (51%) owned by one or more disabled veterans; and (2) business operations must be managed and controlled by one or more disabled veterans. Disabled Veteran is a veteran of the U.S. military, naval, or air service; the veteran must have a service-connected disability of at least 10% or more; and the veteran must reside in California.
- g) **Other Business Enterprise (OBE)** Any business which does not otherwise qualify as a Minority, Woman, Disadvantaged, or Disabled Veteran Business Enterprise.
- h) Small Business Enterprise (SBE) A for-profit business that is independently owned and operated; that is not a subsidiary or franchise of another business and whose gross annual receipts do not exceed the amount set by the City Manager and that meets all other criteria set forth in regulations implementing Municipal Code Chapter 2, Article 2, Division 36. The City Manager shall review the threshold amount for SBEs on an annual basis and adjust as necessary to reflect changes in the marketplace. A business certified as a Micro Business (MB) or a Disabled Veteran Business Enterprise (DVBE) by the State of California and that has provided proof of such certification to the City Manager shall be deemed to be an SBE.

i) **Small Local Business Enterprise (SLBE)** - A Local Business Enterprise that is also a Small Business Enterprise.

D. CITY'S EQUAL OPPORTUNITY COMMITMENT.

1. Nondiscrimination in Contracting Ordinance.

a) You, your Subcontractors, and Suppliers shall comply with the requirements of the City's Nondiscrimination in Contracting Ordinance, San Diego Municipal Code §§22.3501 through 22.3517.

You shall not discriminate on the basis of race, gender, gender expression, gender identity, religion, national origin, ethnicity, sexual orientation, age, or disability in the solicitation, selection, hiring, or treatment of subcontractors, vendors, or suppliers. You shall provide equal opportunity for Subcontractors to participate in subcontracting opportunities. You understand and agree that the violation of this clause shall be considered a material breach of the Contract and may result in Contract termination, debarment, or other sanctions.

You shall include the foregoing clause in all Contracts between you and your Subcontractors and Suppliers.

- b) **Disclosure of Discrimination Complaints.** As part of its Bid or Proposal, you shall provide to the City a list of all instances within the past 10 years where a complaint was filed or pending against you in a legal or administrative proceeding alleging that you discriminated against your employees, Subcontractors, vendors, or suppliers, and a description of the status or resolution of that complaint, including any remedial action taken.
- c) Upon the City's request, You agree to provide to the City, within 60 Calendar Days, a truthful and complete list of the names of all Subcontractors and Suppliers that you have used in the past 5 years on any of your Contracts that were undertaken within the San Diego County, including the total dollar amount paid by you for each Subcontract or supply Contract.
- d) You further agree to fully cooperate in any investigation conducted by the City pursuant to the City's Nondiscrimination in Contracting Ordinance, Municipal Code §§22.3501 through 22.3517. You understand and agree that violation of this clause shall be considered a material breach of the Contract and may result in remedies being ordered against you up to and including contract termination, debarment, and other sanctions for the violation of the provisions of the Nondiscrimination in Contracting Ordinance. You further understand and agree that the procedures, remedies, and sanctions provided for in the Nondiscrimination in Contracting Ordinance apply only to violations of the Ordinance.

E. EQUAL EMPLOYMENT OPPORTUNITY OUTREACH PROGRAM.

1. You, your Subcontractors, and Suppliers shall comply with the City's Equal Employment Opportunity Outreach Program, San Diego Municipal Code §§22.2701 through 22.2707.

You shall not discriminate against any employee or applicant for employment on any basis prohibited by law. You shall provide equal opportunity in all employment practices. You shall ensure that your Subcontractors comply with this program. Nothing in this section shall be interpreted to hold you liable for any discriminatory practices of your Subcontractors.

You shall include the foregoing clause in all Contracts between you and your Subcontractors and Suppliers.

- 2. If the Contract is competitively solicited, the selected Bidder shall submit a Work Force Report (Form BB05) within 10 Working Days after receipt by the Bidder to the City for approval as specified in the Notice of Intent to Award letter.
- 3. The selected Bidder shall submit an Equal Employment Opportunity Plan if a Work Force Report is submitted and if the City determines that there are under-representations when compared to County Labor Force Availability data.
- 4. If the selected Bidder submits an Equal Employment Opportunity Plan, it shall include the following assurances:
 - a) You shall maintain a working environment free of discrimination, harassment, intimidation, and coercion at all Sites and in all facilities at which your employees are assigned to Work.
 - b) You shall review your EEO Policy annually with all on-Site supervisors involved in employment decisions.
 - c) You shall disseminate and review your EEO Policy with all employees at least once a year, post the policy statement and EEO posters on all company bulletin boards and job sites, and document every dissemination, review, and posting with a written record to identify the time, place, employees present, subject matter, and disposition of meetings.
 - d) You shall review, at least annually, all supervisors' adherence to and performance under the EEO Policy and maintain written documentation of these reviews.
 - e) You shall discuss your EEO Policy Statement with Subcontractors with whom you anticipate doing business, including the EEO Policy Statement in your Subcontracts, and provide such documentation to the City upon request.

- f) You shall document and maintain a record of all Bid solicitations and outreach efforts to and from Subcontractors, contractor associations, and other business associations.
- g) You shall disseminate your EEO Policy externally through various media, including the media of people of color and women, in advertisements to recruit. Maintain files documenting these efforts and provide copies of these advertisements to the City upon request.
- h) You shall disseminate your EEO Policy to union and community organizations.
- You shall provide immediate written notification to the City when any union referral process has impeded your efforts to maintain your EEO Policy.
- j) You shall maintain a current list of recruitment sources, including those outreaching to people of color and women, and provide written notification of employment opportunities to these recruitment sources with a record of the organizations' responses.
- k) You shall maintain a current file of names, addresses and phone numbers of each walk-in applicant, including people of color and women, and referrals from unions, recruitment sources, or community organizations with a description of the employment action taken.
- I) You shall encourage all present employees, including people of color and women employees, to recruit others.
- m) You shall maintain all employment selection process information with records of all tests and other selection criteria.
- n) You shall develop and maintain documentation for on-the-job training opportunities, participate in training programs, or both for all of your employees, including people of color and women, and establish apprenticeship, trainee, and upgrade programs relevant to your employment needs.
- You shall conduct, at least annually, an inventory and evaluation of all employees for promotional opportunities and encourage all employees to seek and prepare appropriately for such opportunities.
- p) You shall ensure that the company's working environment and activities are non-segregated except for providing separate or singleuser toilets and necessary changing facilities to assure privacy between the sexes.

F. SUBCONTRACTING.

1. The City encourages all eligible business enterprises to participate in City contracts as a Contractor, Subcontractor, and joint venture partner with you, your Subcontractors, or your Suppliers. You are encouraged to take positive steps to diversify and expand your Subcontractor solicitation base and to offer

subcontracting opportunities to all eligible business firms including SLBEs, ELBEs, MBEs, WBEs, DBEs, DVBEs, and OBEs.

- 2. For Subcontractor participation level requirements, see the Contract Documents where applicable.
- 3. For the purposes of achieving the mandatory Subcontractor participation percentages, City percentage calculations will not account for the following:
 - a) "Field Orders" and "City Contingency" Bid items.
 - b) Alternate Bid items.
 - c) Allowance Bid items designated as "EOC Type II".
- 4. Allowance Bid items designated as "EOC Type I" will be considered as part of the Base Bid and will be included in the percentage calculation.
- 5. Each joint venture partner shall be responsible for a clearly defined Scope of Work. In addition, an agreement shall be submitted and signed by all parties identifying the extent to which each joint venture partner shares in ownership, control, management, risk, and profits of the joint venture.

G. LISTS OF SUBCONTRACTORS AND SUPPLIERS.

- 1. You shall comply with the Subletting and Subcontracting Fair Practices Act, Public Contract Code §§4100 through 4113, inclusive.
- 2. You shall list all Subcontractors who will receive more than 0.5% of the total Bid amount or \$10,000, whichever is greater on the form provided in the Contract Documents (Subcontractors list).
- 3. The Subcontractors list shall include the Subcontractor's name, telephone number including area code, physical address, Scope of Work, the dollar amount of the proposed Subcontract, the California contractor license number, the Public Works contractor registration number issued pursuant to Section 1725.5 of the Labor Code, and the Subcontractor's certification status with the name of the certifying agency.
- 4. The listed Subcontractor shall be appropriately licensed pursuant to Contractor License Laws.
- 5. For Design-Build Contracts, refer to the RFQ and RFP for each Project or Task Order.

H. SUBCONTRACTOR AND SUPPLIER SUBSTITUTIONS.

- 1. Listed Subcontractors and Suppliers shall not be substituted without the Express authorization of the City or its duly authorized agent.
- 2. Request for Subcontractor or Supplier substitution shall be made in writing to Purchasing & Contracting Department, Public Works Division, Attention Contract Specialist, 1200 3rd Ave., Suite 200, MS 56P, San Diego, CA 92101 with a copy to the Engineer.

- 3. The request shall include a thorough explanation of the reason(s) for the substitution, including dollar amounts and a letter from each substituted Subcontractor or Supplier stating that they (the Subcontractors or Suppliers) release all interest in working on the Project and written confirmation from the new Subcontractor or Supplier stating that they agree to work on the Project along with the dollar value of the Work to be performed.
- 4. Written approval of the substitution request shall be received by you or from the City or its authorized officer prior to any unlisted Subcontractor or Supplier performing Work on the Project.
- 5. Substitution of Subcontractors and Suppliers without authorization shall subject you to those penalties set forth in Public Contract Code §4110.
- 6. Requests for Supplier substitution shall be made in writing at least 10 Days prior to the provision of materials, supplies, or services by the proposed Supplier and shall include proof of written notice to the originally listed Supplier of the proposed substitution.
- 7. A Contractor whose Bid is accepted shall not:
 - a) Substitute a person as Subcontractor or Supplier in place of the Subcontractor or Supplier listed in the original bid, except that the City, or it's duly authorized officer, may consent to the substitution of another person as a Subcontractor or Supplier in any of the following situations:
 - i. When the Subcontractor or Supplier listed in the Bid, after having a reasonable opportunity to do so, fails or refuses to execute a written Contract for the scope of work specified in the subcontractor's bid and at the price specified in the subcontractor's bid, when that written contract, based upon the general terms, conditions, plans, and specifications for the project involved or the terms of the subcontractor's written bid, is presented to the subcontractor by the prime contractor.
 - ii. When the listed Subcontractor or Supplier becomes insolvent or the subject of an order for relief in bankruptcy.
 - iii. When the listed Subcontractor or Supplier fails or refuses to perform his or her subcontract.
 - iv. When the listed Subcontractor fails or refuses to meet bond requirements as set forth in Public Contract Code §4108.
 - v. When you demonstrate to the City or it's duly authorized officer, subject to the provisions set forth in Public Contract Code §4107.5, that the name of the Subcontractor was listed as the result of an inadvertent clerical error.
 - vi. When the listed Subcontractor is not licensed pursuant to Contractor License Law.

- vii. When the City, or it's duly authorized officer, determines that the Work performed by the listed Subcontractor or that the materials or supplies provided by the listed Supplier are substantially unsatisfactory and not in substantial accordance with the Plans and specifications or that the Subcontractor or Supplier is substantially delaying or disrupting the progress of the Work.
- viii. When the listed Subcontractor is ineligible to work on a public works project pursuant to §§1777.1 or 1777.7 of the Labor Code.
- ix. When the City or its duly authorized agent determines that the listed Subcontractor is not a responsible contractor.
- b) Permit a Contract to be voluntarily assigned or transferred or allow it to be performed by anyone other than the original Subcontractor, Supplier listed in the original Bid without the consent of the City, or it's duly authorized officer.
- c) Other than in the performance of "Change Orders" causing changes or deviations from the Contract, sublet or subcontract any portion of the Work, or contract for materials or supplies in excess of 0.5% of your total bid or \$10,000, whichever is greater, as to which his or her original Bid did not designate a Subcontractor or Supplier.
- 8. Following receipt of notice from you of the proposed substitution of a Subcontractor or Supplier, the listed Subcontractor or Supplier who has been so notified shall have 5 Working Days within which to submit written objections to the substitution to the Contract Specialist with a copy to the Engineer. Failure to file these written objections shall constitute the listed Subcontractor or Supplier's consent to the substitution. If written objections are filed, the City shall give notice in writing of at least 5 Working Days to the listed Subcontractor or Supplier of a hearing by the City on your request for substitution.

I. PROMPT PAYMENT.

- 1. You or your Subcontractors shall pay to any subcontractor, not later than 7 Calendar Days of receipt of each progress payment, unless otherwise agreed to in writing, the respective amounts allowed you on account of the Work performed by the Subcontractors, to the extent of each Subcontractor's interest therein. In cases of Subcontractor performance deficiencies, you shall make written notice of any withholding to the Subcontractor with a copy to the Contracts Specialist. Upon correction of the deficiency, you shall pay the Subcontractor the amount previously withheld within 14 Calendar Days after payment by the City.
- 2. Any violation of California Business and Professions Code, §7108.5 concerning prompt payment to Subcontractors shall subject the violating Contractor or Subcontractor to the penalties, sanctions, and other remedies of that section.

This requirement shall not be construed to limit or impair any contractual, administrative, or judicial remedies otherwise available to you or your Subcontractor in the event of a dispute involving late payment or nonpayment by the Prime Contractor, deficient subcontract performance, or noncompliance by a Subcontractor.

J. PROMPT PAYMENT OF FUNDS WITHHELD TO SUBCONTRACTORS.

- 1. The City will hold retention from you and will make prompt and regular incremental acceptances of portions, as determined by the Engineer, of the Work and pay retention to you based on these acceptances.
- 2. You or your Subcontractors shall return all monies withheld in retention from a Subcontractor within 30 Calendar Days after receiving payment for Work satisfactorily completed and accepted including incremental acceptances of portions of the Work by the City.
- 3. Federal law (49CFR26.29) requires that any delay or postponement of payment over 30 Calendar Days may take place only for good cause and with the City's prior written approval. Any violation of this provision by you or your Subcontractor shall subject you or your Subcontractor to the penalties, sanctions, and other remedies specified in §7108.5 of the Business and Professions Code.
- 4. These requirements shall not be construed to limit or impair any contractual, administrative, or judicial remedies otherwise available to you or your Subcontractor in the event of a dispute involving late payment or nonpayment by you, deficient subcontract performance, or noncompliance by a Subcontractor.

K. CERTIFICATION.

- 1. The City accepts certifications of DBE, DVBE, MBE, SMBE, SWBE, or WBE by any of the following certifying agencies:
 - a) Current certification by the State of California Department of Transportation (CALTRANS) as DBE, SMBE, or SWBE.
 - b) Current MBE, WBE, or DVBE certification from the California Public Utilities Commission.
 - c) DVBE certification is received from the State of California's Department of General Services, Office of Small and Minority Business.
 - d) Current certification by the City of Los Angles as DBE, WBE, or MBE.
 - e) Subcontractors' valid proof of certification status (copies of MBE, WBE, DBE, or DVBE certifications) shall be submitted as required.

L. CONTRACT RECORDS AND REPORTS.

1. You shall maintain records of all subcontracts and invoices from your Subcontractors and Suppliers for work on this project. Records shall show

name, telephone number including area code, and business address of each Subcontractor, Supplier, and joint venture partner, and the total amount actually paid to each firm. Project relevant records, regardless of tier, may be periodically reviewed by the City.

- 2. You shall retain all records, books, papers, and documents pertinent to the Contract for a period of not less than 5 years after Notice of Completion and allow access to said records by the City's authorized representatives.
- 3. You shall submit the following reports using the City's web-based contract compliance (Prism® portal):
 - a. **Monthly Payment.** You shall submit Monthly Payment Reporting by the 10th day of the subsequent month. Incomplete and/or delinquent reporting may cause payment delays, non-payment of invoices, or both.
- 4. The records maintained under item 1, described above, shall be consolidated into a Final Summary Report, certified as correct by an authorized representative of the Contractor. The Final Summary Report shall include all subcontracting activities and be sent to the EOCP Program Manager prior to Acceptance. Failure to comply may result in assessment of liquidated damages or withholding of retention. The City will review and verify 100% of subcontract participation reported in the Final Summary Report prior to approval and release of final retention to you. In the event your Subcontractors are owed money for completed Work, the City may authorize payment to subcontractor via a joint check from the withheld retention.

EQUAL OPPORTUNITY CONTRACTING PROGRAM (EOCP)

SECTION B - SLBE-ELBE SUBCONTRACTING REQUIREMENTS

THESE SPECIAL PROVISIONS SUPPLEMENT THE POLICIES AND REQUIREMENTS ESTABLISHED BY THE CITY OF SAN DIEGO EQUAL OPPORTUNITY CONTRACTING PROGRAM SPECIFIED IN THE CITY'S GENERAL EOCP REQUIREMENTS.

A. GENERAL.

- 1. It is the City's policy to encourage greater availability, capacity development, and contract participation by SLBE and ELBE firms in City contracts. This policy is, in part, intended to further the City's compelling interest to stimulate economic development through the support and empowerment of the local community, ensure that it is neither an active nor passive participant in marketplace discrimination, and promote equal opportunity for all segments of the contracting community.
- 2. The City is committed to maximizing subcontracting opportunities for all qualified and available firms.
- 3. This policy applies to City-funded construction contracts. Bidders shall be fully informed of this policy as set forth in these specifications. Mandatory or voluntary subcontracting percentages, Bid Discounts, and restricted competitions are specified in the Contract Documents.
- 4. You shall make subcontracting opportunities available to a broad base of qualified Subcontractors and shall achieve the minimum SLBE-ELBE Subcontractor participation identified for your project.
- 5. Failure to subcontract the specified minimum (mandatory) percentages of the Bid to qualified available SLBE-ELBE Subcontractors will cause a Bid to be rejected as non-responsive unless the Bidder has demonstrated compliance with the affirmative steps as specified in the City's document titled "Small Local Business (SLBE) Program, INSTRUCTIONS FOR BIDDERS COMPLETING THE GOOD FAITH EFFORT SUBMITTAL" and has submitted documentation showing that all required positive efforts were made prior to the Bid submittal due date. The required Good Faith Effort (GFE) documentation shall be submitted to the Contract Specialist. The instructions for completing the good faith effort submittal can be found on the City's website:

https://www.sandiego.gov/sites/default/files/legacy/eoc/pdf/slbegfeinst.pdf

6. The current list of certified SLBE-ELBE firms and information for completing the GFE submittal can be found on the City's EOC Department website:

http://www.sandiego.gov/eoc/programs/slbe.shtml

7. These requirements may be waived, at the City's sole discretion, on projects deemed inappropriate for subcontracting participation.

B. DEFINITIONS.

- 1. The following definitions shall be used in conjunction with these specifications:
 - a) **Bid Discount** Additional inducements or enhancements in the bidding process that are designed to increase the chances for the selection of SLBE firms in competition with other firms.
 - b) Commercially Useful Function An SLBE-ELBE performs a commercially useful function when it is responsible for the execution of the Work and is carrying out its responsibilities by actually performing, managing, and supervising the Work involved. To perform a commercially useful function, the SLBE-ELBE shall also be responsible, with respect to materials and supplies used on the Contract, for negotiating price, determining quantity and quality, ordering the material, and installing (where applicable) and paying for the material itself.

To determine whether an SLBE-ELBE is performing a commercially useful function, an evaluation will be performed of the amount of Work subcontracted, normal industry practices, whether the amount the SLBE-ELBE firm is to be paid under the contract is commensurate with the Work it is actually performing and the SLBE-ELBE credit claimed for its performance of the Work, and other relevant factors. Specifically, an SLBE-ELBE does not perform a commercially useful function if its role is limited to that of an extra participant in a transaction, contract, or project through which funds are passed in order to obtain the appearance of meaningful and useful SLBE-ELBE participation, when in similar transactions in which SLBE-ELBE firms do not participate, there is no such role performed.

- c) **Good Faith Efforts (GFE)** Documentation of the Bidder's intent to comply with SLBE Program goals and procedures included in the City's SLBE Program, Instructions for Completing Good Faith Effort Submittal available from the City's EOCP website or the Contract Specialist.
- d) Independently Owned, Managed, and Operated Ownership of a SLBE-ELBE firm shall be direct, independent, and by individuals only. Business firms that are owned by other businesses or by the principals or owners of other businesses that cannot themselves qualify under the SLBE-ELBE eligibility requirements shall not be eligible to participate in the Program. Moreover, the day-to-day management of the SLBE-ELBE firm shall be direct and independent of the influence of any other businesses that cannot themselves qualify under the SLBE-ELBE eligibility requirements.
- e) **Joint Venture** An association of two or more persons or business entities that is formed for the single purpose of carrying out a single defined business enterprise for which purpose they combine their

capital, efforts, skills, knowledge, or property. Joint ventures shall be established by written agreement to qualify for this program.

- f) **Local Business Enterprise ("LBE")** A firm having a Principal Place of Business and a Significant Employment Presence in San Diego County, California that has been in operation for 12 consecutive months and a valid business tax certificate. This definition is subsumed within the definition of Small Local Business Enterprise.
- g) **Minor Construction Program** A program developed for bidding exclusively among SLBE-ELBE Construction firms.
- h) **Principal Place of Business** A location wherein a firm maintains a physical office and through which it obtains no less than 50% of its overall customers or sales dollars.
- i) **Protégé** A firm that has been approved and is an active participant in the City's Mentor-Protégé Program and that has signed the required program participation agreement and has been assigned a mentor.
- j) **Significant Employee Presence** No less than 25% of a firm's total number of employees are domiciled in San Diego County.

C. SUBCONTRACTOR PARTICIPATION.

- For the purpose of satisfying subcontracting participation requirements, only 1st tier SLBE-ELBE Subcontractors will be recognized as participants in the Contract according to the following criteria:
 - a) For credit to be allowed toward a respective participation level, all listed SLBE-ELBE firms shall have been certified by the Bid due date.
 - b) The Subcontractor shall perform a commercially useful function for credit to be allowed toward subcontractor participation levels. The Subcontractor shall be required by you to be responsible for the execution of a distinct element of the Work and shall carry out its responsibility by actually performing and supervising its own workforce.
 - c) If the Bidder is seeking the recognition of materials, supplies, or both towards achieving any mandatory subcontracting participation level, the Bidder shall indicate on Form AA40 Named Equipment/Material Supplier List with the Bid the following:
 - i. If the materials or supplies are obtained from a SLBE-ELBE manufacturer, the Bidder will receive 100% of the cost of the materials or supplies toward SLBE participation. For the purposes of counting SLBE-ELBE participation, a manufacturer is a firm that operates or maintains a factory or establishment that produces, on the premises, the materials, supplies, articles, or equipment required under the Contract and of the general character described by the specifications.

- ii. If the materials or supplies are obtained from a SLBE-ELBE supplier, the Bidder will receive 60% of the cost of the materials or supplies toward SLBE participation. For the purposes of counting SLBE-ELBE participation a Supplier is a firm that owns, operates, or maintains a store, warehouse, or other establishment in which the materials, supplies, articles or equipment of the general character described by the specifications and required under the Contract are bought, kept in stock, and regularly sold or leased to the public in the usual course of business. To be a supplier, the firm shall be an established, regular business that engages, as its principal business and under its own name, in the purchase and sale or lease of the products in question. A person may be a supplier in such bulk items as petroleum products, steel, cement, gravel, stone, or asphalt without owning, operating, or maintaining a place of business if the person both owns and operates distribution equipment for the products. Any supplementing of the suppliers' own distribution equipment shall be by a long-term lease agreement and shall not be on an ad hoc or contract-by-contract basis.
- iii. If the materials or supplies are obtained from a SLBE-ELBE, which is neither a manufacturer nor a supplier, the entire amount of fees or commissions charged for assistance in the procurement of the materials and supplies, fees or transportation charges for the delivery of materials or supplies required on a job site will be counted toward SLBE-ELBE participation, provided the fees are reasonable and not excessive as compared with fees customarily allowed for similar services. No portion of the cost of the materials and supplies themselves will be counted toward SLBE-ELBE participation.
- d) If the Bidder is seeking the recognition of SLBE-ELBE Trucking towards achieving any mandatory subcontracting participation level, the Bidder shall indicate it on Form AA35 – List of Subcontractors with the Bid. The following factors will be evaluated in determining the credit to be allowed toward the respective participation level:
 - i. The SLBE-ELBE shall be responsible for the management and supervision of the entire trucking operation for which it is getting credit on a particular Contract and there shall not be a contrived arrangement for the purpose of counting SLBE-ELBE participation.
 - ii. The SLBE-ELBE shall itself own and operate at least 1 fully licensed, insured, and operational truck used on the Contract.

- iii. The SLBE-ELBE receives credit for the total value of the transportation services it provides on the Contract using trucks it owns, insures, and operates using drivers it employs.
- iv. The SLBE-ELBE may lease trucks from another SLBE-ELBE firm including an owner-operator who is certified as a SLBE-ELBE. The SLBE-ELBE who leases trucks from another SLBE-ELBE receives credit for the total value of the transportation services the lessee SLBE-ELBE provides on the contract.
- v. The SLBE-ELBE may also lease trucks from a non-SLBE-ELBE firm, including an owner-operator. The SLBE-ELBE who leases trucks from a non-SLBE-ELBE is entitled to credit for the total value of transportation services provided by non-SLBE-ELBE lessees not to exceed the value of transportation services provided by SLBE-ELBE owned trucks on the contract. Additional participation by non-SLBE-ELBE lessees receive credit only for the fee or commission it receives as a result of the lease arrangement.
- vi. A lease shall indicate that the SLBE-ELBE has exclusive use of and control over the truck. This does not preclude the leased truck from working for others during the term of the lease with the consent of the SLBE-ELBE so long as the lease gives the SLBE-ELBE absolute priority for use of the leased truck.

D. SLBE-ELBE SUBCONTRACTOR PARTICIPATION PERCENTAGES.

- 1. Contracts valued at \$1,000,000 and above will be considered Major Public Works Contracts and will include a mandatory Subcontractor participation requirement for SLBE–ELBE firms.
 - a) The Bidder shall achieve the mandatory Subcontractor participation requirement or demonstrate GFE.
 - b) The Bidders shall indicate the participation on Forms AA35 List of Subcontractors and AA40 - Named Equipment/Material Supplier List as applicable regardless of the dollar value.
 - c) An SLBE-ELBE Bidder may count its own participation toward achieving the mandatory goal as long as the SLBE-ELBE Bidder performs 51% of the Contract Price.
- 2. Contracts Valued over \$500,000 and under \$1,000,000 will also be considered Major Public Works Contracts and will include the mandatory subcontractor participation requirements described above and the following:
 - a) 5% bid discount for SLBE-ELBE firms.
 - b) Non-certified Contractor will receive 5% bid discount if they achieve the specified mandatory Subcontracting participations.

- c) Bid discounts shall not apply if the award will result in a total contract cost of \$50,000 in excess of the apparent lowest Bid.
- d) In the event of a tie bid between a SLBE-ELBE Bidder and a non-SLBE-ELBE Bidder, the SLBE-ELBE Bidder will be awarded the Contract.
- e) In the event of a tie bid between a discounted Bid and a nondiscounted Bid, the discounted Bid will be awarded the Contract.
- 3. Contracts valued over \$250,000 up to \$500,000 will be considered Minor Public Works Contracts and will be awarded through a competitive Bid process open only to City certified SLBE-ELBE firms. If there are no bidders or no responsible bidders, the Contract will be made available to all Bidders and will be subject to requirements listed in items 1 and 2 for Major Public Works Contracts above.
- 4. Contracts valued at \$250,000 and below will also be considered Minor Public Works Contracts and will be awarded through a competitive bid process open only to City certified ELBEs unless there are less than 2 firms available at which it will be awarded through a competitive process open only to the City certified SLBE-ELBE firms. If there are no bidders or no responsible bidders, the Contract will be made available to all Bidders and subject to requirements listed in items 1 and 2 for Major Public Works Contracts above.

E. JOINT VENTURES.

- 1. The City may allow for Joint Venture bid discounts on some Contracts. Contracts that allow for Joint Venture bid discounts will be designated in Bid documents. A firm that is bidding or competing for City Contracts may partner with a certified SLBE or ELBE to compete for Contracts as a Joint Venture.
- 2. A Joint Venture shall be between two entities with the same discipline or license as required by the City. Joint ventures will receive bid discounts depending on the SLBE or ELBE percentage of participation. To be eligible for a discount, a Joint Venture Agreement shall be approved by the City at the time of Bid submittal. The maximum allowable discount shall be 5%. The parties shall agree to enter in the relationship for the life of the projects.
- 3. Joint Venture shall submit a Joint Venture Management Plan, a Joint Venture Agreement, or both at least 2 weeks prior to the Bid due date. Copies of the Joint Venture applications are available upon request to the Contract Specialist. Each agreement or management plan shall include the following:
 - a) Detailed explanation of the financial contribution for each partner.
 - b) List of personnel and equipment used by each partner.
 - c) Detailed breakdown of the responsibilities of each partner.
 - d) Explanation of how the profits and losses will be distributed.
 - e) Description of the bonding capacity of each partner.
 - f) Management or incentive fees available for any one of the partners (if any).

- 4. Each Joint Venture partner shall perform a Commercially Useful Function. An SLBE or ELBE that relies on the resources and personnel of a non-SLBE or ELBE firm will not be deemed to perform a Commercially Useful Function.
- 5. Each Joint Venture partner shall possess licenses appropriate for the discipline for which a proposal is being submitted. If a Joint Venture is bidding on a single trade project, at the time of bid submittal, each Joint Venture partner shall possess the requisite specialty license for that trade bid.
- 6. The SLBE or ELBE partner shall clearly define the portion of the Work to be performed. This Work shall be of the similar type of Work the SLBE or ELBE partner performs in the normal course of its business. The Joint Venture Participation Form shall specify the Bid items to be performed by each individual Joint Venture partner. Lump sum Joint Venture participation shall not be acceptable.
- 7. Responsibilities of the SLBE or ELBE Joint Venture Partner:
 - a) The SLBE or ELBE partner shall share in the control, management responsibilities, risks and profits of the Joint Venture in proportion with the level of participation in the project.
 - b) The SLBE or ELBE partner shall perform Work that is commensurate with its experience.
 - c) The SLBE or ELBE partner shall use its own employees and equipment to perform its portion of the Work.
 - d) The Joint Venture as a whole shall perform Bid items that equal or exceed 50% of the Contract Price, excluding the cost of manufactured items, in order to be eligible for a Joint Venture discount.

F. MAINTAINING PARTICIPATION LEVELS.

- 1. Credit and preference points are earned based on the level of participation proposed prior to the award of the Contract. Once the Project begins you shall achieve and maintain the SLBE-ELBE participation levels for which credit and preference points were earned. You shall maintain the SLBE-ELBE percentages indicated at the Award of Contract and throughout the Contract Time.
- 2. If the City modifies the original Scope of Work, you shall make reasonable efforts to maintain the SLBE-ELBE participation for which creditor preference points were earned. If participation levels will be reduced, approval shall be received from the City prior to making changes.
- 3. You shall notify and obtain written approval from the City in advance of any reduction in subcontract scope, termination, or substitution for a designated SLBE-ELBE Subcontractor. Failure to do so shall constitute a material breach of the Contract.
- 4. If you fail to maintain the SLBE-ELBE participation listed at the time the Contract is awarded and have not received prior approval from the City, the

City may declare you in default and will be considered grounds for debarment under Chapter 2, Article 2, Division 8, of the San Diego Municipal Code.

G. SUBCONTRACTING EFFORTS REVIEW AND EVALUATION.

- 1. Documentation of your subcontracting efforts will be reviewed by EOCP to verify that you made subcontracting opportunities available to a broad base of qualified Subcontractors, negotiated in good faith with interested Subcontractors, and did not reject any bid for unlawful discriminatory reasons. The EOCP review is based on the federal "Six Good Faith Efforts" model.
- 2. The GFEs are required methods to ensure that all ELBE and SLBE firms have had the opportunity to compete for the City's Public Works procurements. The Six Good Faith Efforts, also known as affirmative steps, attract and utilize ELBE and SLBE firms:
 - a) Ensure ELBE firms are made aware of contracting opportunities to the fullest extent practicable through outreach and recruitment activities.
 - b) Make information of forthcoming opportunities available to SLBE-ELBE firms and arrange time for Contracts and establish delivery schedules, where requirements permit, in a way that encourages and facilitates participation by SLBE-ELBE firms in the competitive process. This includes posting solicitations for Bids or proposals to SLBE-ELBE firms for a minimum of 10 Working Days before the Bid or Proposal due date.
 - c) Consider in the contracting process whether firms competing for large Contracts could subcontract with SLBE-ELBE firms.
 - d) Encourage contracting with a consortium of ELBE-SLBE firms when a Contract is too large for one of these firms to handle individually.
 - e) Use the services and assistance of the City's EOC Office and the SLBE-ELBE Directory.
 - f) If you award subcontracts, require your Subcontractors to take the steps listed above.

H. GOOD FAITH EFFORT DOCUMENTATION.

 If the specified SLBE-ELBE Subcontractor participation percentages are not met, you shall submit information necessary to establish that adequate GFEs were taken to meet the Contract Subcontractor participation percentages. See the City's document titled "Small Local Business (SLBE) Program, INSTRUCTIONS FOR BIDDERS COMPLETING THE GOOD FAITH EFFORT SUBMITTAL." The instructions for completing the good faith effort submittal can be found on the City's website:

https://www.sandiego.gov/sites/default/files/legacy/eoc/pdf/slbegfeinst.pdf

I. SUBCONTRACTOR SUBSTITUTION.

1. Evidence of fraud or discrimination in the substitution of Subcontractors will result in sanctions including assessment of penalty fines, termination of Contract, or debarment. This section does not replace applicable California Public Contract Code.

J. FALSIFICATION OF SUB-AGREEMENT AND FRAUD.

1. Falsification or misrepresentation of a sub-agreement as to company name, Contract amount or actual Work performed by Subcontractors, or any falsification or fraud on the part your submission of documentation and forms pursuant to this program, will result in sanctions against you including assessment of penalty fines, termination of the Contract, or debarment. Instances of falsification or fraud which are indicative of an attempt by you to avoid subcontracting with certain categories of Subcontractors on the basis of race, gender, gender expression, gender identity, religion, national origin, ethnicity, sexual orientation, age, or disability shall be referred to the Equal Opportunity Contracting Program's Investigative Unit for possible violations of Article 2, Division 35 of the City Administrative Code, §§22.3501 et seq. (Nondiscrimination in Contracting).

K. RESOURCES.

1. The current list of certified SLBE-ELBE firms and information for completing the GFE submittal can be found on the City's EOC Department website:

http://www.sandiego.gov/eoc/programs/slbe.shtml

ATTACHMENT D

PREVAILING WAGE

PREVAILING WAGE

- 1. **PREVAILING WAGE RATES:** Pursuant to San Diego Municipal Code section 22.3019, construction, alteration, demolition, repair and maintenance work performed under this Contract is subject to State prevailing wage laws. For construction work performed under this Contract cumulatively exceeding \$25,000 and for alteration, demolition, repair and maintenance work performed under this Contract cumulatively exceeding \$15,000, the Contractor and its subcontractors shall comply with State prevailing wage laws including, but not limited to, the requirements listed below.
 - **1.1. Compliance with Prevailing Wage Requirements.** Pursuant to sections 1720 through 1861 of the California Labor Code, the Contractor and its subcontractors shall ensure that all workers who perform work under this Contract are paid not less than the prevailing rate of per diem wages as determined by the Director of the California Department of Industrial Relations (DIR). This includes work performed during the design and preconstruction phases of construction including, but not limited to, inspection and land surveying work.
 - **1.1.1.** Copies of such prevailing rate of per diem wages are on file at the City and are available for inspection to any interested party on request. Copies of the prevailing rate of per diem wages also may be found at <u>http://www.dir.ca.gov/OPRL/DPreWageDetermination.htm</u>. Contractor and its subcontractors shall post a copy of the prevailing rate of per diem wages determination at each job site and shall make them available to any interested party upon request.
 - **1.1.2.** The wage rates determined by the DIR refer to expiration dates. If the published wage rate does not refer to a predetermined wage rate to be paid after the expiration date, then the published rate of wage shall be in effect for the life of this Contract. If the published wage rate refers to a predetermined wage rate to become effective upon expiration of the published wage rate and the predetermined wage rate is on file with the DIR, such predetermined wage rate shall become effective on the date following the expiration date and shall apply to this Contract in the same manner as if it had been published in said publication. If the predetermined wage rate refers to one or more additional expiration dates with additional predetermined wage rates, which expiration date of the previous wage rate. If the last of such predetermined wage rates expires during the life of this Contract, such wage rate shall apply to the balance of the Contract.
 - **1.2. Penalties for Violations.** Contractor and its subcontractors shall comply with California Labor Code section 1775 in the event a worker is paid less than the prevailing wage rate for the work or craft in which the worker is employed. This shall be in addition to any other applicable penalties allowed under Labor Code sections 1720 1861.

- **1.3. Payroll Records.** Contractor and its subcontractors shall comply with California Labor Code section 1776, which generally requires keeping accurate payroll records, verifying and certifying payroll records, and making them available for inspection. Contractor shall require its subcontractors to also comply with section 1776. Contractor and its subcontractors shall submit weekly certified payroll records online via the City's web-based Labor Compliance Program. Contractor is responsible for ensuring its subcontractors submit certified payroll records to the City.
 - **1.3.1.** Contractor and their subcontractors shall also furnish records specified in Labor Code section 1776 directly to the Labor Commissioner in the manner required by Labor Code section 1771.4.
- **1.4. Apprentices.** Contractor and its subcontractors shall comply with California Labor Code sections 1777.5, 1777.6 and 1777.7 concerning the employment and wages of apprentices. Contractor is held responsible for the compliance of their subcontractors with sections 1777.5, 1777.6 and 1777.7.
- **1.5. Working Hours.** Contractor and their subcontractors shall comply with California Labor Code sections 1810 through 1815, including but not limited to: (i) restrict working hours on public works contracts to eight hours a day and forty hours a week, unless all hours worked in excess of 8 hours per day are compensated at not less than 1½ times the basic rate of pay; and (ii) specify penalties to be imposed on contractors and subcontractors of \$25 per worker per day for each day the worker works more than 8 hours per day and 40 hours per week in violation of California Labor Code sections1810 through 1815.
- **1.6. Required Provisions for Subcontracts.** Contractor shall include at a minimum a copy of the following provisions in any contract they enter into with a subcontractor: California Labor Code sections 1771, 1771.1, 1775, 1776, 1777.5, 1810, 1813, 1815, 1860 and 1861.
- **1.7. Labor Code Section 1861 Certification.** Contractor in accordance with California Labor Code section 3700 is required to secure the payment of compensation of its employees and by signing this Contract, Contractor certifies that "I am aware of the provisions of Section 3700 of the California Labor Code which require every employer to be insured against liability for workers' compensation or to undertake self-insurance in accordance with the provisions of that code, and I will comply with such provisions before commencing the performance of the work of this Contract."
- **1.8.** Labor Compliance Program. The City has its own Labor Compliance Program authorized in August 2011 by the DIR. The City will withhold contract payments when payroll records are delinquent or deemed inadequate by the City or other governmental entity, or it has been established after an investigation by the City or other governmental entity that underpayment(s) have occurred. For questions or assistance, please contact the City of San Diego's Prevailing Wage Unit at 858-627-3200.

- **1.9. Contractor and Subcontractor Registration Requirements.** This project is subject to compliance monitoring and enforcement by the DIR. A contractor or subcontractor shall not be qualified to bid on, be listed in a bid or proposal, subject to the requirements of section 4104 of the Public Contract Code, or engage in the performance of any contract for public work, unless currently registered and qualified to perform public work pursuant to Labor Code section 1725.5 It is not a violation of this section for an unregistered contractor to submit a bid that is authorized by Section 7029.1 of the Business and Professions code or by Section 10164 or 20103.5 of the Public Contract Code, provided the contractor is registered to perform public work pursuant to Section 1725.5 at the time the contract is awarded.
 - **1.9.1.** A Contractor's inadvertent error in listing a subcontractor who is not registered pursuant to Labor Code section 1725.5 in response to a solicitation shall not be grounds for filing a bid protest or grounds for considering the bid non-responsive provided that any of the following apply: (1) the subcontractor is registered prior to bid opening; (2) within twenty-four hours after the bid opening, the subcontractor is registered and has paid the penalty registration fee specified in Labor Code section 1725.5; or (3) the subcontractor is replaced by another registered subcontractor pursuant to Public Contract Code section 4107.
 - **1.9.2.** By submitting a bid or proposal to the City, Contractor is certifying that he or she has verified that all subcontractors used on this public work project are registered with the DIR in compliance with Labor Code sections 1771.1 and 1725.5, and Contractor shall provide proof of registration for themselves and all listed subcontractors to the City at the time of bid or proposal due date or upon request.
- **1.10. Stop Order.** For Contractor or its subcontractors engaging in the performance of any public work contract without having been registered in violation of Labor Code sections 1725.5 or 1771.1, the Labor Commissioner shall issue and serve a stop order prohibiting the use of the unregistered contractors or unregistered subcontractor(s) on ALL public works until the unregistered contractor or unregistered subcontractor(s) is registered. Failure to observe a stop order is a misdemeanor.
- **1.11.** List of all Subcontractors. The Contractor shall provide the list of subcontractors (regardless of tier), along with their DIR registration numbers, utilized on this Contract prior to any work being performed; and the Contractor shall provide a complete list of all subcontractors with each invoice. Additionally, Contractor shall provide the City with a complete list of all subcontractors (regardless of tier) utilized on this contract within ten working days of the completion of the contract, along with their DIR registration numbers. The City shall withhold final payment to Construction Management Professional until at least thirty (30) days after this information is provided to the City.
- **1.12. Exemptions for Small Projects.** There are limited exemptions for installation, alteration, demolition, or repair work done on projects of \$25,000 or less. The Contractor shall still comply with Labor Code sections 1720 et. seq. The only recognized exemptions are listed below:

- **1.12.1.** Registration. The Contractor will not be required to register with the DIR for small projects. (Labor Code section 1771.1).
- **1.12.2.** Certified Payroll Records. The records required in Labor Code section 1776 shall be required to be kept and submitted to the City of San Diego, but will not be required to be submitted online with the DIR directly. The Contractor will need to keep those records for at least three years following the completion of the Contract. (Labor Code section 1771.4).
- **1.12.3.** List of all Subcontractors. The Contractor shall not be required to hire only registered subcontractors and is exempt from submitting the list of all subcontractors that is required in section 1.11 above. (Labor code section 1773.3).

ATTACHMENT E

SUPPLEMENTARY SPECIAL PROVISIONS

SUPPLEMENTARY SPECIAL PROVISIONS

The following Supplementary Special Provisions (SSP) modifies the following documents:

- 1. The **2021 Edition** of the Standard Specifications for Public Works Construction (The "GREENBOOK").
- 2. The **2021 Edition** of the City of San Diego Standard Specifications for Public Works Construction (The "WHITEBOOK"), including the following:
 - a) General Provisions (A) for all Construction Contracts.

SECTION 1 – GENERAL, TERMS, DEFINITIONS, ABBREVIATIONS, UNITS OF MEASURE, AND SYMBOLS

1-2 TERMS AND DEFINITIONS. To the "WHITEBOOK", item 55, "Normal Working Hours", ADD the following:

The Normal Working Hours are 8:30 AM to 3:30 PM.

SECTION 2 - SCOPE OF THE WORK

2-7 CHANGES INITIATED BY THE AGENCY.

- **2-7.1 General.** To the "WHITEBOOK", DELETE in its entirety and SUBSTITUTE with the following:
 - 1. The Engineer may substitute specific sites for asphalt overlay or slurry seal due to utility or construction conflicts or urgent community needs, the Engineer will adjust the location list provided in the Contract Documents as needed.
 - 2. The location list provided by the City in the Contract Documents will be adjusted by the City as needed to match the Bid Quantities at no additional cost to the City.
 - 3. The Bid quantities are for estimating purposes only and will vary due to continued deterioration of the streets, such as streets quantified as having no tons of AC required, may in fact need AC repair (see 301-1.6).

SECTION 3 – CONTROL OF THE WORK

- **3-2 SELF-PERFORMANCE.** To the "GREENBOOK", DELETE in its entirety and SUBSTITUTE with the following:
 - 1. You shall perform, with your own organization, Contract Work amounting to at least **50%** of the Base Bid.

- **3-8.7 Contractor's Quality Control Plan (QCP).** To the "WHITEBOOK", item 1, DELETE in its entirety and SUBSTITUTE with the following:
 - 1. You shall establish, implement, and maintain an effective Quality Control Plan (QCP) to perform quality control inspection and testing for all items of paving and slurry seal work required by the Contract Documents, including those performed by subcontractors and material suppliers.

To the "WHITEBOOK", ADD the following:

- The establishment and implementation of a Quality Control Plan (QCP), as defined in the standard specifications, shall be required for this Contract. See example in Appendix E - Sample Contractor's Daily Quality Control Inspection Report.
- 8. The Contractor's Quality Control Plan shall be subject to approval by the Engineer.
- 9. Additions and Alterations to the Contractor's Quality Control Plan may be requested at the direction of the Engineer. The request for Additions and Alterations to the Contractor's Quality Control Plan will be made to the Contractor in writing by the Engineer. Submission of Additions and Alterations to the Contractor's Quality Control Plan Shall be submitted within 5 business days from the date the request for Additions and Alterations is made by the Engineer.
- 10. Additions and Alterations to the Contractor's Quality Control Plan shall be subject to approval by the Engineer.
- 11. The Contractor shall ensure that all items of Work, regardless of their inclusion in or omission from the Contractor's Quality Control Plan, conform to the Contract Documents.
- 12. Payments for the Contractor's Quality Control Plan and all testing associated with it shall be included in the Contract Price.
- 13. No additional Payment shall be made for Additions and Alterations to the Contractor's Quality Control Plan.
- **3-10 SURVEYING.** To the "WHITEBOOK", DELETE in its entirety and SUBSTITUTE with the following:

3-10 SURVEYING (DESIGN-BID-BUILD).

3-10.1 General.

1. You shall provide all required site layout and general grade checking work not specified in 3-10.2, "Survey Services Provided by City".

2. Notify the City, in writing, at least 2 Working Days prior to requesting survey services provided by the City.

3-10.2 Survey Services Provided by City.

- 1. Unless otherwise noted, monument perpetuation, including mark-outs, will be performed by the City. Coordination of these services will be your duty, through the Resident Engineer. If, at any time, an existing survey monument is, or will be, destroyed or disturbed during the course of construction you shall notify the Resident Engineer so that the monument is preserved or perpetuated in accordance with state law.
- 2. The following surveying services, as defined in Cal. Bus. & Prof. Code §8726, shall be provided by the City:
 - a) Locating or establishing a minimum of 4 project geodetic survey control points that provide horizontal and vertical reference values for site feature and structure layout reference locations.
 - b) Locating, establishing, or reestablishing project site boundary lines, survey monuments, right-of-way lines, or easement lines.
 - c) Locating or establishing building design structure locations (building corners or envelope limits) sufficient for structure construction.

3-10.3 Payment.

- 1. The payment for site layout and general grade checking Work, coordination, and preservation of all survey related marks shall be included in the Contract Price.
- **3-12.1 General.** To the "WHITEBOOK", item 2, DELETE in its entirety and replace and SUBSTITUTE with the following:
 - 2. You shall provide a PM-10 certified self-loading motorized street sweeper equipped with a functional water spray system for this project.

To the "WHITEBOOK", ADD the following:

- 3. You shall sweep all paved areas within the Work site and all paved haul routes as specified below:
 - a) Prior to Slurry Seal application
 - b) As directed by the Engineer

If these requirements would require you to sweep on a Holiday or Weekend, then you shall sweep the next available Working Day prior to that Holiday or Weekend.

3-13.1.2 Walkthrough and Punchlist Procedure. To the "WHITEBOOK", ADD the following:

10. When a comment from the Punchlist is disputed, you shall submit in writing justification for the dispute writing 15 days of receiving Punchlist.

SECTION 4 - CONTROL OF MATERIALS

4-6 TRADE NAMES. To the "WHITEBOOK", ADD the following:

You shall submit your list of proposed substitutions for an "equal" item no later than 5 Working Days after the issuance of the Notice of Intent to Award and on the City's Product Submittal Form available at:

https://www.sandiego.gov/ecp/edocref/

SECTION 5 – LEGAL RELATIONS AND RESPONSIBILITIES

5-4 INSURANCE. To the "GREENBOOK", DELETE in its entirety and SUBSTITUTE with the following:

5-4 INSURANCE.

1. The insurance provisions herein shall not be construed to limit your indemnity and defense duties set forth in the Contract.

5-4.1 Policies and Procedures.

- 1. You shall procure the insurance described below, at your sole cost and expense, to provide coverage against claims for loss including injuries to persons or damage to property, which may arise out of or in connection with the performance of the Work by you, your agents, representatives, officers, employees or Subcontractors.
- 2. Insurance coverage for property damage resulting from your operations is on a replacement cost valuation. The market value will not be accepted.
- 3. You shall maintain this insurance as required by this Contract and at all times thereafter when you are correcting, removing, or replacing Work in accordance with this Contract. Your duties under the Contract, including your indemnity obligations, are not limited to the insurance coverage required by this Contract.
- 4. If you maintain broader coverage or higher limits than the minimums shown below, City requires and shall be entitled to the broader coverage or the higher limits maintained by you. Any available insurance proceeds in excess of the specified minimum limits of insurance and coverage shall be available to City.
- 5. Your payment for insurance shall be included in the Contract Price you bid. You are not entitled to any additional payment from the City to cover your insurance, unless the City specifically agrees to payment in writing. Do not begin any Work under this Contract or allow any Subcontractors to begin work, until you have provided, and the City has approved, all required insurance.
- 6. Policies of insurance shall provide that the City is entitled to 30 days advance written notice of cancellation or non-renewal of the policy or 10 days advance

written notice for cancellation due to non-payment of premium. Maintenance of specified insurance coverage is a material element of the Contract. Your failure to maintain or renew coverage and to provide evidence of renewal during the term of the Contract may be treated by the City as a material breach of the Contract.

5-4.2 Types of Insurance.

5-4.2.1 General Liability Insurance.

- 1. Commercial General Liability Insurance shall be written on the current version of the ISO Occurrence form CG 00 01 07 98 or an equivalent form providing coverage at least as broad.
- 2. The policy shall cover liability arising from premises and operations, XCU (explosions, underground, and collapse), independent contractors, products/completed operations, personal injury and advertising injury, bodily injury, property damage, and liability assumed under an insured's contract (including the tort liability of another assumed in a business contract).
- 3. There shall be no endorsement or modification limiting the scope of coverage for either "insured vs. insured" claims or contractual liability. You shall maintain the same or equivalent insurance for at least 10 years following completion of the Work.
- 4. All costs of defense shall be outside the policy limits. Policy coverage shall be in liability limits of not less than the following:

General Annual Aggregate Limit	Limits of Liability
Other than Products/Completed Operations	\$10,000,000
Products/Completed Operations Aggregate Limit	\$10,000,000
Personal Injury Limit	\$5,000,000
Each Occurrence	\$5,000,000

5-4.2.2 Commercial Automobile Liability Insurance.

- 1. You shall provide a policy or policies of Commercial Automobile Liability Insurance written on the current version of the ISO form CA 00 01 12 90 or later version or equivalent form providing coverage at least as broad in the amount of \$1,000,000 combined single limit per accident, covering bodily injury and property damage for owned, non-owned, and hired automobiles ("Any Auto").
- 2. All costs of defense shall be outside the limits of the policy.

5-4.2.3 Workers' Compensation Insurance and Employers Liability Insurance.

1. In accordance with the provisions of California Labor Code section 3700, you shall provide, at your expense, Workers' Compensation Insurance and

Employers Liability Insurance to protect you against all claims under applicable state workers' compensation laws. The City, its elected officials, and employees will not be responsible for any claims in law or equity occasioned by your failure to comply with this requirement.

- 2. Statutory Limits shall be provided for Workers' Compensation Insurance as required by the state of California, and Employer's Liability Insurance with limits of no less than \$1,000,000 per accident for bodily injury or disease.
- 3. By signing and returning the Contract, you certify that you are aware of the provisions of California's Workers' Compensation laws, including Labor Code section 3700, which requires every employer to be insured against liability for workers' compensation or to undertake self-insurance, and that you will comply with these provisions before commencing the Work.
- **5-4.3 Rating Requirements.** Except for the State Compensation Insurance Fund, all insurance required by this Contract shall be carried only by responsible insurance companies with a rating of, or equivalent to, at least "A-, VI" by A.M. Best Company, that are authorized by the California Insurance Commissioner to do business in the state of California, and that have been approved by the City.
- **5-4.3.1 Non-Admitted Carriers.** The City will accept insurance provided by non-admitted, "surplus lines" carriers only if the carrier is authorized to do business in the state of California and is included on the List of Approved Surplus Lines Insurers (LASLI list).

All policies of insurance carried by non-admitted carriers shall be subject to all of the requirements for policies of insurance provided by admitted carriers described in this Contract.

5-4.4 Evidence of Insurance. You shall furnish the City with original Certificates of Insurance, including all required amendatory endorsements (or copies of the applicable policy language effecting coverage required by this clause), prior to your commencement of Work under this Contract. In addition, The City reserves the right to require complete, certified copies of all required insurance policies, including endorsements, required by these specifications, at any time.

5-4.5 Policy Endorsements.

5-4.5.1 Commercial General Liability Insurance.

- **5-4.5.1.1** Additional Insured. To the fullest extent permitted by law and consistent with the limiting provisions set forth at California Civil Code section 2782, California Insurance Code section 11580.04, and any applicable successor statutes limiting indemnification of public agencies that bind the City, the policy or policies shall be endorsed to include as an Additional Insured the City and its respective elected officials, officers, employees, agents, and representatives, with respect to liability arising out of:
 - i. Ongoing operations performed by you or on your behalf,
 - ii. your products,

- iii. your work, e.g., your completed operations performed by you or on your behalf, or
- iv. premises owned, leased, controlled, or used by you.
- **5-4.5.1.2 Primary and Non-Contributory Coverage.** The policy shall be endorsed to provide that the coverage with respect to operations, including the completed operations, if appropriate, of the Named Insured is primary to any insurance or self-insurance of the City and its elected officials, officers, employees, agents and representatives. Further, it shall provide that any insurance maintained by the City and its elected officials, officers, employees shall be in excess of your insurance and shall not contribute to it.
- **5-4.5.1.3 Project General Aggregate Limit.** The policy or policies shall be endorsed to provide a Designated Construction Project General Aggregate Limit that will apply only to the Work. Only claims payments which arise from the Work shall reduce the Designated Construction Project General Aggregate Limit. The Designated Construction Project General Aggregate Limit to the aggregate limit provided for the products-completed operations hazard.

5-4.5.2 Workers' Compensation Insurance and Employers Liability Insurance.

- **5-4.5.2.1 Waiver of Subrogation.** The policy or policies shall be endorsed to provide that the insurer will waive all rights of subrogation against the City and its respective elected officials, officers, employees, agents, and representatives for losses paid under the terms of the policy or policies and which arise from Work performed by the Named Insured for the City.
- **5-4.6** Deductibles and Self-Insured Retentions. You shall disclose deductibles and selfinsured retentions to the City at the time the evidence of insurance is provided. The City may require you to purchase coverage with a lower retention or provide proof of ability to pay losses and related investigations, claim administration, and defense expenses within the retention. The policy language shall provide, or be endorsed to provide, that the self-insured retention may be satisfied by either the named insured or City.
- **5-4.7 Reservation of Rights.** The City reserves the right, from time to time, to review your insurance coverage, limits, deductibles, and self-insured retentions to determine if they are acceptable to the City. The City will reimburse you, without overhead, profit, or any other markup, for the cost of additional premium for any coverage requested by the Engineer, but not required by this Contract.
- **5-4.8** Notice of Changes to Insurance. You shall notify the City, in writing, 30 days prior to any material change to the policies of insurance provided under this Contract. This written notice is in addition to the requirements of paragraph 8 of Section 5-4.1. Policies of insurance shall provide that the City is entitled to 30 days advance written notice of cancellation or non-renewal of the policy or 10 days advance written notice for cancellation due to non-payment of premium. Maintenance of specified insurance coverage is a material element of the Contract. Your failure to maintain or renew

coverage and to provide evidence of renewal during the term of the Contract may be treated by the City as a material breach of the Contract.

5-4.9 Excess Insurance. Policies providing excess coverage shall follow the form of the primary policy or policies, including, all endorsements.

5-10 COMMUNITY OUTREACH.

- **5-10.2.1 Public Notice by Contractor.** To the "WHITEBOOK", items 2 and 3, DELETE in their entirety and SUBSTITUTE with the following:
 - 2. No less than 5 Working Days in advance of Project construction activities, you shall notify all critical facilities, businesses, institutions, property owners, residents, or any other impacted stakeholders with a minimum 300-foot (90 m) radius of the Project. Verbal and writing notifications shall be sent to critical faculties (including but not limited to police stations, fire stations, hospitals, and schools). A copy of written notifications sent to any critical facility shall be sent to the Resident Engineer. You shall keep records of the people contracted, along with the dates of notifications, and shall provide the record to the Engineer upon request.
 - 3. Furnish and distribute public notices in the form of door hangers using the City's format to all occupants and/or property owners along streets:
 - a) You shall distribute an Advanced Construction Notice as shown in **Appendix K Advanced Construction Notice** where work is to be performed at least 5 Working Days before starting construction or survey activities or impacting the community as approved by the Resident Engineer.
 - b) You shall distribute notices in the form of door hangers, which outlines the anticipated dates of slurry seal as shown in Appendix F - Sample of Public Notice (SB1) Funded, at least 72 hours in advance of the scheduled resurfacing as approved by the Engineer.
 - c) 72 hours in advance of the scheduled resurfacing.

To the "WHITEBOOK", ADD the following:

 Door hangers shall include the funding source if project is funded in part by State Gas Tax Revenue (SB1). See Appendix F - Sample of Public Notice (SB1) Funded.

SECTION 6 - PROSECUTION AND PROGRESS OF THE WORK

- 6-1.1 Construction Schedule. To the "WHITEBOOK", ADD the following:
 - 3. Refer to the Sample City Invoice materials in **Appendix D Sample City Invoice with Cash Flow Forecast** and use the format shown.

To the "WHITEBOOK", ADD the following:

- 4. The Schedule shall prioritize the following locations for completion:
 - a) Deerock Pl between Gribble St and Hunthaven Rd
 - b) Gribble St between S Sienna St and Deerock Pl
 - c) Brookhaven Rd between Woodridge Wy and Careybrook Ln
 - d) Hightree PI between Gatewood Ln and Brookhaven Rd

6-1.3 Work Outside Normal Working Hours. To the "WHITEBOOK", ADD the following:

- 4. The following locations may require Night Work:
 - a) Beyer Blvd
 - b) Brookhaven Rd
 - c) Cass St
 - d) Lincoln Av
 - e) Lisbon St
 - f) Piccard Av
 - g) Skyline Dr
 - h) Via Las Cumbres
 - i) Vista (SB) Ln / South Vista Av
- **6-1.3.1 Payment**. To the "WHITEBOOK", ADD the following.
 - 2. The payment for any work outside normal working hours, including weekend work and night work, shall be done at no additional cost to the City.
 - 3. Payment for any work outside normal working hours, including weekend work and night work, shall be included in the Contract Price.
- **6-2.1 Moratoriums.** To the "WHITEBOOK", ADD the following:
 - 4. Do not Work in the areas where there is currently a moratorium issued by the City. The areas subject to moratorium are listed below:
 - a) Summer Moratorium near Beach areas from Memorial Day to Labor Day (inclusive).

ADD:

6-6.1.1 Environmental Document.

 The City of San Diego has prepared a Notice of Exemption for Slurry Seal Group 2222, Project No. 21005049 as referenced in the Contract Appendix. You shall comply with all requirements of the Notice of Exemption as set forth in Appendix A. 2. Compliance with the City's environmental document shall be included in the Contract Price, unless separate bid items have been provided.

SECTION 7 – MEASUREMENT AND PAYMENT

- **7-2.1** Schedule of Values (SOV). To the "WHITEBOOK", item 1, DELETE in its entirety and SUBSTITUTE with the following:
 - 1. You shall submit an SOV for the lump sum Bid Items below to the Engineer for review and approval at the Pre-construction meeting:
 - a) Remove, Replace & Install Traffic Striping, Markers, Markings, and Devices"
 - b) "Traffic Control and Working Drawings"
- **7-3.8 Eliminated Items**. To the "GREENBOOK", DELETE in its entirety and SUBSTITUTE with the following:
 - 1. Should any Bid Items listed in item 2 of this section, be eliminated in its entirety, payment will be made to the Contractor for its actual costs incurred in connection with the eliminated item prior to notification in writing from the Engineer so stating its elimination.
 - 2. If eliminated in their entirety, no payment will be made for actual costs incurred in connection with the following eliminated items:
 - a) "Crushed Miscellaneous Base"
 - b) "Asphalt Concrete with Pavement Fabric Material"
 - c) "Raise Appurtenance to Grade (Water, Sewer)"
 - d) "Adjust Existing Manhole Frame and Cover to Grade"
 - f) "Reconstruct Survey Monument Box"
 - g) "Crack Seal"
 - h) "Removal of Humps, Lumps, and Pavement Irregularities"
 - i) "Traffic Detector Loop Replacement or Conduit Stub Installed"
 - 3. If material conforming to the Plans and Specifications is ordered for use in the eliminated items prior to the date of notification of elimination by the

Engineer, and if the order for that material cannot be canceled, payment will be made to you for the actual cost of the material. In this case, the material shall become the property of the City and payment will be made to you for actual costs for any further handling. If the material is returnable, the material shall be returned, and payment will be made to you for actual cost of charges made by the supplier for handling and returning the material.

- **7-3.11 Compensation Adjustments for Price Index Fluctuations.** To the "WHITEBOOK", ADD the following:
 - 5. This Contract **is** subject to the provisions of The "WHITEBOOK" for Compensation Adjustments for Price Index Fluctuations for paving asphalt.

SECTION 203 – BITUMINOUS MATERIALS

- **203-6.3.1 General**. To the "WHITEBOOK", item 1, DELETE in its entirety and SUBSTITUTE with the following:
 - 1. You shall submit for approval, mix designs for III-C2-PG 64-10 (1/2") and III-B3-PG 64-10 (3/4") asphalt concrete. Asphalt concrete mix designs shall be submitted to the City Materials Testing Laboratory for approval.

SECTION 301 – SUBGRADE PREPARATION, TREATED MATERIALS, AND PLACEMENT OF BASE MATERIALS

- **301-1.6 Preparatory Repair Work.** To the "WHITEBOOK", DELETE in its entirety and SUBSTITUTE with the following:
 - 1. Prior to the application of slurry, the Contractor shall complete all necessary preparation and repair work to the road segment as specified in the Special Provisions and Contract Documents or as directed by the engineer.
 - 2. No preparatory asphalt work shall be done when the atmospheric temperature is below 50 °F or during unsuitable weather.
 - 3. Preparatory Work shall include tree trimming, weed abatement, weed spraying, crack sealing, asphalt repair, base repair, removal of humps and pavement irregularities, removal of raised pavement markers, removal of pavement markings, and any other work and as specified in the Special Provisions and Contract Documents or as directed by the Engineer.
 - 4. Preparatory crack sealing shall occur after the completion of asphalt pavement repair and base repair operations. At the end of each day the Contractor shall submit to the Engineer an itemized list of crack seal work completed. The list shall include the location of the work and the exact quantity of pounds of crack seal placed.
 - 5. Existing City manhole frames and covers, appurtenances (water and sewer), and survey monuments to be raised or reconstructed shall be adjusted after the placement of slurry seal or as directed by the Engineer.
 - 6. Most areas of damaged asphalt requiring Asphalt Pavement Repair have been marked out in the field as "MP" or "DO" (mill & pave or dig-out). Mill & Paves shall have a minimum depth of 2", and dig-outs, also called base repairs, shall

have a minimum depth of 10". Some areas (ie. those uplifted by tree roots) may be marked out in the field as "MP4" and shall have a minimum mill & pave depth of 4".

- 7. The minimum repair area shall be 4 feet by 4 feet regardless of mark out.
- 8. Edges of milled areas shall be cut cleanly.
- 9. Material removed, regardless of removal method, shall be disposed of at a legal site.
- 10. You shall repair marked out areas of distressed asphalt concrete pavement by milling, grinding, or saw cutting to remove damaged areas of pavement in accordance with 404-1, to expose firm and unyielding pavement, base or native. Unyielding pavement will have no visible cracks and unyielding base or native will be properly compacted, as determined by the Engineer. If cracks are visible, then pavement is not unyielding and shall require additional depth be removed. The Contractor shall prepare subgrade as needed and install a maximum of 5" compacted asphalt concrete pavement over compacted base material to be level with adjacent roadway surface.
- 11. If, in order to achieve the minimum specified depth, the base material is exposed, then the existing base material, as well as additional base material shall be compacted to 95% relative compaction to a depth 5" below the finished grade (dig-out).
- 12. Base repairs shall have a minimum depth of 10".
- 13. Compaction tests shall be made to ensure compliance with the specifications. The Engineer will determine when and where the test will occur. If additional base material is required, the Contractor shall use Crushed Miscellaneous Base in accordance with 200-2.4. the base material shall be prepared conforming to 301-1, "Subgrade Preparation."
- 14. Recycled base material shall conform to Crushed Miscellaneous Base Material in accordance with 200-2.4, "Crushed Miscellaneous Aggregate Base."
- 15. Base repairs shall not exceed 15% RAP in content.
- 16. Prior to replacing asphalt, the area shall be cleaned by removing all loose and damaged material, moisture, dirt, and other foreign matter and shall be tack coated in accordance with 302-5.4 "Tack Coat."
- 17. When milling and/or grinding asphalt pavement and the Contractor encounters solid, level unyielding PCC trench caps or appurtenance collars before reaching a minimum depth of 2", then the Contractor shall place

enough asphalt concrete pavement to bring the surface to be level with the adjacent roadway.

- 18. The Contractor shall install new asphalt within the repair area or for patches in accordance with 302-5, "ASPHALT CONCRETE PAVEMENT." Asphalt concrete shall be III-B3-PG 64-10 (3/4") and III-C2-PG 64-10 (1/2") in compliance with 203-6, "ASPHALT CONCRETE."
- 19. Following the asphalt placement, the Contractor shall roll the entire area of new asphalt in both directions at least twice. The finished patch shall be level and smooth in compliance with the 302-5.6.2 "Density and Smoothness."
- 20. At the end of each day the Contractor shall submit to the Engineer an itemized list of asphalt pavement and base repair work completed. The list shall include the location of the work, the exact square footage of the repair, tons of asphalt placed, and tons of base material placed.
- 21. The quantities shown in the appendices are based on a street assessment survey and may vary. The Engineer will designate the limits to be removed and prepared and these designated areas shall be considered to take precedence over the areas shown in an Appendix to the Contract Documents.
- **301-1.6.1** Asphalt Patching. To the "WHITEBOOK", items 1, 2, and 5, DELETE in their entirety and SUBSTITUTE with the following:
 - Miscellaneous asphalt patching shall consist of patching potholes and skin patching other low spots in the pavement that are deeper than ¼" per 302-5.6.2 "Density and Smoothness." These areas are generally smaller and more isolated than those areas in need of mill and pave.
 - 2. The areas requiring patching have not been identified in the Contract Documents, nor in the field. The Contractor and/or Engineer shall identify areas that may require patching prior to slurry work to ensure the smoothness and quality of the finished product.
 - 5. You shall remove distressed asphalt pavement either by saw cutting or milling to expose firm and unyielding pavement, prepare subgrade (as needed), and install compacted asphalt concrete pavement over prepared subgrade per 301-1, "Subgrade Preparation."
- **301-1.7 Payment**. To the "WHITEBOOK", DELETE in its entirety and SUBSTITUTE with the following:
 - 1. The payment for the preparatory works shall be included in the Contract Unit Bid Item for which preparation works are performed, unless it is specified as a separate Bid Item.
 - The areas and quantities shown on the road segments and in the appendices are given only for the Contractor's aid in planning the Work and preparing Bids. The Engineer will designate the limits to be removed and prepared and these

designated areas shall be considered to take precedent over the areas shown in an Appendix to the Contract Documents. The quantities shown in the appendices are based on a street assessment survey and may vary. No payment shall be made for areas of over excavation as determined by the Engineer.

- 3. Asphalt pavement repair, including both mill & paves and base repair dig-outs, required for both mill & paves and base repair dig-outs, shall be paid at the Contract unit price per ton for **"Asphalt Pavement Repair"**. No Payment shall be made for areas of over excavation as determined by the Engineer.
- 4. The payment for preparatory repair asphalt works shall be paid at the Contract Unit Price for **"Asphalt Pavement Repair"** for each ton placed and includes milling, grinding, hauling, disposal or saw cutting of existing pavement, tree trimming, tack coating, compaction, and all other necessary work related to asphalt pavement installation.

No additional payment shall be made for milling, grinding, or saw cutting concrete, pavement fabric, rubberized material, steel reinforcement, or any other material.

- 5. Miscellaneous asphalt patching and tack coat shall be included in the unit price for Bid Item **"Asphalt Pavement Repair"** and no additional payment shall be made therefore regardless of number and location of patches.
- **301-2.4 Measurement and Payment**. To the "GREENBOOK", ADD the following:
 - 1. The payment for base repair dig-outs shall be paid at the Contract Unit Price for **"Crushed Miscellaneous Base"**, for each ton placed and includes milling, grinding, excavating, hauling, disposal, or saw cutting of existing pavement, and all other necessary work related to asphalt base repair.

SECTION 302 - ROADWAY RESURFACING

- **302-4.12.2 Application.** To the 'WHITEBOOK", item 2 subsection (b), ADD the following:
 - iii. Where multiple layers of RPMS are specified, the first layer, regardless of Type, shall be placed 1' from concrete gutters.
- **302-4.12.4 Measurement and Payment.** To the "WHITEBOOK", DELETE in its entirety.
- ADD:
- **302-4.12.4** Measurement and Payment. To the "WHITEBOOK", ADD the following:
 - RPMS shall be paid on the square footage of RPMS applied. The measurement of RPMS applied shall be calculated by dividing the weight obtained from Certified Weighmaster Certificates by the spread rate for the type specified. You shall present Weighmaster Certificates for the amount of unused material remaining at the completion of the Work at no cost to the City. The payment

shall be determined by deducting the amount of unused material from the total amount of material delivered.

2. The payment for RPMS shall be the total square footage used on the project calculated using the method described and shall be paid under the following:

BID DESCRIPTION	
Rubber Polymer Modified Slurry (RPMS) Type I (Bike Lane)	
Rubber Polymer Modified Slurry (RPMS) Type I (Select Streets)	
Rubber Polymer Modified Slurry (RPMS) Type I Over Type II	
Rubber Polymer Modified Slurry (RPMS) Type II	
Rubber Polymer Modified Slurry (RPMS) Type II Over Type III	

- 3. The Bid items for RPMS shall include full compensation for the specified surface preparation not included in other Bid items and shall include the work necessary to construct the RPMS as specified on the Plans. Sweeping, removals, and furnishing the aggregate required for the mix design shall also be included in this Bid item.
- 4. The payment for sampling and testing of RPMS shall be included in the 5 bid items of the Rubber Polymer Slurry listed in the table of item 2.

ADD:

302-4.12.5 Field Sampling and Testing.

- 1. The contractor shall be responsible for sampling and testing of the RPMS mix.
- 2. During the performance of the work, the Contractor shall provide at least 2 field samples, from separate loads, of mixed slurry seal per mixer per day.
- 3. WTAT specimens shall be cast and struck off within 60 seconds of obtaining the sample. WTAT specimens shall not be transported until the slurry seal has set defined by ASTM D3910.
- 4. RPMS field samples shall be tested to conform to the requirements below and Table 302-4.9.1 of the "GREENBOOK."

TEST	FREQUENCY OF TESTING
Wet Track Abrasion Test	Minimum 2 per day per type per mixer
Consistency Test	Minimum 1 per day per type per mixer
Extraction Test	Minimum 1 per day per type per mixer
Water Content	Minimum 1 per day per type per mixer

- **302-15.1 General.** To the "WHITEBOOK", item 1, DELETE in its entirety and SUBSTITUTE with the following:
 - 1. All cracks in asphalt 1/8 inch or wider but no greater than 1 inch wide shall be sealed prior to the application of slurry. You shall seal only transverse, longitudinal, block, or reflective cracks. You shall not seal alligator (fatigue) cracked areas or cracks in PCC.

SECTION 314 - TRAFFIC STRIPING, CURB AND PAVEMENT MARKINGS, AND PAVEMENT MARKERS

314-1 General. To the "GREENBOOK", ADD the following:

All crosswalks required for this contract shall be in conformance with Standard Drawing SDM-116 for Continental Crosswalks.

The Contractor shall install all traffic striping, pavement markings, pavement markers and devices within 15 working days after the last coat of slurry has been applied in accordance with current standards regardless of the existing conditions and installation will include the proposed striping modifications as identified in the Contract Document. All striping modifications shall be coordinated by the Engineer.

- **314-2.3 Payment.** To the "GREENBOOK", DELETE in its entirety.
- **314-3.3 Payment.** To the "GREENBOOK", DELETE in its entirety.
- **314-4.3.7 Payment.** To the "GREENBOOK", DELETE in its entirety.
- **314-4.4.6 Payment.** To the "WHITEBOOK", DELETE in its entirety.
- **314-5.7 Payment.** To the "GREENBOOK", DELETE in its entirety and SUBSTITUTE with the following:
 - 1. All work, materials, labor, costs, and time associated with removing traffic striping, pavement markings and thermoplastics, removal of pavement markers and devices, installing painted traffic striping and markings, installing thermoplastics, installing continental crosswalks, replacement and installation of new pavement markers and devices shall be included in the lump sum bid item for "Remove, Replace & Install Traffic Striping, Markers, Markings & Devices" regardless of amount installed.

This bid item also includes payment for the removal of existing traffic striping, pavement markings, and pavement markers for streets requiring striping modifications as indicated below:

- a) Cass Street between Wilbur Ave and Turquoise St
- b) Juniper St between First Ave and Fifth Ave
- c) Lincoln Ave between Florida St and Hamilton St
- d) Lisbon St between Imperial Ave and Meadowbrook Dr

- e) Skyline Dr between Sychar Rd and Gribble St
- f) Third Ave between Elm St and Laurel St
- g) Via Las Cumbres between Friars Rd and End
- 2. All work, material, labor, costs, and time associated with installing painted traffic striping and markings, installing thermoplastics, installing continental crosswalks, removing and installing traffic signage, installing pavement markers and devices, installing channelizers, and installing other markings in accordance with the Striping Plans in the following link:

https://drive.google.com/drive/folders/1kkm1fhwkr9fzwoITcNTd684mSjCaUCLV?usp=sharing

shall be included in the lump sum Bid item for each striping modification.

SECTION 403 – MANHOLE, SURVEY MONUMENT, AND GATE VALVE FRAMES AND COVERS ADJUSTMENT AND RECONSTRUCTION

- **403-3 MANHOLES AND GATE VALVES IN ASPHALT CONCRETE PAVEMENT.** To the "WHITEBOOK", DELETE item 1 in its entirety and SUBSTITUTE with the following:
 - 1. Manhole, sewer, and water valve covers shall be raised to be level with the surrounding pavement surface when such appurtenance are a minimum of one inch (1") below the final surface elevation after the slurry seal has been placed. Engineer to approve location prior to raising.

Appurtenance extending more than one inch (1") above the road surface shall be marked out as mill & pave and asphalt ramped to smooth transition.

To the "WHITEBOOK", ADD the following:

- 9. Manhole, sewer, and water valve covers shall be raised after the placement of slurry seal.
- **403-4 SURVEY MONUMENTS.** To the "WHITEBOOK", DELETE in its entirety and SUBSTITUTE with the following:
 - 1. The casing and cover for survey monuments shall be adjusted to the new grade using riser rings, when such appurtenances are 1.5" to 3.75" below the final surface elevation, in accordance with Standard Drawing M-10B, "Street Survey Monument Overlay Adjustment" and Standard Drawing M-10C, "Street Survey Monument Notes".
 - 2. The Survey Monument Precast Concrete Pipe Box must be reconstructed in accordance with Standard Drawing M-10B for survey monuments that are greater than 0.5" and less than 1.5" below the final surface elevation or if the lid. has been damaged.
 - 3. The Survey Monument Precast Concrete Pipe Box must be reconstructed in accordance with Standard Drawings M-10A and Standard Drawings M-10B for

survey monuments that are greater than 3.75" below the final surface elevation.

- 4. Survey monuments shall be adjusted or reconstructed after the placement of slurry seal.
- **403-5 MEASUREMENT AND PAYMENT**. To the "WHITEBOOK", DELETE in its entirety and SUBSTITUTE with the following:
 - 1. The payment for Raising Appurtenances to Grade, including sewer and water valve covers, all casings, extensions, concrete collars, and any necessary items to complete the work shall be made at the Bid unit "Raise Appurtenance to Grade (Water, Sewer)" for each appurtenance raised.
 - 2. The payment for adjusting existing survey monument, including casing, frame, ring, covers, extensions, grout, brick support, sand base and any other material to grade shall be included in the Contract Bid Unit Price for "Adjust Existing Survey Monument to Grade" for each survey monument raised.
 - 3. The payment for reconstructing the Survey Monument Precast Concrete Pipe Box, monument casing, frame, ring, covers, extensions, grout, brick support, sand base, and any other material required to reconstruct the survey monument precast concrete pipe box shall be included in the Contract Bid Unit Price for "Reconstruct Survey Monument Box" for each the Survey Monument Precast Concrete Pipe box reconstructed.
 - 4. The payment for raising sewer and storm drain Manholes to grade, including casings, rings, extensions, concrete collars, asphalt, and any other materials, shall be made at the Bid unit price for "Adjust Existing Manhole Frame and Cover to Grade" for each manhole adjusted.

SECTION 404 – COLD MILLING

- **404-1 GENERAL.** To the "WHITEBOOK", ADD the following:
 - 8. Edges of milled areas shall be cut cleanly. The outside edges of the milled pavement may have a radius transition on the sides parallel to the cutting drum.
 - 9. The presence of roots, pavement fabric, concrete, rubberized material or steel reinforcement within the depth to be cold milled have not been noted, marked out in the field, or quantified.
 - 10. All milling shall be performed in such a manner as to improve drainage, eliminate ponding, and re-establish gravity flow across intersections.
 - 11. Material removed, regardless of removal method, shall be disposed of at a legal site.

- **404-6 COLD MILLING OF COMPOSITE PAVEMENTS**. To the "WHITEBOOK', DELETE in its entirety and SUBSTITUTE with the following:
 - 1. The areas and depths of composite pavement to be cold milled, sawn, or cut have not been identified in the field nor the Contract Documents.
 - 2. Any pavement fabric encountered within the depth to be cold milled shall be disposed of at an approved facility within the jurisdiction of work.
- **404-6.1 Cold Milling of Asphalt Concrete with Pavement Fabric Material.** To the "WHITEBOOK", DELETE in its entirety and SUBSTITUTE with the following:
 - 1. The area of pavement containing pavement fabric has not been measured out in the field, quantified, or identified in the Contract Documents.
 - 2. Any pavement fabric encountered within the depth to be cold milled shall be disposed of at an approved facility within the jurisdiction of work.

404-9 TRAFFIC SIGNAL LOOP DETECTORS. To the "WHITEBOOK", ADD the following:

6. All damaged traffic detector loop and/or other detection systems locate within or adjacent to the limits of work shall be replaced after resurfacing and striping. "Q" loops may be required at bike lanes. "E Modified" loops are required at stop bars. You shall install as many loops as necessary to meet current standards.

Loops may be installed in asphalt, concrete or any other material that may be encountered during the installation.

- **404-12 PAYMENT.** To the "WHITEBOOK", item 1 and item 4, DELETE in their entirety and SUBSTITUTE with the following:
 - The payment for installation of traffic detector loops and conduits shall be included in the bid item "Traffic Detector Loop Replacement or Conduit Stub Installed" for each loop or conduit installed. No additional payment shall be made for loop, detector, or conduit type.

No additional payment shall be made for milling grinding, or saw cutting concrete, asphalt pavement fabric, and any other material that may be encountered during the installation.

 The payment for cold milling of the existing pavement shall be included in the contract bid unit price for which the milling is required ("Asphalt Pavement Repair", "Crushed Miscellaneous Base"), including hauling and disposal of milled material.

No additional payment shall be made for root pruning, milling, grinding, hauling, disposal or saw cutting concrete, and any other material that may be encountered during the installation.

No additional payment shall be made for the milling and grinding of pavement fabric.

To the "WHITEBOOK", ADD the following:

5. The payment for the hauling and disposal of asphalt pavement and fabric shall be included in the bid item **"Asphalt Concrete with Pavement Fabric Material"** per ton.

Payment for milling, grinding, or saw cutting asphalt pavement fabric shall be included in the contract bid unit price for which the milling is required **("Asphalt Pavement Repair", "Crushed Miscellaneous Base")**.

SECTION 601 - TEMPORARY TRAFFIC CONTROL FOR CONSTRUCTION AND MAINTENANCE WORK ZONES

- **601-3.5.1 General.** To the "WHITEBOOK", item 3, DELETE in its entirety and SUBSTITUTE with the following:
 - 3. Temporary "No Parking" and "No Stopping" signs shall be installed 72 hours before enforcement. Temporary "No Parking" and "No Stopping" signs shall be installed and removed as specified in the Special Provisions. Signs shall indicate specific days, dates, and times of restrictions. If violations occur, call Police Dispatch 619-531-2000 to enforce the Tow-Away notice.
- **601-7 PAYMENT**. To the "WHITEBOOK", item 1 and item 4, DELETE in its entirety and SUBSTITUTE with the following:
 - 1. The payment for traffic control Working Drawings, permits, traffic control Work including any traffic control devices that may be required by the City, shall be included in Lump Sum Bid Item for "Traffic Control and Working Drawings."
 - 4. No separate or additional payment shall be made for the following: operation maintenance, repair, or replacement of Temporary Traffic (TTC) zone devices; all traffic control devices, required signs, notices, and detours; Working Drawings, Traffic Control Plans; labor; and traffic control for asphalt pavement repair, slurry seal, striping, loop installation, raising appurtenances (manholes, monuments, valves), or any other material relating to traffic control work.

SECTION 700 – DETECTORS

- **700-5.1** Vehicle Detectors. To the "WHITEBOOK", ADD the following:
 - 6. Detector lead-in cables shall be installed where new Type 'Q' Detector loops are specified per the provided striping plans.

SECTION 701 - CONSTRUCTION

- **701-2 PAYMENT.** To the "WHITEBOOK", section 5, ADD the following:
 - u) The payment for furnishing and installing detector lead-in cable connecting new or existing traffic signal loops to controller shall be included in the Bid item **"Detector Lead-in Cable"** per LF installed.

SECTION 1001 – CONSTRUCTION BEST MANAGEMENT PRACTICES (BMPs)

1001-1 GENERAL. To the "WHITEBOOK", ADD the following:

- 8. Based on a preliminary assessment by the City, this Contract is subject to **WPCP**.
- **1001-1.11 Post-construction Requirements.** To the "WHITEBOOK", item 2, DELETE in its entirety and SUBSTITUTE with the following:
 - 2. You shall mark every storm drain inlet within the project boundaries with stenciled inlet markings or imbedded concrete stamps. You shall use stenciled inlet markings on existing inlets and concrete stamps on new inlets. On curb inlets, the concrete stamp or stenciled inlet markings shall be placed on the top of curb at the inlet roof. On catch basins, the concrete stamp shall be imprinted next to the inlet grate.

To the "WHITEBOOK", ADD the following:

- 5. You shall remove any damaged decal-disk inlet markers.
- 6. You shall comply with the following post-construction requirements: Storm Drain Inlet Markings.
- 7. The stencil shall be approximately 3' x 7-1/4" in size.
- 8. White and blue waterborne traffic paint shall be used for the inlet markings.
- 9. You shall apply a white base with stenciled blue lettering.
- 10. You shall allow sufficient time for the base to dry prior to applying the lettering.
- 11. A copy of the stencil shall be provided at the pre-construction meeting.
- **1001-4.2 Payment**. To the "WHITEBOOK", ADD the following:
 - 4. All work, materials, labor, costs, and time associated with installing stenciled inlet marking shall be paid at the unit bid price **"Post-construction Requirements Inlet Markings"** for each stenciled marking installed.
 - 5. The unit bid price for **"Post-construction Requirements Inlet Markings"** shall include cost for removal of any decal-disk inlet markers.

SUPPLEMENTARY SPECIAL PROVISIONS

APPENDICES

APPENDIX A

NOTICE OF EXEMPTION

NOTICE OF EXEMPTION

TO: <u>X</u> Recorder County Clerk P.O. Box 1750, MS-A-33 1600 Pacific Hwy, Room 260 San Diego, CA 92101-2422 FROM: City of San Diego Planning Department 9485 Aero Drive, MS 413 San Diego, CA 92123

Office of Planning and Research 1400 Tenth Street, Room 121 Sacramento, CA 95814

PROJECT TITLE: Slurry Seal Group 2222

PROJECT LOCATION-SPECIFIC: Citywide. See Exhibit A: Location List for specific locations.

PROJECT LOCATION-CITY/COUNTY: San Diego/San Diego

DESCRIPTION OF NATURE AND PURPOSE OF THE PROJECT:

The project involves furnishing all labor, materials, equipment, services, and construction related to slurry seal work on existing paved roadways in various areas throughout the City of San Diego. The work includes; placement of rubber polymer modified slurry (RPMS), crack sealing, removal of humps & pavement irregularities, asphalt mill and pave, and dig outs, pavement base repairs, milling and disposal of pavement fabric, replacing traffic signal detection loops and stub outs, adjusting existing City manhole frames and covers to grade, raising appurtenances to grade (water, sewer), raising survey monuments to grade, reconstructing survey monument boxes, street and sidewalk sweeping, removal and replacement of existing thermoplastic striping and markings/legends, traffic control drawings & permits, weed abatement, storm drain inlet protection, installation of inlet markers, sediment control, and possible night and weekend work. All work would occur within the public right of-way (paved streets) or previously disturbed non-sensitive areas only, and outside of the City's Multiple Habitat Planning Area (MHPA). No sensitive vegetation would be impacted or removed. Storm Water Best Management Practices (BMPs) for erosion control preventing discharge, as well as Traffic Control Plan (TCP) would be implemented throughout construction.

NAME OF PUBLIC AGENCY APPROVING PROJECT: City of San Diego

<u>NAME OF PERSON OR AGENCY CARRYING OUT PROJECT</u>: Aida Vance, City of San Diego Transportation and Storm Water Department, 2781 Caminito Chollas, M.S. 44, San Diego, CA 92105. (619) 527-8074.

EXEMPT STATUS:

- () MINISTERIAL
- () DECLARED EMERGENCY
- () EMERGENCY PROJECT
- (X) CATEGORICAL EXEMPTION: CEQA Guidelines Section 15301(c) (Existing Facilities)
- () STATUTORY EXEMPTION
- () COMMON SENSE EXEMPTION

REASONS WHY PROJECT IS EXEMPT:

The City of San Diego conducted an environmental review and determined the project is exempt from CEQA pursuant to State CEQA Guidelines Section 15301(c) (Existing Facilities) which consists of the operation, repair, maintenance, permitting, leasing, licensing, or minor alteration of existing public or private structures, facilities, mechanical equipment, or topographical features, involving negligible or no expansion of existing or former use. This includes existing highways and streets, sidewalks, gutters, bicycle and pedestrian trails, and similar facilities (this includes road grading for the purpose of public safety), and other alterations such as the addition of bicycle facilities, including but not limited to bicycle parking, bicycle-share facilities and bicycle lanes, transit improvements such as bus lanes, pedestrian crossings, street trees, and other similar alterations that do not create additional automobile lanes. The exemptions listed in State CEQA Guidelines Section 15300.2 would not apply in that no cumulative impacts were identified, no significant effects on the environment were identified, the project is not adjacent to a scenic highway, and

no historical resources would be affected by the action. As to the exception for hazardous materials, there are locations listed on GeoTracker and EnviroStor within 1,000 feet of the public right-of-way. While these locations are listed, the proposed project would not involve ground disturbance which would expose potential hazardous materials, and as such would not preclude the use of a CEQA exemption pursuant to Section 65962.5 of the Government Code.

TELEPHONE: 619-446-5371

<u>CONTACT PERSON</u>: Rebecca Malone, Senior Planner City of San Diego Planning Department 9485 Aero Drive, MS 413 San Diego, CA 92123

IF FILED BY APPLICANT:

- 1. ATTACH CERTIFIED DOCUMENT OF EXEMPTION FINDING
- 2. HAS A NOTICE OF EXEMPTION BEEN FILED BY THE PUBLIC AGENCY APPROVING THE PROJECT? (X) YES () NO

IT IS HEREBY CERTIFIED THAT THE CITY OF SAN DIEGO HAS DETERMINED THE ABOVE ACTIVITY TO BE EXEMPT FROM CEQA.

ebucc Malone

Rebecca Malone, AICP, Senior Planner, Planning Department

4.19.2021

DATE

<u>CHECK ONE:</u> (X) SIGNED BY LEAD AGENCY DATE RECEIVED FOR FILING WITH COUNTY CLERK OR OPR: () SIGNED BY APPLICANT

Location List for Slurry Seal Group 2222

Project Title	Segment ID	Street Name	Cross Street 1	Cross Street 2	Council District	Project Location (Community Planning Area)	Activity	Project Descripton	Estimated Con	struction Dates	Estimated Us (# of year		Functional Classification
									Begin	End	Min	Max	
S2222 S2222	SS-002957 SS-002958	ASHTON ST ASHTON ST	GOLDFIELD ST DENVER ST	DENVER ST ERIE ST	2	CLAIREMONT MESA CLAIREMONT MESA	AC- Surface Treatment (RPMS) AC- Surface Treatment (RPMS)	TYPE I/II TYPE I/II	01/2022 01/2022	06/2022 06/2022	3	7	Residential Residential
52222	SS-002956	ASHTON ST	CHICAGO ST	GOLDFIELD ST	2	CLAIREMONT MESA	AC- Surface Treatment (RPMS)	TYPE I/II	01/2022	06/2022	3	7	Residential
S2222	SS-002955	ASHTON ST	MORENA BL	CHICAGO ST	2	CLAIREMONT MESA	AC- Surface Treatment (RPMS)	TYPE I/II	01/2022	06/2022	3	7	Residential
S2222	SS-007128	CHICAGO ST	ASHTON ST	NAPIER ST	2	CLAIREMONT MESA	AC- Surface Treatment (RPMS)	TYPE I/II	01/2022	06/2022	3	7	Residential
S2222	SS-007130	CHICAGO ST	LITTLEFIELD ST	ASHTON ST	2	CLAIREMONT MESA	AC- Surface Treatment (RPMS)	TYPE I/II	01/2022	06/2022	3	7	Residential
S2222 S2222	SS-007129 SS-007127	CHICAGO ST CHICAGO ST	NAPIER ST MAYO ST	MAYO ST END	2	CLAIREMONT MESA CLAIREMONT MESA	AC- Surface Treatment (RPMS) AC- Surface Treatment (RPMS)	TYPE I/II TYPE I/II	01/2022 01/2022	06/2022 06/2022	3	7	Residential
S2222	SS-007127 SS-009104	DENVER ST	LIETA ST	ASHTON ST	2	CLAIREMONT MESA	AC- Surface Treatment (RPMS)	TYPE I/II	01/2022	06/2022	3	7	Residential
S2222	SS-009102	DENVER ST	MAYO ST	END	2	CLAIREMONT MESA	AC- Surface Treatment (RPMS)	TYPE I/II	01/2022	06/2022	3	7	Residential
S2222	SS-009103	DENVER ST	NAPIER ST	MAYO ST	2	CLAIREMONT MESA	AC- Surface Treatment (RPMS)	TYPE I/II	01/2022	06/2022	3	7	Residential
S2222	SS-009105	DENVER ST	ASHTON ST	NAPIER ST	2	CLAIREMONT MESA	AC- Surface Treatment (RPMS)	TYPE I/II	01/2022	06/2022	3	7	Residential
S2222 S2222	SS-012355 SS-012357	GOLDFIELD ST GOLDFIELD ST	LITTLEFIELD ST ASHTON ST	ASHTON ST NAPIER ST	2	CLAIREMONT MESA CLAIREMONT MESA	AC- Surface Treatment (RPMS) AC- Surface Treatment (RPMS)	TYPE I/II TYPE I/II	01/2022 01/2022	06/2022	3	7	Residential Residential
S2222 S2222	SS-012357 SS-017826	MAYO ST	CHICAGO ST	DENVER ST	2	CLAIREMONT MESA	AC- Surface Treatment (RPMS)	TYPE I/II	01/2022	06/2022	3	7	Residential
52222	SS-019636	NAPIER ST	GOLDFIELD ST	DENVER ST	2	CLAIREMONT MESA	AC- Surface Treatment (RPMS)	TYPE I/II	01/2022	06/2022	3	7	Residential
S2222	SS-019638	NAPIER ST	MORENA BL	CHICAGO ST	2	CLAIREMONT MESA	AC- Surface Treatment (RPMS)	TYPE I/II	01/2022	06/2022	3	7	Residential
S2222	SS-019635	NAPIER ST	DENVER ST	ERIE ST	2	CLAIREMONT MESA	AC- Surface Treatment (RPMS)	TYPE I/II	01/2022	06/2022	3	7	Residential
S2222	SS-027778	VIA LAS CUMBRES	LINDA VISTA RD	END	2	LINDA VISTA	AC- Surface Treatment (RPMS)	TYPE II/III	01/2022	06/2022	3	7	Prime
S2222	SS-027776	VIA LAS CUMBRES	FRIARS RD	CIRRUS ST	2	LINDA VISTA	AC- Surface Treatment (RPMS)	TYPE II/III	01/2022	06/2022	3	7	Major
S2222 S2222	SS-027779 SS-027775	VIA LAS CUMBRES VIA LAS CUMBRES	CAM COSTANERO CIRRUS ST	LINDA VISTA RD CAM COSTANERO	2	LINDA VISTA LINDA VISTA	AC- Surface Treatment (RPMS) AC- Surface Treatment (RPMS)	TYPE II/III TYPE II/III	01/2022 01/2022	06/2022 06/2022	3	7	Major Major
S2222	SS-027773 SS-006615	CASS ST	TOURMALINE ST	SAPPHIRE ST	2	PACIFIC BEACH	AC- Surface Treatment (RPMS)	TYPE II/III	01/2022	06/2022	3	7	Major
S2222	SS-006617	CASS ST	LORING ST	OPAL ST	2	PACIFIC BEACH	AC- Surface Treatment (RPMS)	TYPE II/III	01/2022	06/2022	3	7	Major
S2222	SS-006614	CASS ST	SAPPHIRE ST	TURQUOISE ST	2	PACIFIC BEACH	AC- Surface Treatment (RPMS)	TYPE II/III	01/2022	06/2022	3	7	Major
S2222	SS-006618	CASS ST	WILBUR AV	LORING ST	2	PACIFIC BEACH	AC- Surface Treatment (RPMS)	TYPE II/III	01/2022	06/2022	3	7	Major
S2222	SS-006616	CASS ST	OPAL ST	TOURMALINE ST	2	PACIFIC BEACH	AC- Surface Treatment (RPMS)	TYPE II/III	01/2022	06/2022	3	7	Major
\$2222 \$2222	SS-007140 SS-007142	CHICO ST CHICO ST	SEQUOIA ST SHASTA ST	LAMONT ST KENDALL ST	2	PACIFIC BEACH PACIFIC BEACH	AC- Surface Treatment (RPMS) AC- Surface Treatment (RPMS)	TYPE I/II TYPE I/II	01/2022 01/2022	06/2022 06/2022	3	7	Residential
S2222	SS-007142	CHICO ST	KENDALL ST	SEQUOIA ST	2	PACIFIC BEACH	AC- Surface Treatment (RPMS)	TYPE I/II	01/2022	06/2022	3	7	Residential
52222	SS-013700	HONEYCUTT ST	FORTUNA AV	PACIFIC BEACH DR	2	PACIFIC BEACH	AC- Surface Treatment (RPMS)	TYPE I/II	01/2022	06/2022	3	7	Residential
S2222	SS-013701	HONEYCUTT ST	CROWN POINT DR	FORTUNA AV	2	PACIFIC BEACH	AC- Surface Treatment (RPMS)	TYPE I/II	01/2022	06/2022	3	7	Residential
S2222	SS-020869	PACIFIC BEACH DR	HONEYCUTT ST	MORRELL ST	2	PACIFIC BEACH	AC- Surface Treatment (RPMS)	TYPE I/II	01/2022	06/2022	3	7	Residential
S2222	SS-020870	PACIFIC BEACH DR	LAMONT ST	HONEYCUTT ST	2	PACIFIC BEACH	AC- Surface Treatment (RPMS)	TYPE I/II	01/2022	06/2022	3	7	Residential
S2222 S2222	SS-023493 SS-023494	ROOSEVELT AV ROOSEVELT AV	KENDALL ST SHASTA ST	SEQUOIA ST KENDALL ST	2	PACIFIC BEACH PACIFIC BEACH	AC- Surface Treatment (RPMS) AC- Surface Treatment (RPMS)	TYPE I/II TYPE I/II	01/2022 01/2022	06/2022 06/2022	3	7	Local Local
S2222	SS-023494 SS-023495	ROOSEVELT AV	JEWELL ST	SHASTA ST	2	PACIFIC BEACH	AC- Surface Treatment (RPMS)	TYPE I/II	01/2022	06/2022	3	7	Local
\$2222	SS-023491	ROOSEVELT AV	LAMONT ST	CROWN POINT DR	2	PACIFIC BEACH	AC- Surface Treatment (RPMS)	TYPE I/II	01/2022	06/2022	3	7	Residential
S2222	SS-023492	ROOSEVELT AV	SEQUOIA ST	LAMONT ST	2	PACIFIC BEACH	AC- Surface Treatment (RPMS)	TYPE I/II	01/2022	06/2022	3	7	Residential
S2222	SS-010866	FAMOSA BL	NIMITZ BL OFF RA	NIMITZ BL	2	PENINSULA	AC- Surface Treatment (RPMS)	TYPE II/III	01/2022	06/2022	3	7	Major
S2222	SS-010867	FAMOSA BL	CATALINA BL	NIMITZ BL OFF RA	2	PENINSULA	AC- Surface Treatment (RPMS)	TYPE I/II	01/2022	06/2022	3	7	Collector
S2222 S2222	SS-010872 SS-010865	FAMOSA BL FAMOSA BL	NIMITZ BL RA NIMITZ BL	VALETA ST NIMITZ BL RA	2	PENINSULA	AC- Surface Treatment (RPMS) AC- Surface Treatment (RPMS)	TYPE I/II TYPE I/II	01/2022 01/2022	06/2022 06/2022	3	7	Collector
52222 52222	SS-028721	WHITTIER ST	BEGIN	CATALINA BL	2	PENINSULA	AC- Surface Treatment (RPMS)	TYPE I/II	01/2022	06/2022	3	7	Residential
S2222	SS-001958	ALABAMA ST	UPAS ST	UPAS ST	3	BALBOA PARK	AC- Surface Treatment (RPMS)	TYPE I/II	01/2022	06/2022	3	7	Residential
S2222	SS-029854	W IVY ST	COLUMBIA ST	INDIA ST	3	CENTRE CITY	AC- Surface Treatment (RPMS)	TYPE I/II	01/2022	06/2022	3	7	Residential
S2222	SS-029855	W IVY ST	INDIA ST	KETTNER BL	3	CENTRE CITY	AC- Surface Treatment (RPMS)	TYPE I/II	01/2022	06/2022	3	7	Residential
S2222	SS-029856	W IVY ST	KETTNER BL	END	3	CENTRE CITY	AC- Surface Treatment (RPMS)	TYPE I/II	01/2022	06/2022	3	7	Residential
S2222 S2222	SS-000708 SS-000769	31ST ST 32ND ST	ELM ST GRAPE ST	GRAPE ST HAWTHORN ST	3	GREATER GOLDEN HILL GREATER GOLDEN HILL	AC- Surface Treatment (RPMS) AC- Surface Treatment (RPMS)	TYPE I/II TYPE I/II	01/2022 01/2022	06/2022 06/2022	3	7	Residential
52222 52222	SS-000755	32ND ST	ELM ST	GRAPE ST	3	GREATER GOLDEN HILL	AC- Surface Treatment (RPMS)	TYPE I/II	01/2022	06/2022	3	7	Residential
S2222	SS-000811	33RD ST	CEDAR ST	DATE ST	3	GREATER GOLDEN HILL	AC- Surface Treatment (RPMS)	TYPE I/II	01/2022	06/2022	3	7	Residential
S2222	SS-000813	33RD ST	ASH ST	BEECH ST	3	GREATER GOLDEN HILL	AC- Surface Treatment (RPMS)	TYPE I/II	01/2022	06/2022	3	7	Residential
S2222	SS-000810	33RD ST	DATE ST	END	3	GREATER GOLDEN HILL	AC- Surface Treatment (RPMS)	TYPE I/II	01/2022	06/2022	3	7	Residential
\$2222 \$2222	SS-000814 SS-000812	33RD ST 33RD ST	A ST BEECH ST	ASH ST CEDAR ST	3	GREATER GOLDEN HILL	AC- Surface Treatment (RPMS)	TYPE I/II TYPE I/II	01/2022	06/2022	3	7	Residential
S2222 S2222	SS-000812 SS-003487	33RD ST BANCROFT ST	DATE ST	CEDAR ST ELM ST	3	GREATER GOLDEN HILL GREATER GOLDEN HILL	AC- Surface Treatment (RPMS) AC- Surface Treatment (RPMS)	TYPE I/II TYPE I/II	01/2022 01/2022	06/2022 06/2022	3	7	Residential
S2222	SS-003487	BANCROFT ST	ELM ST	GRAPE ST	3	GREATER GOLDEN HILL	AC- Surface Treatment (RPMS)	TYPE I/II	01/2022	06/2022	3	7	Residential
S2222	SS-003488	BANCROFT ST	CEDAR ST	DATE ST	3	GREATER GOLDEN HILL	AC- Surface Treatment (RPMS)	TYPE I/II	01/2022	06/2022	3	7	Residential
S2222	SS-006751	CEDAR ST	28TH ST	GRANADA AV	3	GREATER GOLDEN HILL	AC- Surface Treatment (RPMS)	TYPE I/II	01/2022	06/2022	3	7	Residential
S2222	SS-006753	CEDAR ST	29TH ST	DALE ST	3	GREATER GOLDEN HILL	AC- Surface Treatment (RPMS)	TYPE I/II	01/2022	06/2022	3	7	Residential
S2222	SS-006752	CEDAR ST	GRANADA AV	29TH ST	3	GREATER GOLDEN HILL	AC- Surface Treatment (RPMS)	TYPE I/II	01/2022	06/2022	3	7	Residential
S2222 S2222	SS-006760 SS-006757	CEDAR ST CEDAR ST	EDGEMONT ST BANCROFT ST	32ND ST 33RD ST	3	GREATER GOLDEN HILL GREATER GOLDEN HILL	AC- Surface Treatment (RPMS) AC- Surface Treatment (RPMS)	TYPE I/II TYPE I/II	01/2022 01/2022	06/2022	3	7	Residential Residential
S2222 S2222	SS-006757 SS-006778	CEDAR ST	32ND ST	BANCROFT ST	3	GREATER GOLDEN HILL GREATER GOLDEN HILL	AC- Surface Treatment (RPMS) AC- Surface Treatment (RPMS)	TYPE I/II TYPE I/II	01/2022	06/2022	3	7	Residential
S2222	SS-006759	CEDAR ST	33RD ST	FELTON ST	3	GREATER GOLDEN HILL	AC- Surface Treatment (RPMS)	TYPE I/II	01/2022	06/2022	3	7	Residential
S2222	SS-011011	FELTON ST	A ST	ASH ST	3	GREATER GOLDEN HILL	AC- Surface Treatment (RPMS)	TYPE I/II	01/2022	06/2022	3	7	Residential
S2222	SS-011009	FELTON ST	CEDAR ST	END	3	GREATER GOLDEN HILL	AC- Surface Treatment (RPMS)	TYPE I/II	01/2022	06/2022	3	7	Residential
S2222	SS-011018	FELTON ST	BEECH ST	CEDAR ST	3	GREATER GOLDEN HILL	AC- Surface Treatment (RPMS)	TYPE I/II	01/2022	06/2022	3	7	Residential
\$2222 \$2222	SS-011010 SS-012566	FELTON ST GRAPE ST	ASH ST BANCROFT ST	BEECH ST 33RD ST	3	GREATER GOLDEN HILL GREATER GOLDEN HILL	AC- Surface Treatment (RPMS) AC- Surface Treatment (RPMS)	TYPE I/II TYPE I/II	01/2022	06/2022	3	7	Residential
S2222	SS-012566	UNAPE SI	DAINCRUFT ST	16 Uncc	3	UNCALEN GULDEN HILL	AC- SUITALE TREATMENT (KPMS)	i tr£ I/II	01/2022	06/2022	3	/	nesidential

Project Title	Segment ID	Street Name	Cross Street 1	Cross Street 2	Council District	Project Location (Community Planning Area)	Activity	Project Descripton	Estimated Con	struction Dates	Estimated U: (# of ye		Functional Classification
									Begin	End	Min	Max	
\$2222 \$2222	SS-012551 SS-012567	GRAPE ST GRAPE ST	32ND ST 31ST ST	32ND ST EDGEMONT ST	3	GREATER GOLDEN HILL GREATER GOLDEN HILL	AC- Surface Treatment (RPMS) AC- Surface Treatment (RPMS)	TYPE I/II TYPE I/II	01/2022 01/2022	06/2022 06/2022	3	7	Residential Residential
S2222	SS-012565	GRAPE ST	32ND ST	BANCROFT ST	3	GREATER GOLDEN HILL	AC- Surface Treatment (RPMS)	TYPE I/II	01/2022	06/2022	3	7	Residential
S2222	SS-012568	GRAPE ST	EDGEMONT ST	32ND ST	3	GREATER GOLDEN HILL	AC- Surface Treatment (RPMS)	TYPE I/II	01/2022	06/2022	3	7	Residential
S2222	SS-013241	HAWTHORN ST	32ND ST	MARLTON DR	3	GREATER GOLDEN HILL	AC- Surface Treatment (RPMS)	TYPE I/II	01/2022	06/2022	3	7	Residential
S2222	SS-013252	HAWTHORN ST	FERN ST	31ST ST	3	GREATER GOLDEN HILL	AC- Surface Treatment (RPMS)	TYPE I/II	01/2022	06/2022	3	7	Residential
\$2222 \$2222	SS-013240 SS-014359	HAWTHORN ST	31ST ST 31ST ST	32ND ST END	3	GREATER GOLDEN HILL GREATER GOLDEN HILL	AC- Surface Treatment (RPMS) AC- Surface Treatment (RPMS)	TYPE I/II TYPE I/II	01/2022 01/2022	06/2022 06/2022	3	7	Residential Collector
S2222 S2222	SS-014359 SS-014346	IVY ST	FERN ST	31ST ST	3	GREATER GOLDEN HILL GREATER GOLDEN HILL	AC- Surface Treatment (RPMS) AC- Surface Treatment (RPMS)	TYPE I/II	01/2022	06/2022	3	7	Residential
S2222	SS-001957	ALABAMA ST	UPAS ST	MYRTLE AV	3	GREATER NORTH PARK	AC- Surface Treatment (RPMS)	TYPE I/II	01/2022	06/2022	3	7	Residential
S2222	SS-001953	ALABAMA ST	LANDIS ST	ROBINSON AV	3	GREATER NORTH PARK	AC- Surface Treatment (RPMS)	TYPE I/II	01/2022	06/2022	3	7	Residential
S2222	SS-001955	ALABAMA ST	DWIGHT ST	CYPRESS AV	3	GREATER NORTH PARK	AC- Surface Treatment (RPMS)	TYPE I/II	01/2022	06/2022	3	7	Residential
S2222	SS-001954	ALABAMA ST	CYPRESS AV	LANDIS ST	3	GREATER NORTH PARK	AC- Surface Treatment (RPMS)	TYPE I/II	01/2022	06/2022	3	7	Residential
\$2222 \$2222	SS-001956 SS-001952	ALABAMA ST ALABAMA ST	MYRTLE AV ROBINSON AV	DWIGHT ST WIGHTMAN ST	3	GREATER NORTH PARK	AC- Surface Treatment (RPMS) AC- Surface Treatment (RPMS)	TYPE I/II TYPE I/II	01/2022 01/2022	06/2022 06/2022	3	7	Residential
S2222	SS-001932 SS-016457	LINCOLN AV	TEXAS ST	ARIZONA ST	3	GREATER NORTH PARK	AC- Surface Treatment (RPMS)	TYPE I/II	01/2022	06/2022	3	7	Collector
52222	SS-016454	LINCOLN AV	ALABAMA ST	MISSISSIPPI ST	3	GREATER NORTH PARK	AC- Surface Treatment (RPMS)	TYPE I/II	01/2022	06/2022	3	7	Collector
S2222	SS-016456	LINCOLN AV	LOUISIANA ST	TEXAS ST	3	GREATER NORTH PARK	AC- Surface Treatment (RPMS)	TYPE I/II	01/2022	06/2022	3	7	Collector
S2222	SS-016455	LINCOLN AV	MISSISSIPPI ST	LOUISIANA ST	3	GREATER NORTH PARK	AC- Surface Treatment (RPMS)	TYPE I/II	01/2022	06/2022	3	7	Collector
S2222	SS-016458	LINCOLN AV	ARIZONA ST	HAMILTON ST	3	GREATER NORTH PARK	AC- Surface Treatment (RPMS)	TYPE I/II	01/2022	06/2022	3	7	Collector
S2222	SS-016451	LINCOLN AV	FLORIDA ST	ALABAMA ST	3	GREATER NORTH PARK	AC- Surface Treatment (RPMS)	TYPE I/II	01/2022	06/2022	3	7	Collector
\$2222 \$2222	SS-028749 SS-028748	WIGHTMAN ST WIGHTMAN ST	ARNOLD AV ARIZONA ST	VILLA TR ARNOLD AV	3	GREATER NORTH PARK GREATER NORTH PARK	AC- Surface Treatment (RPMS) AC- Surface Treatment (RPMS)	TYPE I/II TYPE I/II	01/2022 01/2022	06/2022 06/2022	3	7	Residential Residential
S2222 S2222	SS-028748 SS-028752	WIGHTMAN ST WIGHTMAN ST	PERSHING AV	28TH ST	3	GREATER NORTH PARK	AC- Surface Treatment (RPMS) AC- Surface Treatment (RPMS)	TYPE I/II	01/2022	06/2022	3	7	Residential
S2222	SS-028732	WIGHTMAN ST	MISSISSIPPI ST	LOUISIANA ST	3	GREATER NORTH PARK	AC- Surface Treatment (RPMS)	TYPE I/II	01/2022	06/2022	3	7	Residential
S2222	SS-028751	WIGHTMAN ST	VILLA TR	PERSHING AV	3	GREATER NORTH PARK	AC- Surface Treatment (RPMS)	TYPE I/II	01/2022	06/2022	3	7	Residential
S2222	SS-028730	WIGHTMAN ST	TEXAS ST	ARIZONA ST	3	GREATER NORTH PARK	AC- Surface Treatment (RPMS)	TYPE I/II	01/2022	06/2022	3	7	Residential
S2222	SS-028759	WIGHTMAN ST	ALABAMA ST	MISSISSIPPI ST	3	GREATER NORTH PARK	AC- Surface Treatment (RPMS)	TYPE I/II	01/2022	06/2022	3	7	Residential
S2222	SS-028729 SS-000823	WIGHTMAN ST	LOUISIANA ST MADISON AV	TEXAS ST ADAMS AV	3	GREATER NORTH PARK	AC- Surface Treatment (RPMS)	TYPE I/II	01/2022	06/2022	3	7	Residential
S2222 S2222	SS-000823 SS-000854	33RD ST 34TH ST	MADISON AV MADISON AV	ADAMS AV ADAMS AV	3	NORMAL HEIGHTS NORMAL HEIGHTS	AC- Surface Treatment (RPMS) AC- Surface Treatment (RPMS)	TYPE I/II TYPE I/II	01/2022 01/2022	06/2022 06/2022	3	7	Residential Residential
S2222	SS-000920	341H 31 38TH ST	MONROE AV	MADISON AV	3	NORMAL HEIGHTS	AC- Surface Treatment (RPMS)	TYPE I/II	01/2022	06/2022	3	7	Residential
52222	SS-000941	39TH ST	ADAMS AV	MERIVALE AV	3	NORMAL HEIGHTS	AC- Surface Treatment (RPMS)	TYPE I/II	01/2022	06/2022	3	7	Residential
S2222	SS-000939	39TH ST	CIRCLE DR	BELMONT AV	3	NORMAL HEIGHTS	AC- Surface Treatment (RPMS)	TYPE I/II	01/2022	06/2022	3	7	Residential
S2222	SS-000937	39TH ST	CIRCLE DR	END	3	NORMAL HEIGHTS	AC- Surface Treatment (RPMS)	TYPE I/II	01/2022	06/2022	3	7	Residential
S2222	SS-000940	39TH ST	MERIVALE AV	CIRCLE DR	3	NORMAL HEIGHTS	AC- Surface Treatment (RPMS)	TYPE I/II	01/2022	06/2022	3	7	Residential
\$2222 \$2222	SS-000938 SS-000970	39TH ST 40TH ST	BELMONT AV MONROE AV	CIRCLE DR MADISON AV	3	NORMAL HEIGHTS NORMAL HEIGHTS	AC- Surface Treatment (RPMS) AC- Surface Treatment (RPMS)	TYPE I/II TYPE I/II	01/2022 01/2022	06/2022 06/2022	3	7	Residential Collector
S2222	SS-003952	BELMONT AV	EAST MTN VIEW DR	39TH ST	3	NORMAL HEIGHTS	AC- Surface Treatment (RPMS)	TYPE I/II	01/2022	06/2022	3	7	Residential
S2222	SS-030190	CHEROKEE AV	MONROE AV	MADISON AV	3	NORMAL HEIGHTS	AC- Surface Treatment (RPMS)	TYPE I/II	01/2022	06/2022	3	7	Residential
S2222	SS-007084	CHEROKEE AV	ADAMS AV	EAST MTN VIEW DR	3	NORMAL HEIGHTS	AC- Surface Treatment (RPMS)	TYPE I/II	01/2022	06/2022	3	7	Residential
S2222	SS-007085	CHEROKEE AV	EAST MTN VIEW DR	ADAMS AV	3	NORMAL HEIGHTS	AC- Surface Treatment (RPMS)	TYPE I/II	01/2022	06/2022	3	7	Residential
S2222	SS-007074	CHEROKEE AV	MADISON AV	WARD RD	3	NORMAL HEIGHTS	AC- Surface Treatment (RPMS)	TYPE I/II	01/2022	06/2022	3	7	Collector
\$2222 \$2222	SS-007235 SS-017159	CIRCLE DR MADISON AV	39TH ST 35TH ST	39TH ST WILSON AV	3	NORMAL HEIGHTS	AC- Surface Treatment (RPMS) AC- Surface Treatment (RPMS)	TYPE I/II TYPE I/II	01/2022 01/2022	06/2022 06/2022	3	7	Residential
S2222	SS-017159 SS-017161	MADISON AV	36TH ST	CHEROKEE AV	3	NORMAL HEIGHTS	AC- Surface Treatment (RPMS)	TYPE I/II	01/2022	06/2022	3	7	Residential
S2222	SS-017177	MADISON AV	38TH ST	39TH ST	3	NORMAL HEIGHTS	AC- Surface Treatment (RPMS)	TYPE I/II	01/2022	06/2022	3	7	Residential
S2222	SS-017175	MADISON AV	39TH ST	40TH ST	3	NORMAL HEIGHTS	AC- Surface Treatment (RPMS)	TYPE I/II	01/2022	06/2022	3	7	Residential
S2222	SS-018127	MERIVALE AV	EAST MTN VIEW DR	39TH ST	3	NORMAL HEIGHTS	AC- Surface Treatment (RPMS)	TYPE I/II	01/2022	06/2022	3	7	Residential
S2222	SS-018759	MONROE AV	35TH ST	35TH PL	3	NORMAL HEIGHTS	AC- Surface Treatment (RPMS)	TYPE I/II	01/2022	06/2022	3	7	Residential
\$2222 \$2222	SS-018807 SS-018806	MONROE AV MONROE AV	WILSON AV 35TH PL	36TH ST WILSON AV	3	NORMAL HEIGHTS	AC- Surface Treatment (RPMS) AC- Surface Treatment (RPMS)	TYPE I/II TYPE I/II	01/2022 01/2022	06/2022 06/2022	3	7	Residential Residential
S2222 S2222	SS-018806 SS-018809	MONROE AV	CHEROKEE AV	37TH ST	3	NORMAL HEIGHTS	AC- Surface Treatment (RPMS) AC- Surface Treatment (RPMS)	TYPE I/II	01/2022	06/2022	3	7	Residential
S2222	SS-018808	MONROE AV	36TH ST	CHEROKEE AV	3	NORMAL HEIGHTS	AC- Surface Treatment (RPMS)	TYPE I/II	01/2022	06/2022	3	7	Residential
S2222	SS-000082	03RD AV	KALMIA ST	LAUREL ST	3	UPTOWN	AC- Surface Treatment (RPMS)	TYPE I/II	01/2022	06/2022	3	7	Residential
S2222	SS-000085	03RD AV	HAWTHORN ST	IVY ST	3	UPTOWN	AC- Surface Treatment (RPMS)	TYPE I/II	01/2022	06/2022	3	7	Residential
S2222	SS-000086	03RD AV	GRAPE ST	HAWTHORN ST	3	UPTOWN	AC- Surface Treatment (RPMS)	TYPE I/II	01/2022	06/2022	3	7	Residential
S2222 S2222	SS-000084 SS-000087	03RD AV 03RD AV	IVY ST FIR ST	JUNIPER ST	3	UPTOWN	AC- Surface Treatment (RPMS) AC- Surface Treatment (RPMS)	TYPE I/II TYPE I/II	01/2022	06/2022	3	7	Residential Residential
S2222 S2222	SS-000087 SS-000088	03RD AV 03RD AV	FIR ST ELM ST	GRAPE ST FIR ST	3	UPTOWN	AC- Surface Treatment (RPMS) AC- Surface Treatment (RPMS)	TYPE I/II TYPE I/II	01/2022 01/2022	06/2022 06/2022	3	7	Residential Collector
S2222 S2222	SS-000088 SS-000083	03RD AV	JUNIPER ST	KALMIA ST	3	UPTOWN	AC- Surface Treatment (RPMS) AC- Surface Treatment (RPMS)	TYPE I/II	01/2022	06/2022	3	7	Residential
S2222	SS-014355	IVY ST	05TH AV	06TH AV	3	UPTOWN	AC- Surface Treatment (RPMS)	TYPE I/II	01/2022	06/2022	3	7	Residential
S2222	SS-014351	IVY ST	01ST AV	02ND AV	3	UPTOWN	AC- Surface Treatment (RPMS)	TYPE I/II	01/2022	06/2022	3	7	Residential
S2222	SS-014352	IVY ST	02ND AV	03RD AV	3	UPTOWN	AC- Surface Treatment (RPMS)	TYPE I/II	01/2022	06/2022	3	7	Residential
S2222	SS-014774	JUNIPER ST	01ST AV	02ND AV	3	UPTOWN	AC- Surface Treatment (RPMS)	TYPE I/II	01/2022	06/2022	3	7	Residential
S2222	SS-014776 SS-014775	JUNIPER ST	03RD AV 02ND AV	04TH AV 03RD AV	3	UPTOWN	AC- Surface Treatment (RPMS) AC- Surface Treatment (RPMS)	TYPE I/II TYPE I/II	01/2022 01/2022	06/2022	3	7	Residential
\$2222 \$2222	SS-014775 SS-014777	JUNIPER ST	02ND AV 04TH AV	03RD AV 05TH AV	3	UPTOWN	AC- Surface Treatment (RPMS) AC- Surface Treatment (RPMS)	TYPE I/II TYPE I/II	01/2022 01/2022	06/2022 06/2022	3	7	Residential
	SS-014777 SS-014867	KALMIA ST	02ND AV	03RD AV	3	UPTOWN	AC- Surface Treatment (RPMS) AC- Surface Treatment (RPMS)	TYPE I/II	01/2022	06/2022	3	7	Residential
S2222					-			,		-	-	· ·	
S2222 S2222	SS-014869	KALMIA ST	04TH AV	05TH AV	3	UPTOWN	AC- Surface Treatment (RPMS)	TYPE I/II	01/2022	06/2022	3	7	Collector

Project Title	Segment ID	Street Name	Cross Street 1	Cross Street 2	Council District	Project Location (Community Planning Area)	Activity	Project Descripton	Estimated Con	struction Dates	Estimated Us (# of year		Functional Classification
									Begin	End	Min	Max	
S2222	SS-014866	KALMIA ST	01ST AV	02ND AV	3	UPTOWN	AC- Surface Treatment (RPMS)	TYPE I/II	01/2022	06/2022	3	7	Residential
S2222	SS-014870	KALMIA ST	05TH AV	06TH AV	3	UPTOWN	AC- Surface Treatment (RPMS)	TYPE I/II	01/2022	06/2022	3	7	Residential
\$2222 \$2222	SS-029852 SS-029850	W IVY ST W IVY ST	BRANT ST ALBATROSS ST	UNION ST BRANT ST	3	UPTOWN	AC- Surface Treatment (RPMS) AC- Surface Treatment (RPMS)	TYPE I/II TYPE I/II	01/2022 01/2022	06/2022	3	/	Residential
52222	SS-029849	W IVY ST	ERONT ST	ALBATROSS ST	3	UPTOWN	AC- Surface Treatment (RPMS)	TYPE I/II	01/2022	06/2022	3	7	Residential
S2222	SS-029851	W IVY ST	01ST AV	FRONT ST	3	UPTOWN	AC- Surface Treatment (RPMS)	TYPE I/II	01/2022	06/2022	3	7	Residential
\$2222	SS-001341	55TH ST	LAUREL ST	SEIFERT ST	4	EASTERN AREA	AC- Surface Treatment (RPMS)	TYPE I/II	01/2022	06/2022	3	7	Residential
S2222	SS-001340	55TH ST	SEIFERT ST	OLIVE ST	4	EASTERN AREA	AC- Surface Treatment (RPMS)	TYPE I/II	01/2022	06/2022	3	7	Residential
S2222	SS-001359	56TH ST	KATHLEEN PL	LAUREL ST	4	EASTERN AREA	AC- Surface Treatment (RPMS)	TYPE I/II	01/2022	06/2022	3	7	Residential
S2222	SS-011083	FIEGER ST	TIMOTHY DR	HANNA ST	4	EASTERN AREA	AC- Surface Treatment (RPMS)	TYPE I/II	01/2022	06/2022	3	7	Collector
S2222	SS-011082	FIEGER ST	HANNA ST	TIMOTHY DR	4	EASTERN AREA	AC- Surface Treatment (RPMS)	TYPE I/II	01/2022	06/2022	3	7	Collector
\$2222	SS-013013	HANNA ST	FIEGER ST	55TH ST END	4	EASTERN AREA EASTERN AREA	AC- Surface Treatment (RPMS)	TYPE I/II TYPE I/II	01/2022	06/2022	3	7	Residential Residential
\$2222 \$2222	SS-014934 SS-015363	KATHLEEN PL KRENNING ST	56TH ST COLLEGE GROVE DR	THORNTON PL	4	EASTERN AREA	AC- Surface Treatment (RPMS) AC- Surface Treatment (RPMS)	TYPE I/II	01/2022 01/2022	06/2022 06/2022	3	/	Residential
52222 52222	SS-015358	KRENNING ST	THORNTON PL	END	4	EASTERN AREA	AC- Surface Treatment (RPMS)	TYPE I/II	01/2022	06/2022	3	7	Residential
S2222	SS-026454	THORNTON PL	KRENNING ST	END	4	EASTERN AREA	AC- Surface Treatment (RPMS)	TYPE I/II	01/2022	06/2022	3	7	Residential
\$2222	SS-026525	TIMOTHY DR	PIROTTE DR	FIEGER ST	4	EASTERN AREA	AC- Surface Treatment (RPMS)	TYPE I/II	01/2022	06/2022	3	7	Residential
S2222	SS-026526	TIMOTHY DR	FIEGER ST	PIROTTE DR	4	EASTERN AREA	AC- Surface Treatment (RPMS)	TYPE I/II	01/2022	06/2022	3	7	Residential
S2222	SS-026523	TIMOTHY DR	FIEGER ST	55TH ST	4	EASTERN AREA	AC- Surface Treatment (RPMS)	TYPE I/II	01/2022	06/2022	3	7	Residential
S2222	SS-008251	CRESTON DR	SELMA PL	BEVERLY ST	4	ENCANTO	AC- Surface Treatment (RPMS)	TYPE I/II	01/2022	06/2022	3	7	Residential
S2222	SS-018023	MELROSE PL	BEGIN	ROSWELL ST	4	ENCANTO	AC- Surface Treatment (RPMS)	TYPE I/II	01/2022	06/2022	3	7	Residential
S2222	SS-024729	SELMA PL	CRESTON DR	ROSWELL ST	4	ENCANTO	AC- Surface Treatment (RPMS)	TYPE I/II	01/2022	06/2022	3	7	Residential
\$2222	SS-024730	SELMA PL	BEGIN	CRESTON DR	4	ENCANTO	AC- Surface Treatment (RPMS)	TYPE I/II	01/2022	06/2022	3	7	Residential
S2222	SS-002245	ALTA VIEW DR	PARKSIDE AV	S WOODMAN ST	4	SKYLINE-PARADISE HILLS	AC- Surface Treatment (RPMS)	TYPE II/III	01/2022	06/2022	3	7	Major
S2222	SS-002710 SS-004983	ARISTOTLE DR BRONTE PI	OMEGA DR SIENA ST	END OLD OAK DR	4	SKYLINE-PARADISE HILLS SKYLINE-PARADISE HILLS	AC- Surface Treatment (RPMS) AC- Surface Treatment (RPMS)	TYPE I/II	01/2022	06/2022	3	7	Residential
S2222 S2222	SS-004983 SS-005013	BROOKHAVEN RD	GATEWOOD LN	OLD OAK DR WOODRIDGE WY	4	SKYLINE-PARADISE HILLS SKYLINE-PARADISE HILLS	AC- Surface Treatment (RPMS) AC- Surface Treatment (RPMS)	TYPE I/II TYPE I/II	01/2022 01/2022	06/2022 06/2022	3	7	Residential
S2222 S2222	SS-005013 SS-005011	BROOKHAVEN RD BROOKHAVEN RD	CAREYBROOK LN	DEEP DELL RD	4	SKYLINE-PARADISE HILLS	AC- Surface Treatment (RPMS) AC- Surface Treatment (RPMS)	TYPE I/II	01/2022	06/2022	3	7	Collector
S2222	SS-005011	BROOKHAVEN RD	BRIARWOOD RD	HIGHTREE LN	4	SKYLINE-PARADISE HILLS	AC- Surface Treatment (RPMS)	TYPE I/II	01/2022	06/2022	3	7	Residential
S2222	SS-005013	BROOKHAVEN RD	WOODRIDGE WY	CAREYBROOK LN	4	SKYLINE-PARADISE HILLS	AC- Surface Treatment (RPMS)	TYPE I/II	01/2022	06/2022	3	7	Residential
\$2222	SS-005012	BROOKHAVEN RD	HIGHTREE LN	GATEWOOD LN	4	SKYLINE-PARADISE HILLS	AC- Surface Treatment (RPMS)	TYPE I/II	01/2022	06/2022	3	7	Residential
S2222	SS-006288	CAREYBROOK LN	WOODRIDGE WY	BROOKHAVEN RD	4	SKYLINE-PARADISE HILLS	AC- Surface Treatment (RPMS)	TYPE I/II	01/2022	06/2022	3	7	Residential
S2222	SS-008896	DEEROCK PL	BLOOMFIELD RD	HUNTHAVEN RD	4	SKYLINE-PARADISE HILLS	AC- Surface Treatment (RPMS)	TYPE I/II	01/2022	06/2022	3	7	Residential
\$2222	SS-008897	DEEROCK PL	GRIBBLE ST	BLOOMFIELD RD	4	SKYLINE-PARADISE HILLS	AC- Surface Treatment (RPMS)	TYPE I/II	01/2022	06/2022	3	7	Residential
S2222	SS-008895	DEEROCK PL	HUNTHAVEN RD	BLACKPOOL RD	4	SKYLINE-PARADISE HILLS	AC- Surface Treatment (RPMS)	TYPE I/II	01/2022	06/2022	3	7	Residential
S2222	SS-008898	DEEROCK PL	SKYLINE DR	GRIBBLE ST	4	SKYLINE-PARADISE HILLS	AC- Surface Treatment (RPMS)	TYPE I/II	01/2022	06/2022	3	7	Residential
\$2222	SS-008894	DEEROCK PL	BLACKPOOL RD	END	4	SKYLINE-PARADISE HILLS	AC- Surface Treatment (RPMS)	TYPE I/II	01/2022	06/2022	3	7	Residential
S2222 S2222	SS-009554 SS-011933	DUNWOOD WY GATEWOOD LN	LEDGEWOOD LN HIGHTREE PL	ROSEBUD LN BROOKHAVEN RD	4	SKYLINE-PARADISE HILLS SKYLINE-PARADISE HILLS	AC- Surface Treatment (RPMS) AC- Surface Treatment (RPMS)	TYPE I/II TYPE I/II	01/2022 01/2022	06/2022 06/2022	3	/	Residential
S2222	SS-011933 SS-011930	GATEWOOD LN	BRIARWOOD RD	HIGHTREE PL	4	SKYLINE-PARADISE HILLS	AC- Surface Treatment (RPMS)	TYPE I/II	01/2022	06/2022	3	7	Residential
S2222	SS-011330	GRIBBLE ST	OLD OAK DR	DEEROCK PL	4	SKYLINE-PARADISE HILLS	AC- Surface Treatment (RPMS)	TYPE I/II	01/2022	06/2022	3	7	Residential
\$2222	SS-013507	HIGHTREE LN	HIGHTREE PL	BROOKHAVEN RD	4	SKYLINE-PARADISE HILLS	AC- Surface Treatment (RPMS)	TYPE I/II	01/2022	06/2022	3	7	Residential
S2222	SS-013508	HIGHTREE PL	HIGHTREE LN	GATEWOOD LN	4	SKYLINE-PARADISE HILLS	AC- Surface Treatment (RPMS)	TYPE I/II	01/2022	06/2022	3	7	Residential
S2222	SS-013509	HIGHTREE PL	GATEWOOD LN	WOODRIDGE WY	4	SKYLINE-PARADISE HILLS	AC- Surface Treatment (RPMS)	TYPE I/II	01/2022	06/2022	3	7	Residential
\$2222	SS-014483	JAMACHA RD	MEADOWBROOK DR	BEACON DR	4	SKYLINE-PARADISE HILLS	AC- Surface Treatment (RPMS)	TYPE I/II	01/2022	06/2022	3	7	Residential
S2222	SS-014484	JAMACHA RD	JOANNA DR	MEADOWBROOK DR	4	SKYLINE-PARADISE HILLS	AC- Surface Treatment (RPMS)	TYPE I/II	01/2022	06/2022	3	7	Residential
S2222	SS-016243	LEDGEWOOD LN	DUNWOOD WY	BROOKHAVEN RD	4	SKYLINE-PARADISE HILLS	AC- Surface Treatment (RPMS)	TYPE I/II	01/2022	06/2022	3	7	Collector
S2222	SS-016242	LEDGEWOOD LN	LEDGEWOOD PL	DUNWOOD WY	4	SKYLINE-PARADISE HILLS	AC- Surface Treatment (RPMS)	TYPE I/II	01/2022	06/2022	3	7	Residential
\$2222 \$2222	SS-016244 SS-016579	LEDGEWOOD PL LISBON ST	RIDGECREST DR 71ST ST	LEDGEWOOD LN PORTER ST	4	SKYLINE-PARADISE HILLS SKYLINE-PARADISE HILLS	AC- Surface Treatment (RPMS) AC- Surface Treatment (RPMS)	TYPE I/II TYPE I/II	01/2022 01/2022	06/2022 06/2022	3	7	Collector
S2222 S2222	SS-016579 SS-016575	LISBON ST	JAMACHA RD	JAMACHA RD	4	SKYLINE-PARADISE HILLS	AC- Surface Treatment (RPMS) AC- Surface Treatment (RPMS)	TYPE I/II	01/2022	06/2022	3	7	Collector
S2222	SS-016577	LISBON ST	PONS ST	CADMAN ST	4	SKYLINE-PARADISE HILLS	AC- Surface Treatment (RPMS)	TYPE I/II	01/2022	06/2022	3	7	Collector
\$2222 \$2222	SS-016576	LISBON ST	TIBBETT ST	JAMACHA RD	4	SKYLINE-PARADISE HILLS	AC- Surface Treatment (RPMS)	TYPE I/II	01/2022	06/2022	3	7	Collector
\$2222	SS-016574	LISBON ST	CADMAN ST	TIBBETT ST	4	SKYLINE-PARADISE HILLS	AC- Surface Treatment (RPMS)	TYPE I/II	01/2022	06/2022	3	7	Collector
S2222	SS-016578	LISBON ST	PORTER ST	PONS ST	4	SKYLINE-PARADISE HILLS	AC- Surface Treatment (RPMS)	TYPE I/II	01/2022	06/2022	3	7	Collector
S2222	SS-020421	OLD OAK DR	GRIBBLE ST	BRONTE PL	4	SKYLINE-PARADISE HILLS	AC- Surface Treatment (RPMS)	TYPE I/II	01/2022	06/2022	3	7	Residential
S2222	SS-020550	OMEGA DR	PARTHENON DR	SYLVY WY	4	SKYLINE-PARADISE HILLS	AC- Surface Treatment (RPMS)	TYPE I/II	01/2022	06/2022	3	7	Residential
S2222	SS-020545	OMEGA DR	ALTA VIEW DR	BROADRICK WY	4	SKYLINE-PARADISE HILLS	AC- Surface Treatment (RPMS)	TYPE I/II	01/2022	06/2022	3	7	Residential
\$2222	SS-020546	OMEGA DR	BROADRICK WY	REDBARK WY	4	SKYLINE-PARADISE HILLS	AC- Surface Treatment (RPMS)	TYPE I/II	01/2022	06/2022	3	7	Residential
S2222	SS-020547	OMEGA DR	REDBARK WY	ARISTOTLE DR	4	SKYLINE-PARADISE HILLS	AC- Surface Treatment (RPMS)	TYPE I/II	01/2022	06/2022	3	7	Residential Residential
\$2222 \$2222	SS-020548 SS-020551	OMEGA DR OMEGA DR	ARISTOTLE DR SYLVY WY	SULA WY PARKSIDE AV	4	SKYLINE-PARADISE HILLS SKYLINE-PARADISE HILLS	AC- Surface Treatment (RPMS) AC- Surface Treatment (RPMS)	TYPE I/II TYPE I/II	01/2022 01/2022	06/2022 06/2022	3	7	Residential Residential
S2222 S2222	SS-020551 SS-020549	OMEGA DR OMEGA DR	SYLVY WY SULA WY	PARKSIDE AV PARTHENON DR	4	SKYLINE-PARADISE HILLS SKYLINE-PARADISE HILLS	AC- Surface Treatment (RPMS) AC- Surface Treatment (RPMS)	TYPE I/II	01/2022	06/2022	3	7	Residential
52222 52222	SS-020349 SS-021336	PARTHENON DR	OMEGA DR	END	4	SKYLINE-PARADISE HILLS	AC- Surface Treatment (RPMS)	TYPE I/II	01/2022	06/2022	3	7	Residential
S2222	SS-022219	PONS ST	JAMACHA RD	LISBON ST	4	SKYLINE-PARADISE HILLS	AC- Surface Treatment (RPMS)	TYPE I/II	01/2022	06/2022	3	7	Residential
S2222	SS-022254	PORTER ST	JAMACHA RD	LISBON ST	4	SKYLINE-PARADISE HILLS	AC- Surface Treatment (RPMS)	TYPE I/II	01/2022	06/2022	3	7	Residential
S2222	SS-023168	RIDGECREST DR	LEDGEWOOD PL	BROOKHAVEN RD	4	SKYLINE-PARADISE HILLS	AC- Surface Treatment (RPMS)	TYPE I/II	01/2022	06/2022	3	7	Residential
S2222	SS-023272	RITVA PL	ALSACIA ST	END	4	SKYLINE-PARADISE HILLS	AC- Surface Treatment (RPMS)	TYPE I/II	01/2022	06/2022	3	7	Residential
S2222	SS-023520	ROSEBUD LN	DUNWOOD WY	WOODRIDGE WY	4	SKYLINE-PARADISE HILLS	AC- Surface Treatment (RPMS)	TYPE I/II	01/2022	06/2022	3	7	Residential
S2222	SS-025079	SKYLINE DR	S SYCHAR RD	LAUSANNE DR	4	SKYLINE-PARADISE HILLS	AC- Surface Treatment (RPMS)	TYPE II/III	01/2022	06/2022	3	7	Major
S2222	SS-025082	SKYLINE DR	LAUSANNE DR	S SIENA ST	4	SKYLINE-PARADISE HILLS	AC- Surface Treatment (RPMS)	TYPE II/III	01/2022	06/2022	3	7	Major

Project Title	Segment ID	Street Name	Cross Street 1	Cross Street 2	Council District	Project Location (Community Planning Area)	Activity	Project Descripton	Estimated Con	struction Dates	Estimated U (# of ye		Functional Classification
									Begin	End	Min	Max	
S2222 S2222	SS-025088 SS-025087	SKYLINE DR SKYLINE DR	DEEROCK PL S SIENA ST	MEADOWBROOK DR DEEROCK PL	4	SKYLINE-PARADISE HILLS SKYLINE-PARADISE HILLS	AC- Surface Treatment (RPMS) AC- Surface Treatment (RPMS)	TYPE II/III TYPE II/III	01/2022 01/2022	06/2022 06/2022	3	7	Major Major
S2222	SS-025087	SKYLINE DR	MEADOWBROOK DR	GREENLAWN DR	4	SKYLINE-PARADISE HILLS	AC- Surface Treatment (RPMS)	TYPE II/III	01/2022	06/2022	3	7	Major
S2222	SS-025078	SKYLINE DR	GREENLAWN DR	BOWIE ST	4	SKYLINE-PARADISE HILLS	AC- Surface Treatment (RPMS)	TYPE I/II	01/2022	06/2022	3	7	Collector
S2222	SS-025768	SULA WY	OMEGA DR	END	4	SKYLINE-PARADISE HILLS	AC- Surface Treatment (RPMS)	TYPE I/II	01/2022	06/2022	3	7	Residential
S2222	SS-026061	SYLVY WY	OMEGA DR	END	4	SKYLINE-PARADISE HILLS	AC- Surface Treatment (RPMS)	TYPE I/II	01/2022	06/2022	3	7	Residential
S2222	SS-029062	WOODRIDGE WY	CAREYBROOK LN	BROOKHAVEN RD	4	SKYLINE-PARADISE HILLS	AC- Surface Treatment (RPMS)	TYPE I/II	01/2022	06/2022	3	7	Residential
S2222	SS-029061	WOODRIDGE WY	BROOKHAVEN RD	ROSEBUD LN	4	SKYLINE-PARADISE HILLS	AC- Surface Treatment (RPMS)	TYPE I/II	01/2022	06/2022	3	7	Residential
\$2222 \$2222	SS-029063 SS-031229	WOODRIDGE WY CASA NOVA CT	HIGHTREE PL BEGIN	CAREYBROOK LN RIVIERA SUMMIT RD	4	SKYLINE-PARADISE HILLS OTAY MESA	AC- Surface Treatment (RPMS) AC- Surface Treatment (RPMS)	TYPE I/II TYPE I/II	01/2022 01/2022	06/2022 06/2022	3	7	Residential
52222	SS-031229 SS-031224	DEL SOL BI	BEGIN RIVIERA SHORES ST	RIVIERA SOIVINIT RD	8	OTAY MESA	AC- Surface Treatment (RPMS)	TYPE I/II	01/2022	06/2022	3	7	Major
S2222	SS-009028	DEL SOL BL	DENNERY RD	RIVIERA SUMMIT RD	8	OTAY MESA	AC- Surface Treatment (RPMS)	TYPE I/II	01/2022	06/2022	3	7	Collector
S2222	SS-031225	DEL SOL BL	RIVIERA POINTE ST	RIVIERA POINTE ST	8	OTAY MESA	AC- Surface Treatment (RPMS)	TYPE II/III	01/2022	06/2022	3	7	Major
S2222	SS-031223	DEL SOL BL	RIVIERA SUMMIT RD	RIVIERA SHORES ST	8	OTAY MESA	AC- Surface Treatment (RPMS)	TYPE II/III	01/2022	06/2022	3	7	Major
S2222	SS-031226	DEL SOL BL	RIVIERA POINTE ST	END	8	OTAY MESA	AC- Surface Treatment (RPMS)	TYPE II/III	01/2022	06/2022	3	7	Major
S2222	SS-031238	PACIFIC RIVIERA WY	RIVIERA SUMMIT RD	RIVIERA SHORES ST	8	OTAY MESA	AC- Surface Treatment (RPMS)	TYPE I/II	01/2022	06/2022	3	7	Residential
\$2222	SS-031239	PACIFIC RIVIERA WY RIVIERA POINTE ST	BEGIN	RIVIERA SUMMIT RD	8	OTAY MESA	AC- Surface Treatment (RPMS)	TYPE I/II	01/2022	06/2022	3	7	Residential Residential
\$2222 \$2222	SS-031230 SS-031237	RIVIERA POINTE ST RIVIERA SHORES ST	DEL SOL BL DEL SOL BL	DEL SOL BL RIVIERA SUMMIT RD	8	OTAY MESA OTAY MESA	AC- Surface Treatment (RPMS) AC- Surface Treatment (RPMS)	TYPE I/II TYPE I/II	01/2022 01/2022	06/2022 06/2022	3	/	Residential
\$2222 \$2222	SS-031237 SS-031236	RIVIERA SHORES ST	RIVIERA SUMMIT RD	PACIFIC RIVIERA WY	8	OTAY MESA OTAY MESA	AC- Surface Treatment (RPMS) AC- Surface Treatment (RPMS)	TYPE I/II	01/2022	06/2022	3	7	Residential
52222	SS-031235	RIVIERA SHORES ST	PACIFIC RIVIERA WY	DEL SOL BL	8	OTAY MESA	AC- Surface Treatment (RPMS)	TYPE I/II	01/2022	06/2022	3	7	Residential
S2222	SS-031227	RIVIERA SUMMIT RD	CASA NOVA CT	DEL SOL BL	8	OTAY MESA	AC- Surface Treatment (RPMS)	TYPE I/II	01/2022	06/2022	3	7	Residential
S2222	SS-031233	RIVIERA SUMMIT RD	RIVIERA SHORES ST	PACIFIC RIVIERA WY	8	OTAY MESA	AC- Surface Treatment (RPMS)	TYPE I/II	01/2022	06/2022	3	7	Residential
\$2222	SS-031228	RIVIERA SUMMIT RD	BEGIN	CASA NOVA CT	8	OTAY MESA	AC- Surface Treatment (RPMS)	TYPE I/II	01/2022	06/2022	3	7	Residential
\$2222	SS-031232	RIVIERA SUMMIT RD	CASA DEL SOL CT	RIVIERA SHORES ST	8	OTAY MESA	AC- Surface Treatment (RPMS)	TYPE I/II	01/2022	06/2022	3	7	Residential
S2222 S2222	SS-031231 SS-000412	RIVIERA SUMMIT RD 16TH (SB) ST	DEL SOL BL FERN AV	CASA DEL SOL CT GROVE AV	8	OTAY MESA OTAY MESA-NESTOR	AC- Surface Treatment (RPMS) AC- Surface Treatment (RPMS)	TYPE I/II TYPE I/II	01/2022 01/2022	06/2022	3	7	Residential
S2222 S2222	SS-000412 SS-000411	16TH (SB) ST	CORONADO (SB) AV	GROVE AV	8	OTAY MESA-NESTOR	AC- Surface Treatment (RPMS)	TYPE I/II	01/2022	06/2022	3	7	Residential
S2222	SS-000411 SS-000548	27TH (SB) ST	FIM AV	CAULFIELD DR	8	OTAY MESA-NESTOR	AC- Surface Treatment (RPMS)	TYPE I/II	01/2022	06/2022	3	7	Residential
S2222	SS-000549	27TH (SB) ST	CAULFIELD DR	FLAX CT	8	OTAY MESA-NESTOR	AC- Surface Treatment (RPMS)	TYPE I/II	01/2022	06/2022	3	7	Residential
S2222	SS-002674	AREY DR	NORSTAD ST	DARWIN PL	8	OTAY MESA-NESTOR	AC- Surface Treatment (RPMS)	TYPE I/II	01/2022	06/2022	3	7	Residential
S2222	SS-002673	AREY DR	DARWIN PL	PICCARD AV	8	OTAY MESA-NESTOR	AC- Surface Treatment (RPMS)	TYPE I/II	01/2022	06/2022	3	7	Residential
S2222	SS-002675	AREY DR	PICCARD AV	TWINING AV	8	OTAY MESA-NESTOR	AC- Surface Treatment (RPMS)	TYPE I/II	01/2022	06/2022	3	7	Residential
S2222	SS-003002	ATWATER ST	CORONADO (SB) AV	FERN AV	8	OTAY MESA-NESTOR	AC- Surface Treatment (RPMS)	TYPE I/II	01/2022	06/2022	3	7	Residential
S2222 S2222	SS-003003 SS-003560	ATWATER ST BARBOUR DR	FERN AV GARLAND DR	GROVE AV MADDEN AV	8	OTAY MESA-NESTOR OTAY MESA-NESTOR	AC- Surface Treatment (RPMS) AC- Surface Treatment (RPMS)	TYPE I/II TYPE I/II	01/2022 01/2022	06/2022 06/2022	3	7	Residential
52222	SS-003360 SS-003641	BATEMAN AV	PICCARD AV	PETERLYNN DR	8	OTAY MESA-NESTOR	AC- Surface Treatment (RPMS)	TYPE I/II	01/2022	06/2022	3	7	Residential
S2222	SS-003886	BEEJAY DR	PALM (SB) AV	SANTA CHRISTINA CT	8	OTAY MESA-NESTOR	AC- Surface Treatment (RPMS)	TYPE I/II	01/2022	06/2022	3	7	Residential
S2222	SS-003887	BEEJAY DR	SANTA CHRISTINA CT	END	8	OTAY MESA-NESTOR	AC- Surface Treatment (RPMS)	TYPE I/II	01/2022	06/2022	3	7	Residential
S2222	SS-005185	BURWOOD PL	CHADWELL AV	CAULFIELD DR	8	OTAY MESA-NESTOR	AC- Surface Treatment (RPMS)	TYPE I/II	01/2022	06/2022	3	7	Residential
S2222	SS-005372	CALEB CT	VIA TONGA	END	8	OTAY MESA-NESTOR	AC- Surface Treatment (RPMS)	TYPE I/II	01/2022	06/2022	3	7	Local
\$2222	SS-005371	CALEB CT	BEGIN	VIA TONGA	8	OTAY MESA-NESTOR	AC- Surface Treatment (RPMS)	TYPE I/II	01/2022	06/2022	3	7	Local
\$2222 \$2222	SS-006726 SS-006729	CAULFIELD DR CAULFIELD DR	MADDEN AV 27TH (SB) ST	BEYER BL DEARBORN DR	8	OTAY MESA-NESTOR OTAY MESA-NESTOR	AC- Surface Treatment (RPMS) AC- Surface Treatment (RPMS)	TYPE I/II TYPE I/II	01/2022 01/2022	06/2022	3	/	Local
S2222	SS-006729 SS-006727	CAULFIELD DR	DRACMA DR	MADDEN AV	8	OTAY MESA-NESTOR	AC- Surface Treatment (RPMS)	TYPE I/II	01/2022	06/2022	3	7	Local
\$2222	SS-006728	CAULFIELD DR	GARLAND DR	DRACMA DR	8	OTAY MESA-NESTOR	AC- Surface Treatment (RPMS)	TYPE I/II	01/2022	06/2022	3	7	Local
S2222	SS-006732	CAULFIELD DR	CUNARD ST	BURWOOD PL	8	OTAY MESA-NESTOR	AC- Surface Treatment (RPMS)	TYPE I/II	01/2022	06/2022	3	7	Local
S2222	SS-006730	CAULFIELD DR	DEARBORN DR	GARLAND DR	8	OTAY MESA-NESTOR	AC- Surface Treatment (RPMS)	TYPE I/II	01/2022	06/2022	3	7	Local
\$2222	SS-006861	CHADWELL AV	CUNARD ST	BURWOOD PL	8	OTAY MESA-NESTOR	AC- Surface Treatment (RPMS)	TYPE I/II	01/2022	06/2022	3	7	Residential
S2222	SS-008450	CUNARD ST	CHADWELL AV	CAULFIELD DR	8	OTAY MESA-NESTOR	AC- Surface Treatment (RPMS)	TYPE I/II	01/2022	06/2022	3	7	Local
\$2222 \$2222	SS-008449 SS-008738	CUNARD ST DARWIN WY	ELM AV RANSOM ST	CHADWELL AV NEVIN ST	8	OTAY MESA-NESTOR OTAY MESA-NESTOR	AC- Surface Treatment (RPMS) AC- Surface Treatment (RPMS)	TYPE I/II TYPE I/II	01/2022 01/2022	06/2022 06/2022	3	7	Local Residential
S2222 S2222	SS-008738 SS-008737	DARWIN WY DARWIN WY	NEVIN ST	GALDR	8	OTAY MESA-NESTOR OTAY MESA-NESTOR	AC- Surface Treatment (RPMS) AC- Surface Treatment (RPMS)	TYPE I/II	01/2022	06/2022	3	7	Residential
52222	SS-008737	DEARBORN DR	CAULFIELD DR	FLAX DR	8	OTAY MESA-NESTOR	AC- Surface Treatment (RPMS)	TYPE I/II	01/2022	06/2022	3	7	Local
S2222	SS-009135	DESTY ST	GOULD LN	MC BURNEY CT	8	OTAY MESA-NESTOR	AC- Surface Treatment (RPMS)	TYPE I/II	01/2022	06/2022	3	7	Residential
\$2222	SS-009137	DESTY ST	HOLDERNESS LN	DESTY CT	8	OTAY MESA-NESTOR	AC- Surface Treatment (RPMS)	TYPE I/II	01/2022	06/2022	3	7	Local
S2222	SS-009136	DESTY ST	MC BURNEY CT	HOLDERNESS LN	8	OTAY MESA-NESTOR	AC- Surface Treatment (RPMS)	TYPE I/II	01/2022	06/2022	3	7	Local
S2222	SS-009138	DESTY ST	DESTY CT	ELM AV	8	OTAY MESA-NESTOR	AC- Surface Treatment (RPMS)	TYPE I/II	01/2022	06/2022	3	7	Local
\$2222	SS-009134	DESTY ST	PALM (SB) AV	GOULD LN	8	OTAY MESA-NESTOR	AC- Surface Treatment (RPMS)	TYPE I/II	01/2022	06/2022	3	7	Residential
\$2222 \$2222	SS-010363 SS-010364	ENERO ST ENERO ST	PETERLYNN DR TWINING AV	TWINING AV ILEXEY AV	8	OTAY MESA-NESTOR OTAY MESA-NESTOR	AC- Surface Treatment (RPMS) AC- Surface Treatment (RPMS)	TYPE I/II TYPE I/II	01/2022 01/2022	06/2022 06/2022	3	7	Residential Residential
S2222 S2222	SS-010364 SS-010365	ENERO ST	I WINING AV	KOSTNER DR	8	OTAY MESA-NESTOR OTAY MESA-NESTOR	AC- Surface Treatment (RPMS) AC- Surface Treatment (RPMS)	TYPE I/II	01/2022	06/2022	3	7	Residential
52222	SS-010383	FLAX CT	BEGIN	27TH (SB) ST	8	OTAY MESA-NESTOR	AC- Surface Treatment (RPMS)	TYPE I/II	01/2022	06/2022	3	7	Residential
S2222	SS-011859	GARLAND DR	BARBOUR DR	CAULFIELD DR	8	OTAY MESA-NESTOR	AC- Surface Treatment (RPMS)	TYPE I/II	01/2022	06/2022	3	7	Local
\$2222	SS-011860	GARLAND DR	CAULFIELD DR	FLAX DR	8	OTAY MESA-NESTOR	AC- Surface Treatment (RPMS)	TYPE I/II	01/2022	06/2022	3	7	Local
	SS-011968	GAYWOOD ST	CORONADO (SB) AV	FERN AV	8	OTAY MESA-NESTOR	AC- Surface Treatment (RPMS)	TYPE I/II	01/2022	06/2022	3	7	Residential
S2222		GOULD LN	DESTY ST	END	8	OTAY MESA-NESTOR	AC- Surface Treatment (RPMS)	TYPE I/II	01/2022	06/2022	3	7	Residential
\$2222	SS-012425												
\$2222 \$2222	SS-013979	ILEXEY AV	KIMSUE WY	ENERO ST	8	OTAY MESA-NESTOR	AC- Surface Treatment (RPMS)	TYPE I/II	01/2022	06/2022	3	7	Residential
\$2222			KIMSUE WY BARBOUR DR DONAX AV	ENERO ST MADDEN CT BARBOUR DR	8 8 8	OTAY MESA-NESTOR OTAY MESA-NESTOR OTAY MESA-NESTOR	AC- Surface Treatment (RPMS) AC- Surface Treatment (RPMS) AC- Surface Treatment (RPMS)	TYPE I/II TYPE I/II TYPE I/II	01/2022 01/2022 01/2022	06/2022 06/2022 06/2022	3	7 7	Residential Local Local

Project Title	Segment ID	Street Name	Cross Street 1	Cross Street 2	Council District	Project Location (Community Planning Area)	Activity	Project Descripton	Estimated Con	struction Dates	Estimated U (# of ye		Functional Classification
									Begin	End	Min	Max	
S2222	SS-017829	MC BURNEY CT	DESTY ST	END	8	OTAY MESA-NESTOR	AC- Surface Treatment (RPMS)	TYPE I/II	01/2022	06/2022	3	7	Residential
\$2222 \$2222	SS-020038 SS-020036	NORSTAD ST NORSTAD ST	PLUMBAGO LN SCHIRRA ST	AREY DR SCHIRRA ST	8	OTAY MESA-NESTOR OTAY MESA-NESTOR	AC- Surface Treatment (RPMS) AC- Surface Treatment (RPMS)	TYPE I/II TYPE I/II	01/2022 01/2022	06/2022 06/2022	3	7	Collector Collector
52222	SS-020033	NORSTAD ST	NORSTAD AV	GOODBODY ST	8	OTAY MESA-NESTOR	AC- Surface Treatment (RPMS)	TYPE I/II	01/2022	06/2022	3	7	Collector
\$2222	SS-020035	NORSTAD ST	ALASKA ST	SCHIRRA ST	8	OTAY MESA-NESTOR	AC- Surface Treatment (RPMS)	TYPE I/II	01/2022	06/2022	3	7	Collector
\$2222	SS-020034	NORSTAD ST	GOODBODY ST	ALASKA ST	8	OTAY MESA-NESTOR	AC- Surface Treatment (RPMS)	TYPE I/II	01/2022	06/2022	3	7	Collector
S2222	SS-020037	NORSTAD ST	SCHIRRA ST	PLUMBAGO LN	8	OTAY MESA-NESTOR	AC- Surface Treatment (RPMS)	TYPE I/II	01/2022	06/2022	3	7	Collector
\$2222	SS-021755	PICCARD AV	PALM (SB) AV	COLEMAN AV	8	OTAY MESA-NESTOR	AC- Surface Treatment (RPMS)	TYPE I/II	01/2022	06/2022	3	7	Local
S2222	SS-021757	PICCARD AV	RENE DR	GLADING DR	8	OTAY MESA-NESTOR	AC- Surface Treatment (RPMS)	TYPE II/III	01/2022	06/2022	3	7	Prime
\$2222 \$2222	SS-021760 SS-021758	PICCARD AV	BLACKWOOD DR GLADING DR	AREY DR	8	OTAY MESA-NESTOR OTAY MESA-NESTOR	AC- Surface Treatment (RPMS) AC- Surface Treatment (RPMS)	TYPE II/III TYPE II/III	01/2022	06/2022	3	7	Prime
52222	SS-021758 SS-021759	PICCARD AV	COLDWELL IN	BLACKWOOD DR	8	OTAY MESA-NESTOR	AC- Surface Treatment (RPMS)		01/2022	06/2022	3	7	Prime
S2222	SS-021755	PICCARD AV	COLEMAN AV	RENE DR	8	OTAY MESA-NESTOR	AC- Surface Treatment (RPMS)	TYPE II/III	01/2022	06/2022	3	7	Prime
S2222	SS-021992	PLUMBAGO LN	SAUGERTIES AV	NORSTAD ST	8	OTAY MESA-NESTOR	AC- Surface Treatment (RPMS)	TYPE I/II	01/2022	06/2022	3	7	Local
S2222	SS-021991	PLUMBAGO LN	CHURRITUCK DR	SAUGERTIES AV	8	OTAY MESA-NESTOR	AC- Surface Treatment (RPMS)	TYPE I/II	01/2022	06/2022	3	7	Local
S2222	SS-022651	RALPH WY	COLEMAN AV	RENE DR	8	OTAY MESA-NESTOR	AC- Surface Treatment (RPMS)	TYPE I/II	01/2022	06/2022	3	7	Residential
S2222	SS-022746	RANSOM ST	DARWIN WY	MARGE WY	8	OTAY MESA-NESTOR	AC- Surface Treatment (RPMS)	TYPE I/II	01/2022	06/2022	3	7	Residential
\$2222	SS-023033	RENE DR	PICCARD AV	RALPH WY	8	OTAY MESA-NESTOR	AC- Surface Treatment (RPMS)	TYPE I/II	01/2022	06/2022	3	7	Residential
\$2222 \$2222	SS-024253 SS-026345	SANTA CHRISTINA CT THALIA ST	BEEJAY DR	END FERN AV	8	OTAY MESA-NESTOR OTAY MESA-NESTOR	AC- Surface Treatment (RPMS) AC- Surface Treatment (RPMS)	TYPE I/II TYPE I/II	01/2022	06/2022	3	7	Residential Residential
\$2222 \$2222	SS-026345 SS-026346	THALIA ST THALIA ST	CORONADO (SB) AV FERN AV	GROVE AV	8 8	OTAY MESA-NESTOR OTAY MESA-NESTOR	AC- Surface Treatment (RPMS) AC- Surface Treatment (RPMS)	TYPE I/II	01/2022 01/2022	06/2022	3	7	Residential
52222 52222	SS-026346	VIA TONGA	PICADOR BL	CALEB CT	8	OTAY MESA-NESTOR	AC- Surface Treatment (RPMS)	TYPE I/II	01/2022	06/2022	3	7	Local
\$2222 \$2222	SS-004192	BEYER BL	DEL SUR BL	SMYTHE AV	8	SAN YSIDRO	AC- Surface Treatment (RPMS)	TYPE II/III	01/2022	06/2022	3	7	Major
\$2222	SS-004191	BEYER BL	PRECISION PARK LN	DEL SUR BL	8	SAN YSIDRO	AC- Surface Treatment (RPMS)	TYPE II/III	01/2022	06/2022	3	7	Major
S2222	SS-004496	BOCA DEL TULE	TEQUILA WY	VIA ENCANTADORAS	8	SAN YSIDRO	AC- Surface Treatment (RPMS)	TYPE I/II	01/2022	06/2022	3	7	Residential
S2222	SS-008364	CTE LORO	VIA DEL TANIDO	END	8	SAN YSIDRO	AC- Surface Treatment (RPMS)	TYPE I/II	01/2022	06/2022	3	7	Residential
S2222	SS-031456	PEACEFUL CT	BEGIN	VISTA (SB) LN	8	SAN YSIDRO	AC- Surface Treatment (RPMS)	TYPE I/II	01/2022	06/2022	3	7	Residential
S2222	SS-026283	TEQUILA WY	BOCA DEL TULE	ISLA DEL CAMPANERO	8	SAN YSIDRO	AC- Surface Treatment (RPMS)	TYPE I/II	01/2022	06/2022	3	7	Residential
\$2222 \$2222	SS-026282 SS-026284	TEQUILA WY TEQUILA WY	DAIRY MART RD	BOCA DEL TULE	8	SAN YSIDRO SAN YSIDRO	AC- Surface Treatment (RPMS) AC- Surface Treatment (RPMS)	TYPE I/II TYPE I/II	01/2022 01/2022	06/2022 06/2022	3	7	Residential
\$2222 \$2222	SS-026284 SS-027720	VIA DEL TANIDO	CTE LORO	VIA ENCANTADORAS VISTA (SB) LN	8	SAN YSIDRO SAN YSIDRO	AC- Surface Treatment (RPMS) AC- Surface Treatment (RPMS)	TYPE I/II	01/2022	06/2022	3	7	Residential
S2222	SS-027719	VIA DEL TANIDO	BEGIN	CTE LORO	8	SAN YSIDRO	AC- Surface Treatment (RPMS)	TYPE I/II	01/2022	06/2022	3	7	Residential
\$2222	SS-027736	VIA ENCANTADORAS	TEQUILA WY	VISTA (SB) LN	8	SAN YSIDRO	AC- Surface Treatment (RPMS)	TYPE I/II	01/2022	06/2022	3	7	Residential
S2222	SS-027737	VIA ENCANTADORAS	VISTA (SB) LN	END	8	SAN YSIDRO	AC- Surface Treatment (RPMS)	TYPE I/II	01/2022	06/2022	3	7	Residential
S2222	SS-027735	VIA ENCANTADORAS	BOCA DEL TULE	TEQUILA WY	8	SAN YSIDRO	AC- Surface Treatment (RPMS)	TYPE I/II	01/2022	06/2022	3	7	Residential
S2222	SS-020296	OCEAN VIEW BL	PUEBLO ST	25TH ST	8	SOUTHEASTERN SAN DIEGO	AC- Surface Treatment (RPMS)	TYPE II/III	01/2022	06/2022	3	7	Prime
S2222	SS-020298	OCEAN VIEW BL	DEWEY ST	S EVANS ST	8	SOUTHEASTERN SAN DIEGO	AC- Surface Treatment (RPMS)	TYPE II/III	01/2022	06/2022	3	7	Prime
\$2222 \$2222	SS-020297 SS-000869	OCEAN VIEW BL 35TH ST	PUEBLO ST ORANGE AV	DEWEY ST EL CAJON BL	8	SOUTHEASTERN SAN DIEGO CITY HEIGHTS	AC- Surface Treatment (RPMS) AC- Surface Treatment (RPMS)	TYPE II/III TYPE I/II	01/2022	06/2022	3	/	Prime
52222 52222	SS-000869	38TH ST	BEECH ST	CEDAR ST	9	CITY HEIGHTS	AC- Surface Treatment (RPMS)	TYPE I/II	01/2022 01/2022	06/2022 06/2022	3	7	Collector Residential
52222	SS-000947	39TH ST	UNIVERSITY AV	POLK AV	9	CITY HEIGHTS	AC- Surface Treatment (RPMS)	TYPE I/II	01/2022	06/2022	3	7	Collector
\$2222	SS-000948	39TH ST	WIGHTMAN ST	UNIVERSITY AV	9	CITY HEIGHTS	AC- Surface Treatment (RPMS)	TYPE I/II	01/2022	06/2022	3	7	Residential
S2222	SS-001020	42ND ST	WIGHTMAN ST	UNIVERSITY AV	9	CITY HEIGHTS	AC- Surface Treatment (RPMS)	TYPE I/II	01/2022	06/2022	3	7	Residential
S2222	SS-001019	42ND ST	UNIVERSITY AV	POLK AV	9	CITY HEIGHTS	AC- Surface Treatment (RPMS)	TYPE I/II	01/2022	06/2022	3	7	Residential
S2222	SS-001055	44TH ST	DWIGHT ST	LANDIS ST	9	CITY HEIGHTS	AC- Surface Treatment (RPMS)	TYPE I/II	01/2022	06/2022	3	7	Residential
S2222	SS-001076	45TH ST	DWIGHT ST	LANDIS ST	9	CITY HEIGHTS	AC- Surface Treatment (RPMS)	TYPE I/II	01/2022	06/2022	3	7	Residential
\$2222 \$2222	SS-001077 SS-001078	45TH ST 45TH ST	MYRTLE AV THORN ST	DWIGHT ST MYRTI F AV	9	CITY HEIGHTS	AC- Surface Treatment (RPMS) AC- Surface Treatment (RPMS)	TYPE I/II TYPE I/II	01/2022	06/2022	3	7	Residential
52222	SS-001078 SS-002888	45TH ST ASH ST	BRIDGEVIEW DR	CACTUSRIDGE ST	9	CITY HEIGHTS	AC- Surface Treatment (RPMS)	TYPE I/II	01/2022	06/2022	3	7	Local
52222 52222	SS-002888	ASH ST	CACTUSRIDGE ST	38TH ST	9	CITY HEIGHTS	AC- Surface Treatment (RPMS)	TYPE I/II	01/2022	06/2022	3	7	Residential
S2222	SS-002887	ASH ST	BEGIN	BRIDGEVIEW DR	9	CITY HEIGHTS	AC- Surface Treatment (RPMS)	TYPE I/II	01/2022	06/2022	3	7	Local
S2222	SS-004873	BRIDGEVIEW DR	WHITE SAGE LN	END	9	CITY HEIGHTS	AC- Surface Treatment (RPMS)	TYPE I/II	01/2022	06/2022	3	7	Residential
S2222	SS-004874	BRIDGEVIEW DR	ASH ST	WHITE SAGE LN	9	CITY HEIGHTS	AC- Surface Treatment (RPMS)	TYPE I/II	01/2022	06/2022	3	7	Local
S2222	SS-005319	CACTUSRIDGE ST	CACTUSVIEW DR	CACTUSRIDGE CT	9	CITY HEIGHTS	AC- Surface Treatment (RPMS)	TYPE I/II	01/2022	06/2022	3	7	Local
S2222	SS-005317	CACTUSRIDGE ST	WHITE SAGE LN	CEDAR ST	9	CITY HEIGHTS	AC- Surface Treatment (RPMS)	TYPE I/II	01/2022	06/2022	3	7	Residential
\$2222 \$2222	SS-005320 SS-005318	CACTUSRIDGE ST CACTUSRIDGE ST	ASH ST CACTUSRIDGE CT	CACTUSVIEW DR WHITE SAGE LN	9	CITY HEIGHTS CITY HEIGHTS	AC- Surface Treatment (RPMS) AC- Surface Treatment (RPMS)	TYPE I/II TYPE I/II	01/2022 01/2022	06/2022 06/2022	3		Local
\$2222 \$2222	SS-005318 SS-006779	CACTUSRIDGE ST CEDAR ST	CACTUSRIDGE CT	38TH ST	g	CITY HEIGHTS CITY HEIGHTS	AC- Surface Treatment (RPMS) AC- Surface Treatment (RPMS)	TYPE I/II	01/2022	06/2022	3	7	Local
-	SS-007075	CHEROKEE AV	ORANGE AV	EL CAJON BL	9	CITY HEIGHTS	AC- Surface Treatment (RPMS)	TYPE I/II	01/2022	06/2022	3	7	Residential
S2222			POLK AV	ORANGE AV	9	CITY HEIGHTS	AC- Surface Treatment (RPMS)	TYPE I/II	01/2022	06/2022	3	7	Residential
\$2222 \$2222	SS-007076	CHEROKEE AV				CITY HEIGHTS	AC- Surface Treatment (RPMS)	TYPE I/II	01/2022	06/2022	3	7	Collector
-		CHEROKEE AV FAIRMOUNT AV	THORN ST	MYRTLE AV	9								
\$2222 \$2222 \$2222	SS-007076 SS-010802 SS-010801	FAIRMOUNT AV FAIRMOUNT AV	THORN ST MYRTLE AV	DWIGHT ST	9	CITY HEIGHTS	AC- Surface Treatment (RPMS)	TYPE I/II	01/2022	06/2022	3	7	Collector
S2222 S2222 S2222 S2222 S2222	SS-007076 SS-010802 SS-010801 SS-013486	FAIRMOUNT AV FAIRMOUNT AV HIGHLAND AV	THORN ST MYRTLE AV MYRTLE AV	DWIGHT ST DWIGHT ST	9	CITY HEIGHTS CITY HEIGHTS	AC- Surface Treatment (RPMS)	TYPE I/II	01/2022	06/2022	3	7	Residential
S2222 S2222 S2222 S2222 S2222 S2222	SS-007076 SS-010802 SS-010801 SS-013486 SS-013485	FAIRMOUNT AV FAIRMOUNT AV HIGHLAND AV HIGHLAND AV	THORN ST MYRTLE AV MYRTLE AV DWIGHT ST	DWIGHT ST DWIGHT ST LANDIS ST	9 9 9	CITY HEIGHTS CITY HEIGHTS CITY HEIGHTS	AC- Surface Treatment (RPMS) AC- Surface Treatment (RPMS)	TYPE I/II TYPE I/II	01/2022 01/2022	06/2022 06/2022	3	7	Residential Residential
S2222 S2222 S2222 S2222 S2222 S2222 S2222 S2222 S2222	SS-007076 SS-010802 SS-010801 SS-013486 SS-013485 SS-013485 SS-022143	FAIRMOUNT AV FAIRMOUNT AV HIGHLAND AV HIGHLAND AV POLK AV	THORN ST MYRTLE AV MYRTLE AV DWIGHT ST 39TH ST	DWIGHT ST DWIGHT ST LANDIS ST 40TH ST	9 9 9 9	CITY HEIGHTS CITY HEIGHTS CITY HEIGHTS CITY HEIGHTS	AC- Surface Treatment (RPMS) AC- Surface Treatment (RPMS) AC- Surface Treatment (RPMS)	TYPE I/II TYPE I/II TYPE I/II	01/2022 01/2022 01/2022	06/2022 06/2022 06/2022	3	7 7 7	Residential Residential Residential
S2222 S2222 S2222 S2222 S2222 S2222 S2222 S2222	SS-007076 SS-010802 SS-010801 SS-013486 SS-013485 SS-022143 SS-022140	FAIRMOUNT AV FAIRMOUNT AV HIGHLAND AV HIGHLAND AV POLK AV POLK AV	THORN ST MYRTLE AV MYRTLE AV DWIGHT ST 39TH ST CHEROKEE AV	DWIGHT ST DWIGHT ST LANDIS ST 40TH ST 37TH ST	9 9 9 9 9	CITY HEIGHTS CITY HEIGHTS CITY HEIGHTS CITY HEIGHTS CITY HEIGHTS	AC- Surface Treatment (RPMS) AC- Surface Treatment (RPMS) AC- Surface Treatment (RPMS) AC- Surface Treatment (RPMS)	TYPE //II TYPE //II TYPE //II TYPE I/II	01/2022 01/2022 01/2022 01/2022	06/2022 06/2022 06/2022 06/2022	3 3 3	7 7 7 7	Residential Residential Residential Residential
S2222 S2222 S2222 S2222 S2222 S2222 S2222 S2222 S2222 S2222	SS-007076 SS-010802 SS-010801 SS-013486 SS-013485 SS-022143 SS-022140 SS-022141	FAIRMOUNT AV FAIRMOUNT AV HIGHLAND AV HIGHLAND AV POLK AV POLK AV POLK AV	THORN ST MYRTLE AV MYRTLE AV DWIGHT ST 39TH ST	DWIGHT ST DWIGHT ST LANDIS ST 40TH ST 37TH ST 38TH ST	9 9 9 9	CITY HEIGHTS CITY HEIGHTS CITY HEIGHTS CITY HEIGHTS	AC- Surface Treatment (RPMS) AC- Surface Treatment (RPMS) AC- Surface Treatment (RPMS)	TYPE I/II TYPE I/II TYPE I/II TYPE I/II TYPE I/II	01/2022 01/2022 01/2022 01/2022 01/2022	06/2022 06/2022 06/2022 06/2022 06/2022	3	7 7 7	Residential Residential Residential
S2222	SS-007076 SS-010802 SS-010801 SS-013486 SS-013485 SS-022143 SS-022140	FAIRMOUNT AV FAIRMOUNT AV HIGHLAND AV HIGHLAND AV POLK AV POLK AV	THORN ST MYRTLE AV MYRTLE AV DWIGHT ST 39TH ST CHEROKEE AV 37TH ST	DWIGHT ST DWIGHT ST LANDIS ST 40TH ST 37TH ST	9 9 9 9 9 9	CITY HEIGHTS CITY HEIGHTS CITY HEIGHTS CITY HEIGHTS CITY HEIGHTS CITY HEIGHTS	AC- Surface Treatment (RPMS) AC- Surface Treatment (RPMS) AC- Surface Treatment (RPMS) AC- Surface Treatment (RPMS) AC- Surface Treatment (RPMS)	TYPE //II TYPE //II TYPE //II TYPE I/II	01/2022 01/2022 01/2022 01/2022	06/2022 06/2022 06/2022 06/2022	3 3 3 3	7 7 7 7 7 7	Residential Residential Residential Residential Residential
S2222 S2222	SS-007076 SS-010802 SS-010801 SS-013486 SS-013485 SS-022143 SS-022140 SS-022141 SS-022145	FAIRMOUNT AV FAIRMOUNT AV HIGHLAND AV HIGHLAND AV POLK AV POLK AV POLK AV POLK AV	THORN ST MYRTLE AV MYRTLE AV DWIGHT ST 39TH ST CHEROKEE AV 37TH ST BEGIN	DWIGHT ST DWIGHT ST LANDIS ST 40TH ST 37TH ST 38TH ST 41ST ST	9 9 9 9 9 9 9 9	CITY HEIGHTS CITY HEIGHTS CITY HEIGHTS CITY HEIGHTS CITY HEIGHTS CITY HEIGHTS CITY HEIGHTS	AC- Surface Treatment (RPMS) AC- Surface Treatment (RPMS)	TYPE I/II TYPE I/II TYPE I/II TYPE I/II TYPE I/II TYPE I/II	01/2022 01/2022 01/2022 01/2022 01/2022 01/2022	06/2022 06/2022 06/2022 06/2022 06/2022 06/2022	3 3 3 3 3	7 7 7 7 7 7	Residential Residential Residential Residential Residential Residential

Project Title	Segment ID	Street Name	Cross Street 1	Cross Street 2	Council District	Project Location (Community Planning Area)	Activity	Project Descripton	Estimated Cor	struction Dates	Estimated U (# of ye		Functional Classification
-									Begin	End	Min	Max	
\$2222	SS-022136	POLK AV	WABASH AV	34TH ST	9	CITY HEIGHTS	AC- Surface Treatment (RPMS)	TYPE I/II	01/2022	06/2022	3	7	Residential
\$2222	SS-022111	POLK AV	34TH ST	LA VERNE PL	9	CITY HEIGHTS	AC- Surface Treatment (RPMS)	TYPE I/II	01/2022	06/2022	3	7	Residential
S2222	SS-022135	POLK AV	33RD ST	WABASH AV	9	CITY HEIGHTS	AC- Surface Treatment (RPMS)	TYPE I/II	01/2022	06/2022	3	7	Residential
S2222	SS-022139	POLK AV	36TH ST	CHEROKEE AV	9	CITY HEIGHTS	AC- Surface Treatment (RPMS)	TYPE I/II	01/2022	06/2022	3	7	Residential
S2222	SS-022114	POLK AV	SWIFT AV	35TH ST	9	CITY HEIGHTS	AC- Surface Treatment (RPMS)	TYPE I/II	01/2022	06/2022	3	7	Residential
S2222	SS-022112	POLK AV	LA VERNE PL	SWIFT AV	9	CITY HEIGHTS	AC- Surface Treatment (RPMS)	TYPE I/II	01/2022	06/2022	3	7	Residential
S2222	SS-001449	63RD ST	BROCKBANK PL	TIPTON ST	9	COLLEGE AREA	AC- Surface Treatment (RPMS)	TYPE I/II	01/2022	06/2022	3	7	Residential
S2222	SS-004973	BROCKBANK PL	63RD ST	FALLS WY	9	COLLEGE AREA	AC- Surface Treatment (RPMS)	TYPE I/II	01/2022	06/2022	3	7	Residential
S2222	SS-004972	BROCKBANK PL	FALLS WY	END	9	COLLEGE AREA	AC- Surface Treatment (RPMS)	TYPE I/II	01/2022	06/2022	3	7	Residential
\$2222	SS-010694	EWING ST	RINCON ST	RINCON ST	9	COLLEGE AREA	AC- Surface Treatment (RPMS)	TYPE I/II	01/2022	06/2022	3	7	Residential
S2222	SS-011904	GARY CT	BEGIN	GARY ST	9	COLLEGE AREA	AC- Surface Treatment (RPMS)	TYPE I/II	01/2022	06/2022	3	7	Residential
S2222	SS-011908	GARY ST	MONTEZUMA RD	GARY CT	9	COLLEGE AREA	AC- Surface Treatment (RPMS)	TYPE I/II	01/2022	06/2022	3	7	Residential
S2222	SS-011907	GARY ST	GARY CT	END	9	COLLEGE AREA	AC- Surface Treatment (RPMS)	TYPE I/II	01/2022	06/2022	3	7	Residential
52222	SS-023236	RINCON ST	EWING ST	EWING ST	9	COLLEGE AREA	AC- Surface Treatment (RPMS)	TYPE I/II	01/2022	06/2022	3	7	Residential
52222	SS-023235	RINCON ST	EWING ST	TIPTON ST	9	COLLEGE AREA	AC- Surface Treatment (RPMS)	TYPE I/II	01/2022	06/2022	3	7	Residential
52222	SS-026536	TIPTON ST	EWING ST	63RD ST	9	COLLEGE AREA	AC- Surface Treatment (RPMS)	TYPE I/II	01/2022	06/2022	3	7	Residential
52222	SS-026535	TIPTON ST	63RD ST	RINCON ST	9	COLLEGE AREA	AC- Surface Treatment (RPMS)	TYPE I/II	01/2022	06/2022	3	7	Residential
52222	SS-020555	42ND ST	J ST	MARKET ST	9	SOUTHEASTERN SAN DIEGO	AC- Surface Treatment (RPMS)	TYPE I/II	01/2022	06/2022	3	7	Residential
S2222	SS-031658	ACACIA CT	ACACIA ST	END	9	SOUTHEASTERN SAN DIEGO	AC- Surface Treatment (RPMS)	TYPE I/II	01/2022	06/2022	3	7	Residential
52222	SS-031656	ACACIA GROVE WY	S 36TH ST	ACACIA ST	9	SOUTHEASTERN SAN DIEGO	AC- Surface Treatment (RPMS)	TYPE I/II	01/2022	06/2022	3	7	Residential
S2222	SS-031657	ACACIA ST	ACACIA CT	S 36TH ST	9	SOUTHEASTERN SAN DIEGO	AC- Surface Treatment (RPMS)	TYPE I/II	01/2022	06/2022	3	7	Residential
52222	SS-009080	DENBY ST	J ST	MARKET ST	9	SOUTHEASTERN SAN DIEGO	AC- Surface Treatment (RPMS)	TYPE I/II	01/2022	06/2022	3	7	Residential
S2222	SS-010738	F ST	BOUNDARY ST	39TH ST	9	SOUTHEASTERN SAN DIEGO	AC- Surface Treatment (RPMS)	TYPE I/II	01/2022	06/2022	3	7	Local
S2222	SS-010738	FST	MORRISON ST	42ND ST	9	SOUTHEASTERN SAN DIEGO	AC- Surface Treatment (RPMS)	TYPE I/II	01/2022	06/2022	3	7	Residential
52222	SS-010749	F ST	39TH ST	QUAIL ST	9	SOUTHEASTERN SAN DIEGO	AC- Surface Treatment (RPMS)	TYPE I/II	01/2022	06/2022	3	7	Local
S2222	SS-010740	F ST	41ST ST	MORRISON ST	9	SOUTHEASTERN SAN DIEGO	AC- Surface Treatment (RPMS)	TYPE I/II	01/2022	06/2022	3	7	Residential
S2222	SS-010742	F ST	42ND ST	TOYNE ST	9	SOUTHEASTERN SAN DIEGO	AC- Surface Treatment (RPMS)	TYPE I/II	01/2022	06/2022	3	7	Local
S2222	SS-010752	F ST	RAVEN ST	41ST ST	9	SOUTHEASTERN SAN DIEGO	AC- Surface Treatment (RPMS)	TYPE I/II	01/2022	06/2022	3	7	Local
S2222	SS-016640	LOCKRIDGE ST	WHITMORE ST	RAVEN ST	9	SOUTHEASTERN SAN DIEGO	AC- Surface Treatment (RPMS)	TYPE I/II	01/2022	06/2022	3	7	Local
S2222	SS-022464	QUAIL ST	MARKET ST	F ST	9	SOUTHEASTERN SAN DIEGO	AC- Surface Treatment (RPMS)	TYPE I/II	01/2022	06/2022	3	7	Residential
S2222	SS-022464 SS-022463	QUAIL ST	F ST	HILLTOP DR	9	SOUTHEASTERN SAN DIEGO	AC- Surface Treatment (RPMS)	TYPE I/II	01/2022	06/2022	3	7	Residential
S2222		RAVEN ST	LOCKRIDGE ST	MARKET ST	9	SOUTHEASTERN SAN DIEGO	AC- Surface Treatment (RPMS)	TYPE I/II	01/2022	06/2022	3	7	Local
	SS-022759	-			-	SOUTHEASTERN SAN DIEGO						/	
S2222 S2222	SS-029414 SS-029413	S 36TH ST S 36TH ST	BOSTON AV NEWTON AV	Z ST BOSTON AV	9		AC- Surface Treatment (RPMS)	TYPE I/II TYPE I/II	01/2022	06/2022 06/2022	3	7	Residential
S2222 S2222	SS-029413 SS-029408	S 36TH ST	Z ST	ACACIA ST	9	SOUTHEASTERN SAN DIEGO SOUTHEASTERN SAN DIEGO	AC- Surface Treatment (RPMS) AC- Surface Treatment (RPMS)	TYPE I/II	01/2022	06/2022	3	7	Residential Residential
-									01/2022		3		
S2222	SS-029461	S 39TH ST	OCEAN VIEW BL	TEAK ST	9	SOUTHEASTERN SAN DIEGO	AC- Surface Treatment (RPMS)	TYPE I/II	01/2022	06/2022	3	7	Residential
\$2222	SS-029453	S 39TH ST	TEAK ST	HEMLOCK ST NATIONAL AV	9	SOUTHEASTERN SAN DIEGO	AC- Surface Treatment (RPMS)	TYPE I/II	01/2022	06/2022	3	7	Residential
S2222	SS-029464	S 39TH ST	LOGAN AV		9	SOUTHEASTERN SAN DIEGO	AC- Surface Treatment (RPMS)	TYPE I/II	01/2022	06/2022	3	7	Residential
\$2222	SS-029463	S 39TH ST	FLORENCE ST	LOGAN AV	9	SOUTHEASTERN SAN DIEGO	AC- Surface Treatment (RPMS)	TYPE I/II	01/2022	06/2022	3	7	Residential
S2222	SS-029462	S 39TH ST	T ST	FLORENCE ST	9	SOUTHEASTERN SAN DIEGO	AC- Surface Treatment (RPMS)	TYPE I/II	01/2022	06/2022	3	/	Residential
S2222	SS-029454	S 39TH ST	HEMLOCK ST	T ST	9	SOUTHEASTERN SAN DIEGO	AC- Surface Treatment (RPMS)	TYPE I/II	01/2022	06/2022	3	7	Residential
S2222	SS-029460	S 39TH ST	FRANKLIN AV	OCEAN VIEW BL	9	SOUTHEASTERN SAN DIEGO	AC- Surface Treatment (RPMS)	TYPE I/II	01/2022	06/2022	3	7	Residential
S2222	SS-031659	SILKTREE TR	BEGIN	S 36TH ST	9	SOUTHEASTERN SAN DIEGO	AC- Surface Treatment (RPMS)	TYPE I/II	01/2022	06/2022	3	7	Residential
S2222	SS-026744	TOYNE ST	J ST	MARKET ST	9	SOUTHEASTERN SAN DIEGO	AC- Surface Treatment (RPMS)	TYPE I/II	01/2022	06/2022	3	7	Residential
S2222	SS-026743	TOYNE ST	MARKET ST	F ST	9	SOUTHEASTERN SAN DIEGO	AC- Surface Treatment (RPMS)	TYPE I/II	01/2022	06/2022	3	7	Residential
S2222	SS-028707	WHITMORE ST	LOCKRIDGE ST	MARKET ST	9	SOUTHEASTERN SAN DIEGO	AC- Surface Treatment (RPMS)	TYPE I/II	01/2022	06/2022	3	7	Local

APPENDIX B

FIRE HYDRANT METER PROGRAM

CITY OF SAN DIEGO CALIFORNIA	NUMBER	DEPARTMENT
DEPARTMENT INSTRUCTIONS	DI 55.27	Water Department
SUBJECT	PAGE 1 OF 10	EFFECTIVE DATE
FIRE HYDRANT METER PROGRAM (FORMERLY: CONSTRUCTION METER PROGRAM)		October 15, 2002
	SUPERSEDES	DATED
	DI 55.27	April 21, 2000

1. **PURPOSE**

1.1 To establish a Departmental policy and procedure for issuance, proper usage and charges for fire hydrant meters.

2. <u>AUTHORITY</u>

- 2.1 All authorities and references shall be current versions and revisions.
- 2.2 San Diego Municipal Code (NC) Chapter VI, Article 7, Sections 67.14 and 67.15
- 2.3 Code of Federal Regulations, Safe Drinking Water Act of 1986
- 2.4 California Code of Regulations, Titles 17 and 22
- 2.5 California State Penal Code, Section 498B.0
- 2.6 State of California Water Code, Section 110, 500-6, and 520-23
- 2.7 Water Department Director

Reference

- 2.8 State of California Guidance Manual for Cross Connection Programs
- 2.9 American Water Works Association Manual M-14, Recommended Practice for Backflow Prevention
- 2.10 American Water Works Association Standards for Water Meters
- 2.11 U.S.C. Foundation for Cross Connection Control and Hydraulic Research Manual

3. **DEFINITIONS**

3.1 **Fire Hydrant Meter:** A portable water meter which is connected to a fire hydrant for the purpose of temporary use. (These meters are sometimes referred to as Construction Meters.)

CITY OF SAN DIEGO CALIFORNIA DEPARTMENT INSTRUCTIONS	NUMBER DI 55.27	DEPARTMENT Water Department
SUBJECT		EFFECTIVE DATE
FIRE HYDRANT METER PROGRAM (FORMERLY: CONSTRUCTION METER PROGRAM)	PAGE 2OF 10	October 15, 2002
	SUPERSEDES	DATED
	DI 55.27	April 21, 2000

- 3.2 **Temporary Water Use:** Water provided to the customer for no longer than twelve (12) months.
- 3.3 **Backflow Preventor:** A Reduced Pressure Principal Assembly connected to the outlet side of a Fire Hydrant Meter.

4. **<u>POLICY</u>**

- 4.1 The Water Department shall collect a deposit from every customer requiring a fire hydrant meter and appurtenances prior to providing the meter and appurtenances (see Section 7.1 regarding the Fees and Deposit Schedule). The deposit is refundable upon the termination of use and return of equipment and appurtenances in good working condition.
- 4.2 Fire hydrant meters will have a 2 ¹/₂" swivel connection between the meter and fire hydrant. The meter shall not be connected to the 4" port on the hydrant. All Fire Hydrant Meters issued shall have a Reduced Pressure Principle Assembly (RP) as part of the installation. Spanner wrenches are the only tool allowed to turn on water at the fire hydrant.
- 4.3 The use of private hydrant meters on City hydrants is prohibited, with exceptions as noted below. All private fire hydrant meters are to be phased out of the City of San Diego. All customers who wish to continue to use their own fire hydrant meters must adhere to the following conditions:
 - a. Meters shall meet all City specifications and American Water Works Association (AWWA) standards.
 - b. Customers currently using private fire hydrant meters in the City of San Diego water system will be allowed to continue using the meter under the following conditions:
 - 1. The customer must submit a current certificate of accuracy and calibration results for private meters and private backflows annually to the City of San Diego, Water Department, Meter Shop.

CITY OF SAN DIEGO CALIFORNIA DEPARTMENT INSTRUCTIONS	NUMBER DI 55.27	DEPARTMENT Water Department
SUBJECT FIRE HYDRANT METER PROGRAM (FORMERLY: CONSTRUCTION METER PROGRAM)	PAGE 3OF 10	EFFECTIVE DATE October 15, 2002
	SUPERSEDES DI 55.27	DATED April 21, 2000

- 2. The meter must be properly identifiable with a clearly labeled serial number on the body of the fire hydrant meter. The serial number shall be plainly stamped on the register lid and the main casing. Serial numbers shall be visible from the top of the meter casing and the numbers shall be stamped on the top of the inlet casing flange.
- 3. All meters shall be locked to the fire hydrant by the Water Department, Meter Section (see Section 4.7).
- 4. All meters shall be read by the Water Department, Meter Section (see Section 4.7).
- 5. All meters shall be relocated by the Water Department, Meter Section (see Section 4.7).
- 6. These meters shall be tested on the anniversary of the original test date and proof of testing will be submitted to the Water Department, Meter Shop, on a yearly basis. If not tested, the meter will not be allowed for use in the City of San Diego.
- 7. All private fire hydrant meters shall have backflow devices attached when installed.
- 8. The customer must maintain and repair their own private meters and private backflows.
- 9. The customer must provide current test and calibration results to the Water Department, Meter Shop after any repairs.
- 10. When private meters are damaged beyond repair, these private meters will be replaced by City owned fire hydrant meters.

CITY OF SAN DIEGO CALIFORNIA	NUMBER	DEPARTMENT
DEPARTMENT INSTRUCTIONS	DI 55.27	Water Department
SUBJECT	PAGE 40F 10	EFFECTIVE DATE
FIRE HYDRANT METER PROGRAM (FORMERLY: CONSTRUCTION METER PROGRAM)		October 15, 2002
	SUPERSEDES	DATED
	DI 55.27	April 21, 2000

- 11. When a private meter malfunctions, the customer will be notified and the meter will be removed by the City and returned to the customer for repairs. Testing and calibration results shall be given to the City prior to any reinstallation.
- 12. The register shall be hermetically sealed straight reading and shall be readable from the inlet side. Registration shall be in hundred cubic feet.
- 13. The outlet shall have a 2 ½ "National Standards Tested (NST) fire hydrant male coupling.
- 14. Private fire hydrant meters shall not be transferable from one contracting company to another (i.e. if a company goes out of business or is bought out by another company).
- 4.4 All fire hydrant meters and appurtenances shall be installed, relocated and removed by the City of San Diego, Water Department. All City owned fire hydrant meters and appurtenances shall be maintained by the City of San Diego, Water Department, Meter Services.
- 4.5 If any fire hydrant meter is used in violation of this Department Instruction, the violation will be reported to the Code Compliance Section for investigation and appropriate action. Any customer using a fire hydrant meter in violation of the requirements set forth above is subject to fines or penalties pursuant to the Municipal Code, Section 67.15 and Section 67.37.

4.6 **Conditions and Processes for Issuance of a Fire Hydrant Meter**

Process for Issuance

- a. Fire hydrant meters shall only be used for the following purposes:
 - 1. Temporary irrigation purposes not to exceed one year.

CITY OF SAN DIEGO CALIFORNIA	NUMBER	DEPARTMENT
DEPARTMENT INSTRUCTIONS	DI 55.27	Water Department
SUBJECT		EFFECTIVE DATE
	PAGE 50F 10	
FIRE HYDRANT METER PROGRAM		October 15, 2002
(FORMERLY: CONSTRUCTION METER		
PROGRAM)		
	SUPERSEDES	DATED
	DI 55.27	April 21, 2000

- 2. Construction and maintenance related activities (see Tab 2).
- b. No customer inside or outside the boundaries of the City of San Diego Water Department shall resell any portion of the water delivered through a fire hydrant by the City of San Diego Water Department.
- c. The City of San Diego allows for the issuance of a temporary fire hydrant meter for a period not to exceed 12 months (365 days). An extension can only be granted in writing from the Water Department Director for up to 90 additional days. A written request for an extension by the consumer must be submitted at least 30 days prior to the 12 month period ending. No extension shall be granted to any customer with a delinquent account with the Water Department. No further extensions shall be granted.
- d. Any customer requesting the issuance of a fire hydrant meter shall file an application with the Meter Section. The customer must complete a "Fire Hydrant Meter Application" (Tab 1) which includes the name of the company, the party responsible for payment, Social Security number and/or California ID, requested location of the meter (a detailed map signifying an exact location), local contact person, local phone number, a contractor's license (or a business license), description of specific water use, duration of use at the site and full name and address of the person responsible for payment.
- e. At the time of the application the customer will pay their fees according to the schedule set forth in the Rate Book of Fees and Charges, located in the City Clerk's Office. All fees must be paid by check, money order or cashiers check, made payable to the City Treasurer. Cash will not be accepted.
- f. No fire hydrant meters shall be furnished or relocated for any customer with a delinquent account with the Water Department.
- g. After the fees have been paid and an account has been created, the

CITY OF SAN DIEGO CALIFORNIA DEPARTMENT INSTRUCTIONS	NUMBER DI 55.27	DEPARTMENT Water Department
SUBJECT		EFFECTIVE DATE
FIRE HYDRANT METER PROGRAM (FORMERLY: CONSTRUCTION METER PROGRAM)	PAGE 6OF 10	October 15, 2002
	SUPERSEDES	DATED
	DI 55.27	April 21, 2000

meter shall be installed within 48 hours (by the second business day). For an additional fee, at overtime rates, meters can be installed within 24 hours (within one business day).

4.7 **Relocation of Existing Fire Hydrant Meters**

- a. The customer shall call the Fire Hydrant Meter Hotline (herein referred to as "Hotline"), a minimum of 24 hours in advance, to request the relocation of a meter. A fee will be charged to the existing account, which must be current before a work order is generated for the meter's relocation.
- b. The customer will supply in writing the address where the meter is to be relocated (map page, cross street, etc). The customer must update the original Fire Hydrant Meter Application with any changes as it applies to the new location.
- c. Fire hydrant meters shall be read on a monthly basis. While fire hydrant meters and backflow devices are in service, commodity, base fee and damage charges, if applicable, will be billed to the customer on a monthly basis. If the account becomes delinquent, the meter will be removed.

4.8 **Disconnection of Fire Hydrant Meter**

- a. After ten (10) months a "Notice of Discontinuation of Service" (Tab 3) will be issued to the site and the address of record to notify the customer of the date of discontinuance of service. An extension can only be granted in writing from the Water Department Director for up to 90 additional days (as stated in Section 4.6C) and a copy of the extension shall be forwarded to the Meter Shop Supervisor. If an extension has not been approved, the meter will be removed after twelve (12) months of use.
- b. Upon completion of the project the customer will notify the Meter Services office via the Hotline to request the removal of the fire hydrant meter and appurtenances. A work order will be generated

CITY OF SAN DIEGO CALIFORNIA	NUMBER	DEPARTMENT
DEPARTMENT INSTRUCTIONS	DI 55.27	Water Department
SUBJECT		EFFECTIVE DATE
	PAGE 70F 10	
FIRE HYDRANT METER PROGRAM		October 15, 2002
(FORMERLY: CONSTRUCTION METER		
PROGRAM)		
	SUPERSEDES	DATED
	DI 55.27	April 21, 2000

for removal of the meter.

- c. Meter Section staff will remove the meter and backflow prevention assembly and return it to the Meter Shop. Once returned to the Meter Shop the meter and backflow will be tested for accuracy and functionality.
- d. Meter Section Staff will contact and notify Customer Services of the final read and any charges resulting from damages to the meter and backflow or its appurtenance. These charges will be added on the customer's final bill and will be sent to the address of record. Any customer who has an outstanding balance will not receive additional meters.
- e. Outstanding balances due may be deducted from deposits and any balances refunded to the customer. Any outstanding balances will be turned over to the City Treasurer for collection. Outstanding balances may also be transferred to any other existing accounts.

5. **EXCEPTIONS**

5.1 Any request for exceptions to this policy shall be presented, in writing, to the Customer Support Deputy Director, or his/her designee for consideration.

6. MOBILE METER

- 6.1 Mobile meters will be allowed on a case by case basis. All mobile meters will be protected by an approved backflow assembly and the minimum requirement will be a Reduced Pressure Principal Assembly. The two types of Mobile Meters are vehicle mounted and floating meters. Each style of meters has separate guidelines that shall be followed for the customer to retain service and are described below:
 - a) Vehicle Mounted Meters: Customer applies for and receives a City owned Fire Hydrant Meter from the Meter Shop. The customer mounts the meter on the vehicle and brings it to the Meter Shop for

CITY OF SAN DIEGO CALIFORNIA DEPARTMENT INSTRUCTIONS	NUMBER DI 55.27	DEPARTMENT Water Department
SUBJECT		EFFECTIVE DATE
FIRE HYDRANT METER PROGRAM (FORMERLY: CONSTRUCTION METER PROGRAM)	PAGE 80F 10	October 15, 2002
	SUPERSEDES	DATED
	DI 55.27	April 21, 2000

inspection. After installation is approved by the Meter Shop the vehicle and meter shall be brought to the Meter Shop on a monthly basis for meter reading and on a quarterly basis for testing of the backflow assembly. Meters mounted at the owner's expense shall have the one year contract expiration waived and shall have meter or backflow changed if either fails.

- b) Floating Meters: Floating Meters are meters that are not mounted to a vehicle. (Note: All floating meters shall have an approved backflow assembly attached.) The customer shall submit an application and a letter explaining the need for a floating meter to the Meter Shop. The Fire Hydrant Meter Administrator, after a thorough review of the needs of the customer, (i.e. number of jobsites per day, City contract work, lack of mounting area on work vehicle, etc.), may issue a floating meter. At the time of issue, it will be necessary for the customer to complete and sign the "Floating Fire Hydrant Meter Agreement" which states the following:
 - 1) The meter will be brought to the Meter Shop at 2797 Caminito Chollas, San Diego on the third week of each month for the monthly read by Meter Shop personnel.
 - 2) Every other month the meter will be read and the backflow will be tested. This date will be determined by the start date of the agreement.

If any of the conditions stated above are not met the Meter Shop has the right to cancel the contract for floating meter use and close the account associated with the meter. The Meter Shop will also exercise the right to refuse the issuance of another floating meter to the company in question.

Any Fire Hydrant Meter using reclaimed water shall not be allowed use again with any potable water supply. The customer shall incur the cost of replacing the meter and backflow device in this instance.

CITY OF SAN DIEGO CALIFORNIA	NUMBER	DEPARTMENT
DEPARTMENT INSTRUCTIONS	DI 55.27	Water Department
SUBJECT	PAGE 90F 10	EFFECTIVE DATE
FIRE HYDRANT METER PROGRAM (FORMERLY: CONSTRUCTION METER PROGRAM)		October 15, 2002
	SUPERSEDES	DATED
	DI 55.27	April 21, 2000

7. <u>FEE AND DEPOSIT SCHEDULES</u>

7.1 **Fees and Deposit Schedules:** The fees and deposits, as listed in the Rate Book of Fees and Charges, on file with the Office of the City Clerk, are based on actual reimbursement of costs of services performed, equipment and materials. Theses deposits and fees will be amended, as needed, based on actual costs. Deposits, will be refunded at the end of the use of the fire hydrant meter, upon return of equipment in good working condition and all outstanding balances on account are paid. Deposits can also be used to cover outstanding balances.

All fees for equipment, installation, testing, relocation and other costs related to this program are subject to change without prior notification. The Mayor and Council will be notified of any future changes.

8. UNAUTHORIZED USE OF WATER FROM A HYDRANT

- 8.1 Use of water from any fire hydrant without a properly issued and installed fire hydrant meter is theft of City property. Customers who use water for unauthorized purposes or without a City of San Diego issued meter will be prosecuted.
- 8.2 If any unauthorized connection, disconnection or relocation of a fire hydrant meter, or other connection device is made by anyone other than authorized Water Department personnel, the person making the connection will be prosecuted for a violation of San Diego Municipal Code, Section 67.15. In the case of a second offense, the customer's fire hydrant meter shall be confiscated and/or the deposit will be forfeited.
- 8.3 Unauthorized water use shall be billed to the responsible party. Water use charges shall be based on meter readings, or estimates when meter readings are not available.
- 8.4 In case of unauthorized water use, the customer shall be billed for all applicable charges as if proper authorization for the water use had been obtained, including but not limited to bi-monthly service charges, installation charges and removal charges.

CITY OF SAN DIEGO CALIFORNIA	NUMBER	DEPARTMENT
DEPARTMENT INSTRUCTIONS	DI 55.27	Water Department
SUBJECT		EFFECTIVE DATE
	PAGE 10 OF 10	
FIRE HYDRANT METER PROGRAM		October 15, 2002
(FORMERLY: CONSTRUCTION METER		
PROGRAM)		
	SUPERSEDES	DATED
	DI 55.27	April 21, 2000

8.5 If damage occurs to Water Department property (i.e. fire hydrant meter, backflow, various appurtenances), the cost of repairs or replacements will be charged to the customer of record (applicant).

Water Department Director

- Tabs:1.Fire Hydrant Meter Application
 - 2. Construction & Maintenance Related Activities With No Return To Sewer
 - 3. Notice of Discontinuation of Service

APPENDIX

Administering Division:	Customer Support Division
Subject Index:	Construction Meters Fire Hydrant Fire Hydrant Meter Program Meters, Floating or Vehicle Mounted Mobile Meter Program, Fire Hydrant Meter
Distribution:	DI Manual Holders

	Application fo	or Fire	HIBIT A)			
Div of San Diego PUBLIC UTILITIES	Hydrant Mete	er		(For Offic	ce Use Only)	
Water & Wastewater	ing an and meet		NS RE		FAC#	
	METER SHOP	(619) 527-7449	DATE		BY	
Meter Information		(013) 027 7 443	Application E	Date	Requested Inst	all Date:
Fire Hydrant Location: (Attach D	etailed Map//Thomas Bros. N	Aap Location or Const	ruction drawing Zip:	g.)	<u>T.B.</u>	<u>G.B.</u> (CITY USE
Specific Use of Water:					<u> </u>	
Any Return to Sewer or Storm D	rain, If so , explain:			· · · · · · · · · · · · · · · · · · ·		
Estimated Duration of Meter Us	e:				Check Box if Re	claimed Water
Company Information						an a
Company Name:						ette affantette personalette anna de la constante personalette
Mailing Address:						r.
City:	State	: Z	ip:	Phor	ne: ()	
*Business license#	· · · · · · · · · · · · · · · · · · ·	*Cont	ractor licer	nse#		
A Copy of the Contractor	's license OR Business	License is requi	red at the ti	me of mete	r issuance.	
Name and Title of Bill (PERSON IN ACCOUNTS PAYABLE)	ling Agent:			Phor	ne: ()	
Site Contact Name ar	nd Title:			Phor	ne: ()	
Responsible Party Na	me:			Title	:	
Cal ID#				Phor	ne: ()	
Signature:	· · · · ·	Da	ate:			
Guarantees Payment of all Charges R	esulting from the use of this Met	er. Insures that employe	ees of this Organiz	zation understanc	the proper use of	Fire Hydrant Meter
		÷ 43				
Fire Hydrant Mete	r Removal Requi		Request	ed Removal D	Date:	
Provide Current Meter Location i	f Different from Above:					
Signature:			Title:		Date	:
Phone: ()		Pager:	()			50
City Meter	Private Meter					an Malana da ingi ng pangangang ng pangang ng
Contract Acct #:		Deposit Amount:	\$ 936.0	00 Fees Am	nount: \$62	.00
		Mater Size:)5	D.d to		67

Meter Serial #	Meter Size: 05	Meter Make and Style: 0
		Backflow
Backflow #	Backflow Size:	Make and Style:
Name:	Signature:	Date:

WATER USES WITHOUT ANTICIPATED CHARGES FOR RETURN TO SEWER

Auto Detailing Backfilling Combination Cleaners (Vactors) Compaction Concrete Cutters Construction Trailers **Cross Connection Testing** Dust Control Flushing Water Mains Hydro Blasting Hydro Seeing Irrigation (for establishing irrigation only; not continuing irrigation) Mixing Concrete Mobile Car Washing Special Events Street Sweeping Water Tanks Water Trucks Window Washing

Note:

1. If there is any return to sewer or storm drain, then sewer and/or storm drain fees will be charges.

Date

Name of Responsible Party Company Name and Address Account Number:

Subject: Discontinuation of Fire Hydrant Meter Service

Dear Water Department Customer:

The authorization for use of Fire Hydrant Meter #_____, located at *(Meter Location Address)* ends in 60 days and will be removed on or after *(Date Authorization Expires)*. Extension requests for an additional 90 days must be submitted in writing for consideration 30 days prior to the discontinuation date. If you require an extension, please contact the Water Department, or mail your request for an extension to:

City of San Diego Water Department Attention: Meter Services 2797 Caminito Chollas San Diego, CA 92105-5097

Should you have any questions regarding this matter, please call the Fire Hydrant Hotline at (619)_____-

Sincerely,

.

Water Department

APPENDIX C

MATERIALS TYPICALLY ACCEPTED BY CERTIFICATE OF COMPLIANCE

MATERIALS TYPICALLY ACCEPTED BY CERTIFICATE OF COMPLIANCE

- 1. Soil amendment
- 2. Fiber mulch
- 3. PVC or PE pipe up to 16 inch diameter
- 4. Stabilizing emulsion
- 5. Lime
- 6. Preformed elastomeric joint seal
- 7. Plain and fabric reinforced elastomeric bearing pads
- 8. Steel reinforced elastomeric bearing pads
- 9. Waterstops (Special Condition)
- 10. Epoxy coated bar reinforcement
- 11. Plain and reinforcing steel
- 12. Structural steel
- 13. Structural timber and lumber
- 14. Treated timber and lumber
- 15. Lumber and timber
- 16. Aluminum pipe and aluminum pipe arch
- 17. Corrugated steel pipe and corrugated steel pipe arch
- 18. Structural metal plate pipe arches and pipe arches
- 19. Perforated steel pipe
- 20. Aluminum underdrain pipe
- 21. Aluminum or steel entrance tapers, pipe downdrains, reducers, coupling bands and slip joints
- 22. Metal target plates
- 23. Paint (traffic striping)
- 24. Conductors
- 25. Painting of electrical equipment
- 26. Electrical components
- 27. Engineering fabric
- 28. Portland Cement
- 29. PCC admixtures
- 30. Minor concrete, asphalt
- 31. Asphalt (oil)
- 32. Liquid asphalt emulsion
- 33. Ероху

APPENDIX D

SAMPLE CITY INVOICE WITH CASH FLOW FORECAST

City of San Diego, CM&FS Div., 9753 Chesapeake Drive, SD CA 92123

Project Name:

Work Order No or Job Order No.

City Purchase Order No.

Resident Engineer (RE):

RE Phone#: Fax#:





Item #	Item Description		Contract	t Authoriza	ation		Previo	ious Totals To Date This Estimate Totals t							te
ntonn "		Unit	Price	Qty		ktension	%/QTY			%7QTY	Amo		% / QTY		mount
1					\$	-		\$			\$	-	0.00	\$	-
2					\$	-		\$			\$	-	0.00%	\$	-
3					\$	-		\$	-		\$	-	0.00%	\$	-
4					\$	-		\$	-		\$	-	0.00%	\$	-
5					\$	-		\$	-		\$	-	0.00%	\$	-
6					\$	-		\$	-		\$	-	0.00%	\$	-
7					\$	-		\$	-		\$	-	0.00%	\$	-
8					\$	-		\$	-		\$	-	0.00%	\$	-
5					\$	-		\$	-		\$	-	0.00%	\$	-
6					\$			\$	-		\$	-	0.00%	\$	-
7					\$	-		\$	-		\$	-	0.00%	\$	-
8					\$			\$	-		\$	-	0.00%	\$	-
9					\$	-		\$	-		\$	-	0.00%	\$	-
10					\$			\$	-		\$	-	0.00%	\$	-
11					\$			\$	-		\$	-	0.00%	\$	-
12					\$			\$ \$	-		\$	-	0.00%	\$	-
13								\$ \$	-		\$ \$	-	0.00%	\$	-
14 15					\$	-		ֆ \$	-		<u></u> \$	-	0.00%	\$ \$	-
15					\$	-		۰ \$	-		<u>ه</u> \$	-	0.00%	۰ \$	-
17	Field Orders				\$	-		\$	-		\$	-	0.00%	э \$	
17					\$	-		\$			\$		0.00%	\$	
	CHANGE ORDER No.				\$	-		\$	-		\$	_	0.00%	\$	-
					\$	-		\$	-		\$	-	0.00%	\$	-
	Total Authorized Amou	nt (including a	oproved Char	nge Order)		-		\$	- 1		\$	-	Total Billed		-
	SUMMARY	it (including d		go oraory	Ŧ			Ŧ	U	L	+]	Ŧ	
	A. Original Contract Amount	\$	-	Ic	ertify that	at the materia	ls	1	Retention a	and/or E	scrow Pa	yment S	chedule		
	B. Approved Change Order #00 Thru #00	8	-	have been received by me in Total Retention Required as of this billing (Item E))		\$0.00					
	C. Total Authorized Amount (A+B)	\$	<u> </u>	the quality and quantity specified			Previous Retention Withheld in PO or in Escrow							\$0.00	
	D. Total Billed to Date	Ś	-				Add'I Amt to Withhold in PO/Transfer in Escrow:							\$0.00	
	E. Less Total Retention (5% of D)	\$	-	Resident Engineer Amt to Release to Contractor from PO/Escrow:											
	F. Less Total Previous Payments	\$	-												
	G. Payment Due Less Retention		\$0.00		Construc	tion Engineer									
	H. Remaining Authorized Amount		\$0.00		Construction Engineer Contractor Signature and Date:										

NOTE: CONTRACTOR TO CALCULATE TO THE 2ND DECIMAL PLACE.

Construction Cash Flow Forecast

"Sewer and Water Group Job 965 (W)"

WBS #:	B18108
Date Submitted:	10/10/2018
NTP Date:	3/23/2018
Final Statement of WD Date:	5/23/2020
Contract #:	K-XX-XXXX-XXX-X
Contract Amount:	\$5,617,000

Year	January	February	March	April	May	June	July	August	September	October	November	December
2018				15,000	25,000	52,000	52,000	100,000	10,000	100,000	100,000	100,000
2019	10,000	10,000	85,000	58,000	100,000	100,000	100,000	100,000	100,000	100,000	1,000,000	1,000,000
2020	100,000	100,000	100,000	1,000,000	1,000,000							
2021												
2022												
2023												
2024												
2025												

APPENDIX E

SAMPLE CONTRACTOR'S DAILY QUALITY CONTROL INSPECTION REPORT

City of San Diego Rubber Polymer Modified Slurry Contractor's Daily Quality Control Inspection Report

Project Title:	Date:
Ambient Temperature (Start of Work):	Time:
Environmental Considerations:	
Locations (Address Range/Cross Streets):	
1	
2	
3	
Approved Mix Design:	
Material Suppliers:	
RPMS Type(s):	
Slurry Machine #'s:	
Estimated Cure Time (Break) of Slurry:	
Pre-Mix (Per 100 Counts)	
Gate Setting/Emulsion %:	
Aggregate Weight:	
Cement % (by weight of aggregate):	
Crumb Rubber % (by volume of cement):	
Machine Inspection	
Leaks:	
Sprayers:	
Emulsion Filter:	
Carbon Black:	
Spreader Box Inspection	
Cleanliness:	
Augers:	
Rubbers:	
Fabric:	
Runners:	


City of San Diego Rubber Polymer Modified Slurry Contractor's Daily Quality Control Inspection Report

e on Site:
Date Signed:

Appendix E

City of San Diego Asphalt Concrete Overlay Contractor's Daily Quality Control Inspection Report

Project Title:		Date:		
Locations:	1			
	2			
	3			
Asphalt Mix Specificat	ion: Attached Supplier:			
Dig out Locations:	1			
	2			
	3			
Tack Coat Application				
Tack Coat Application Rate @ Locations:				
	2			
	2 3			
Asphalt Temperature at Placement @ Locations:				
	1			
	2			
	3			
Asphalt Depth @Locations:				
	1,			
	2			
	3			
Compaction Test Pes	ult @l.ocations:			
Compaction Test Result @Locations:				
	1			



Location and nature of defects:

	1		
	2		
	3		
Remedial and	Corrective Actions taken or proposed	for Engineer's approval:	
	1		
	2		
	3		
Date's City Lab	oratory representative was present:		
	1		
	2		
	3		
Verified the fol	llowing:	Initials:	
1. Proper	Storage of Materials & Equipment		
2. Proper	Operation of Equipment	_	
3. Adhere	ence to Plans and Specs	_	
4. Review	of QC Tests	_	
5. Safety	Inspection		
Deviations from	m QCP (see attached)		
Quality Contro	l Plan Administrator's Signature:	Date Signed:	

APPENDIX F

SAMPLE OF PUBLIC NOTICE (SB1) FUNDED



PROJECT TITLE

Street Resurfacing

As part of the Capital Improvements Program (CIP) project, funded in part by State Gas Tax revenue (SB1), in your community, street resurfacing has been scheduled for the following date and locations:

Thursday, Aug. 31 at 7 p.m. to Friday, Sept. 1 at 5 a.m.

The work will take place:

- Sassafras Street/India Street
- Sassafras Street/Kettner Boulevard

How your neighborhood may be impacted:

- No parking signs will be posted at least 72 hours before work begins. Vehicles in violation of signs **will be towed.**
- Temporary road closures, traffic rerouting, parking and access restrictions will be in effect during the work hours.
- Access to driveways will not be available when resurfacing is taking place at your driveway. Please allot extra time for ingress/egress from driveways and direct all questions about driveway access to the foreman on site.
- Trash service schedule will not be impacted. Please place trash cans in normal pickup area.

City of San Diego contractor contact information:





PROJECT TITLE

Street Resurfacing

As part of the Capital Improvements Program (CIP) project, funded in part by State Gas Tax revenue (SB1), in your community, street resurfacing has been scheduled for the following date and locations:

Thursday, Aug. 31 at 7 p.m. to Friday, Sept. 1 at 5 a.m.

The work will take place:

- Sassafras Street/India Street
- Sassafras Street/Kettner Boulevard

How your neighborhood may be impacted:

- No parking signs will be posted at least 72 hours before work begins. Vehicles in violation of signs **will be towed.**
- Temporary road closures, traffic rerouting, parking and access restrictions will be in effect during the work hours.
- Access to driveways will not be available when resurfacing is taking place at your driveway. Please allot extra time for ingress/egress from driveways and direct all questions about driveway access to the foreman on site.
- Trash service schedule will not be impacted. Please place trash cans in normal pickup area.

City of San Diego contractor contact information:

To contact the City of San Diego: SD Public Works 619-533-4207 | engineering@sandiego.gov | sandiego.gov/CIP

 $\ensuremath{\mathfrak{G}}$ This information is available in alternative formats upon request.

APPENDIX G

LIST OF PROPOSED WORK

Work Order Number	Segment ID	Street Name	Cross Street 1	Cross Street 2	CD	TB Map Page	Trash Day	Community Planning Area	Functional Classification	Survey Length (LF)	Survey Width (LF)	Survey Area (SF)	Crack Seal (LBS)	Base Mill / Pave Repair (TONS)	Hump Removal (LF)	Inlet Markings (EA)	Inlet Protection (EA)	Traffic Loops (EA)	Traffic Loops Location	ADT	Comments
S2222	SS-000082	03RD AV	KALMIA ST	LAUREL ST	3	1289-A1	Wednesday	UPTOWN	Residential	354	52	18408	110.45	37.38						2500	TYPE I/II. STRIPING MODIFICATIONS.
S2222	SS-000083	03RD AV	JUNIPER ST	KALMIA ST	3	1289-A1	Wednesday	UPTOWN	Residential	386	52	20072	120.43	32.1						2500	TYPE I/II. STRIPING MODIFICATIONS.
S2222	SS-000084	03RD AV	IVY ST	JUNIPER ST	3	1289-A1	Wednesday	UPTOWN	Residential	383	50	19150	114.90	41.18						2500	TYPE I/II. STRIPING MODIFICATIONS.
S2222	SS-000085	03RD AV	HAWTHORN ST	IVY ST	3	1289-A1	Wednesday	UPTOWN	Residential	382	51	19482	116.89	32.33						2500	TYPE I/II. STRIPING MODIFICATIONS.
S2222	SS-000086	03RD AV	GRAPE ST	HAWTHORN ST	3	1289-A1	Wednesday	UPTOWN	Residential	357	51	18207	109.24	26.89						2500	TYPE I/II. STRIPING MODIFICATIONS.
S2222	SS-000087	03RD AV	FIR ST	GRAPE ST	3	1289-A2	Wednesday	UPTOWN	Residential	331	47	15557	93.34	14.52			1			2500	TYPE I/II. STRIPING MODIFICATIONS.
S2222	SS-000088	03RD AV	ELM ST	FIR ST	3	1289-A2	Wednesday	UPTOWN	Collector	331	50	16550	99.30	67.32			1			2500	TYPE I/II. STRIPING MODIFICATIONS.
S2222	SS-000548	27TH (SB) ST	ELM AV	CAULFIELD DR	8	1330-C7	Thursday	OTAY MESA-NESTOR	Residential	480	33	15840	95.04	11.88						2500	TYPE I ONLY. RAISE 1 SURVEY MONUMENT. RECONSTRUCT 1 SURVEY MONUMENT.
S2222	SS-000549	27TH (SB) ST	CAULFIELD DR	FLAX CT	8	1350-C1	Thursday	OTAY MESA-NESTOR	Residential	613	37	22681	136.09	2.51						2500	TYPE I ONLY.
S2222	SS-000708	31ST ST	ELM ST	GRAPE ST	3	1289-E1	Thursday	GREATER GOLDEN HILL	Residential	717	25	17925	107.55	10.77						2500	TYPE I/II.
S2222	SS-000755	32ND ST	ELM ST	GRAPE ST	3	1289-E1	Thursday	GREATER GOLDEN HILL	Residential	748	30	22440	134.64	42.11						2500	TYPE I/II.
\$2222	SS-000769	32ND ST	GRAPE ST	HAWTHORN ST	3	1289-E1	Thursday	GREATER GOLDEN HILL	Residential	326	27	8802	52.81	16.26						2500	TYPE I/II.
\$2222	SS-000810	33RD ST	DATE ST	END	3	1289-F2	Thursday	GREATER GOLDEN HILL	Residential	236	39	9204	55.22	6.55		1	1			2500	TYPE I/II. RAISE 2 WATER VALVES.
\$2222	SS-000811	33RD ST	CEDAR ST	DATE ST	3	1289-F2	Thursday	GREATER GOLDEN HILL	Residential	340	40	13600	81.60							2500	TYPE I/II.
\$2222	SS-000812	33RD ST	BEECH ST	CEDAR ST	3	1289-F2	Thursday	GREATER GOLDEN HILL	Residential	353	40	14120	84.72	2.77						2500	TYPE I/II.
\$2222	SS-000813	33RD ST	ASH ST	BEECH ST	3	1289-F2	Thursday	GREATER GOLDEN HILL	Residential	386	40	15440	92.64	10.24						2500	TYPE I/II.
S2222	SS-000814	33RD ST	A ST	ASH ST	3	1289-F2	Thursday	GREATER GOLDEN HILL	Residential	403	39	15717	94.30	6.44						2500	TYPE I/II.
\$2222	SS-000823	33RD ST	MADISON AV	ADAMS AV	3	1269-F3	Friday	NORMAL HEIGHTS	Residential	840	33	27720	166.32	13.07		1	1			2500	TYPE I/II.
52222	SS-000854	34TH ST	MADISON AV	ADAMS AV	3	1269-F3	Friday	NORMAL HEIGHTS	Residential	844	33	27852	167.11	32.52		-	-			2500	TYPE I/II.
52222	SS-000920	38TH ST	MONROE AV	MADISON AV	2	1269-G4	Friday	NORMAL HEIGHTS	Residential	310	36	11160	66.96	5.17						2500	TYPE I/II.
S2222	SS-000920	38TH ST	BEECH ST	CEDAR ST	9	1289-62	Thursday	CITY HEIGHTS	Residential	396	30	14652	87.91	27.77		1	1			2500	TYPE I/II.
52222	SS-000931	38TH ST	ASH ST	BEECH ST	,	1289-G2	muisuay	CITY HEIGHTS	Local	422	47	19834	119.00	0.63		2	2			2500	TYPE I/II.
52222	SS-000932	39TH ST	CIRCLE DR	END	2	1269-63	Friday	NORMAL HEIGHTS	Residential	366	30	10980	65.88	0.63		1	1			2500	TYPE I/II.
S2222	SS-000937	39TH ST	BELMONT AV	CIRCLE DR	3	1269-G3 1269-G3	Friday	NORMAL HEIGHTS	Residential	242	30	7260	43.56	0.63		1	1			2500	TYPE I/II.
			-		-																,
S2222	SS-000939	39TH ST	CIRCLE DR	BELMONT AV	3	1269-G3	Friday	NORMAL HEIGHTS	Residential	195	30	5850	35.10	3.91						2500	TYPE I/II.
S2222	SS-000940	39TH ST	MERIVALE AV	CIRCLE DR	3	1269-G3	Friday	NORMAL HEIGHTS	Residential	130	30	3900	23.40							2500	TYPE I/II.
S2222	SS-000941	39TH ST	ADAMS AV	MERIVALE AV	3	1269-G3	Friday	NORMAL HEIGHTS	Residential	308	26	8008	48.05							2500	TYPE I/II. TYPE I/II. RESTORE DIAGONAL PARKING. RAISE 2
S2222	SS-000947	39TH ST	UNIVERSITY AV	POLK AV	9	1269-G5	Friday	CITY HEIGHTS	Collector	442	56	24752	148.51	13.99		2	2			2500	MANHOLES. RAISE 4 WATER VALVES.
S2222	SS-000970	40TH ST	MONROE AV	MADISON AV	3	1269-G4	Friday	NORMAL HEIGHTS	Collector	694	37	25678	154.07							2500	TYPE I/II.
S2222	SS-001055	44TH ST	DWIGHT ST	LANDIS ST	9	1269-H6	Friday	CITY HEIGHTS	Residential	630	36	22680	136.08	55.18						2500	TYPE I/II.
S2222	SS-001076	45TH ST	DWIGHT ST	LANDIS ST	9	1269-J6	Friday	CITY HEIGHTS	Residential	627	42	26334	158.00	0.53						2500	TYPE I/II.
S2222	SS-001077	45TH ST	MYRTLE AV	DWIGHT ST	9	1269-J6	Friday	CITY HEIGHTS	Residential	633	33	20889	125.33	4.22		1				2500	TYPE I/II.
S2222	SS-001078	45TH ST	THORN ST	MYRTLE AV	9	1269-J6	Friday	CITY HEIGHTS	Residential	635	33	20955	125.73	12.72						2500	TYPE I/II.
S2222	SS-001449	63RD ST	BROCKBANK PL	TIPTON ST	9	1270-D2	Friday	COLLEGE AREA	Residential	94	34	3196	19.18	38.28						2500	TYPE I/II.
S2222	SS-001951	ALABAMA ST	WIGHTMAN ST	UNIVERSITY AV	3	1269-C5	Thursday	GREATER NORTH PARK	Residential	325	39	12675	76.05	3.15 28.83						2500	TYPE I/II. STRIPING MODIFICATIONS.
S2222	SS-001952	ALABAMA ST	ROBINSON AV	WIGHTMAN ST	3	1269-C6	Thursday	GREATER NORTH PARK	Residential	372	40	14880	89.28	2.52 8.71						2500	TYPE I/II. SPEED BUMP @ 3760. STRIPING MODIFICATIONS.
S2222	SS-001953	ALABAMA ST	LANDIS ST	ROBINSON AV	3	1269-C6	Thursday	GREATER NORTH PARK	Residential	311	40	12440	74.64	20.06			2			2500	TYPE I/II. STRIPING MODIFICATIONS.
S2222	SS-001954	ALABAMA ST	CYPRESS AV	LANDIS ST	3	1269-C6	Thursday	GREATER NORTH PARK	Residential	451	40	18040	108.24	11.4			1			2500	TYPE I/II. STRIPING MODIFICATIONS.
S2222	SS-001955	ALABAMA ST	DWIGHT ST	CYPRESS AV	3	1269-C6	Thursday	GREATER NORTH PARK	Residential	212	40	8480	50.88	1.06			2			2500	TYPE I/II. RAISE 1 MANHOLE. STRIPING MODIFICATIONS.
S2222	SS-001956	ALABAMA ST	MYRTLE AV	DWIGHT ST	3	1269-C6	Thursday	GREATER NORTH PARK	Residential	550	40	22000	132.00	6.02		2	2			2500	TYPE I/II. RAISE 1 WATER VALVE. SPEED BUMP @ 3606, 3548, 3524, & 3502. STRIPING MODIFICATIONS.
S2222	SS-001957	ALABAMA ST	UPAS ST	MYRTLE AV	3	1269-C6	Thursday	GREATER NORTH PARK	Residential	389	40	15560	93.36	24.08						2500	TYPE I/II. STRIPING MODIFICATIONS.
\$2222	SS-001958	ALABAMA ST	UPAS ST	UPAS ST	3	1269-C6	Thursday	BALBOA PARK	Residential	47	40	1880	11.28	0.63						2500	TYPE I/II. STRIPING MODIFICATIONS.
S2222	SS-002673	AREY DR	DARWIN PL	PICCARD AV	8	1330-F7	Thursday	OTAY MESA-NESTOR	Residential	244	37	9028	54.17	9.45						2500	TYPE I/II.
\$2222	SS-002674	AREY DR	NORSTAD ST	DARWIN PL	8	1330-F7	Thursday	OTAY MESA-NESTOR	Residential	943	38	35834	215.00	62.52						2500	TYPE I/II. RAISE 2 WATER VALVES. NEAR SCHOOL.
S2222	SS-002675	AREY DR	PICCARD AV	TWINING AV	8	1330-F7	Thursday	OTAY MESA-NESTOR	Residential	1440	37	53280	319.68							2500	TYPE I/II.
S2222	SS-002677	AREY DR	TWINING AV	END	8	1330-F7	Thursday	OTAY MESA-NESTOR	Residential	364	32	11648	69.89	3.85						2500	TYPE I/II.

Work Order Number	Segment ID	Street Name	Cross Street 1	Cross Street 2	CD	TB Map Page	Trash Day	Community Planning Area	Functional Classification	Survey Length (LF)	Survey Width (LF)	Survey Area (SF)	Crack Seal (LBS)	Base Mill / Pave Repair (TONS)	Hump Removal (LF)	Inlet Markings (EA)	Inlet Protection (EA)	Traffic Loops (EA)	Traffic Loops Location	ADT	Comments
\$2222	SS-002710	ARISTOTLE DR	OMEGA DR	END	4	1310-F1	Thursday	SKYLINE-PARADISE HILLS	Residential	231	34	7854	47.12	37.16	(=)	(=-)	(=)	()		2500	TYPE I/II.
S2222	SS-002887	ASH ST	BEGIN	BRIDGEVIEW DR	9	1289-F2	Thursday	CITY HEIGHTS	Local	127	26	3302	19.81	5.7	40	1	1			2500	TYPE I/II.
S2222	SS-002888	ASH ST	BRIDGEVIEW DR	CACTUSRIDGE ST	9	1289-G2	Thursday	CITY HEIGHTS	Local	271	36	9756	58.54	6.42						2500	TYPE I/II.
S2222	SS-002889	ASH ST	CACTUSRIDGE ST	38TH ST	9	1289-G2		CITY HEIGHTS	Residential	1115	38	42370	254.22	135.08		3	3			2500	TYPE I/II.
S2222	SS-003486	BANCROFT ST	ELM ST	GRAPE ST	3	1289-F1	Thursday	GREATER GOLDEN HILL	Residential	770	25	19250	115.50	9.29						2500	TYPE I/II.
S2222	SS-003487	BANCROFT ST	DATE ST	ELM ST	3	1289-F2	Thursday	GREATER GOLDEN HILL	Residential	366	40	14640	87.84	18.48		3	3			2500	TYPE I/II.
S2222	SS-003488	BANCROFT ST	CEDAR ST	DATE ST	3	1289-F2	Thursday	GREATER GOLDEN HILL	Residential	358	40	14320	85.92	0.84						2500	TYPE I/II.
S2222	SS-003560	BARBOUR DR	GARLAND DR	MADDEN AV	8	1330-C7	Thursday	OTAY MESA-NESTOR	Local	537	33	17721	106.33	6.34						2500	TYPE I ONLY. RAISE 1 WATER VALVE.
S2222	SS-003641	BATEMAN AV	PICCARD AV	PETERLYNN DR	8	1350-F1	Thursday	OTAY MESA-NESTOR	Residential	1125	33	37125	222.75	0.79						2500	TYPE I/II. RECONSTRUCT 1 SURVEY MONUMENT.
S2222	SS-003886	BEEJAY DR	PALM (SB) AV	SANTA CHRISTINA CT	8	1330-B7	Thursday	OTAY MESA-NESTOR	Residential	247	33	8151	48.91							2500	TYPE I ONLY. RAISE 1 WATER VALVE.
S2222	SS-003887	BEEJAY DR	SANTA CHRISTINA CT	END	8	1330-B7	Thursday	OTAY MESA-NESTOR	Residential	455	37	16835	101.01			2	2			2500	TYPE I ONLY.
S2222	SS-003952	BELMONT AV	EAST MTN VIEW DR	39TH ST	3	1269-G3	Friday	NORMAL HEIGHTS	Residential	560	28	15680	94.08	4.44						2500	TYPE I/II.
S2222	SS-004191	BEYER BL	PRECISION PARK LN	DEL SUR BL	8	1350-E2	Thursday	SAN YSIDRO	Major	1528	58	88624	531.74	49.08		2	2	4	Loops EB @ Del Sur Bl	17000	TYPE II/III.
S2222	SS-004192	BEYER BL	DEL SUR BL	SMYTHE AV	8	1350-F3	Thursday	SAN YSIDRO	Major	2400	56	134400	806.40	64.13	55	4	4	6	4 loops WB @ Del Sur Bl + 2 Adv Loops @ Smyth Ave	8760	TYPE II/III. RAISE 2 MANHOLES. RAISE 2 WATER VALVES. RECONSTRUCT 1 SURVEY MONUMENT.
S2222	SS-004496	BOCA DEL TULE	TEQUILA WY	VIA ENCANTADORAS	8	1350-E2	Thursday	SAN YSIDRO	Residential	238	33	7854	47.12							2500	TYPE I/II.
S2222	SS-004873	BRIDGEVIEW DR	WHITE SAGE LN	END	9	1289-G2	Thursday	CITY HEIGHTS	Residential	228	26	5928	35.57	4.2						2500	TYPE I/II.
S2222	SS-004874	BRIDGEVIEW DR	ASH ST	WHITE SAGE LN	9	1289-G2	Thursday	CITY HEIGHTS	Local	1166	30	34980	209.88	55.36	30					2500	TYPE I/II. RECONSTRUCT 1 SURVEY MONUMENT.
S2222	SS-004972	BROCKBANK PL	FALLS WY	END	9	1270-C1	Friday	COLLEGE AREA	Residential	1096	30	32880	197.28	2.64		1	1			2500	TYPE I/II.
S2222	SS-004973	BROCKBANK PL	63RD ST	FALLS WY	9	1270-C2	Friday	COLLEGE AREA	Residential	1109	33	36597	219.58	38.07						2500	TYPE I/II. RAISE 1 MANHOLE.
S2222	SS-004983	BRONTE PL	SIENA ST	OLD OAK DR	4	1290-G4	Thursday	SKYLINE-PARADISE HILLS	Residential	214	33	7062	42.37							2500	TYPE I ONLY.
S2222	SS-005011	BROOKHAVEN RD	CAREYBROOK LN	DEEP DELL RD	4	1290-H5	Thursday	SKYLINE-PARADISE HILLS	Collector	426	37	15762	94.57	3.38		1	1			16000	TYPE I/II.
S2222	SS-005012	BROOKHAVEN RD	HIGHTREE LN	GATEWOOD LN	4	1290-G5	Thursday	SKYLINE-PARADISE HILLS	Residential	255	37	9435	56.61	13.15						16000	TYPE I/II.
S2222	SS-005013	BROOKHAVEN RD	GATEWOOD LN	WOODRIDGE WY	4	1290-G5	Thursday	SKYLINE-PARADISE HILLS	Residential	255	37	9435	56.61	4.28						16000	TYPE I/II.
S2222	SS-005014	BROOKHAVEN RD	WOODRIDGE WY	CAREYBROOK LN	4	1290-G5	Thursday	SKYLINE-PARADISE HILLS	Residential	692	37	25604	153.62	11.85						16000	TYPE I/II.
S2222	SS-005015	BROOKHAVEN RD	BRIARWOOD RD	HIGHTREE LN	4	1290-G5	Thursday	SKYLINE-PARADISE HILLS	Residential	809	37	29933	179.60	22.18						2500	TYPE I/II.
S2222	SS-005185	BURWOOD PL	CHADWELL AV	CAULFIELD DR	8	1330-C7	Thursday	OTAY MESA-NESTOR	Residential	209	33	6897	41.38							2500	TYPE I ONLY.
S2222	SS-005316	CACTUSRIDGE CT	CACTUSRIDGE ST	END	9	1289-G2	Thursday	CITY HEIGHTS	Local	327	35	11445	68.67							2500	TYPE I/II.
S2222	SS-005317	CACTUSRIDGE ST	WHITE SAGE LN	CEDAR ST	9	1289-G2	Thursday	CITY HEIGHTS	Residential	200	37	7400	44.40	57.2						2500	TYPE I/II.
S2222	SS-005318	CACTUSRIDGE ST	CACTUSRIDGE CT	WHITE SAGE LN	9	1289-G2	Thursday	CITY HEIGHTS	Local	370	38	14060	84.36	82.37						2500	TYPE I/II.
S2222	SS-005319	CACTUSRIDGE ST	CACTUSVIEW DR	CACTUSRIDGE CT	9	1289-G2	Thursday	CITY HEIGHTS	Local	275	37	10175	61.05	40.5						2500	TYPE I/II.
S2222	SS-005320	CACTUSRIDGE ST	ASH ST	CACTUSVIEW DR	9	1289-G2	Thursday	CITY HEIGHTS	Local	227	37	8399	50.39	26.04						2500	TYPE I/II.
S2222	SS-005321	CACTUSVIEW DR	CACTUSRIDGE ST	PARROT ST	9	1289-G2	Thursday	CITY HEIGHTS	Local	636	33	20988	125.93			2	2			2500	TYPE I/II.
S2222	SS-005371	CALEB CT	BEGIN	VIA TONGA	8	1330-E7	Thursday	OTAY MESA-NESTOR	Local	341	32	10912	65.47	31.44			1			2500	TYPE I/II. RAISE 1 MANHOLE.
52222	SS-005372	CALEB CT	VIA TONGA	END	8	1330-E7	Thursday	OTAY MESA-NESTOR	Local	171	37	6327	37.96	14.55						2500	туре і/іі.
S2222	SS-006288	CAREYBROOK LN	WOODRIDGE WY	BROOKHAVEN RD	4	1290-G5	Thursday	SKYLINE-PARADISE HILLS	Residential	1038	38	39444	236.66				2			2500	TYPE I/II.
S2222	SS-006611	CASS ST	ARCHER ST	VAN NUYS ST	2	1247-H4	Monday	PACIFIC BEACH	Residential	321	36	11556	69.34							2500	TYPE I/II. STRIPING MODIFICATIONS.
S2222	SS-006612	CASS ST	AGATE ST	ARCHER ST	2	1247-H4	Monday	PACIFIC BEACH	Residential	340	36	12240	73.44							2500	TYPE I/II. STRIPING MODIFICATIONS.
S2222	SS-006613	CASS ST	TURQUOISE ST	AGATE ST	2	1247-H4	Monday	PACIFIC BEACH	Residential	357	37	13209	79.25	29.13						2500	TYPE I/II. STRIPING MODIFICATIONS.
S2222	SS-006614	CASS ST	SAPPHIRE ST	TURQUOISE ST	2	1247-H4	Monday	PACIFIC BEACH	Major	300	50	15000	90.00					11	@ TURQUOISE ST	17000	TYPE I/II. STRIPING MODIFICATIONS.
S2222	SS-006615	CASS ST	TOURMALINE ST	SAPPHIRE ST	2	1247-H4	Monday	PACIFIC BEACH	Major	337	50	16850	101.10							17000	TYPE I/II. STRIPING MODIFICATIONS.
S2222	SS-006616	CASS ST	OPAL ST	TOURMALINE ST	2	1247-H5	Monday	PACIFIC BEACH	Major	337	50	16850	101.10	16.65						17000	TYPE I/II. STRIPING MODIFICATIONS.
S2222	SS-006617	CASS ST	LORING ST	OPAL ST	2	1247-H5	Monday	PACIFIC BEACH	Major	377	50	18850	113.10	1.43		1	1			6310	TYPE I/II. STRIPING MODIFICATIONS.
S2222	SS-006618	CASS ST	WILBUR AV	LORING ST	2	1247-H5	Monday	PACIFIC BEACH	Major	386	50	19300	115.80	1.9						17000	TYPE I/II. STRIPING MODIFICATIONS.
S2222	SS-006726	CAULFIELD DR	MADDEN AV	BEYER BL	8	1330-C7	Thursday	OTAY MESA-NESTOR	Local	165	43	7095	42.57							2500	TYPE I ONLY.
S2222	SS-006727	CAULFIELD DR	DRACMA DR	MADDEN AV	8	1330-C7	Thursday	OTAY MESA-NESTOR	Local	301	37	11137	66.82							2500	TYPE I ONLY.
S2222	SS-006728	CAULFIELD DR	GARLAND DR	DRACMA DR	8	1330-C7	Thursday	OTAY MESA-NESTOR	Local	283	37	10471	62.83							2500	TYPE I ONLY.

Work Order Number	Segment ID	Street Name	Cross Street 1	Cross Street 2	CD	TB Map Page	Trash Day	Community Planning Area	Functional Classification	Survey Length (LF)	Survey Width (LF)	Survey Area (SF)	Crack Seal (LBS)	Base Mill / Pav Repair (TONS)	Hump Removal (LF)	Inlet Markings (EA)	Inlet Protection (EA)	Traffic Loops (EA)	Traffic Loops Location	ADT	Comments
S2222	SS-006729	CAULFIELD DR	27TH (SB) ST	DEARBORN DR	8	1330-C7	Thursday	OTAY MESA-NESTOR	Local	484	33	15972	95.83							2500	TYPE I ONLY.
S2222	SS-006730	CAULFIELD DR	DEARBORN DR	GARLAND DR	8	1330-C7	Thursday	OTAY MESA-NESTOR	Local	248	33	8184	49.10	1.16						2500	TYPE I ONLY.
S2222	SS-006731	CAULFIELD DR	BURWOOD PL	27TH (SB) ST	8	1330-C7	Thursday	OTAY MESA-NESTOR	Local	248	33	8184	49.10							2500	TYPE I ONLY.
S2222	SS-006732	CAULFIELD DR	CUNARD ST	BURWOOD PL	8	1330-C7	Thursday	OTAY MESA-NESTOR	Local	940	33	31020	186.12	1.16						2500	TYPE I ONLY.
S2222	SS-006751	CEDAR ST	28TH ST	GRANADA AV	3	1289-E2	Thursday	GREATER GOLDEN HILL	Residential	242	40	9680	58.08							2500	TYPE I/II.
S2222	SS-006752	CEDAR ST	GRANADA AV	29TH ST	3	1289-E2	Thursday	GREATER GOLDEN HILL	Residential	242	40	9680	58.08							2500	TYPE I/II.
S2222	SS-006753	CEDAR ST	29TH ST	DALE ST	3	1289-E2	Thursday	GREATER GOLDEN HILL	Residential	240	40	9600	57.60							2500	TYPE I/II.
S2222	SS-006757	CEDAR ST	BANCROFT ST	33RD ST	3	1289-F2	Thursday	GREATER GOLDEN HILL	Residential	278	51	14178	85.07							2500	TYPE I/II.
52222	SS-006759	CEDAR ST	33RD ST	FELTON ST	3	1289-F2	Thursday	GREATER GOLDEN HILL	Residential	261	51	13311	79.87							2500	TYPE I/II.
S2222	SS-006778	CEDAR ST	32ND ST	BANCROFT ST	3	1289-F2	Thursday	GREATER GOLDEN HILL	Residential	260	51	13260	79.56	7.18						2500	TYPE I/II.
S2222	SS-006779	CEDAR ST	CACTUSRIDGE ST	38TH ST	9	1289-G2	Thursday	CITY HEIGHTS	Local	111	28	3108	18.65	1.11						2500	TYPE I/II.
S2222	SS-006861	CHADWELL AV	CUNARD ST	BURWOOD PL	8	1330-C7	Thursday	OTAY MESA-NESTOR	Residential	880	33	29040	174.24							2500	TYPE I ONLY.
S2222	SS-007084	CHEROKEE AV	ADAMS AV	EAST MTN VIEW DR	3	1269-G3	Friday	NORMAL HEIGHTS	Residential	382	32	12224	73.34	1.27						2500	TYPE I/II.
S2222	SS-007140	CHICO ST	SEQUOIA ST	LAMONT ST	2	1248-B6	Monday	PACIFIC BEACH	Residential	266	37	9842	59.05							2500	TYPE I/II.
52222	SS-007141	CHICO ST	KENDALL ST	SEQUOIA ST	2	1248-A6	Monday	PACIFIC BEACH	Residential	250	37	9250	55.50							2500	,
S2222	SS-007142	CHICO ST	SHASTA ST	KENDALL ST	2	1248-A6	Monday	PACIFIC BEACH	Residential	256	37	9472	56.83	14.02						2500	TYPE I/II.
S2222	SS-007235	CIRCLE DR	39TH ST	39TH ST	3	1269-G3	Friday	NORMAL HEIGHTS	Residential	566	30	16980	101.88	7.81						2500	TYPE I/II.
S2222	SS-008251	CRESTON DR	SELMA PL	BEVERLY ST	4	1290-B3	Friday	ENCANTO	Residential	1078	33	35574	213.44	17.95						2500	TYPE I/II.
S2222	SS-008364	CTE LORO	VIA DEL TANIDO	END	8	1350-E3	Thursday	SAN YSIDRO	Residential	240	35	8400	50.40							2500	TYPE I/II.
S2222	SS-008449	CUNARD ST	ELM AV	CHADWELL AV	8	1330-B7	Thursday	OTAY MESA-NESTOR	Local	260	33	8580	51.48							2500	TYPE I ONLY.
S2222	SS-008450	CUNARD ST	CHADWELL AV	CAULFIELD DR	8	1330-B7	Thursday	OTAY MESA-NESTOR	Local	245	33	8085	48.51			2	2			2500	TYPE I ONLY. RAISE 1 SURVEY MONUMENT.
S2222	SS-008693	DANOBER DR	KIMSUE WY	ENERO WY	8	1350-F1	Thursday	OTAY MESA-NESTOR	Residential	627	33	20691	124.15							2500	TYPE I/II.
S2222	SS-008735	DARWIN WY	KOSTNER DR	RANSOM ST	8	1350-G1	Thursday	OTAY MESA-NESTOR	Residential	231	33	7623	45.74	27.96						2500	TYPE I/II.
S2222	SS-008737	DARWIN WY	NEVIN ST	GAI DR	8	1350-G1	Thursday	OTAY MESA-NESTOR	Residential	230	33	7590	45.54	22.86						2500	TYPE I/II. RAISE 1 MANHOLE. RAISE 2 WATER VALVES. RECONSTRUCT 1 SURVEY MONUMENT.
S2222	SS-008738	DARWIN WY	RANSOM ST	NEVIN ST	8	1350-G1	Thursday	OTAY MESA-NESTOR	Residential	257	33	8481	50.89	43.98		1	1			2500	TYPE I/II.
S2222	SS-008805	DAWNELL DR	KIMSUE WY	ENERO WY	8	1350-F1	Thursday	OTAY MESA-NESTOR	Residential	620	33	20460	122.76							2500	TYPE I/II.
S2222	SS-008833	DEARBORN DR	CAULFIELD DR	FLAX DR	8	1350-C1	Thursday	OTAY MESA-NESTOR	Local	590	37	21830	130.98							2500	TYPE I ONLY.
S2222	SS-008894	DEEROCK PL	BLACKPOOL RD	END	4	1290-G4	Thursday	SKYLINE-PARADISE HILLS	Residential	480	31	14880	89.28	1.39						2500	TYPE I ONLY.
S2222	SS-008895	DEEROCK PL	HUNTHAVEN RD	BLACKPOOL RD	4	1290-G4	Thursday	SKYLINE-PARADISE HILLS	Residential	287	33	9471	56.83							2500	TYPE I ONLY.
S2222	SS-008896	DEEROCK PL	BLOOMFIELD RD	HUNTHAVEN RD	4	1290-G4	Thursday	SKYLINE-PARADISE HILLS	Residential	313	33	10329	61.97							2500	TYPE I ONLY.
S2222	SS-008897	DEEROCK PL	GRIBBLE ST	BLOOMFIELD RD	4	1290-G4	Thursday	SKYLINE-PARADISE HILLS	Residential	223	33	7359	44.15							2500	TYPE I ONLY.
S2222	SS-008898	DEEROCK PL	SKYLINE DR	GRIBBLE ST	4	1290-G4	Thursday	SKYLINE-PARADISE HILLS	Residential	240	33	7920	47.52	10.32						2500	TYPE I ONLY.
S2222	SS-009134	DESTY ST	PALM (SB) AV	GOULD LN	8	1330-C7	Thursday	OTAY MESA-NESTOR	Residential	142	33	4686	28.12	4.54			1			2500	
S2222	SS-009135	DESTY ST	GOULD LN	MC BURNEY CT	8	1330-C7	Thursday	OTAY MESA-NESTOR	Residential	283	33	9339	56.03	2.75						2500	
S2222	SS-009136	DESTY ST	MC BURNEY CT	HOLDERNESS LN	8	1330-C7	Thursday	OTAY MESA-NESTOR	Local	258	33	8514	51.08							2500	
S2222	SS-009137	DESTY ST	HOLDERNESS LN	DESTY CT	8	1330-C7	Thursday	OTAY MESA-NESTOR	Local	425	37	15725	94.35							2500	TYPE I ONLY. RECONSTRUCT 1 SURVEY MONUMENT.
S2222	SS-009138	DESTY ST	DESTY CT	ELM AV	8	1330-C7	Thursday	OTAY MESA-NESTOR	Local	225	33	7425	44.55							2500	TYPE I ONLY.
\$2222	SS-009340	DONAX AV	DAHLIA CT	MADDEN AV	8	1330-C7	Thursday	OTAY MESA-NESTOR	Local	1017	33	33561	201.37	4.03						2500	TYPE I ONLY.
S2222	SS-009554	DUNWOOD WY	LEDGEWOOD LN	ROSEBUD LN	4	1290-G5	Thursday	SKYLINE-PARADISE HILLS	Residential	480	33	15840	95.04							2500	TYPE I/II.
S2222	SS-010363	ENERO ST	PETERLYNN DR	TWINING AV	8	1350-F1	Thursday	OTAY MESA-NESTOR	Residential	271	33	8943	53.66	3.38						2500	TYPE I/II. RAISE 1 MANHOLE.
S2222	SS-010364	ENERO ST	TWINING AV	ILEXEY AV	8	1350-F1	Thursday	OTAY MESA-NESTOR	Residential	295	33	9735	58.41	11.7	64					2500	TYPE I/II.
S2222	SS-010365	ENERO ST	ILEXEY AV	KOSTNER DR	8	1350-G1	Thursday	OTAY MESA-NESTOR	Residential	268	33	8844	53.06	12.09		2	2			2500	TYPE I/II.
\$2222	SS-010366	ENERO WY	DAWNELL DR	DANOBER DR	8	1350-F1	Thursday	OTAY MESA-NESTOR	Residential	246	33	8118	48.71							2500	TYPE I/II.
\$2222	SS-010367	ENERO WY	KENALAN DR	DAWNELL DR	8	1350-F1	Thursday	OTAY MESA-NESTOR	Residential	251	33	8283	49.70							2500	
S2222	SS-010694	EWING ST	RINCON ST	RINCON ST	9	1270-D2	Friday	COLLEGE AREA	Residential	698	33	23034	138.20	0.5		2	2			2500	
S2222	SS-011009	FELTON ST	CEDAR ST	END	3	1289-F2	Thursday	GREATER GOLDEN HILL	Residential	230	40	9200	55.20							2500	TYPE I/II.

Work Order Number	Segment ID	Street Name	Cross Street 1	Cross Street 2	CD	TB Map Page	Trash Day	Community Planning Area	Functional Classification	Survey Length (LF)	Survey Width (LF)	Survey Area (SF)	Crack Seal (LBS)	Base Repair (TONS)	Mill / Pave (TONS)	Hump Removal (LF)	Inlet Markings (EA)	Inlet Protection (EA)	Traffic Loops (EA)	Traffic Loops Location	ADT	Comments
S2222	SS-011010	FELTON ST	ASH ST	BEECH ST	3	1289-F2	Thursday	GREATER GOLDEN HILL	Residential	382	40	15280	91.68	(10112)		(=)	(=)	(=)	()		2500	TYPE I/II. RAISE 1 WATER VALVE.
S2222	SS-011011	FELTON ST	A ST	ASH ST	3	1289-F2	Thursday	GREATER GOLDEN HILL	Residential	409	40	16360	98.16		4.49						2500	TYPE I/II.
S2222	SS-011018	FELTON ST	BEECH ST	CEDAR ST	3	1289-F2	Thursday	GREATER GOLDEN HILL	Residential	383	40	15320	91.92		6.6						2500	TYPE I/II.
S2222	SS-011082	FIEGER ST	HANNA ST	TIMOTHY DR	4	1290-B1	Friday	EASTERN AREA	Collector	592	33	19536	117.22								2500	TYPE I/II. SPEED BUMP @ 2146.
S2222	SS-011083	FIEGER ST	TIMOTHY DR	HANNA ST	4	1290-B1	Friday	EASTERN AREA	Collector	293	36	10548	63.29								2500	TYPE I/II.
S2222	SS-011199	FLAX CT	BEGIN	27TH (SB) ST	8	1350-C1	Thursday	OTAY MESA-NESTOR	Residential	600	35	21000	126.00								2500	TYPE I ONLY.
S2222	SS-011859	GARLAND DR	BARBOUR DR	CAULFIELD DR	8	1330-C7	Thursday	OTAY MESA-NESTOR	Local	563	37	20831	124.99		0.48						2500	TYPE I ONLY.
S2222	SS-011860	GARLAND DR	CAULFIELD DR	FLAX DR	8	1350-C1	Thursday	OTAY MESA-NESTOR	Local	587	37	21719	130.31	1.51							2500	TYPE I ONLY.
S2222	SS-011904	GARY CT	BEGIN	GARY ST	9	1270-D2	Friday	COLLEGE AREA	Residential	87	40	3480	20.88								2500	TYPE I/II.
S2222	SS-011907	GARY ST	GARY CT	END	9	1270-D2	Friday	COLLEGE AREA	Residential	212	35	7420	44.52		7.34		1	1			2500	TYPE I/II.
S2222	SS-011908	GARY ST	MONTEZUMA RD	GARY CT	9	1270-D2	Friday	COLLEGE AREA	Residential	290	27	7830	46.98		8.13						2500	TYPE I/II.
S2222	SS-011930	GATEWOOD LN	BRIARWOOD RD	HIGHTREE PL	4	1290-G6	Thursday	SKYLINE-PARADISE HILLS	Residential	228	33	7524	45.14		4.8						2500	TYPE I/II.
S2222	SS-011933	GATEWOOD LN	HIGHTREE PL	BROOKHAVEN RD	4	1290-G5	Thursday	SKYLINE-PARADISE HILLS	Residential	932	33	30756	184.54		15.63						2500	TYPE I/II.
S2222	SS-012180	GLADING DR	PICCARD AV	RALPH WY	8	1330-F7	Thursday	OTAY MESA-NESTOR	Residential	1190	32	38080	228.48	21.74	0.74						2500	TYPE I/II.
S2222	SS-012425	GOULD LN	DESTY ST	END	8	1330-C7	Thursday	OTAY MESA-NESTOR	Residential	231	34	7854	47.12		0.37						2500	TYPE I ONLY.
S2222	SS-012551	GRAPE ST	32ND ST	32ND ST	3	1289-E1	Thursday	GREATER GOLDEN HILL	Residential	22	40	880	5.28								2500	TYPE I/II. RAISE 2 WATER VALVES.
S2222	SS-012565	GRAPE ST	32ND ST	BANCROFT ST	3	1289-E1	Thursday	GREATER GOLDEN HILL	Residential	220	40	8800	52.80		46.28						2500	TYPE I/II. RAISE 2 WATER VALVES.
S2222	SS-012566	GRAPE ST	BANCROFT ST	33RD ST	3	1289-F1	Thursday	GREATER GOLDEN HILL	Residential	266	40	10640	63.84		59.28						2500	TYPE I/II. RAISE 1 WATER VALVE.
S2222	SS-012567	GRAPE ST	31ST ST	EDGEMONT ST	3	1289-E1	Thursday	GREATER GOLDEN HILL	Residential	269	40	10760	64.56		51.59						2500	TYPE I/II.
S2222	SS-012568	GRAPE ST	EDGEMONT ST	32ND ST	3	1289-E1	Thursday	GREATER GOLDEN HILL	Residential	344	40	13760	82.56		25.92						2500	TYPE I/II. RAISE 2 WATER VALVES.
S2222	SS-012736	GRIBBLE ST	SIENA ST	OLD OAK DR	4	1290-G4	Thursday	SKYLINE-PARADISE HILLS	Residential	248	33	8184	49.10								2500	TYPE I ONLY.
S2222	SS-012738	GRIBBLE ST	OLD OAK DR	DEEROCK PL	4	1290-G4	Thursday	SKYLINE-PARADISE HILLS	Residential	328	33	10824	64.94								2500	TYPE I ONLY.
S2222	SS-013013	HANNA ST	FIEGER ST	55TH ST	4	1290-B1	Friday	EASTERN AREA	Residential	765	33	25245	151.47		0.32						2500	TYPE I/II. SPEED BUMP @ 5431.
S2222	SS-013252	HAWTHORN ST	FERN ST	31ST ST	3	1289-E1	Thursday	GREATER GOLDEN HILL	Residential	613	51	31263	187.58		1.27		2	2			2500	TYPE I/II.
S2222	SS-013485	HIGHLAND AV	DWIGHT ST	LANDIS ST	9	1269-H6	Friday	CITY HEIGHTS	Residential	632	40	25280	151.68	3.78	17.9						2500	TYPE I/II.
S2222	SS-013486	HIGHLAND AV	MYRTLE AV	DWIGHT ST	9	1269-H6	Friday	CITY HEIGHTS	Residential	634	40	25360	152.16								2500	TYPE I/II.
S2222	SS-013507	HIGHTREE LN	HIGHTREE PL	BROOKHAVEN RD	4	1290-G5	Thursday	SKYLINE-PARADISE HILLS	Residential	583	33	19239	115.43								2500	TYPE I/II.
S2222	SS-013508	HIGHTREE PL	HIGHTREE LN	GATEWOOD LN	4	1290-G6	Thursday	SKYLINE-PARADISE HILLS	Residential	247	33	8151	48.91								2500	TYPE I/II.
S2222	SS-013509	HIGHTREE PL	GATEWOOD LN	WOODRIDGE WY	4	1290-G6	Thursday	SKYLINE-PARADISE HILLS	Residential	231	33	7623	45.74		12.67						2500	TYPE I/II.
S2222	SS-013700	HONEYCUTT ST	FORTUNA AV	PACIFIC BEACH DR	2	1248-B6	Monday	PACIFIC BEACH	Residential	681	33	22473	134.84		4.75						2500	TYPE I/II.
S2222	SS-013701	HONEYCUTT ST	CROWN POINT DR	FORTUNA AV	2	1248-B6	Monday	PACIFIC BEACH	Residential	480	33	15840	95.04								2500	TYPE I/II.
\$2222	SS-013979	ILEXEY AV	KIMSUE WY	ENERO ST	8	1350-G1	Thursday	OTAY MESA-NESTOR	Residential	667	33	22011	132.07		24.55						2500	TYPE I/II.
S2222	SS-014346	IVY ST	FERN ST	31ST ST	3	1289-E1	Thursday	GREATER GOLDEN HILL	Residential	615	47	28905	173.43	25.58	11.48		2	2			2500	TYPE I/II.
\$2222	SS-014351	IVY ST	01ST AV	02ND AV	3	1289-A1	Wednesday	UPTOWN	Residential	231	51	11781	70.69		57.95						2500	TYPE I/II.
S2222	SS-014352	IVY ST	02ND AV	03RD AV	3	1289-A1	Wednesday	UPTOWN	Residential	228	50	11400	68.40		26.51						2500	TYPE I/II.
\$2222	SS-014353	IVY ST	03RD AV	04TH AV	3	1289-A1	Wednesday	UPTOWN	Residential	151	51	7701	46.21		19.85						2500	TYPE I/II.
S2222	SS-014355	IVY ST	05TH AV	06TH AV	3	1289-A1	Wednesday	UPTOWN	Residential	160	50	8000	48.00		7.26						2500	TYPE I/II.
\$2222	SS-014359	IVY ST	31ST ST	END	3	1289-E1	Thursday	GREATER GOLDEN HILL	Collector	400	45	18000	108.00	3.53	5.78		2	2			2500	TYPE I/II.
S2222	SS-014774	JUNIPER ST	01ST AV	02ND AV	3	1289-A1	Wednesday	UPTOWN	Residential	232	51	11832	70.99		20.97						2500	TYPE I/II. STRIPING MODIFICATIONS.
S2222	SS-014775	JUNIPER ST	02ND AV	03RD AV	3	1289-A1	Wednesday	UPTOWN	Residential	232	51	11832	70.99		21						2500	TYPE I/II. STRIPING MODIFICATIONS.
S2222	SS-014776	JUNIPER ST	03RD AV	04TH AV	3	1289-A1	Wednesday	UPTOWN	Residential	173	51	8823	52.94		12.94						2500	TYPE I/II. STRIPING MODIFICATIONS.
S2222	SS-014777	JUNIPER ST	04TH AV	05TH AV	3	1289-A1	Wednesday	UPTOWN	Residential	154	51	7854	47.12		28.68						2500	TYPE I/II. STRIPING MODIFICATIONS.
52222	SS-014866	KALMIA ST	01ST AV	02ND AV	3	1289-A1	Wednesday	UPTOWN	Residential	228	50	11400	68.40		29.54						2500	TYPE I/II. RESTORE PARKING.
S2222	SS-014867	KALMIA ST	02ND AV	03RD AV	3	1289-A1	Wednesday	UPTOWN	Residential	231	50	11550	69.30		37.59						2500	TYPE I/II.
S2222	SS-014868	KALMIA ST	03RD AV	04TH AV	3	1289-A1	Wednesday	UPTOWN	Collector	183	50	9150	54.90								2500	TYPE I/II. RESTORE PARKING.
S2222	SS-014869	KALMIA ST	04TH AV	05TH AV	3	1289-A1	Wednesday	UPTOWN	Collector	142	50	7100	42.60		28.92				L		2500	TYPE I/II. RESTORE PARKING.

Work Order Number	Segment ID	Street Name	Cross Street 1	Cross Street 2	CD	TB Map Page	Trash Day	Community Planning Area	Functional Classification	Survey Length (LF)	Survey Width (LF)	Survey Area (SF)	Crack Seal (LBS)	Base Mill / Pave Repair (TONS)	Hump Removal (LF)	Inlet Markings (EA)	Inlet Protection (FA)	Traffic Loops (FA)	Traffic Loops Location	ADT	Comments
\$2222	SS-014870	KALMIA ST	05TH AV	06TH AV	3	1289-A1	Wednesday	UPTOWN	Residential	206	38	7828	46.97	16.99		(=)	(2.0	()		2500	TYPE I/II.
S2222	SS-015080	KENALAN DR	KIMSUE WY	ENERO WY	8	1350-F1	Thursday	OTAY MESA-NESTOR	Residential	624	33	20592	123.55	5.04 0.79						2500	TYPE I/II.
S2222	SS-015233	KIMSUE WY	BEGIN	PICCARD AV	8	1350-F1	Thursday	OTAY MESA-NESTOR	Residential	206	39	8034	48.20			1	1			2500	TYPE I/II.
S2222	SS-015234	KIMSUE WY	PETERLYNN DR	TWINING AV	8	1350-F1	Thursday	OTAY MESA-NESTOR	Residential	267	33	8811	52.87							2500	TYPE I/II.
S2222	SS-015235	KIMSUE WY	ILEXEY AV	KOSTNER DR	8	1350-G1	Thursday	OTAY MESA-NESTOR	Residential	258	33	8514	51.08							2500	TYPE I/II. RAISE 1 WATER VALVE.
S2222	SS-015236	KIMSUE WY	TWINING AV	ILEXEY AV	8	1350-F1	Thursday	OTAY MESA-NESTOR	Residential	264	33	8712	52.27							2500	TYPE I/II.
S2222	SS-015237	KIMSUE WY	PICCARD AV	KENALAN DR	8	1350-F1	Thursday	OTAY MESA-NESTOR	Residential	299	33	9867	59.20	0.32		1	1			2500	TYPE I/II.
S2222	SS-015358	KRENNING ST	THORNTON PL	END	4	1270-B7	Friday	EASTERN AREA	Residential	304	33	10032	60.19	3.78						2500	TYPE I/II.
S2222	SS-015363	KRENNING ST	COLLEGE GROVE DR	THORNTON PL	4	1270-B7	Friday	EASTERN AREA	Residential	284	33	9372	56.23			1	1			2500	TYPE I/II.
S2222	SS-016242	LEDGEWOOD LN	LEDGEWOOD PL	DUNWOOD WY	4	1290-G5	Thursday	SKYLINE-PARADISE HILLS	Residential	877	33	28941	173.65	5.44		1	1			2500	TYPE I/II.
S2222	SS-016243	LEDGEWOOD LN	DUNWOOD WY	BROOKHAVEN RD	4	1290-G5	Thursday	SKYLINE-PARADISE HILLS	Collector	297	33	9801	58.81							2500	TYPE I/II.
S2222	SS-016244	LEDGEWOOD PL	RIDGECREST DR	LEDGEWOOD LN	4	1290-G5	Thursday	SKYLINE-PARADISE HILLS	Collector	255	33	8415	50.49			1	1			2500	TYPE I/II.
S2222	SS-016451	LINCOLN AV	FLORIDA ST	ALABAMA ST	3	1269-C5	Thursday	GREATER NORTH PARK	Collector	356	40	14240	85.44							2500	TYPE I/II. STRIPING MODIFICATIONS.
S2222	SS-016454	LINCOLN AV	ALABAMA ST	MISSISSIPPI ST	3	1269-C5	Thursday	GREATER NORTH PARK	Collector	380	40	15200	91.20				2			2500	TYPE I/II. RAISE 3 WATER VALVES. STRIPING MODIFICATIONS.
S2222	SS-016455	LINCOLN AV	MISSISSIPPI ST	LOUISIANA ST	3	1269-D5	Thursday	GREATER NORTH PARK	Collector	380	40	15200	91.20	27.38			3			2500	TYPE I/II. RAISE 1 MANHOLE. STRIPING MODIFICATIONS.
S2222	SS-016456	LINCOLN AV	LOUISIANA ST	TEXAS ST	3	1269-D5	Thursday	GREATER NORTH PARK	Collector	347	40	13880	83.28	47.52						2740	TYPE I/II. RAISE 2 MANHOLES. STRIPING MODIFICATIONS.
S2222	SS-016457	LINCOLN AV	TEXAS ST	ARIZONA ST	3	1269-D5	Thursday	GREATER NORTH PARK	Collector	314	50	15700	94.20	18.9 2.85		1	1			16000	TYPE I/II. STRIPING MODIFICATIONS.
S2222	SS-016458	LINCOLN AV	ARIZONA ST	HAMILTON ST	3	1269-D5	Thursday	GREATER NORTH PARK	Collector	318	50	15900	95.40			1	1			16000	TYPE I/II. STRIPING MODIFICATIONS.
S2222	SS-016574	LISBON ST	CADMAN ST	TIBBETT ST	4	1290-F3	Thursday	SKYLINE-PARADISE HILLS	Collector	249	60	14940	89.64	11.09				8	@ CADMAN ST (WB)	17000	TYPE II/III. TYPE I OVER BIKE LANE.
S2222	SS-016575	LISBON ST	JAMACHA RD	JAMACHA RD	4	1290-G3	Thursday	SKYLINE-PARADISE HILLS	Collector	202	58	11716	70.30	31.71		1	1	7	@ MEADOWBROOK DR	10000	TYPE II/III. TYPE I OVER BIKE LANE. STRIPING MODIFICATIONS.
S2222	SS-016576	LISBON ST	TIBBETT ST	JAMACHA RD	4	1290-G3	Thursday	SKYLINE-PARADISE HILLS	Collector	407	61	24827	148.96	31.63						17000	TYPE II/III. TYPE I OVER BIKE LANE. STRIPING MODIFICATIONS.
S2222	SS-016577	LISBON ST	PONS ST	CADMAN ST	4	1290-F3	Thursday	SKYLINE-PARADISE HILLS	Collector	248	64	15872	95.23	1.32				8	@ CADMAN ST (EB)	17000	TYPE II/III. TYPE I OVER BIKE LANE. STRIPING MODIFICATIONS.
S2222	SS-016578	LISBON ST	PORTER ST	PONS ST	4	1290-F3	Thursday	SKYLINE-PARADISE HILLS	Collector	252	55	13860	83.16	25.32						17000	TYPE II/III. TYPE I OVER BIKE LANE. STRIPING MODIFICATIONS
S2222	SS-016579	LISBON ST	71ST ST	PORTER ST	4	1290-F3	Thursday	SKYLINE-PARADISE HILLS	Collector	1134	52	58968	353.81	179.08		2	2			17000	TYPE II/III. TYPE I OVER BIKE LANE. RAISE 3 WATER VALVES. STRIPING MODIFICATIONS.
S2222	SS-016580	LISBON ST	PIDGEON ST	71ST ST	4	1290-F3	Thursday	SKYLINE-PARADISE HILLS	Collector	268	35	9380	56.28	43.88						12280	TYPE II/III. TYPE I OVER BIKE LANE. STRIPING MODIFICATIONS.
S2222	SS-016581	LISBON ST	FLICKER ST	PIDGEON ST	4	1290-F3	Thursday	SKYLINE-PARADISE HILLS	Collector	250	35	8750	52.50	55.89						17000	TYPE II/III. TYPE I OVER BIKE LANE. STRIPING MODIFICATIONS.
S2222	SS-016582	LISBON ST	CHESTER ST	FLICKER ST	4	1290-F3	Thursday	SKYLINE-PARADISE HILLS	Collector	235	33	7755	46.53	50.41						17000	TYPE II/III. TYPE I OVER BIKE LANE. STRIPING MODIFICATIONS
S2222	SS-016583	LISBON ST	69TH ST	CHESTER ST	4	1290-E3	Thursday	SKYLINE-PARADISE HILLS	Collector	190	39	7410	44.46	35.67		1	1	5	@ IMPERIAL AV	17000	TYPE II/III. TYPE I OVER BIKE LANE. STRIPING MODIFICATIONS
S2222	SS-017086	MADDEN AV	DONAX AV	BARBOUR DR	8	1330-C7	Thursday	OTAY MESA-NESTOR	Local	272	37	10064	60.38							2500	TYPE I ONLY.
S2222	SS-017087	MADDEN AV	BARBOUR DR	MADDEN CT	8	1330-C7	Thursday	OTAY MESA-NESTOR	Local	235	37	8695	52.17	1.06						2500	TYPE I ONLY.
S2222	SS-017088	MADDEN AV	MADDEN CT	CAULFIELD DR	8	1330-C7	Thursday	OTAY MESA-NESTOR	Local	251	37	9287	55.72	1.48			2			2500	TYPE I ONLY.
S2222	SS-017089	MADDEN AV	CAULFIELD DR	FLAX DR	8	1350-C1	Thursday	OTAY MESA-NESTOR	Local	722	37	26714	160.28			1	2			2500	TYPE I ONLY. RAISE 1 SURVEY MONUMENT.
S2222	SS-017090	MADDEN AV	FLAX DR	CORONADO (SB) AV	8	1350-C1	Thursday	OTAY MESA-NESTOR	Local	242	37	8954	53.72							2500	TYPE I ONLY. RAISE 1 SURVEY MONUMENT.
S2222	SS-017092	MADDEN CT	BEGIN	MADDEN AV	8	1330-C7	Thursday	OTAY MESA-NESTOR	Local	311	32	9952	59.71							2500	TYPE I ONLY.
S2222	SS-017829	MC BURNEY CT	DESTY ST	END	8	1330-C7	Thursday	OTAY MESA-NESTOR	Residential	331	32	10592	63.55	1.64						2500	TYPE I ONLY.
S2222	SS-018023	MELROSE PL	BEGIN	ROSWELL ST	4	1290-B3	Friday	ENCANTO	Residential	536	35	18760	112.56	3.67		1	1			2500	TYPE I/II.
S2222	SS-018127	MERIVALE AV	EAST MTN VIEW DR	39TH ST	3	1269-G3	Friday	NORMAL HEIGHTS	Residential	437	28	12236	73.42	16.05						2500	TYPE I/II.
\$2222	SS-020421	OLD OAK DR	GRIBBLE ST	BRONTE PL	4	1290-G4	Thursday	SKYLINE-PARADISE HILLS	Residential	692	33	22836	137.02							2500	TYPE I ONLY.
\$2222	SS-020545	OMEGA DR	ALTA VIEW DR	BROADRICK WY	4	1310-F1	Thursday	SKYLINE-PARADISE HILLS	Residential	236	37	8732	52.39	9.5						2500	TYPE I/II. RAISE 1 WATER VALVE.
S2222	SS-020546	OMEGA DR	BROADRICK WY	REDBARK WY	4	1310-F1	Thursday	SKYLINE-PARADISE HILLS	Residential	330	37	12210	73.26	0.79		1				2500	TYPE I/II.
S2222	SS-020547	OMEGA DR	REDBARK WY	ARISTOTLE DR	4	1310-F1	Thursday	SKYLINE-PARADISE HILLS	Residential	370	37	13690	82.14	4.8	8					2500	TYPE I/II.
\$2222	SS-020548	OMEGA DR	ARISTOTLE DR	SULA WY	4	1310-F1	Thursday	SKYLINE-PARADISE HILLS	Residential	256	37	9472	56.83	7.71						2500	TYPE I/II.
\$2222	SS-020549	OMEGA DR	SULA WY	PARTHENON DR	4	1310-F1	Thursday	SKYLINE-PARADISE HILLS	Residential	238	37	8806	52.84	27.61						2500	TYPE I/II. RAISE 1 MANHOLE.
S2222	SS-020550	OMEGA DR	PARTHENON DR	SYLVY WY	4	1310-F1	Thursday	SKYLINE-PARADISE HILLS	Residential	209	37	7733	46.40	10.58 10.03						2500	TYPE I/II.
S2222	SS-020551	OMEGA DR	SYLVY WY	PARKSIDE AV	4	1310-F1	Thursday	SKYLINE-PARADISE HILLS	Residential	115	37	4255	25.53	13.7		1	1			2500	TYPE I/II.
52222	SS-020869	PACIFIC BEACH DR	HONEYCUTT ST	MORRELL ST	2	1248-B6	Monday	PACIFIC BEACH	Residential	248	37	9176	55.06							2500	TYPE I/II. STRIPING MODIFICATIONS.
***					<u> </u>							-1/0	-5.00			1	I	I		-300	,

Work Order Number	Segment ID	Street Name	Cross Street 1	Cross Street 2	CD	TB Map Page	Trash Day	Community Planning Area	Functional Classification	Survey Length (LF)	Survey Width (LF)	Survey Area (SF)	Crack Seal (LBS)	Base Mill / Pave Repair (TONS)	Hump Removal (LF)	Inlet Markings (EA)	Inlet Protection (EA)	Traffic Loops (EA)	Traffic Loops Location	ADT	Comments
S2222	SS-020870	PACIFIC BEACH DR	LAMONT ST	HONEYCUTT ST	2	1248-B6	Monday	PACIFIC BEACH	Residential	279	36	10044	60.26							2500	TYPE I/II. STRIPING MODIFICATIONS.
S2222	SS-021330	PARROT ST	CACTUSRIDGE ST	ROWAN ST	9	1289-G2	Thursday	CITY HEIGHTS	Local	276	33	9108	54.65							2500	TYPE I/II.
S2222	SS-021331	PARROT ST	CACTUSVIEW DR	CACTUSRIDGE ST	9	1289-G2	Thursday	CITY HEIGHTS	Local	398	33	13134	78.80							2500	TYPE I/II.
S2222	SS-021336	PARTHENON DR	OMEGA DR	END	4	1310-F1	Thursday	SKYLINE-PARADISE HILLS	Residential	227	35	7945	47.67	48.13		1	1			2500	TYPE I/II.
S2222	SS-021755	PICCARD AV	PALM (SB) AV	COLEMAN AV	8	1330-F7	Thursday	OTAY MESA-NESTOR	Local	233	37	8621	51.73	76.82				5	@ PALM (SB) AV	7090	TYPE I/II.
S2222	SS-021756	PICCARD AV	COLEMAN AV	RENE DR	8	1330-F7	Thursday	OTAY MESA-NESTOR	Prime	257	37	9509	57.05							16000	TYPE I/II.
S2222	SS-021757	PICCARD AV	RENE DR	GLADING DR	8	1330-F7	Thursday	OTAY MESA-NESTOR	Prime	249	37	9213	55.28							16000	TYPE I/II.
S2222	SS-021758	PICCARD AV	GLADING DR	COLDWELL LN	8	1330-F7	Thursday	OTAY MESA-NESTOR	Prime	248	37	9176	55.06	0.32		1	1			16000	TYPE I/II.
S2222	SS-021759	PICCARD AV	COLDWELL IN	BLACKWOOD DR	8	1330-F7	Thursday	OTAY MESA-NESTOR	Prime	525	37	19425	116.55	2.02 13.41						16000	TYPE I/II. RAISE 1 MANHOLE.
S2222	SS-021760	PICCARD AV	BLACKWOOD DR	AREY DR	8	1330-F7	Thursday	OTAY MESA-NESTOR	Prime	220	37	8140	48.84							16000	TYPE I/II.
S2222	SS-022135	POLK AV	33RD ST	WABASH AV	9	1269-F5	Friday	CITY HEIGHTS	Residential	373	26	9698	58.19	23.22						2500	TYPE I/II.
S2222	SS-022136	POLK AV	WABASH AV	34TH ST	9	1269-F5	Friday	CITY HEIGHTS	Residential	328	27	8856	53.14	17.48						2500	TYPE I/II.
S2222	SS-022138	POLK AV	WILSON AV	36TH ST	9	1269-F5	Friday	CITY HEIGHTS	Residential	317	24	7608	45.65	18.45						2500	TYPE I/II.
S2222	SS-022139	POLK AV	36TH ST	CHEROKEE AV	9	1269-G5	Friday	CITY HEIGHTS	Residential	318	23	7314	43.88	7.08						2500	TYPE I/II.
S2222	SS-022140	POLK AV	CHEROKEE AV	37TH ST	9	1269-G5	Friday	CITY HEIGHTS	Residential	323	24	7752	46.51	10.98						2500	TYPE I/II.
S2222	SS-022141	POLK AV	37TH ST	38TH ST	9	1269-G5	Friday	CITY HEIGHTS	Residential	410	24	9840	59.04	21.46						2500	TYPE I/II. RAISE 1 MANHOLE.
S2222	SS-022142	POLK AV	38TH ST	39TH ST	9	1269-G5	Friday	CITY HEIGHTS	Residential	319	26	8294	49.76	0.84						2500	TYPE I/II.
S2222	SS-022143	POLK AV	39TH ST	40TH ST	9	1269-G5	Friday	CITY HEIGHTS	Residential	400	25	10000	60.00	7.92		5	5			2500	TYPE I/II.
S2222	SS-022219	PONS ST	JAMACHA RD	LISBON ST	4	1290-F3	Thursday	SKYLINE-PARADISE HILLS	Residential	418	34	14212	85.27	7.06 21.67						2500	TYPE I/II.
S2222	SS-022254	PORTER ST	JAMACHA RD	LISBON ST	4	1290-F3	Thursday	SKYLINE-PARADISE HILLS	Residential	431	34	14654	87.92	3.68						2500	TYPE I/II.
S2222	SS-022651	RALPH WY	COLEMAN AV	RENE DR	8	1330-F7	Thursday	OTAY MESA-NESTOR	Residential	224	33	7392	44.35	3.78 5.23						2500	TYPE I/II.
S2222	SS-022652	RALPH WY	RENE DR	GLADING DR	8	1330-F7	Thursday	OTAY MESA-NESTOR	Residential	236	33	7788	46.73	10.77						2500	TYPE I/II.
S2222	SS-022746	RANSOM ST	DARWIN WY	MARGE WY	8	1350-G1	Thursday	OTAY MESA-NESTOR	Residential	653	33	21549	129.29	35.4	52					2500	TYPE I/II. RAISE 2 WATER VALVES.
S2222	SS-023033	RENE DR	PICCARD AV	RALPH WY	8	1330-F7	Thursday	OTAY MESA-NESTOR	Residential	1180	33	38940	233.64	1.48						2500	TYPE I/II.
S2222	SS-023168	RIDGECREST DR	LEDGEWOOD PL	BROOKHAVEN RD	4	1290-G5	Thursday	SKYLINE-PARADISE HILLS	Residential	1030	32	32960	197.76	1.93						2500	TYPE I/II.
S2222	SS-023235	RINCON ST	EWING ST	TIPTON ST	9	1270-D2	Friday	COLLEGE AREA	Residential	537	33	17721	106.33	15.12 45.36						2500	TYPE I/II.
S2222	SS-023236	RINCON ST	EWING ST	EWING ST	9	1270-D2	Monday	COLLEGE AREA	Residential	555	33	18315	109.89	13.99 63.36						2500	TYPE I/II.
S2222	SS-023272	RITVA PL	ALSACIA ST	END	4	1290-F7	Thursday	SKYLINE-PARADISE HILLS	Residential	597	39	23283	139.70							2500	TYPE I/II.
S2222	SS-023491	ROOSEVELT AV	LAMONT ST	CROWN POINT DR	2	1248-B7	Monday	PACIFIC BEACH	Residential	164	42	6888	41.33	11.77						2500	TYPE I/II.
S2222	SS-023492	ROOSEVELT AV	SEQUOIA ST	LAMONT ST	2	1248-B7	Monday	PACIFIC BEACH	Residential	270	37	9990	59.94	4.65						2500	TYPE I/II.
S2222	SS-023493	ROOSEVELT AV	KENDALL ST	SEQUOIA ST	2	1248-B7	Monday	PACIFIC BEACH	Local	293	33	9669	58.01	0.95						2500	TYPE I/II.
S2222	SS-023494	ROOSEVELT AV	SHASTA ST	KENDALL ST	2	1248-A7	Monday	PACIFIC BEACH	Local	290	35	10150	60.90							2500	TYPE I/II.
S2222	SS-023495	ROOSEVELT AV	JEWELL ST	SHASTA ST	2	1248-A7	Monday	PACIFIC BEACH	Local	255	32	8160	48.96							2500	TYPE I/II.
S2222	SS-023520	ROSEBUD LN	DUNWOOD WY	WOODRIDGE WY	4	1290-G5	Thursday	SKYLINE-PARADISE HILLS	Residential	340	34	11560	69.36			2	2			2500	TYPE I/II.
S2222	SS-024253	SANTA CHRISTINA CT	BEEJAY DR	END	8	1330-B7	Thursday	OTAY MESA-NESTOR	Residential	164	37	6068	36.41							2500	TYPE I ONLY.
S2222	SS-024729	SELMA PL	CRESTON DR	ROSWELL ST	4	1290-B3	Friday	ENCANTO	Residential	303	33	9999	59.99	2.96						2500	TYPE I/II.
S2222	SS-024730	SELMA PL	BEGIN	CRESTON DR	4	1290-B3	Friday	ENCANTO	Residential	483	33	15939	95.63	3.28 1.37		1	1			2500	TYPE I/II.
S2222	SS-025078	SKYLINE DR	GREENLAWN DR	BOWIE ST	4	1290-H4	Thursday	SKYLINE-PARADISE HILLS	Collector	440	61	26840	161.04	17.69				8	@ GREENLAWN DR	17000	TYPE II/III. TYPE I OVER BIKE LANE. STRIPING MODIFICATIONS.
S2222	SS-025079	SKYLINE DR	S SYCHAR RD	LAUSANNE DR	4	1290-F4	Thursday	SKYLINE-PARADISE HILLS	Major	864	80	69120	414.72	40.23				8	@ S SYCHAR RD	15000	TYPE II/III. TYPE I OVER BIKE LANE. STRIPING MODIFICATIONS.
S2222	SS-025082	SKYLINE DR	LAUSANNE DR	S SIENA ST	4	1290-G4	Thursday	SKYLINE-PARADISE HILLS	Major	1122	78	87516	525.10	94.86						15000	TYPE II/III. TYPE I OVER BIKE LANE. STRIPING MODIFICATIONS.
S2222	SS-025085	SKYLINE DR	MEADOWBROOK DR	GREENLAWN DR	4	1290-H4	Thursday	SKYLINE-PARADISE HILLS	Major	804	61	49044	294.26	2.27 81.87				15	8 @ MEADOWBROOK DR (EB), 7 @ GREENLAWN DR (EB)	6250	TYPE II/III. TYPE I OVER BIKE LANE. RAISE 1 MANHOLE. STRIPING MODIFICATIONS.
S2222	SS-025087	SKYLINE DR	S SIENA ST	DEEROCK PL	4	1290-G4	Thursday	SKYLINE-PARADISE HILLS	Major	658	70	46060	276.36	90.53						15000	TYPE II/III. TYPE I OVER BIKE LANE. STRIPING MODIFICATIONS.
S2222	SS-025088	SKYLINE DR	DEEROCK PL	MEADOWBROOK DR	4	1290-G4	Thursday	SKYLINE-PARADISE HILLS	Major	1300	65	84500	507.00	396				8	@ MEADOWBROOK DR (EB)	7500	TYPE II/III. TYPE I OVER BIKE LANE. STRIPING MODIFICATIONS.
S2222	SS-025284	SOUTH VISTA AV	AVERIL RD	VISTA (SB) LN	8	1350-E3	Thursday	SAN YSIDRO	Prime	393	32	12576	75.46	0.9						7920	TYPE I/II. RAISE 1 SURVEY MONUMENT.
S2222	SS-025285	SOUTH VISTA AV	BLACKSHAW LN	AVERIL RD	8	1350-F3	Thursday	SAN YSIDRO	Residential	1018	28	28504	171.02	21.3		2	2			2500	TYPE I/II.
S2222	SS-025768	SULA WY	OMEGA DR	END	4	1310-F1	Thursday	SKYLINE-PARADISE HILLS	Residential	201	35	7035	42.21	7.59						2500	TYPE I/II.

Work Order Number	Segment ID	Street Name	Cross Street 1	Cross Street 2	CD	TB Map Page	Trash Day	Community Planning Area	Functional Classification	Survey Length (LF)	Survey Width (LF)	Survey Area (SF)	Crack Seal (LBS)	Base Mill / Pave Repair (TONS)	Hump Removal (LF)	Inlet Markings (EA)	Inlet Protection (EA)	Traffic Loops (EA)	Traffic Loops Location	ADT	Comments
S2222	SS-026061	SYLVY WY	OMEGA DR	END	4	1310-F1	Thursday	SKYLINE-PARADISE HILLS	Residential	313	33	10329	61.97	3.8		1	1			2500	TYPE I/II. RAISE 1 MANHOLE.
\$2222	SS-026282	TEQUILA WY	DAIRY MART RD	BOCA DEL TULE	8	1350-E2	Thursday	SAN YSIDRO	Residential	187	33	6171	37.03	5.39						2500	TYPE I/II.
S2222	SS-026283	TEQUILA WY	BOCA DEL TULE	ISLA DEL CAMPANERO	8	1350-E2	Thursday	SAN YSIDRO	Residential	398	33	13134	78.80	3.15 6.39						2500	TYPE I/II.
S2222	SS-026284	TEQUILA WY	ISLA DEL CAMPANERO	VIA ENCANTADORAS	8	1350-E2	Thursday	SAN YSIDRO	Residential	260	33	8580	51.48	2.77						2500	TYPE I/II.
S2222	SS-026454	THORNTON PL	KRENNING ST	END	4	1270-B7	Friday	EASTERN AREA	Residential	503	31	15593	93.56	1.32						2500	TYPE I/II.
S2222	SS-026523	TIMOTHY DR	FIEGER ST	55TH ST	4	1290-B1	Friday	EASTERN AREA	Residential	278	33	9174	55.04	17.05						2500	TYPE I/II.
S2222	SS-026525	TIMOTHY DR	PIROTTE DR	FIEGER ST	4	1290-B1	Friday	EASTERN AREA	Residential	382	33	12606	75.64	6.05 3.85						2500	TYPE I/II.
S2222	SS-026526	TIMOTHY DR	FIEGER ST	PIROTTE DR	4	1290-B1	Friday	EASTERN AREA	Residential	555	36	19980	119.88	5.36 3.96						2500	TYPE I/II. SPEED BUMP @ 5422.
S2222	SS-026535	TIPTON ST	63RD ST	RINCON ST	9	1270-D2	Friday	COLLEGE AREA	Residential	1047	33	34551	207.31	50.98		2	2			2500	TYPE I/II.
S2222	SS-026536	TIPTON ST	EWING ST	63RD ST	9	1270-D2	Friday	COLLEGE AREA	Residential	384	33	12672	76.03	23.92						2500	TYPE I/II.
S2222	SS-027719	VIA DEL TANIDO	BEGIN	CTE LORO	8	1350-E3	Thursday	SAN YSIDRO	Residential	399	34	13566	81.40	6.65						2500	TYPE I/II.
S2222	SS-027720	VIA DEL TANIDO	CTE LORO	VISTA (SB) LN	8	1350-E3	Thursday	SAN YSIDRO	Residential	247	33	8151	48.91			1	2			2500	TYPE I/II.
S2222	SS-027735	VIA ENCANTADORAS	BOCA DEL TULE	TEQUILA WY	8	1350-E2	Thursday	SAN YSIDRO	Residential	1075	33	35475	212.85	53.37						2500	TYPE I/II. RAISE 1 MANHOLE.
S2222	SS-027736	VIA ENCANTADORAS	TEQUILA WY	VISTA (SB) LN	8	1350-E3	Thursday	SAN YSIDRO	Residential	569	33	18777	112.66	43.08						2500	TYPE I/II.
S2222	SS-027737	VIA ENCANTADORAS	VISTA (SB) LN	END	8	1350-E3	Thursday	SAN YSIDRO	Residential	626	30	18780	112.68	4.36		1	1			2500	TYPE I/II.
S2222	SS-027775	VIA LAS CUMBRES	CIRRUS ST	CAM COSTANERO	2	1268-H3	Wednesday	LINDA VISTA	Major	1241	57	70737	424.42			1	1			17000	TYPE II/III. TYPE I OVER BIKE LANE. RAISE 1 MANHOLE. STRIPING MODIFICATIONS.
S2222	SS-027776	VIA LAS CUMBRES	FRIARS RD	CIRRUS ST	2	1268-G3	Wednesday	LINDA VISTA	Major	294	60	17640	105.84			1	1	5	@ FRIARS RD	10470	TYPE II/III. TYPE I OVER BIKE LANE. STRIPING MODIFICATIONS.
S2222	SS-027778	VIA LAS CUMBRES	LINDA VISTA RD	END	2	1268-H2	Wednesday	LINDA VISTA	Prime	3372	41	138252	829.51	3.38		5	4	11	@ LINDA VISTA RD	2860	TYPE II ONLY. TYPE I OVER BIKE LANE. STRIPING MODIFICATIONS.
S2222	SS-027779	VIA LAS CUMBRES	CAM COSTANERO	LINDA VISTA RD	2	1268-H2	Wednesday	LINDA VISTA	Major	880	61	53680	322.08					11	@ LINDA VISTA RD	17000	TYPE II/III. TYPE I OVER BIKE LANE. STRIPING MODIFICATIONS.
S2222	SS-027908	VIA TONGA	PICADOR BL	CALEB CT	8	1330-E7	Thursday	OTAY MESA-NESTOR	Local	196	28	5488	32.93	26.36	40			4	@ PICADOR BL	2500	TYPE I/II.
S2222	SS-028042	VISTA (SB) LN	VIA DEL TANIDO	CTE AMALIA	8	1350-E3	Thursday	SAN YSIDRO	Prime	268	37	9916	59.50	36.87						16000	TYPE I/II. RAISE 1 WATER VALVE.
S2222	SS-028044	VISTA (SB) LN	VIA LAS TONADAS	PEACEFUL CT	8	1350-E3	Thursday	SAN YSIDRO	Prime	403	37	14911	89.47	40.63						16000	TYPE I/II. RAISE 1 WATER VALVE.
S2222	SS-028689	WHITE SAGE LN	BRIDGEVIEW DR	CACTUSRIDGE ST	9	1289-G2	Thursday	CITY HEIGHTS	Local	271	30	8130	48.78							2500	TYPE I/II.
S2222	SS-028728	WIGHTMAN ST	MISSISSIPPI ST	LOUISIANA ST	3	1269-D5	Thursday	GREATER NORTH PARK	Residential	286	37	10582	63.49	35.85						2500	TYPE I/II.
S2222	SS-028729	WIGHTMAN ST	LOUISIANA ST	TEXAS ST	3	1269-D5	Thursday	GREATER NORTH PARK	Residential	292	37	10804	64.82	22.18						2500	TYPE I/II.
S2222	SS-028730	WIGHTMAN ST	TEXAS ST	ARIZONA ST	3	1269-D5	Thursday	GREATER NORTH PARK	Residential	295	40	11800	70.80	7.55						2500	TYPE I/II.
S2222	SS-028748	WIGHTMAN ST	ARIZONA ST	ARNOLD AV	3	1269-D5	Thursday	GREATER NORTH PARK	Residential	300	37	11100	66.60	6.71						2500	TYPE I/II.
S2222	SS-028749	WIGHTMAN ST	ARNOLD AV	VILLA TR	3	1269-D5	Thursday	GREATER NORTH PARK	Residential	308	40	12320	73.92	2.22		1	1			2500	TYPE I/II.
S2222	SS-028751	WIGHTMAN ST	VILLA TR	PERSHING AV	3	1269-D5	Thursday	GREATER NORTH PARK	Residential	33	38	1254	7.52	2.75						2500	TYPE I/II.
S2222	SS-028752	WIGHTMAN ST	PERSHING AV	28TH ST	3	1269-D5	Thursday	GREATER NORTH PARK	Residential	295	40	11800	70.80	1.27						2500	TYPE I/II.
S2222	SS-028759	WIGHTMAN ST	ALABAMA ST	MISSISSIPPI ST	3	1269-C5	Thursday	GREATER NORTH PARK	Residential	290	37	10730	64.38	30.65		2	2			2500	TYPE I/II.
S2222	SS-029061	WOODRIDGE WY	BROOKHAVEN RD	ROSEBUD LN	4	1290-G5	Thursday	SKYLINE-PARADISE HILLS	Residential	590	33	19470	116.82	4.22						2500	TYPE I/II.
S2222	SS-029062	WOODRIDGE WY	CAREYBROOK LN	BROOKHAVEN RD	4	1290-G5	Thursday	SKYLINE-PARADISE HILLS	Residential	290	33	9570	57.42							2500	TYPE I/II. RAISE 1 MANHOLE.
S2222	SS-029063	WOODRIDGE WY	HIGHTREE PL	CAREYBROOK LN	4	1290-G6	Thursday	SKYLINE-PARADISE HILLS	Residential	1002	33	33066	198.40							2500	TYPE I/II.
S2222	SS-029453	S 39TH ST	TEAK ST	HEMLOCK ST	9	1289-G5	Wednesday	SOUTHEASTERN SAN DIEGO	Residential	239	40	9560	57.36	15.84						2500	TYPE I/II.
S2222	SS-029454	S 39TH ST	HEMLOCK ST	T ST	9	1289-G5	Wednesday	SOUTHEASTERN SAN DIEGO	Residential	253	38	9614	57.68	25.32						2500	TYPE I/II. RAISE 1 MANHOLE.
S2222	SS-029460	S 39TH ST	FRANKLIN AV	OCEAN VIEW BL	9	1289-G5	Wednesday	SOUTHEASTERN SAN DIEGO	Residential	295	40	11800	70.80							2500	TYPE I/II.
S2222	SS-029461	S 39TH ST	OCEAN VIEW BL	TEAK ST	9	1289-G5	Wednesday	SOUTHEASTERN SAN DIEGO	Residential	331	40	13240	79.44	13.86						2500	TYPE I/II.
S2222	SS-029462	S 39TH ST	T ST	FLORENCE ST	9	1289-G5	Wednesday	SOUTHEASTERN SAN DIEGO	Residential	368	37	13616	81.70	59.94		1	1			2500	TYPE I/II.
S2222	SS-029849	W IVY ST	FRONT ST	ALBATROSS ST	3	1289-A1	Wednesday	UPTOWN	Residential	232	50	11600	69.60	14.61		1	1			2500	TYPE I/II.
S2222	SS-029850	W IVY ST	ALBATROSS ST	BRANT ST	3	1289-A1	Wednesday	UPTOWN	Residential	230	51	11730	70.38	7.95						2500	TYPE I/II.
52222	SS-029851	W IVY ST	01ST AV	FRONT ST	3	1289-A1	Wednesday	UPTOWN	Residential	231	52	12012	72.07	14.86		1	1			2500	TYPE I/II.
\$2222	SS-029852	W IVY ST	BRANT ST	UNION ST	3	1289-A1	Wednesday	UPTOWN	Residential	223	51	11373	68.24	39.88	1					2500	TYPE I/II.
\$2222	SS-030329	TWINING AV	PALM (SB) AV	COLEMAN AV	8	1330-F7	Thursday	OTAY MESA-NESTOR	Prime	227	37	8399	50.39	56.22						2500	TYPE I/II.
\$2222	SS-030330	TWINING AV	COLEMAN AV	COLEMAN CT	8	1330-F7	Thursday	OTAY MESA-NESTOR	Prime	381	37	14097	84.58	48.1	1					2500	TYPE I/II. SPEED BUMP @ 760. NEAR SCHOOL.
S2222	SS-030331	TWINING AV	COLEMAN CT	COLDWELL LN	8	1330-F7	Thursday	OTAY MESA-NESTOR	Prime	367	37	13579	81.47	50.87						2500	TYPE I/II. SPEED BUMP @ 816. NEAR SCHOOL.

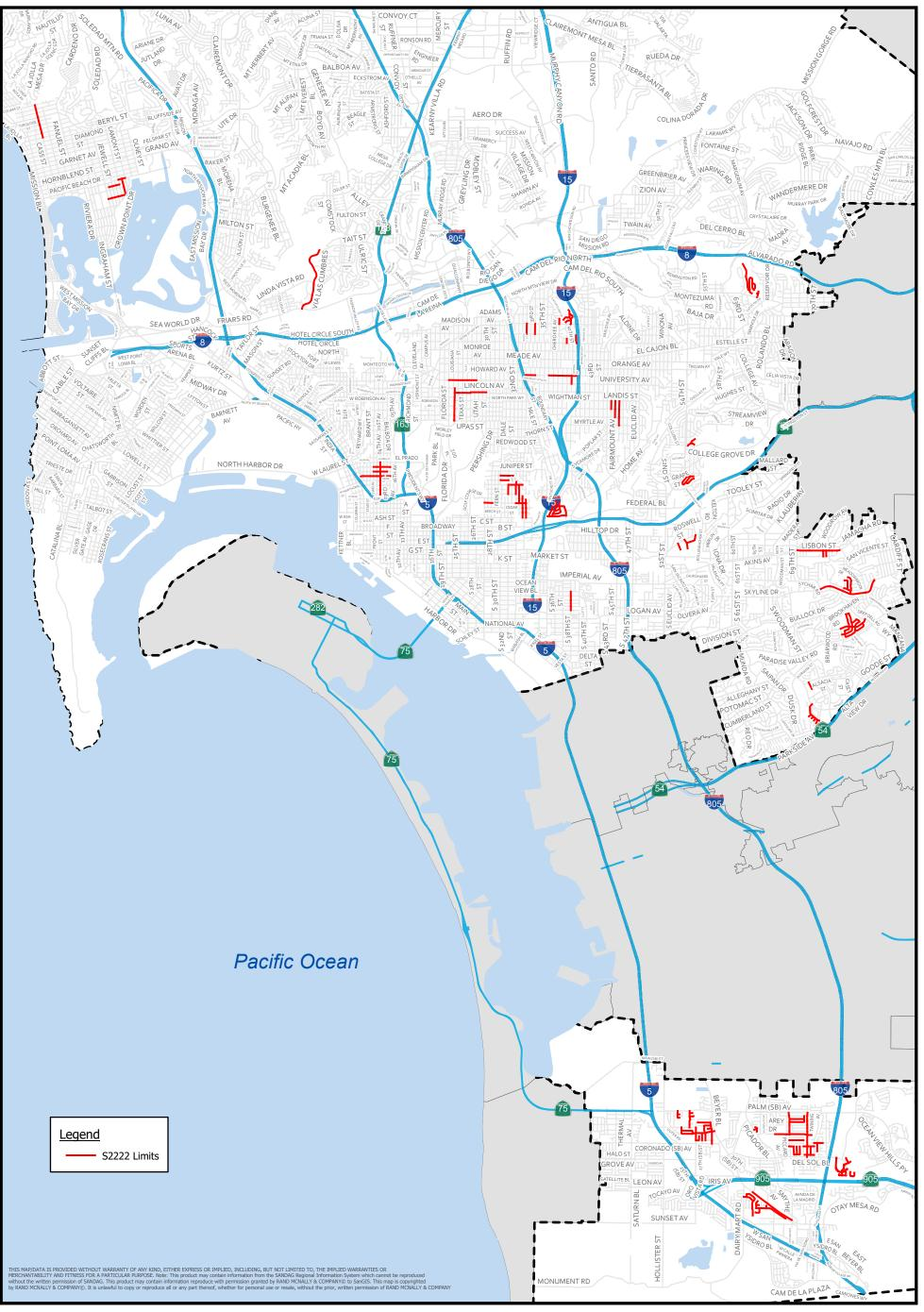
Work Order Number	Segment ID	Street Name	Cross Street 1	Cross Street 2	CD	TB Map Page	Trash Day	Community Planning Area	Functional Classification	Survey Length (LF)	Survey Width (LF)	Survey Area (SF)	Crack Seal (LBS)	Base Repair (TONS)	Mill / Pave (TONS)	Hump Removal (LF)	Inlet Markings (EA)	Inlet Protection (EA)	Traffic Loops (EA)	Traffic Loops Location	ADT	Comments
S2222	SS-030332	TWINING AV	COLDWELL LN	DAVES WY	8	1330-F7	Thursday	OTAY MESA-NESTOR	Prime	254	37	9398	56.39		21.65						2500	TYPE I/II. NEAR SCHOOL.
S2222	SS-030333	TWINING AV	DAVES WY	DEBBYANN PL	8	1330-F7	Thursday	OTAY MESA-NESTOR	Prime	314	37	11618	69.71		16.08						2500	TYPE I/II. NEAR SCHOOL.
S2222	SS-030334	TWINING AV	DEBBYANN PL	AREY DR	8	1330-F7	Thursday	OTAY MESA-NESTOR	Prime	292	37	10804	64.82		7.13						2500	TYPE I/II. SPEED BUMP @ 4105.
S2222	SS-030335	TWINING AV	AREY DR	KIMSUE WY	8	1350-F1	Thursday	OTAY MESA-NESTOR	Prime	921	37	34077	204.46		1.32						610	TYPE I/II.
S2222	SS-030336	TWINING AV	KIMSUE WY	ENERO ST	8	1350-F1	Thursday	OTAY MESA-NESTOR	Prime	680	37	25160	150.96								2500	TYPE I/II.
S2222	SS-030337	TWINING AV	ENERO ST	DEL SOL BL	8	1350-F1	Thursday	OTAY MESA-NESTOR	Prime	125	37	4625	27.75		4.09						2500	TYPE I/II.
S2222	SS-031227	RIVIERA SUMMIT RD	CASA NOVA CT	DEL SOL BL	8	1350-H1	Thursday	OTAY MESA	Residential	191	30	5730	34.38		2.22		2	2			2500	TYPE I/II.
S2222	SS-031228	RIVIERA SUMMIT RD	BEGIN	CASA NOVA CT	8	1350-H1	Thursday	OTAY MESA	Residential	250	48	12000	72.00		6.34						2500	TYPE I/II.
S2222	SS-031229	CASA NOVA CT	BEGIN	RIVIERA SUMMIT RD	8	1350-H1	Thursday	OTAY MESA	Residential	482	39	18798	112.79		3.75						2500	TYPE I/II.
S2222	SS-031230	RIVIERA POINTE ST	DEL SOL BL	DEL SOL BL	8	1350-H2	Thursday	OTAY MESA	Residential	818	30	24540	147.24		4.28		2	2			2500	TYPE I/II.
S2222	SS-031231	RIVIERA SUMMIT RD	DEL SOL BL	CASA DEL SOL CT	8	1350-H1	Thursday	OTAY MESA	Residential	121	30	3630	21.78								2500	TYPE I/II.
S2222	SS-031232	RIVIERA SUMMIT RD	CASA DEL SOL CT	RIVIERA SHORES ST	8	1350-H1	Thursday	OTAY MESA	Residential	667	30	20010	120.06				2	2			2500	TYPE I/II.
S2222	SS-031233	RIVIERA SUMMIT RD	RIVIERA SHORES ST	PACIFIC RIVIERA WY	8	1350-H2	Thursday	OTAY MESA	Residential	230	30	6900	41.40				2	2			2500	TYPE I/II. RAISE 1 WATER VALVE.
S2222	SS-031235	RIVIERA SHORES ST	PACIFIC RIVIERA WY	DEL SOL BL	8	1350-H1	Thursday	OTAY MESA	Residential	221	37	8177	49.06								2500	TYPE I/II.
S2222	SS-031236	RIVIERA SHORES ST	RIVIERA SUMMIT RD	PACIFIC RIVIERA WY	8	1350-H1	Thursday	OTAY MESA	Residential	284	37	10508	63.05								2500	TYPE I/II.
S2222	SS-031237	RIVIERA SHORES ST	DEL SOL BL	RIVIERA SUMMIT RD	8	1350-G1	Thursday	OTAY MESA	Residential	1464	37	54168	325.01	18.14	17.87		2	2			2500	TYPE I/II. RAISE 1 WATER VALVE. RAISE 1 MANHOLE.
S2222	SS-031238	PACIFIC RIVIERA WY	RIVIERA SUMMIT RD	RIVIERA SHORES ST	8	1350-H2	Thursday	OTAY MESA	Residential	686	30	20580	123.48		14.49		1	1			2500	TYPE I/II.
S2222	SS-031239	PACIFIC RIVIERA WY	BEGIN	RIVIERA SUMMIT RD	8	1350-G2	Thursday	OTAY MESA	Residential	328	44	14432	86.59								2500	TYPE I/II.
S2222	SS-031455	CTE AMALIA	VISTA (SB) LN	END	8	1350-E3	Thursday	SAN YSIDRO	Prime	698	40	27920	167.52					1			16000	TYPE I/II.
S2222	SS-031456	PEACEFUL CT	BEGIN	VISTA (SB) LN	8	1350-E3	Thursday	SAN YSIDRO	Residential	193	28	5404	32.42								16000	TYPE I/II.
S2222	SS-031718	VISTA (SB) LN	CTE AMALIA	VIA LAS TONADAS	8	1350-E3	Thursday	SAN YSIDRO	Prime	157	37	5809	34.85		24.5						16000	TYPE I/II. RECONSTRUCT 1 SURVEY MONUMENT. RAISE 1 MANHOLE.
S2222	SS-031719	VISTA (SB) LN	PEACEFUL CT	SOUTH VISTA AV	8	1350-E3	Thursday	SAN YSIDRO	Prime	306	38	11628	69.77		30.73						16000	TYPE I/II. RAISE 3 WATER VALVES.

APPENDIX H

OVERALL LOCATION MAP



Slurry Seal Group 2222



IO: 21005049 COUNCIL DISTRICT: 2, 3, 4, 8, & 9

Date: 4/28/2022 Slurry Seal Group 2222 K-22-2111-DBB-3 COMMUNITY NAME: Balboa Park, City Heights, College Area, Eastern Area, Encanto, Greater Golden Hill, Greater North Park, Linda Vista, Normal Heights, Otay Mesa, Otay Mesa-Nestor, Pacific Beach, Peninsula, San Ysidro, Skyline-Paradise Hills, Southeastern San Diego, and Uptown.





APPENDIX I

RESURFACING LIMIT MAPS





SENIOR ENGINEER

Joshua Lahmann



3/31



619-527-8074

PROJECT MANAGER PROJECT ENGINEER RESIDENT ENGINEER Aida Vance Dylan Kachi Natalia Torres 619-527-7466

619-527-8044





619-527-8074 619-527-7466

PROJECT MANAGER PROJECT ENGINEER RESIDENT ENGINEER Aida Vance Dylan Kachi Natalia Torres 619-527-8044





619-527-8074 619-527-7466

PROJECT MANAGER PROJECT ENGINEER RESIDENT ENGINEER Aida Vance Dylan Kachi Natalia Torres 619-527-8044

SLURRY SEAL GROUP 2222

CD: 3 COMMUNITY: NORMAL HEIGHTS



Slurry Seal Group 2222 K-22-2111-DBB-3

124 | Page



125 | Page



619-527-8074 619-527-7466

PROJECT MANAGER PROJECT ENGINEER RESIDENT ENGINEER Aida Vance Dylan Kachi Natalia Torres 619-527-8044





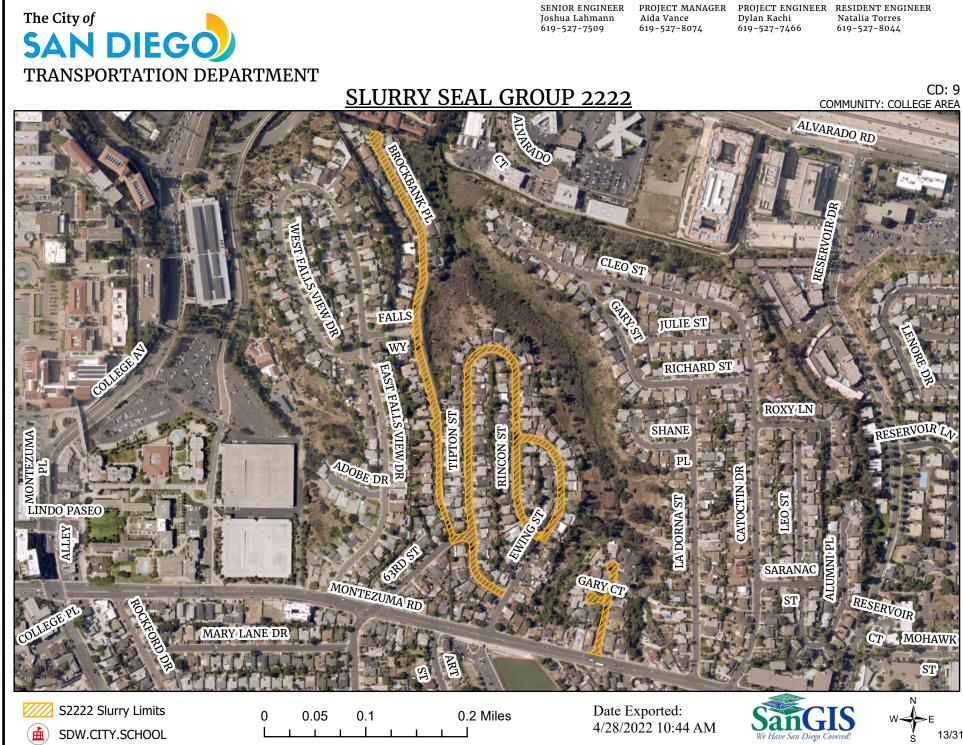
The City of	SENIOR ENGINEER PROJECT MANAGER PROJECT ENGINEER RESIDENT ENGINEER Joshua Lahmann Aida Vance Dylan Kachi Natalia Torres 619-527-7509 619-527-8074 619-527-7466 619-527-8044
TRANSPORTATION DEPARTMENT <u>SLURRY SEAL</u>	CD: 3 COMMUNITY: UPTOWN
W MAPLEST E WLAUREL ST	LAUREL ST EL PRADO
W,KALMIA ST	KALMIA ST
LINER ST WJUNIPER ST	JUNIPER ST JUNIPER RD
WIVY ST A	IVYST
	03RD AV 05TH AV 06TH AV
WHAWTHORN ST O O	HAWTHORN ST
	E
W GRAPE ST	GRAPE ST HILE THE CONTRACT OF THE CONTRACT.
	FIR ST
WEIR ST BEAST	
WELM A	
S2222 Slurry Limits 0 0.05 0.1 0.2 Mile	
SDW.CITY.SCHOOL	4/28/2022 10.44 AIVI We Have San Diego Covered! \$ 10/31

THIS MAPIDATA IS PROVIDED WITHOUT WARRANTY OF ANY KIND. EITHER EXPRESS OR IMPLIED, INCLUDING, BUT NOT LIMITED TO, THE IMPLIED WARRANTES OR A PARTICULAR PURPOSE. Noie: This produce may contain information from the SANDAG Regional information System which cannot be reproduced without the writem permission of SANDAG. This produce in may contain information reproduce with permission granted by RAND MCNALLY & COMPANY®. It is unlawful to copy or reproduce all or any part therof, whether for personal use or resale, without the prior, written permission of RAND MCNALLY & COMPANY®. It is unlawful to copy or reproduce all or any part therof, whether for personal use or resale, without the prior, written permission of RAND MCNALLY & COMPANY®.



THIS MAP/DATA IS PROVIDED WITHOU MERCHANTABILITY AND FITNESS FOR without the written permission of SANDAG by RAND MCNALLY & COMPANY®. It is t WARRANTY OF ANY 9 all or any EITHER EXPRESS OR IMPI tor pe IED, INCLUDING, information from sonal BUI LIMITED TO, THE IMPL AG Regional Information JED WARRANTIES OF System which cannot b vhich cannot be reproduced This map is copyrighted of RAND MCNALLY & COMPANY





AND Lote: ch cannot be reproduced is map is copyrighted RAND MCNALLY & COMPANY



SENIOR ENGINEER

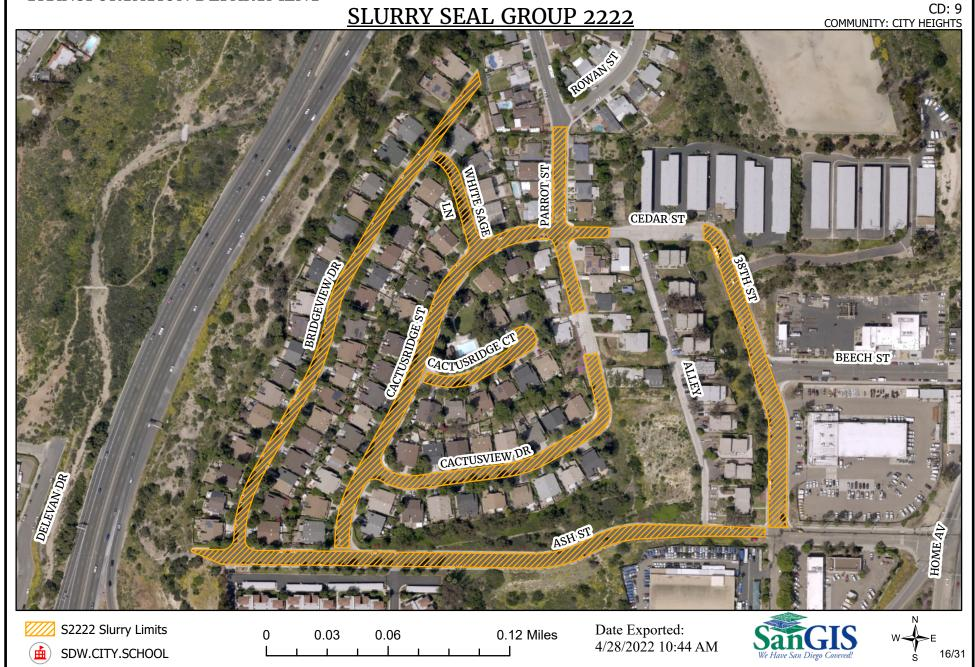




SENIOR ENGINEER Joshua Lahmann 619-527-7509 619-527-8074

619-527-7466

PROJECT MANAGER PROJECT ENGINEER RESIDENT ENGINEER Aida Vance Dylan Kachi Natalia Torres 619-527-8044







THIS MAP/DATA IS PROVIDED WITHOUT WARRANTY OF ANY KIND, EITHER EXPRESS OR IMPLIED, INCLUDING, BUT NOT LIMITED TO, MERCHANTABILITY AND FITNESS FOR A PARTICULAR PURPOSE. Note: This product may contain information from the SANDAG Regional without the writen permission granted by RAND MCNALLY & CON by RAND MCNALLY & COMPANY©. It is unlawful to copy or reproduce all or any part therof, whether for personal use or resale, without the prior by RAND MCNALLY & COMPANY©. It is unlawful to copy or reproduce all or any part therof, whether for personal use or resale, without the prior by RAND MCNALLY & COMPANY©. THE IMPI IED WARRANTIES OR System which cannot be reproduced SanGIS. This map is copyrighted rmission of RAND MCNALLY & COMPANY



PROJECT MANAGER PROJECT ENGINEER RESIDENT ENGINEER Aida Vance Dylan Kachi Natalia Torres SENIOR ENGINEER Joshua Lahmann 619-527-7509 619-527-8074 619-527-7466

619-527-8044

CD: 4



THIS MAP/DATA IS PROVIDED WITHOUT W MERCHANTABILITY AND FITNESS FOR A P without the written permission of SANDAG. Th by RAND MCNALLY & COMPANY®. It is unlar WARRANTY OF ANY KIND, EITHER EXPRESS OR IMPLIED, INCLUDING, BUT NOT LIMITED TO, THE IMPLIED WARRANTIES OR PARTICULAR PURPOSE. Note: This product may contain information from the SANDAG Regional Information System which cannot be reproduced This product may contain information reproduce with permission granted by RAND MCNALLY & COMPANY® to SANGIS. This map is copyrighted lawful to copy or reproduce all or any part therof, whether for personal use or resale, without the prior, written permission of RAND MCNALLY & COMPANY



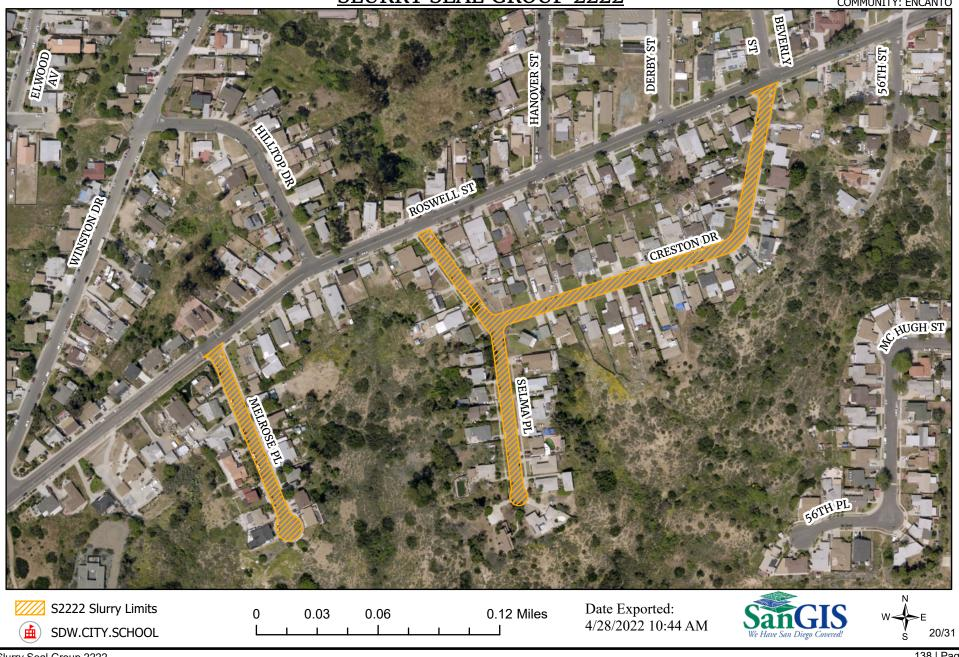
SENIOR ENGINEER Joshua Lahmann 619-527-7509 619-527-8074

619-527-7466

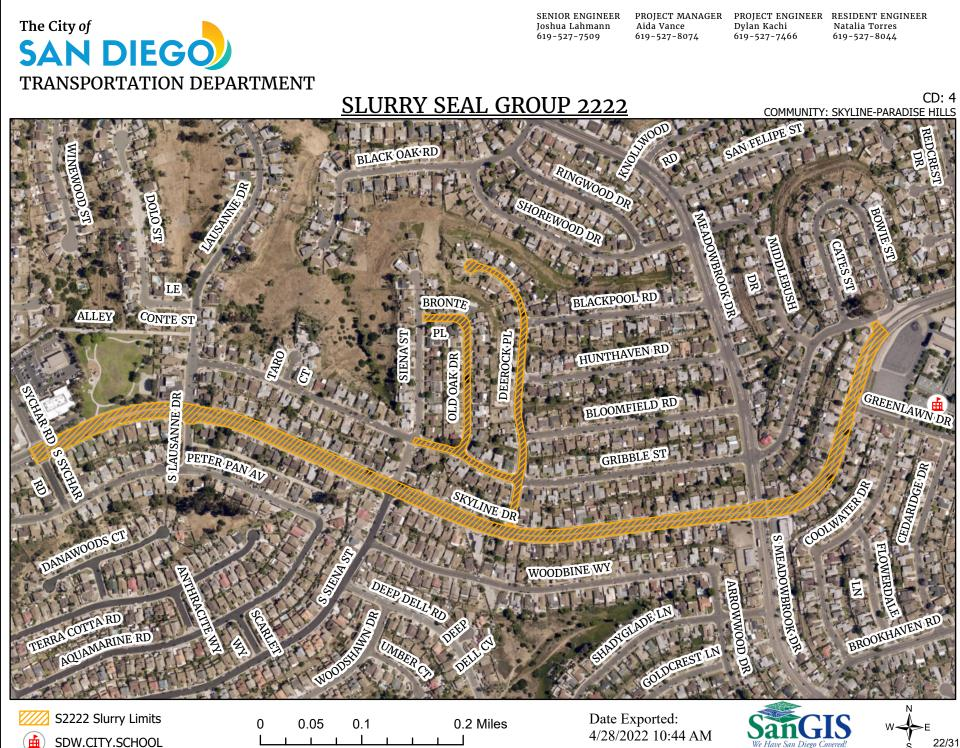
PROJECT MANAGER PROJECT ENGINEER RESIDENT ENGINEER Aida Vance Dylan Kachi Natalia Torres 619-527-8044

SLURRY SEAL GROUP 2222

CD: 4 COMMUNITY: ENCANTO







140 | Page





SENIOR ENGINEER Joshua Lahmann 619-527-7509 619-527-8074

PROJECT MANAGER PROJECT ENGINEER RESIDENT ENGINEER Aida Vance Dylan Kachi Natalia Torres 619-527-7466

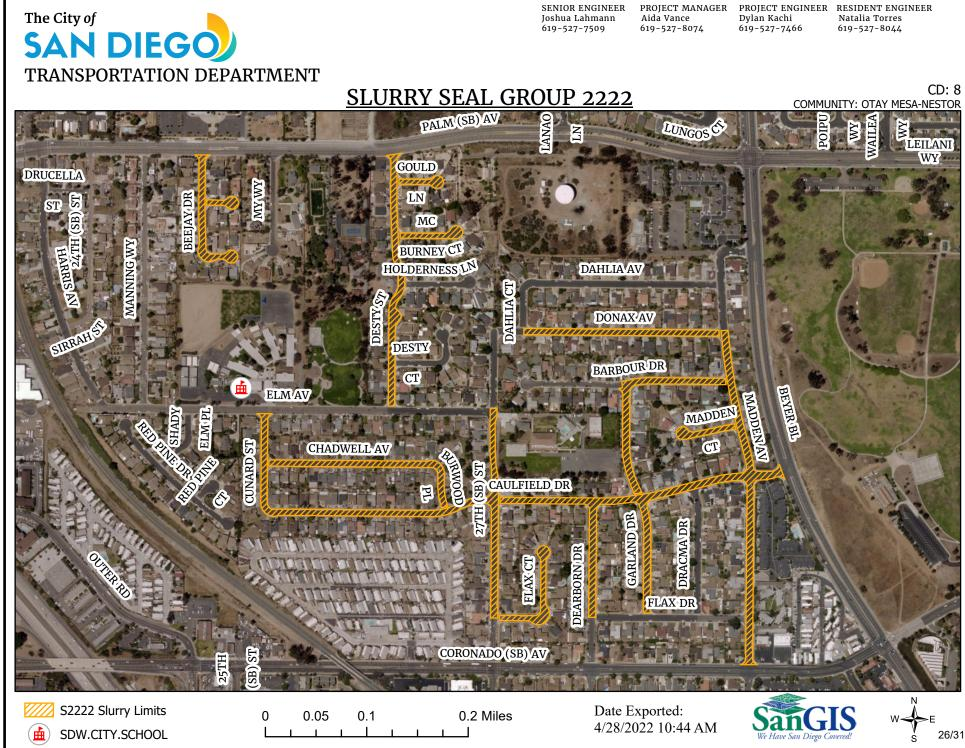
619-527-8044

CD: 4





RAND MCNALLY & AP/DATA IS PROVI ROVIDED WIT AND FITNESS mission of SAN COMPANY®. WITHOUT D, INCLUE ch cannot be reproduced is map is copyrighted RAND MCNALLY & COMPANY



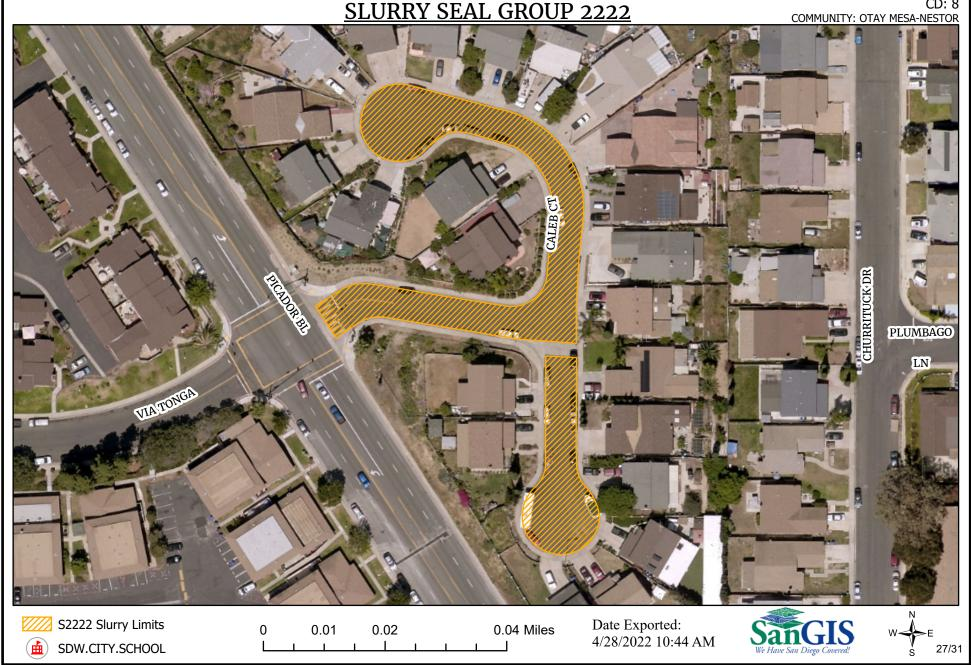


PROJECT MANAGER Aida Vance SENIOR ENGINEER Joshua Lahmann 619-527-7509 619-527-8074

619-527-7466

PROJECT ENGINEER RESIDENT ENGINEER Dylan Kachi Natalia Torres 619-527-8044

CD: 8










SENIOR ENGINEER Joshua Lahmann 619-527-7509 619-527-8074

619-527-7466

PROJECT MANAGER PROJECT ENGINEER RESIDENT ENGINEER Aida Vance Dylan Kachi Natalia Torres 619-527-8044

CD: 8





APPENDIX J

PROJECT STREET LIST

| Work Order
 |

 | | | |
 |
 | | | Functional |

--
--|--|---

--
--|--|--|--|
| Number
 | Segment ID

 | Street Name | Cross Street 1 | Cross Street 2 | CD
 | TB Map Page
 | Trash Day | Community | Classification |
| \$2222
\$2222
 | SS-000082
SS-000083

 | 03RD AV
03RD AV | KALMIA ST
JUNIPER ST | LAUREL ST
KALMIA ST | 3
 | 1289-A1
1289-A1
 | Wednesday
Wednesday | UPTOWN
UPTOWN | Residential
Residential |
| S2222
 | SS-000084

 | 03RD AV | IVY ST | JUNIPER ST | 3
 | 1289-A1
 | Wednesday | UPTOWN | Residential |
| S2222
 | SS-000085

 | 03RD AV | HAWTHORN ST | IVY ST | 3
 | 1289-A1
 | Wednesday | UPTOWN | Residential |
| \$2222
\$2222
 | SS-000086
SS-000087

 | 03RD AV
03RD AV | GRAPE ST
FIR ST | HAWTHORN ST
GRAPE ST | 3
 | 1289-A1
1289-A2
 | Wednesday
Wednesday | UPTOWN
UPTOWN | Residential
Residential |
| S2222
 | SS-000088

 | 03RD AV | ELM ST | FIR ST | 3
 | 1289-A2
 | Wednesday | UPTOWN | Collector |
| S2222
 | SS-000548

 | 27TH (SB) ST | ELM AV | CAULFIELD DR | 8
 | 1330-C7
 | Thursday | OTAY MESA-NESTOR | Residential |
| \$2222
\$2222
 | SS-000549
SS-000708

 | 27TH (SB) ST
31ST ST | CAULFIELD DR
ELM ST | FLAX CT
GRAPE ST | 8
 | 1350-C1
1289-E1
 | Thursday
Thursday | OTAY MESA-NESTOR
GREATER GOLDEN HILL | Residential
Residential |
| S2222
 | SS-000755

 | 32ND ST | ELM ST | GRAPE ST | 3
 | 1289-E1
 | Thursday | GREATER GOLDEN HILL | Residential |
| S2222
 | SS-000769

 | 32ND ST | GRAPE ST | HAWTHORN ST | 3
 | 1289-E1
 | Thursday | GREATER GOLDEN HILL | Residential |
| \$2222
\$2222
 | SS-000810
SS-000811

 | 33RD ST
33RD ST | DATE ST
CEDAR ST | END
DATE ST | 3
 | 1289-F2
1289-F2
 | Thursday
Thursday | GREATER GOLDEN HILL
GREATER GOLDEN HILL | Residential
Residential |
| \$2222
 | SS-000812

 | 33RD ST | BEECH ST | CEDAR ST | 3
 | 1289-F2
 | Thursday | GREATER GOLDEN HILL | Residential |
| \$2222
\$2222
 | SS-000813

 | 33RD ST | ASH ST | BEECH ST | 3
 | 1289-F2
 | Thursday | GREATER GOLDEN HILL | Residential |
| \$2222
\$2222
 | SS-000814
SS-000823

 | 33RD ST
33RD ST | A ST
MADISON AV | ASH ST
ADAMS AV | 3
 | 1289-F2
1269-F3
 | Thursday
Friday | GREATER GOLDEN HILL
NORMAL HEIGHTS | Residential
Residential |
| S2222
 | SS-000854

 | 34TH ST | MADISON AV | ADAMS AV | 3
 | 1269-F3
 | Friday | NORMAL HEIGHTS | Residential |
| S2222
 | SS-000920

 | 38TH ST | MONROE AV | MADISON AV | 3
 | 1269-G4
 | Friday | NORMAL HEIGHTS | Residential |
| \$2222
\$2222
 | SS-000931
SS-000932

 | 38TH ST
38TH ST | BEECH ST
ASH ST | CEDAR ST
BEECH ST | 9
 | 1289-G2
1289-G2
 | Thursday | CITY HEIGHTS
CITY HEIGHTS | Residential
Local |
| S2222
 | SS-000937

 | 39TH ST | CIRCLE DR | END | 3
 | 1269-G3
 | Friday | NORMAL HEIGHTS | Residential |
| \$2222
 | SS-000938

 | 39TH ST | BELMONT AV | CIRCLE DR | 3
 | 1269-G3
 | Friday | NORMAL HEIGHTS | Residential |
| \$2222
\$2222
 | SS-000939
SS-000940

 | 39TH ST
39TH ST | CIRCLE DR
MERIVALE AV | BELMONT AV
CIRCLE DR | 3
 | 1269-G3
1269-G3
 | Friday
Friday | NORMAL HEIGHTS
NORMAL HEIGHTS | Residential
Residential |
| \$2222
\$2222
 | SS-000940

 | 39TH ST | ADAMS AV | MERIVALE AV | 3
 | 1269-G3
 | Friday | NORMAL HEIGHTS | Residential |
| \$2222
\$2222
 | SS-000947

 | 39TH ST | UNIVERSITY AV | POLK AV | 9
 | 1269-G5
 | Friday | CITY HEIGHTS | Collector |
| \$2222
\$2222
 | SS-000970
SS-001055

 | 40TH ST
44TH ST | MONROE AV
DWIGHT ST | MADISON AV
LANDIS ST | 3
9
 | 1269-G4
1269-H6
 | Friday
Friday | NORMAL HEIGHTS
CITY HEIGHTS | Collector
Residential |
| S2222
 | SS-001076

 | 45TH ST | DWIGHT ST | LANDIS ST | 9
 | 1269-J6
 | Friday | CITY HEIGHTS | Residential |
| S2222
 | SS-001077

 | 45TH ST | MYRTLE AV | DWIGHT ST | 9
 | 1269-J6
 | Friday | CITY HEIGHTS | Residential |
| \$2222
\$2222
 | SS-001078
SS-001449

 | 45TH ST
63RD ST | THORN ST
BROCKBANK PL | MYRTLE AV
TIPTON ST | 9
 | 1269-J6
1270-D2
 | Friday
Friday | CITY HEIGHTS
COLLEGE AREA | Residential
Residential |
| \$2222
\$2222
 | SS-001449
SS-001951

 | ALABAMA ST | WIGHTMAN ST | UNIVERSITY AV | 3
 | 1269-C5
 | Thursday | GREATER NORTH PARK | Residential |
| S2222
 | SS-001952

 | ALABAMA ST | ROBINSON AV | WIGHTMAN ST | 3
 | 1269-C6
 | Thursday | GREATER NORTH PARK | Residential |
| S2222
S2222
 | SS-001953
SS-001954

 | ALABAMA ST
ALABAMA ST | LANDIS ST
CYPRESS AV | ROBINSON AV
LANDIS ST | 3
 | 1269-C6
1269-C6
 | Thursday
Thursday | GREATER NORTH PARK
GREATER NORTH PARK | Residential
Residential |
| \$2222
\$2222
 | SS-001954
SS-001955

 | ALABAMA ST
ALABAMA ST | DWIGHT ST | CYPRESS AV | 3
 | 1269-C6
 | Thursday | GREATER NORTH PARK | Residential |
| S2222
 | SS-001956

 | ALABAMA ST | MYRTLE AV | DWIGHT ST | 3
 | 1269-C6
 | Thursday | GREATER NORTH PARK | Residential |
| \$2222
\$2222
 | SS-001957
SS-001958

 | ALABAMA ST
ALABAMA ST | UPAS ST
UPAS ST | MYRTLE AV
UPAS ST | 3
 | 1269-C6
1269-C6
 | Thursday
Thursday | GREATER NORTH PARK
BALBOA PARK | Residential
Residential |
| \$2222
 | SS-001558

 | AREY DR | DARWIN PL | PICCARD AV | 8
 | 1330-F7
 | Thursday | OTAY MESA-NESTOR | Residential |
| \$2222
 | SS-002674

 | AREY DR | NORSTAD ST | DARWIN PL | 8
 | 1330-F7
 | Thursday | OTAY MESA-NESTOR | Residential |
| \$2222
\$2222
 | SS-002675
SS-002677

 | AREY DR
AREY DR | PICCARD AV
TWINING AV | TWINING AV
END | 8
 | 1330-F7
1330-F7
 | Thursday
Thursday | OTAY MESA-NESTOR
OTAY MESA-NESTOR | Residential
Residential |
| \$2222
 | SS-002710

 | ARISTOTLE DR | OMEGA DR | END | 4
 | 1310-F1
 | Thursday | SKYLINE-PARADISE HILLS | Residential |
| \$2222
 | SS-002887

 | ASH ST | BEGIN | BRIDGEVIEW DR | 9
 | 1289-F2
 | Thursday | CITY HEIGHTS | Local |
| \$2222
\$2222
 | SS-002888
SS-002889

 | ASH ST
ASH ST | BRIDGEVIEW DR | CACTUSRIDGE ST | 9
 | 1289-G2
 | Thursday | CITY HEIGHTS | Local |
| JLLLL
 |

 | | | | 0
 | 1280-62
 | | CITY HEIGHTS | |
|
 |

 | | CACTUSRIDGE ST
ELM ST | 38TH ST
GRAPE ST | 9
 | 1289-G2
1289-F1
 | Thursday | CITY HEIGHTS
GREATER GOLDEN HILL | Residential
Residential |
| \$2222
\$2222
 | SS-003486
SS-003487

 | BANCROFT ST
BANCROFT ST | ELM ST
DATE ST | GRAPE ST
ELM ST | 3
 | 1289-F1
1289-F2
 | Thursday
Thursday | GREATER GOLDEN HILL
GREATER GOLDEN HILL | Residential
Residential |
| \$2222
\$2222
\$2222
\$2222
 | SS-003486
SS-003487
SS-003488

 | BANCROFT ST
BANCROFT ST
BANCROFT ST | ELM ST
DATE ST
CEDAR ST | GRAPE ST
ELM ST
DATE ST | 3
3
3
 | 1289-F1
1289-F2
1289-F2
 | Thursday
Thursday | GREATER GOLDEN HILL
GREATER GOLDEN HILL
GREATER GOLDEN HILL | Residential
Residential
Residential |
| \$2222
\$2222
 | SS-003486
SS-003487

 | BANCROFT ST
BANCROFT ST | ELM ST
DATE ST | GRAPE ST
ELM ST | 3
 | 1289-F1
1289-F2
 | Thursday | GREATER GOLDEN HILL
GREATER GOLDEN HILL | Residential
Residential |
| S2222
S2222
S2222
S2222
S2222
S2222
S2222
S2222
 | SS-003486
SS-003487
SS-003488
SS-003560
SS-003641
SS-003886

 | BANCROFT ST
BANCROFT ST
BANCROFT ST
BARBOUR DR
BATEMAN AV
BEEJAY DR | ELM ST
DATE ST
CEDAR ST
GARLAND DR
PICCARD AV
PALM (SB) AV | GRAPE ST
ELM ST
DATE ST
MADDEN AV
PETERLYNN DR
SANTA CHRISTINA CT | 3
3
3
8
8
8
 | 1289-F1
1289-F2
1289-F2
1330-C7
1350-F1
1330-B7
 | Thursday
Thursday
Thursday
Thursday
Thursday | GREATER GOLDEN HILL
GREATER GOLDEN HILL
GREATER GOLDEN HILL
OTAY MESA-NESTOR
OTAY MESA-NESTOR
OTAY MESA-NESTOR | Residential
Residential
Local
Residential
Residential |
| S2222
S2222
S2222
S2222
S2222
S2222
S2222
S2222
S2222
S2222
 | SS-003486
SS-003487
SS-003488
SS-003560
SS-003641
SS-003886
SS-003887

 | BANCROFT ST
BANCROFT ST
BANCROFT ST
BARBOUR DR
BATEMAN AV
BEEJAY DR
BEEJAY DR | ELM ST
DATE ST
CEDAR ST
GARLAND DR
PICCARD AV
PALM (SB) AV
SANTA CHRISTINA CT | GRAPE ST
ELM ST
DATE ST
MADDEN AV
PETERLYNN DR
SANTA CHRISTINA CT
END | 3
3
8
8
8
8
8
 | 1289-F1
1289-F2
1330-C7
1350-F1
1330-B7
1330-B7
 | Thursday
Thursday
Thursday
Thursday
Thursday
Thursday | GREATER GOLDEN HILL
GREATER GOLDEN HILL
GREATER GOLDEN HILL
OTAY MESA-NESTOR
OTAY MESA-NESTOR
OTAY MESA-NESTOR
OTAY MESA-NESTOR | Residential
Residential
Local
Residential
Residential
Residential |
| S2222
S2222
S2222
S2222
S2222
S2222
S2222
S2222
 | SS-003486
SS-003487
SS-003488
SS-003560
SS-003641
SS-003886

 | BANCROFT ST
BANCROFT ST
BANCROFT ST
BARBOUR DR
BATEMAN AV
BEEJAY DR | ELM ST
DATE ST
CEDAR ST
GARLAND DR
PICCARD AV
PALM (SB) AV | GRAPE ST
ELM ST
DATE ST
MADDEN AV
PETERLYNN DR
SANTA CHRISTINA CT | 3
3
3
8
8
8
 | 1289-F1
1289-F2
1289-F2
1330-C7
1350-F1
1330-B7
 | Thursday
Thursday
Thursday
Thursday
Thursday | GREATER GOLDEN HILL
GREATER GOLDEN HILL
GREATER GOLDEN HILL
OTAY MESA-NESTOR
OTAY MESA-NESTOR
OTAY MESA-NESTOR | Residential
Residential
Local
Residential
Residential |
| \$2222 \$2222 \$2222 \$2222 \$2222 \$2222 \$2222 \$2222 \$2222 \$2222 \$2222 \$2222 \$2222 \$2222 \$2222 \$2222 \$2222 \$2222 \$2222
 | \$\$-003486
\$\$-003487
\$\$-003488
\$\$-003660
\$\$-003886
\$\$-003886
\$\$-003887
\$\$-003887
\$\$-003887
\$\$-003952
\$\$-004191
\$\$-004192

 | BANCROFT ST
BANCROFT ST
BANCROFT ST
BARBOUR DR
BATEMAN AV
BEELAY DR
BEELAY DR
BEELMONT AV
BEFLR BL
BEYER BL | ELM ST
DATE ST
CEDAR ST
GARLAND DR
PICCARD AV
PALM (SB) AV
SANTA CHRISTINA CT
EAST MTN VIEW DR
PRECISION PARK LN
DEL SUR BL | GRAPE ST
ELM ST
DATE ST
MADDEN AV
PETERLYNN DR
SANTA CHRISTINA CT
END
39TH ST
DEL SUR BL
SMYTHE AV | 3
3
8
8
8
8
3
3
8
8
8
8
8
8
8
8
8
8
8
8
 | 1289-F1
1289-F2
1289-F2
1330-C7
1350-F1
1330-B7
1330-B7
1269-G3
1350-F2
1350-F2
1350-F3
 | Thursday
Thursday
Thursday
Thursday
Thursday
Friday
Thursday
Thursday | GREATER GOLDEN HILL
GREATER GOLDEN HILL
GREATER GOLDEN HILL
OTAY MESA-NESTOR
OTAY MESA-NESTOR
OTAY MESA-NESTOR
OTAY MESA-NESTOR
NORMAL HEIGHTS
SAN YSIDRO
SAN YSIDRO | Residential
Residential
Local
Residential
Residential
Residential
Residential
Major
Major |
| \$2222
\$2222
\$2222
\$2222
\$2222
\$2222
\$2222
\$2222
\$2222
\$2222
\$2222
\$2222
\$2222
 | SS-003486
SS-003487
SS-003488
SS-003660
SS-003661
SS-003886
SS-003887
SS-003952
SS-004191
SS-004192
SS-004192

 | BANCROFT ST
BANCROFT ST
BANCROFT ST
BARBOUR DR
BAEBOUR DR
BEEJAY DR
BEEJAY DR
BELMONT AV
BEYER BL
BEYER BL
BOCA DEL TULE | ELM ST
DATE ST
CEDAR ST
GARLAND DR
PICCARD AV
PALM (SB) AV
SANTA CHRISTINA CT
EAST MTN VIEW DR
PRECISION PARK IN
DEL SUR BL
TEQUILA WY | GRAPE ST
ELM ST
DATE ST
MADDEN AV
PETERLYNN DR
SANTA CHRISTINA CT
END
39TH ST
DEL SUR BL
SMYTHE AV
VIA ENCANTADORAS | 3
3
8
8
8
8
8
3
8
8
8
8
8
8
8
8
8
8
8
8
 | 1289-F1
1289-F2
1289-F2
1330-C7
1350-F1
1330-B7
1269-G3
1350-F2
1350-F2
1350-F2
 | Thursday
Thursday
Thursday
Thursday
Thursday
Friday
Thursday
Thursday
Thursday | GREATER GOLDEN HILL
GREATER GOLDEN HILL
GREATER GOLDEN HILL
OTAY MESA-NESTOR
OTAY MESA-NESTOR
OTAY MESA-NESTOR
OTAY MESA-NESTOR
OTAY MESA-NESTOR
NORMAL HEIGHTS
SAN YSIDRO
SAN YSIDRO
SAN YSIDRO | Residential
Residential
Local
Residential
Residential
Residential
Residential
Major
Major
Residential |
| \$2222 \$2222 \$2222 \$2222 \$2222 \$2222 \$2222 \$2222 \$2222 \$2222 \$2222 \$2222 \$2222 \$2222 \$2222 \$2222 \$2222 \$2222 \$2222
 | \$\$-003486
\$\$-003487
\$\$-003488
\$\$-003660
\$\$-003886
\$\$-003886
\$\$-003887
\$\$-003887
\$\$-003887
\$\$-003952
\$\$-004191
\$\$-004192

 | BANCROFT ST
BANCROFT ST
BANCROFT ST
BARBOUR DR
BATEMAN AV
BEELAY DR
BEELAY DR
BEELMONT AV
BEFLR BL
BEYER BL | ELM ST
DATE ST
CEDAR ST
GARLAND DR
PICCARD AV
PALM (SB) AV
SANTA CHRISTINA CT
EAST MTN VIEW DR
PRECISION PARK LN
DEL SUR BL | GRAPE ST
ELM ST
DATE ST
MADDEN AV
PETERLYNN DR
SANTA CHRISTINA CT
END
39TH ST
DEL SUR BL
SMYTHE AV | 3
3
8
8
8
8
3
3
8
8
8
8
8
8
8
8
8
8
8
8
 | 1289-F1
1289-F2
1289-F2
1330-C7
1350-F1
1330-B7
1330-B7
1269-G3
1350-F2
1350-F2
1350-F3
 | Thursday
Thursday
Thursday
Thursday
Thursday
Friday
Thursday
Thursday | GREATER GOLDEN HILL
GREATER GOLDEN HILL
GREATER GOLDEN HILL
OTAY MESA-NESTOR
OTAY MESA-NESTOR
OTAY MESA-NESTOR
OTAY MESA-NESTOR
NORMAL HEIGHTS
SAN YSIDRO
SAN YSIDRO | Residential
Residential
Local
Residential
Residential
Residential
Residential
Major
Major |
| \$2222
 | \$\$-003486
\$\$-003487
\$\$-003488
\$\$-003560
\$\$-003887
\$\$-003887
\$\$-003887
\$\$-003887
\$\$-003952
\$\$-004192
\$\$-004192
\$\$-004492
\$\$-004874
\$\$-004874

 | BANCROFT ST
BANCROFT ST
BANCROFT ST
BARCBOFT ST
BATEMAN AV
BELIAY DR
BELIAY DR
BELIAY DR
BELIAY DR
BELIAY DR
BELIAY DR
BEVER BL
BEVER BL
BEVER BL
BCAY DEL TULE
BRIDGEVIEW DR
BRIDGEVIEW DR | ELM ST
DATE ST
CEDAR ST
GARLAND DR
PICCARD AV
PALM (SB) AV
SANTA CHRISTINA CT
EAST MTN VIEW DR
PRECISION PARK IN
DEL SUR BL
TEQUILA WY
WHITE SAGE LN
ASH ST
FALLS WY | GRAPE ST
ELM ST
DATE ST
MADDEN AV
PETERLYNN DR
SANTA CHRSTINA CT
END
39TH ST
DEL SUR BL
SMYTHE AV
VIA ENCANTADORAS
END
WHITE SAGE LN
END | 3
3
8
8
8
8
8
8
8
8
8
8
8
9
9
9
9
 | 1289-F1
1289-F2
1289-F2
1330-C7
1350-F1
1330-B7
1269-G3
1350-F2
1350-F2
1350-F3
1350-F2
1289-G2
1289-G2
1270-C1
 | Thursday
Thursday
Thursday
Thursday
Thursday
Thursday
Thursday
Thursday
Thursday
Thursday
Thursday
Thursday
Friday | GREATER GOLDEN HILL
GREATER GOLDEN HILL
GREATER GOLDEN HILL
OTAY MESA-NESTOR
OTAY MESA-NESTOR
OTAY MESA-NESTOR
OTAY MESA-NESTOR
OTAY MESA-NESTOR
OTAY MESA-NESTOR
OTAY MESA-NESTOR
SAN YSIDRO
SAN YSIDRO
CITY HEIGHTS
COLLEGE AREA | Residential
Residential
Local
Residential
Residential
Residential
Residential
Major
Major
Residential
Residential
Local
Residential |
| S2222
 | \$\$-003486
\$\$-003487
\$\$-003488
\$\$-003641
\$\$-003866
\$\$-003886
\$\$-003886
\$\$-003886
\$\$-003887
\$\$-003887
\$\$-004191
\$\$-004191
\$\$-004191
\$\$-004191
\$\$-004193

 | BANCROFT ST
BANCROFT ST
BANCROFT ST
BARBOUR DR
BATEMAN AV
BELIAY DR
BELIAY DR
BELIAY DR
BELIAY DR
BELIAY DR
BELIAY DR
BELIAY DR
BEYER BL
BOCA DEL TULE
BRIDGEVIEW DR
BRIDGEVIEW DR
BRIDGEVIEW DR
BROCKBANK PL | ELM ST
DATE ST
CEDAR ST
GARLAND DR
PICCARD AV
PALM (SB) AV
SANTA CHRISTINA CT
EAST MTN VIEW DR
PRECISION PARK IN
DEL SUR BL
TEQUILA WY
WHITE SAGE IN
ASH ST
FALLS WY
6 SRD ST | GRAPE ST
ELM ST
DATE ST
MADDEN AV
PETERLYNN DR
SANTA CHRISTINA CT
END
39TH ST
DEL SUR BL
SMYTHE AV
VIA ENCANTADORAS
END
WHITE SAGE LN
END
FALLS WY | 3
3
8
8
8
8
3
3
8
8
8
8
8
8
8
8
8
9
9
 | 1289-F1
1289-F2
1289-F2
1330-C7
1350-F1
1330-87
1330-87
1330-87
1350-F2
1350-F2
1289-G2
1289-G2
1289-G2
1270-C1
1270-C2
 | Thursday
Thursday
Thursday
Thursday
Thursday
Thursday
Thursday
Thursday
Thursday
Thursday
Thursday
Thursday
Friday
Friday | GREATER GOLDEN HILL
GREATER GOLDEN HILL
GREATER GOLDEN HILL
OTAY MESA-NESTOR
OTAY MESA-NESTOR
OTAY MESA-NESTOR
OTAY MESA-NESTOR
OTAY MESA-NESTOR
NORMAL HEIGHTS
SAN YSIDRO
SAN YSIDRO
SAN YSIDRO
CITY HEIGHTS
CITY HEIGHTS
COLLEGE AREA
COLLEGE AREA | Residential
Residential
Local
Residential
Residential
Residential
Major
Major
Residential
Residential
Residential
Residential
Residential
Residential
Residential |
| \$2222
 | \$\$-003486
\$\$-003487
\$\$-003487
\$\$-003488
\$\$-003886
\$\$-003886
\$\$-003886
\$\$-003887
\$\$-003952
\$\$-004191
\$\$-004192
\$\$-004496
\$\$-004496
\$\$-004496
\$\$-0044972
\$\$-0044972
\$\$-0044972
\$\$-0044972
\$\$-0044973

 | BANCROFT ST
BANCROFT ST
BANCROFT ST
BARCBOFT ST
BATEMAN AV
BELIAY DR
BELIAY DR
BELIAY DR
BELIAY DR
BELIAY DR
BELIAY DR
BEVER BL
BEVER BL
BEVER BL
BCAY DEL TULE
BRIDGEVIEW DR
BRIDGEVIEW DR | ELM ST
DATE ST
CEDAR ST
GARLAND DR
PICCARD AV
PALM (SB) AV
SANTA CHRISTINA CT
EAST MTN VIEW DR
PRECISION PARK IN
DEL SUR BL
TEQUILA WY
WHITE SAGE LN
ASH ST
FALLS WY | GRAPE ST
ELM ST
DATE ST
MADDEN AV
PETERLYNN DR
SANTA (HRISTINA CT
END
39TH ST
DEL SJR BL
SMYTHE AV
VIA ENCANTADORAS
END
WHITE SAGE LN
END
FALLS WY
OLD OAK DR
DEEP PELL RD | 3
3
8
8
8
8
8
8
8
8
8
8
9
9
9
9
9
9
 | 1289-F1
1289-F2
1289-F2
1330-C7
1350-F1
1330-B7
1269-G3
1350-F2
1350-F2
1350-F3
1350-F2
1289-G2
1289-G2
1270-C1
 | Thursday
Thursday
Thursday
Thursday
Thursday
Friday
Thursday
Thursday
Thursday
Thursday
Thursday
Friday
Friday
Friday
Thursday | GREATER GOLDEN HILL
GREATER GOLDEN HILL
GREATER GOLDEN HILL
OTAY MESA-NESTOR
OTAY MESA-NESTOR
OTAY MESA-NESTOR
OTAY MESA-NESTOR
OTAY MESA-NESTOR
NORMAL HEIGHTS
SAN YSIDRO
SAN YSIDRO
CITY HEIGHTS
CITY HEIGHTS
COLLEGE AREA
COLLEGE AREA
SKYLINE-PARADISE HILLS
SKYLINE-PARADISE HILLS | Residential
Residential
Local
Residential
Residential
Residential
Residential
Major
Major
Residential
Residential
Local
Residential |
| S2222
 | \$\$-003486
\$\$-003487
\$\$-003488
\$\$-003660
\$\$-003866
\$\$-003886
\$\$-003886
\$\$-003886
\$\$-003887
\$\$-00382
\$\$-004191
\$\$-004191
\$\$-004191
\$\$-004191
\$\$-004193
\$\$-004873
\$\$-004873
\$\$-004873
\$\$-004873
\$\$-004873
\$\$-004973
\$\$-004973
\$\$-004973
\$\$-004973

 | BANCROFT ST
BANCROFT ST
BANCROFT ST
BARBOUR DR
BATEMAN AV
BEELAY DR
BELIAY DR
BELIAY DR
BELIAY DR
BEYER BL
BYER BL
BOCA DEL TULE
BRIDGEVIEW DR
BRIDGEVIEW DR
BROCKBANK PL
BROCKBANK PL
BROKHAVEN RD | ELM ST
DATE ST
CEDAR ST
GARLAND DR
PICCARD AV
PALM (SB) AV
SANTA CHRISTINA CT
EAST MTN VIEW DR
PRECISIOP PARK IN
DEL SUR BL
TEQUILA WY
HITE SAGE LN
ASH ST
FALLS WY
G 3RD ST
SIENA ST
CAREYBROOK LN
HIGHTREE LN | GRAPE ST
ELM ST
DATE ST
MADDEN AV
PETERLYNN DR
SANTA CHRISTINA CT
END
39TH ST
DEL SUR BL
SMYTHE AV
VIA ENCANTADORAS
END
WHITE SAGE LN
END
FALLS WY
OLD OAK DR
DEEP DELL RD
GATEWOOD LN | 3
3
8
8
8
8
8
8
8
8
8
8
8
8
8
8
8
8
8
9
9
9
9
9
9
9
9
9
9
9
9
9
4
4
 | 1289-F1
1289-F2
1289-F2
1330-C7
1350-F1
1330-87
1330-87
1330-87
1330-87
1350-F2
1350-F2
1289-G2
1289-G2
1289-G2
1270-C1
1270-C2
1290-F5
1290-F5
1290-F5
 | Thursday
Thursday
Thursday
Thursday
Thursday
Thursday
Thursday
Thursday
Thursday
Thursday
Thursday
Friday
Friday
Thursday
Thursday | GREATER GOLDEN HILL
GREATER GOLDEN HILL
GREATER GOLDEN HILL
OTAY MESA-NESTOR
OTAY MESA-NESTOR
OTAY MESA-NESTOR
OTAY MESA-NESTOR
OTAY MESA-NESTOR
NORMAL HEIGHTS
SAN YSIDRO
SAN YSIDRO
SAN YSIDRO
CITY HEIGHTS
COLLEGE AREA
COLLEGE AREA
COLLEGE AREA
SKYLINE-PARADISE HILLS
SKYLINE-PARADISE HILLS | Residential
Residential
Local
Residential
Residential
Residential
Residential
Residential
Residential
Residential
Residential
Residential
Residential
Residential
Residential
Residential
Residential
Residential
Residential |
| \$2222
 | \$5-003486
\$5-003487
\$5-003487
\$5-003488
\$5-003641
\$5-003886
\$5-003885
\$5-003852
\$5-004192
\$5-004192
\$5-004874
\$5-004874
\$5-004874
\$5-004874
\$5-004874
\$5-004874
\$5-004874
\$5-004874
\$5-004874
\$5-004874
\$5-004874
\$5-004874
\$5-004874
\$5-004874
\$5-004874
\$5-004874
\$5-004874
\$5-004874
\$5-004874
\$5-004874
\$5-004874
\$5-004874
\$5-004874
\$5-004874
\$5-004874
\$5-004874
\$5-004874
\$5-004874
\$5-004874
\$5-004874
\$5-004874
\$5-004874
\$5-004874
\$5-004874
\$5-004874
\$5-004874
\$5-004874
\$5-004874
\$5-004874
\$5-004874
\$5-004874
\$5-004874
\$5-004874
\$5-004874
\$5-004874
\$5-004874
\$5-004874
\$5-004874
\$5-004874
\$5-004874
\$5-004874
\$5-004874
\$5-004874
\$5-004874
\$5-004874
\$5-004874
\$5-004874
\$5-004874
\$5-004874
\$5-004874
\$5-004874
\$5-004874
\$5-004874
\$5-004874
\$5-004874
\$5-004874
\$5-004874
\$5-004874
\$5-004874
\$5-004874
\$5-004874
\$5-004874
\$5-004874
\$5-004874
\$5-004874
\$5-004874
\$5-004874
\$5-005012
\$5-005012
\$5-005012

 | BANCROFT ST
BANCROFT ST
BANCROFT ST
BANCROFT ST
BATEMAN AV
BELIAV DR
BELIAV DR
BELIAV DR
BELIAV DR
BELIAV DR
BELIAV DR
BEVER BL
BEVER BL
BOCA DEL TULE
BRIDGEVIEW DR
BROCKBANK PL
BROCKBANK PL
BROCKHAVEN RD | ELM ST
DATE ST
CEDAR ST
GARLAND DR
PICCARD AV
PALM (SB) AV
PALM (SB) AV
EAST MTN VIEW DR
PRECISION PARK IN
DEL SUR BL
TEQUILA WY
WHITE SAGE IN
FALLS WY
G3RD ST
SIENA ST
CAREYBROOK IN
HIGHTREE IN | GRAPE ST
ELM ST
ELM ST
DATE ST
MADDEN AV
PETERIVINDR
SANTA (HRISTINA CT
END
33TH ST
DEL SUR BL
SMYTHE AV
VIA ENCANTADORAS
END
FALLS W
OLD OAK DR
DEEP DELL RD
GATEWOOD LN
WOODRIDGE WY | 3
3
8
8
8
8
8
8
8
8
8
8
8
8
8
8
8
8
8
9
9
9
9
9
9
9
9
9
9
9
9
9
9
9
9
4
4
4
 | 1289-F1
1289-F2
1289-F2
1330-C7
1350-F1
1330-87
1269-G3
1350-F2
1350-F3
1350-F2
1289-G2
1289-G2
1289-G2
1270-C1
1270-C1
1270-C2
1290-G4
1290-G5
1290-G5
1290-G5
 | Thursday
Thursday
Thursday
Thursday
Thursday
Friday
Thursday
Thursday
Thursday
Thursday
Friday
Friday
Friday
Thursday
Thursday
Thursday
Thursday | GREATER GOLDEN HILL
GREATER GOLDEN HILL
GREATER GOLDEN HILL
OTAY MESA-NESTOR
OTAY MESA-NESTOR
OTAY MESA-NESTOR
OTAY MESA-NESTOR
OTAY MESA-NESTOR
OTAY MESA-NESTOR
OTAY MESA-NESTOR
OTAY MESA-NESTOR
SAN YSIDRO
SAN YSIDRO
CITY HEIGHTS
COLLEGE AREA
COLLEGE AREA
COLLEGE AREA
COLLEGE AREA
COLLEGE AREA
SKYUINE-PARADISE HILLS
SKYUINE-PARADISE HILLS | Residential
Residential
Local
Residential
Residential
Residential
Residential
Residential
Residential
Local
Residential
Residential
Residential
Residential
Residential
Residential
Residential
Residential |
| S2222
 | \$\$-003486
\$\$-003487
\$\$-003487
\$\$-003488
\$\$-003641
\$\$-003886
\$\$-003886
\$\$-003887
\$\$-00387
\$\$-004191
\$\$-004191
\$\$-004191
\$\$-004191
\$\$-004191
\$\$-004191
\$\$-004191
\$\$-004873
\$\$-004873
\$\$-004873
\$\$-004873
\$\$-004873
\$\$-004973
\$\$-004973
\$\$-004973
\$\$-004973
\$\$-004973
\$\$-004973
\$\$-004973
\$\$-004973
\$\$-004973
\$\$-004973
\$\$-005011
\$\$-005012

 | BANCROFT ST
BANCROFT ST
BANCROFT ST
BARBOUR DR
BATEMAN AV
BELIAY DR
BELIAY DR
BELIAY DR
BELIMONT AV
BEYER BL
BYCR BL
BROGEVIEW DR
BRIDGEVIEW DR
BROCKBANK PL
BROCKBANK PL
BROCKHAVEN RD
BROOKHAVEN RD | ELM ST
DATE ST
CEDAR ST
GARLAND DR
PICCARD AV
PLM (SB) AV
SANTA CHRISTINA CT
EAST MTN VIEW DR
PRECISIOP PARK IN
PRECISIOP PARK IN
PRECISIOP PARK IN
FALLS WY
G3RD ST
SIENA ST
CAREYBROOK LN
HIGHTREE LN
GATEWOOD LM
WOODRIDGE WY
BRIARWOOD RD | GRAPE ST
ELM ST
EAM ST
DATE ST
MADDEN AV
PETERLINN DR
SANTA CHRISTINA CT
END
3 9TH ST
DEL SUR BL
SMYTHE AV
VIA ENCANTADORAS
END
WHITE SAGE LN
END
FALLS WY
OLD OAK DR
DEEP DELL RD
GATEWOOD IN
WOODRIDGE WY
CAREYBROOK LN
HIGHTREE LN | 3
3
8
8
8
8
8
8
8
8
8
8
8
8
8
8
8
8
8
8
 | 1289-F1
1289-F2
1289-F2
1330-C7
1350-F1
1330-87
1330-87
1330-87
1330-87
1350-F2
1350-F2
1289-G2
1289-G2
1289-G2
1270-C1
1270-C2
1290-F5
1290-G5
1290-G5
1290-G5
1290-G5
 | Thursday
Thursday
Thursday
Thursday
Thursday
Thursday
Thursday
Thursday
Thursday
Thursday
Thursday
Friday
Friday
Thursday
Thursday | GREATER GOLDEN HILL
GREATER GOLDEN HILL
GREATER GOLDEN HILL
OTAY MESA-NESTOR
OTAY MESA-NESTOR
OTAY MESA-NESTOR
OTAY MESA-NESTOR
NORMAL HEIGHTS
SAN YSIDRO
SAN YSIDRO
SAN YSIDRO
SAN YSIDRO
CITY HEIGHTS
COLLEGE AREA
COLLEGE AREA
COLLEGE AREA
COLLEGE AREA
SKYLINE-PARADISE HILLS
SKYLINE-PARADISE HILLS
SKYLINE-PARADISE HILLS
SKYLINE-PARADISE HILLS
SKYLINE-PARADISE HILLS
SKYLINE-PARADISE HILLS
SKYLINE-PARADISE HILLS | Residential
Residential
Residential
Local
Residential
Residential
Residential
Residential
Residential
Residential
Residential
Residential
Residential
Residential
Residential
Residential
Residential
Residential
Residential
Residential
Residential
Residential
Residential
Residential
Residential
Residential
Residential |
| \$2222
 | \$\$-003486
\$\$-003487
\$\$-003487
\$\$-003488
\$\$-003641
\$\$-003886
\$\$-003886
\$\$-003852
\$\$-004192
\$\$-004192
\$\$-004495
\$\$-004495
\$\$-004495
\$\$-004495
\$\$-004495
\$\$-004495
\$\$-004495
\$\$-004495
\$\$-004495
\$\$-004495
\$\$-004495
\$\$-004495
\$\$-004495
\$\$-004495
\$\$-004495
\$\$-004495
\$\$-004495
\$\$-004495
\$\$-004495
\$\$-004495
\$\$-004495
\$\$-005013
\$\$-005013
\$\$-005015
\$\$-005185\$

 | BANCROFT ST
BANCROFT ST
BANCROFT ST
BANCROFT ST
BATEMAN AV
BELIAY DR
BELIAY DR
BELIAY DR
BELIAY DR
BELIAY DR
BELIAY DR
BEVER BL
BEVER BL
BEVER BL
BROCK AUEN UN
BROCKBANK PL
BROCKBANK PL
BROCKHAVEN RD
BROCKHAVEN RD
BROCKHAVEN RD
BROCKHAVEN RD
BROCKHAVEN RD
BROCKHAVEN RD | ELM ST
DATE ST
CEDAR ST
GARLAND DR
PICCARD AV
PALM (SB) AV
SANTA CHRISTINA CT
EAST MTN VIEW DR
PRECISION PARK IN
DEL SUR BL
TEQUILA WY
WHITE SAGE LN
ASH ST
FALLS WY
G3RD ST
SIENA ST
CAREYBROOK LN
HIGHTREE LN
GATEWOOD LN
WOODRIDGE WY
BRIARWOOD RD | GRAPE ST
ELM ST
ELM ST
DATE ST
MADDEN AV
PETERLYNN DR
SANTA CHRISTINA CT
END
SANTA CHRISTINA CT
END
UNE ENARTADORAS
END
WHITE SAGE LN
END
FALLS WY
OLD OAK DR
DEEP DELL RD
GATEWOOD LN
WOODRIDGE WY
CAREYBROOK LN
HIGHTREE LN
CAULFIELD DR | 3
3
8
8
8
8
8
8
8
8
8
8
8
8
8
8
8
8
8
8
 | 1289-F1
1289-F2
1289-F2
1330-C7
1350-F1
1330-87
1269-G3
1350-F2
1350-F2
1350-F2
1289-G2
1289-G2
1270-C1
1270-C1
1270-C2
1290-G4
1290-G5
1290-G5
1290-G5
1290-G5
1290-65
1290-65
1290-65
1290-65
1290-65
1290-65
1290-65
 | Thursday
Thursday
Thursday
Thursday
Thursday
Thursday
Thursday
Thursday
Thursday
Thursday
Thursday
Friday
Friday
Thursday
Thursday
Thursday
Thursday
Thursday
Thursday | GREATER GOLDEN HILL
GREATER GOLDEN HILL
GREATER GOLDEN HILL
OTAY MESA-NESTOR
OTAY MESA-NESTOR
OTAY MESA-NESTOR
OTAY MESA-NESTOR
OTAY MESA-NESTOR
OTAY MESA-NESTOR
SAN YSIDRO
SAN YSIDRO
CITY HEIGHTS
COLLEGE AREA
COLLEGE AREA
COLLEGE AREA
COLLEGE AREA
COLLEGE AREA
COLLEGE AREA
COLLEGE AREA
SKYUNE-PARADISE HILLS
SKYUNE-PARADISE HILLS
SKYUNE-PARADISE HILLS
SKYUNE-PARADISE HILLS
SKYUNE-PARADISE HILLS
SKYUNE-PARADISE HILLS
SKYUNE-PARADISE HILLS | Residential
Residential
Residential
Residential
Residential
Residential
Residential
Residential
Residential
Local
Residential
Residential
Residential
Residential
Residential
Residential
Residential
Residential
Residential
Residential
Residential
Residential
Residential
Residential
Residential |
| \$2222
 | \$\$-003486
\$\$-003487
\$\$-003487
\$\$-003488
\$\$-003641
\$\$-003886
\$\$-003886
\$\$-003887
\$\$-00387
\$\$-004191
\$\$-004191
\$\$-004191
\$\$-004191
\$\$-004191
\$\$-004191
\$\$-004191
\$\$-004873
\$\$-004873
\$\$-004873
\$\$-004873
\$\$-004873
\$\$-004973
\$\$-004973
\$\$-004973
\$\$-004973
\$\$-004973
\$\$-004973
\$\$-004973
\$\$-004973
\$\$-004973
\$\$-004973
\$\$-005011
\$\$-005012

 | BANCROFT ST
BANCROFT ST
BANCROFT ST
BARBOUR DR
BATEMAN AV
BELIAY DR
BELIAY DR
BELIAY DR
BELIMONT AV
BEYER BL
BYCR BL
BROGEVIEW DR
BRIDGEVIEW DR
BROCKBANK PL
BROCKBANK PL
BROCKHAVEN RD
BROOKHAVEN RD | ELM ST
DATE ST
CEDAR ST
GARLAND DR
PICCARD AV
PLM (SB) AV
SANTA CHRISTINA CT
EAST MTN VIEW DR
PRECISIOP PARK IN
PRECISIOP PARK IN
PRECISIOP PARK IN
FALLS WY
G3RD ST
SIENA ST
CAREYBROOK LN
HIGHTREE LN
GATEWOOD LM
WOODRIDGE WY
BRIARWOOD RD | GRAPE ST
ELM ST
EAM ST
DATE ST
MADDEN AV
PETERLINN DR
SANTA CHRISTINA CT
END
3 9TH ST
DEL SUR BL
SMYTHE AV
VIA ENCANTADORAS
END
WHITE SAGE LN
END
FALLS WY
OLD OAK DR
DEEP DELL RD
GATEWOOD IN
WOODRIDGE WY
CAREYBROOK LN
HIGHTREE LN | 3
3
8
8
8
8
8
8
8
8
8
8
8
8
8
8
8
8
8
8
 | 1289-F1
1289-F2
1289-F2
1330-C7
1350-F1
1330-87
1330-87
1330-87
1330-87
1350-F2
1350-F2
1289-G2
1289-G2
1289-G2
1270-C1
1270-C2
1290-F5
1290-G5
1290-G5
1290-G5
1290-G5
 | Thursday
Thursday
Thursday
Thursday
Thursday
Thursday
Thursday
Thursday
Thursday
Thursday
Thursday
Thursday
Thursday
Thursday
Thursday
Thursday
Thursday
Thursday | GREATER GOLDEN HILL
GREATER GOLDEN HILL
GREATER GOLDEN HILL
OTAY MESA-NESTOR
OTAY MESA-NESTOR
OTAY MESA-NESTOR
OTAY MESA-NESTOR
NORMAL HEIGHTS
SAN YSIDRO
SAN YSIDRO
SAN YSIDRO
SAN YSIDRO
CITY HEIGHTS
COLLEGE AREA
COLLEGE AREA
COLLEGE AREA
COLLEGE AREA
SKYLINE-PARADISE HILLS
SKYLINE-PARADISE HILLS
SKYLINE-PARADISE HILLS
SKYLINE-PARADISE HILLS
SKYLINE-PARADISE HILLS
SKYLINE-PARADISE HILLS
SKYLINE-PARADISE HILLS | Residential
Residential
Residential
Local
Residential
Residential
Residential
Residential
Residential
Residential
Residential
Residential
Residential
Residential
Residential
Residential
Residential
Residential
Residential
Residential
Residential
Residential
Residential
Residential
Residential
Residential
Residential |
| \$2222
 | \$\$-003486
\$\$-003487
\$\$-003487
\$\$-003488
\$\$-003488
\$\$-003886
\$\$-003886
\$\$-003887
\$\$-003872
\$\$-004972
\$\$-004972
\$\$-004973
\$\$-004974
\$\$-004973
\$\$-004973
\$\$-004973
\$\$-004973
\$\$-004973
\$\$-004973
\$\$-004973
\$\$-004973
\$\$-004973
\$\$-004973
\$\$-004973
\$\$-004973
\$\$-004973
\$\$-004973
\$\$-004973
\$\$-004973
\$\$-004973
\$\$-004973
\$\$-004973
\$\$-004973
\$\$-004973
\$\$-004973
\$\$-005011
\$\$-005013
\$\$-005013
\$\$-005015
\$\$-005185
\$\$-005317

 | BANCROFT ST
BANCROFT ST
BANCROFT ST
BANCROFT ST
BATEMAN AV
BELIAY DR
BELIAY DR
BELIAY DR
BELIAY DR
BELIAY DR
BELIAY DR
BELIAY DR
BELIAY DR
BEVER BL
BEVER BL
BEVER BL
BROCK BALE V
BROCKBANK PL
BROCKHAVEN RD
BROCKHAVEN RD | ELM ST
DATE ST
CEDAR ST
GARLAND DR
PICCARD AV
PALM (SB) AV
SANTA CHRISTINA CT
EAST IMTN WEW DR
PRECISION PARK LN
DEL SUR BL
TEQUILA WY
WHITE SAGE LN
ASH ST
GARD ST
SIENA ST
CAREYBROOK LN
HIGHTREE LN
GATEWOOD LN
WOODRIDGE WY
BRIARWOOD RD
CHADWELLAV
CACTUSRIDGE ST
WHITE SAGE LN | GRAPE ST
ELM ST
ELM ST
DATE ST
MADDEN AV
PETERLYNN DR
SANTA CHRISTINA CT
END
33TH ST
DEL SUR BL
SMYTHE AV
VIA ENCARTADORAS
VIA ENCARTADORAS
VIA ENCARTADORAS
VIA ENCARTADORAS
VIA ENCARTADORAS
VIA ENCARTADORAS
VIA ENCARTADORAS
VIA ENCARTADORAS
VIA ENCARTADORAS
VIA ENCARTADORAS
OLD OAK DR
DEED PELL RD
GATEWOOD IN
WOORDODE WY
CAREYBROOK IN
HIGHTREE IN
CAUFIELD DR
END
EEDAR ST
WHITE SAGE IN | 3
3
3
8
8
8
8
8
8
8
8
8
8
8
8
8
8
8
8
8
 |
1289-F1
1289-F2
1289-F2
1330-C7
1350-F1
1330-B7
1269-G3
1350-F2
1350-F2
1350-F2
1350-F2
1289-G2
1289-G2
1270-C1
1270-C2
1290-G4
1290-G5
1290-G5
1290-G5
1290-G5
1290-G5
1290-G5
1290-G5
1290-G5
1290-G5
1290-G5
1290-G5
1290-G5
1290-G5
1290-G5
1290-G5
1290-G5
1290-G5
1290-G5
1290-G5
1290-G5
1290-G5
1290-G5
1290-G5
1290-G5
1290-G5
1290-G5
1290-G5
1290-G5
1290-G5
1290-G5
1290-G5
1290-G5
1290-G5
1290-G5
1290-G5
1290-G5
1290-G5
1290-G5
1290-G5
1290-G5
1290-G5
1290-G5
1290-G5
1290-G5
1290-G5
1290-G5
1290-G5
1290-G5
1290-G5
1290-G5
1290-G5
1290-G5
1290-G5
1290-G5
1290-G5
1290-G5
1290-G5
1290-G5
1290-G5
1290-G5
1290-G5
1290-G5
1290-G5
1290-G5
1290-G5
1290-G5
1290-G5
1290-G5
1290-G5
1290-G5
1290-G5
1290-G5
1290-G5
1290-G5
1290-G5
1290-G5
1290-G5
1290-G5
1290-G5
1290-G5
1290-G5
1290-G5
1290-G5
1290-G5
1290-G5
1290-G5
1290-G5
1290-G5
1290-G5
1290-G5
1290-G5
1290-G5
1290-G5
1290-G5
1290-G5
1290-G5
1290-G5
1290-G5
1290-G5
1290-G5
1290-G5
1290-G5
1290-G5
1290-G5
1290-G5
1290-G5
1290-G5
1290-G5
1290-G5
1290-G5
1290-G5
1290-G5
1290-G5
1290-G5
1290-G5
1290-G5
1290-G5
1290-G5
1290-G5
1290-G5
1290-G5
1290-G5
1290-G5
1290-G5
1290-G5
1290-G5
1290-G5
1290-G5
1290-G5
1290-G5
1290-G5
1290-G5
1290-G5
1290-G5
1290-G5
1290-G5
1290-G5
1290-G5
1290-G5
1290-G5
1290-G5
1290-G5
1290-G5
1290-G5
1290-G5
1290-G5
1290-G5
1290-G5
1290-G5
1290-G5
1290-G5
1290-G5
1290-G5
1290-G5
1290-G5
1280-G2
1280-G2
1280-G2
1280-G2
1280-G2
1280-G2
1280-G2
1280-G2
1280-G2
1280-G2
1280-G2
1280-G2
1280-G2
1280-G2
1280-G2
1280-G2
1280-G2
1280-G2
1280-G2
1280-G2
1280-G2
1280-G2
1280-G2
1280-G2
1280-G2
1280-G2
1280-G2
1280-G2
1280-G2
1280-G2
1280-G2
1280-G2
1280-G2
1280-G2
1280-G2
1280-G2
1280-G2
1280-G2
1280-G2
1280-G2
1280-G2
1280-G2
1280-G2
1280-G2
1280-G2
1280-G2
1280-G2
1280-G2
1280-G2
1280-G2
1280-G2
1280-G2
1280-G2
1280-G2
1280-G2
1280-G2
128 | Thursday
Thursday
Thursday
Thursday
Thursday
Thursday
Thursday
Thursday
Thursday
Thursday
Thursday
Thursday
Thursday
Thursday
Thursday
Thursday
Thursday
Thursday
Thursday
Thursday
Thursday
Thursday | GREATER GOLDEN HILL
GREATER GOLDEN HILL
GREATER GOLDEN HILL
OTAY MESA-NESTOR
OTAY MESA-NESTOR
OTAY MESA-NESTOR
OTAY MESA-NESTOR
OTAY MESA-NESTOR
OTAY MESA-NESTOR
OTAY MESA-NESTOR
SAN YSIDRO
SAN YSIDRO
CITY HEIGHTS
COLLEGE AREA
COLLEGE AREA
SKYUINE-PARADISE HILLS
SKYUINE-PARADISE HILLS
SKYUINE-PARADISE HILLS
SKYUINE-PARADISE HILLS
SKYUINE-PARADISE HILLS
SKYUINE-PARADISE HILLS
SKYUINE-PARADISE HILLS
SKYUINE-PARADISE HILLS
CITY HEIGHTS
CITY HEIGHTS | Residential
Residential
Residential
Residential
Residential
Residential
Residential
Residential
Residential
Residential
Residential
Residential
Residential
Residential
Residential
Residential
Residential
Residential
Residential
Residential
Residential
Residential
Residential
Residential
Residential
Residential
Residential
Residential
Residential
Residential
Residential
Residential
Residential
Residential
Residential
Residential
Residential
Residential
Residential |
| S2222
 | \$\$-003486
\$\$-003487
\$\$-003487
\$\$-003488
\$\$-003560
\$\$-003886
\$\$-003886
\$\$-003887
\$\$-003887
\$\$-003887
\$\$-003887
\$\$-004912
\$\$-004191
\$\$-004191
\$\$-004191
\$\$-004191
\$\$-004191
\$\$-004191
\$\$-004191
\$\$-004191
\$\$-004191
\$\$-004191
\$\$-004972
\$\$-004973
\$\$-004973
\$\$-004973
\$\$-004973
\$\$-004973
\$\$-004973
\$\$-004973
\$\$-004973
\$\$-004973
\$\$-005011
\$\$-005011
\$\$-005012
\$\$-005013
\$\$-005014
\$\$-005015
\$\$-005014
\$\$-005015
\$\$-005014
\$\$-005015
\$\$-005116
\$\$-005316

 | BANCROFT ST
BANCROFT ST
BANCROFT ST
BARCBOFT ST
BARBOUR DR
BELAY DR
BROCKBANK PL
BROCKBANK PL
BROCKBANK PL
BROCKBANK PL
BROCKBANK PL
BROCKBANK PL
BROCKHAVEN RD
BROCKHAVEN RD
BROCKBATT | ELM ST
DATE ST
CEDAR ST
GARLAND DR
PICKARD AV
PALM (SB) AV
SANTA CHRISTINA CT
EAST MTN VIEW DR
PRECISION PARK IN
DEL SUR BL
TEQUILA WY
WHITE SAGE IN
ASH ST
SIENA ST
SIENA ST
SIENA ST
SIENA ST
SIENA ST
SIENA ST
SIENA ST
SIENA ST
CAREYBROOK IN
HIGHTREE LN
GATEWOOD IN
CARTUSRIDEG WY
BRIARWOOD RD
CHADWELL AV
CACTUSRIDEG ST
WHITE SAGE LT
CACTUSRIDE CT
CACTUSRIEW DR | GRAPE ST
ELM ST
ELM ST
DATE ST
MADDEN AV
PETERLYNN DR
SANTA CHRISTINA CT
END
39TH ST
DEL SUR BL
SMYTHE AV
VIA ENCANTADORAS
END
WHITE SAGE IN
FALLS WY
OLD OAK DR
FALLS WY
OLD OAK DR
DEEP DELI RD
GATEWOOD LIN
WOODRIDGE WY
CAREYBROOK LIN
HIGHTREE LIN
CARLYBROOK LIN
HIGHTREE LIN
CALUFIELD DR
EED R
END
CEDAR ST
WHITE SAGE LIN
CACTUSRIDGE CT | 3
3
8
8
8
8
8
8
8
8
8
8
8
8
8
8
8
8
8
8
 | 1289-F1
1289-F2
1289-F2
1330-C7
1350-F1
1330-87
1330-87
1330-87
1350-F2
1350-F2
1350-F2
1289-G2
1289-G2
1270-C1
1270-C2
1290-G5
1290-G5
1290-G5
1290-G5
1290-G5
1290-G5
1290-G5
1290-G5
1290-G5
1290-G5
1290-G5
1290-G5
1290-G5
1289-G2
1289-G2
1289-G2
1289-G2 | Thursday
Thursday
Thursday
Thursday
Thursday
Thursday
Thursday
Thursday
Thursday
Thursday
Thursday
Thursday
Thursday
Thursday
Thursday
Thursday
Thursday
Thursday
Thursday
Thursday
Thursday
Thursday
Thursday
Thursday
 | GREATER GOLDEN HILL
GREATER GOLDEN HILL
GREATER GOLDEN HILL
OTAY MESA-NESTOR
OTAY MESA-NESTOR
OTAY MESA-NESTOR
OTAY MESA-NESTOR
OTAY MESA-NESTOR
NORMAL HEIGHTS
SAN YSIDRO
SAN YSIDRO
SAN YSIDRO
CITY HEIGHTS
COLLEGE AREA
COLLEGE AREA
COLLEGE AREA
SKYUNE-PARADISE HILLS
SKYUNE-PARADISE HILLS
CITY HEIGHTS
CITY HEIGHTS | Residential
Residential
Residential
Residential
Residential
Residential
Residential
Residential
Residential
Residential
Residential
Residential
Residential
Residential
Residential
Residential
Residential
Residential
Residential
Residential
Residential
Residential
Residential
Residential
Residential
Residential
Residential
Residential
Residential
Residential
Residential
Residential
Residential
Residential
Residential
Residential
Residential
Residential
Residential
Residential
Residential
Residential
Residential
Residential
Residential
Residential
Residential
Residential
Residential
Residential
Residential
Residential
Residential
Residential
Residential
Residential
Residential
Residential
Residential
Residential
Residential
Residential
Residential
Residential
Residential
Residential
Residential
Residential
Residential
Residential
Residential
Residential
Residential
Residential
Residential
Residential
Residential
Residential
Residential
Residential
Residential
Residential
Residential
Residential
Residential
Residential
Residential
Residential
Residential
Residential
Residential
Residential
Residential
Residential
Residential
Residential
Residential
Residential
Residential
Residential
Residential
Residential
Residential
Residential
Residential
Residential
Residential
Residential
Residential
Residential
Residential
Residential
Residential
Residential
Residential
Residential
Residential
Residential
Residential
Residential
Residential
Residential
Residential
Residential
Residential
Residential
Residential
Residential
Residential
Residential
Residential
Residential
Residential
Residential
Residential
Residential
Residential
Residential
Residential
Residential
Residential
Residential
Residential
Residential
Residential
Residential
Residential
Residential
Residential
Residential
Residential
Residential
Residential
Residential
Residential
Residential
Residential
Residential
Residential
Residential
Residential
Residential
Residential
Residential
Residential
Residential
Residential
Residential
Residential
Residential
Reside |
| \$2222
 | \$\$-003486
\$\$-003487
\$\$-003487
\$\$-003488
\$\$-003488
\$\$-003886
\$\$-003886
\$\$-003887
\$\$-003872
\$\$-004972
\$\$-004972
\$\$-004973
\$\$-004974
\$\$-004973
\$\$-004973
\$\$-004973
\$\$-004973
\$\$-004973
\$\$-004973
\$\$-004973
\$\$-004973
\$\$-004973
\$\$-004973
\$\$-004973
\$\$-004973
\$\$-004973
\$\$-004973
\$\$-004973
\$\$-004973
\$\$-004973
\$\$-004973
\$\$-004973
\$\$-004973
\$\$-004973
\$\$-004973
\$\$-005011
\$\$-005013
\$\$-005013
\$\$-005015
\$\$-005185
\$\$-005317

 | BANCROFT ST
BANCROFT ST
BANCROFT ST
BANCROFT ST
BATEMAN AV
BELIAY DR
BELIAY DR
BENDEKTEW DR
BROCKHAVEN RD
BROOKHAVEN RD | ELM ST
DATE ST
CEDAR ST
GARLAND DR
PICCARD AV
PALM (SB) AV
EAST MTN VEW DR
PRECISION PARK IN
DEL SUR BL
TEQUILA WY
WHITE SAGE IN
GARD ST
SIENA ST
CAREYBROOK IN
HIGHTREE IN
GATEWOOD IN
WOODRIDGE WY
BRIARWOOD RD
CHADWELL AV
CACTUSRIGGE ST
CACTUSRIGGE ST
CACTUSRIGGE ST
CACTUSRIGGE DR | GRAPE ST
ELM ST
ELM ST
DATE ST
MADDEN AV
PETERLYNN DR
SANTA (HRISTINA CT
END
337H ST
DEL SUR BL
SMYTHE AV
VIA ENCANTADORAS
END
WHITE SAGE LN
END
FALLS WY
OLD OAK DR
DEEP DELL RD
GATEWOOD LN
WOODRIDGE WY
CAREYBROOK LN
HIGHTREE LN
CAULFIELD DR
END
EDD ST
WHITE SAGE LM
CAULFIELD DR
END
CAULFIELD DR
END | 3
3
3
8
8
8
8
8
8
8
8
8
8
8
8
8
8
8
8
8
 | 1289-F1
1289-F2
1289-F2
1330-C7
1350-F1
1330-87
1269-G3
1350-F2
1350-F3
1350-F2
1289-G2
1289-G2
1270-C1
1270-C1
1270-C2
1290-G4
1290-G5
1290-G5
1290-G5
1290-G5
1290-G5
1290-G5
1290-G5
1290-G5
1290-G5
1290-G5
1290-G5
1290-G5
1290-G5
1290-G5
1290-G5
1290-G5
1290-G5
1290-G5
1290-G5
1290-G5
1290-G5
1290-G5
1290-G5
1290-G5
1290-G5
1290-G5
1290-G5
1290-G5
1290-G5
1290-G5
1290-G5
1290-G5
1290-G5
1290-G5
1290-G5
1290-G5
1290-G5
1290-G5
1290-G5
1290-G5
1290-G5
1290-G5
1290-G5
1290-G5
1290-G5
1290-G5
1290-G5
1290-G5
1290-G5
1290-G5
1290-G5
1290-G5
1290-G5
1290-G5
1290-G5
1290-G5
1290-G5
1290-G5
1290-G5
1290-G5
1290-G5
1290-G5
1290-G5
1290-G5
1290-G5
1290-G5
1290-G5
1290-G5
1290-G5
1290-G5
1290-G5
1290-G5
1290-G5
1290-G5
1290-G5
1290-G5
1290-G5
1290-G5
1290-G5
1290-G5
1290-G5
1290-G5
1290-G5
1290-G5
1290-G5
1290-G5
1290-G5
1290-G5
1290-G5
1290-G5
1290-G5
1290-G5
1290-G5
1290-G5
1290-G5
1290-G5
1290-G5
1290-G5
1290-G5
1290-G5
1290-G5
1290-G5
1290-G5
1290-G5
1290-G5
1290-G5
1290-G5
1290-G5
1290-G5
1290-G5
1290-G5
1290-G5
1290-G5
1290-G5
1290-G5
1290-G5
1290-G5
1290-G5
1290-G5
1290-G5
1290-G5
1290-G5
1290-G5
1290-G5
1290-G5
1290-G5
1290-G5
1290-G5
1290-G5
1290-G5
1290-G5
1290-G5
1290-G5
1290-G5
1290-G5
1290-G5
1290-G5
1290-G5
1290-G5
1290-G5
1290-G5
1290-G5
1290-G5
1290-G5
1290-G5
1290-G5
1290-G5
1290-G5
1290-G5
1290-G5
1290-G5
1290-G5
1290-G5
1290-G5
1290-G2
1289-G2
1289-G2
1289-G2
1289-G2
1289-G2 | Thursday
Thursday
Thursday
Thursday
Thursday
Thursday
Thursday
Thursday
Thursday
Thursday
Thursday
Thursday
Thursday
Thursday
Thursday
Thursday
Thursday
Thursday
Thursday
Thursday
Thursday
Thursday
Thursday
Thursday
 | GREATER GOLDEN HILL
GREATER GOLDEN HILL
GREATER GOLDEN HILL
OTAY MESA-NESTOR
OTAY MESA-NESTOR
OTAY MESA-NESTOR
OTAY MESA-NESTOR
OTAY MESA-NESTOR
OTAY MESA-NESTOR
OTAY MESA-NESTOR
OTAY MESA-NESTOR
SAN YSIDRO
SAN YSIDRO
CITY HEIGHTS
COLLEGE AREA
COLLEGE | Residential
Residential
Residential
Residential
Residential
Residential
Residential
Residential
Residential
Residential
Residential
Residential
Residential
Residential
Residential
Residential
Residential
Residential
Residential
Residential
Residential
Residential
Residential
Residential
Residential
Residential
Residential
Residential
Residential
Residential
Residential
Residential
Residential
Residential
Residential
Residential
Residential
Residential
Residential
Residential
Residential
Residential
Residential
Residential
Residential
Residential
Residential
Residential
Residential
Residential
Residential
Residential
Residential
Residential
Residential
Residential
Residential
Residential
Residential
Residential
Residential
Residential
Residential
Residential
Residential
Residential
Residential
Residential
Residential
Residential
Residential
Residential
Residential
Residential
Residential
Residential
Residential
Residential
Residential
Residential
Residential
Residential
Residential
Residential
Residential
Residential
Residential
Residential
Residential
Residential
Residential
Residential
Residential
Residential
Residential
Residential
Residential
Residential
Residential
Residential
Residential
Residential
Residential
Residential
Residential
Residential
Residential
Residential
Residential
Residential
Residential
Residential
Residential
Residential
Residential
Residential
Residential
Residential
Residential
Residential
Residential
Residential
Residential
Residential
Residential
Residential
Residential
Residential
Residential
Residential
Residential
Residential
Residential
Residential
Residential
Residential
Residential
Residential
Residential
Residential
Residential
Residential
Residential
Residential
Residential
Residential
Residential
Residential
Residential
Residential
Residential
Residential
Residential
Residential
Residential
Residential
Residential
Residential
Residential
Residential
Residential
Residential
Residential
Residential
Residential
Residential
Residential
Residential
Residential
Residential
Reside |
| S2222
 | \$\$-003486
\$\$-003487
\$\$-003487
\$\$-003488
\$\$-003488
\$\$-003866
\$\$-003886
\$\$-003886
\$\$-003886
\$\$-003887
\$\$-003887
\$\$-003887
\$\$-004912
\$\$-004912
\$\$-004912
\$\$-004973
\$\$-004973
\$\$-004973
\$\$-004973
\$\$-004973
\$\$-004973
\$\$-004973
\$\$-004973
\$\$-004973
\$\$-004973
\$\$-004973
\$\$-004973
\$\$-004973
\$\$-004973
\$\$-004973
\$\$-005011
\$\$-005011
\$\$-005012
\$\$-005014
\$\$-005015
\$\$-005115
\$\$-005316
\$\$-005317

 | BANCROFT ST
BANCROFT ST
BANCROFT ST
BARCROFT ST
BARBOUR DR
BELAN DR
BELAN DR
BELAN DR
BELAN DR
BELMONT AV
BEYER BL
BOCA DEL TULE
BRIDGEVIEW DR
BRIDGEVIEW DR
BROCKHAVEN RD
BROCKHAVEN RD | ELM ST
DATE ST
CEDAR ST
GARLAND DR
PICKARD AV
PALM (SB) AV
SANTA CHRISTINA CT
EAST MTN VIEW DR
PRECISION PARK IN
DEL SUR BL
TEQUILA WY
WHITE SAGE IN
ASH ST
SIENA ST
SIENA ST
SIENA ST
SIENA ST
SIENA ST
GAREWGOD IN
HIGHTREE IN
GATEWOOD IN
CARTYBROOK IN
HIGHTREE IN
GATEWOOD RD
CHADWELL AV
CACTUSRIDGE ST
WHITE SAGE LT
CACTUSRIDGE ST
BEGIN | GRAPE ST
ELM ST
ELM ST
DATE ST
MADDEN AV
PETERLINN DR
SANTA CHRISTINA CT
END
39TH ST
DEL SUR BL
SMYTHE AV
VIA ENCANTADORAS
END
WHITE SAGE IN
END
FALLS WY
OLD OAK DR
DEEP DEL RD
GATEWOOD LN
WOODRIDGE WY
CAREYBROOK LN
HIGHTREE LN
CALUFELD DR
CAREYBROOK LN
HIGHTREE LN
CALUFELD DR
CATUSVIEW DR
PARROT ST
VA TONGA | 3
3
8
8
8
8
8
8
8
8
8
8
8
8
8
8
8
8
8
9
9
9
9
9
9
9
9
9
9
9
9
9
9
9
9
9
9
9
9
 | 1289-F1
1289-F2
1289-F2
1330-C7
1330-F1
1330-B7
1330-B7
1330-B7
1330-B7
1350-F2
1350-F2
1350-F2
1289-G2
1270-C1
1270-C2
1290-G5
1290-G5
1290-G5
1290-G5
1290-G5
1290-G5
1290-G5
1290-G5
1290-G5
1290-G5
1290-G5
1290-G5
1290-G5
1290-G5
1290-G5
1290-G5
1290-G5
1290-G5
1290-G5
1290-G5
1290-G5
1290-G5
1290-G5
1290-G5
1290-G5
1290-G5
1290-G5
1290-G5
1290-G5
1290-G5
1290-G5
1290-G5
1290-G5
1290-G5
1290-G5
1290-G5
1290-G5
1290-G5
1290-G5
1290-G5
1290-G5
1290-G5
1290-G5
1290-G5
1290-G5
1290-G5
1290-G5
1290-G5
1290-G5
1290-G5
1290-G5
1290-G5
1290-G5
1290-G5
1290-G5
1290-G5
1330-F7
1290-G5
1290-G5
1330-F7
1290-G5
1330-F7
1290-G5
1330-F7
1290-G5
1330-F7
1290-G5
1330-F7
1290-G5
1330-F7
1290-G5
1330-F7
1290-G5
1330-F7
1290-G5
1330-F7
1290-G5
1330-F7
1290-G5
1330-F7
1290-G5
1330-F7
1290-G5
1330-F7
1290-G5
1330-F7
1289-G2
1289-G2
1289-G2
1330-F7
1289-G2
1289-G2
1289-G2
1330-F7
1289-G2
1289-G2
1289-G2
1289-G2
1289-G2
1289-G2
1289-G2
1289-G2
1289-G2
1289-G2
1289-G2
1289-G2
1289-G2
1289-G2
1289-G2
1289-G2
1289-G2
1289-G2
1289-G2
1289-G2
1289-G2
1289-G2
1289-G2
1289-G2
1289-G2
1289-G2
1289-G2
1289-G2
1289-G2
1289-G2
1289-G2
1289-G2
1289-G2
1289-G2
1289-G2
1289-G2
1289-G2
1289-G2
1289-G2
1289-G2
1289-G2
1289-G2
1289-G2
1289-G2
1289-G2
1289-G2
1289-G2
1289-G2
1289-G2
1289-G2
1289-G2
1289-G2
1289-G2
1289-G2
1289-G2
1289-G2
1289-G2
1289-G2
1289-G2
1289-G2
1289-G2
1289-G2
1289-G2
1289-G2
1289-G2
1289-G2
1289-G2
1289-G2
1289-G2
1289-G2
1289-G2
1289-G2
1289-G2
1289-G2
1289-G2
1289-G2
1289-G2
1289-G2
1289-G2
1289-G2
1289-G2
1289-G2
1289-G2
1289-G2
1289-G2
1289-G2
1289-G2
1289-G2
1289-G2
1289-G2
1289-G2
1289-G2
1289-G2
1289-G2
1289-G2
1289-G2
1289-G2
1289-G2
1289-G2
1289-G2
1289-G2
1289-G2
1289-G2
1289-G2
1289-G2
1289-G2
1289-G2
1289-G2
1289-G2
1289-G2
1289-G2
1289-G2
1289-G2
1289-G2
1289-G2
1289-G2
1289-G2
1289-G2
128 | Thursday
Thursday
Thursday
Thursday
Thursday
Thursday
Thursday
Thursday
Thursday
Thursday
Thursday
Thursday
Thursday
Thursday
Thursday
Thursday
Thursday
Thursday
Thursday
Thursday
Thursday
Thursday
Thursday
Thursday
Thursday
Thursday |
GREATER GOLDEN HILL
GREATER GOLDEN HILL
GREATER GOLDEN HILL
OTAY MESA-NESTOR
OTAY MESA-NESTOR
OTAY MESA-NESTOR
OTAY MESA-NESTOR
OTAY MESA-NESTOR
OTAY MESA-NESTOR
OTAY MESA-NESTOR
SAN YSIDRO
SAN YSIDRO
SAN YSIDRO
CITY HEIGHTS
CITLEGE AREA
COLLEGE AREA
COLLEGE AREA
COLLEGE AREA
COLLEGE AREA
SKYUNE-PARADISE HILLS
SKYUNE-PARADISE HILLS
SKYUNE-PARADISE HILLS
SKYUNE-PARADISE HILLS
SKYUNE-PARADISE HILLS
SKYUNE-PARADISE HILLS
SKYUNE-PARADISE HILLS
SKYUNE-PARADISE HILLS
CITY HEIGHTS
CITY HEIGHTS
CITY HEIGHTS
CITY HEIGHTS
CITY HEIGHTS
CITY HEIGHTS
CITY HEIGHTS
CITY HEIGHTS | Residential
Residential
Residential
Residential
Residential
Residential
Residential
Residential
Residential
Residential
Residential
Residential
Residential
Residential
Residential
Residential
Residential
Residential
Residential
Residential
Residential
Residential
Residential
Residential
Residential
Residential
Residential
Residential
Residential
Residential
Residential
Residential
Residential
Residential
Residential
Residential
Residential
Residential
Residential
Residential
Residential
Residential
Residential
Residential
Residential
Residential
Residential
Residential
Residential
Residential
Residential
Residential
Residential
Residential
Residential
Residential
Residential
Residential
Residential
Residential
Residential
Residential
Residential
Residential
Residential
Residential
Residential
Residential
Residential
Residential
Residential
Residential
Residential
Residential
Residential
Residential
Residential
Residential
Residential
Residential
Residential
Residential
Residential
Residential
Residential
Residential
Residential
Residential
Residential
Residential
Residential
Residential
Residential
Residential
Residential
Residential
Residential
Residential
Residential
Residential
Residential
Residential
Residential
Residential
Residential
Residential
Residential
Residential
Residential
Residential
Residential
Residential
Residential
Residential
Residential
Residential
Residential
Residential
Residential
Residential
Residential
Residential
Residential
Residential
Residential
Residential
Residential
Residential
Residential
Residential
Residential
Residential
Residential
Residential
Residential
Residential
Residential
Residential
Residential
Residential
Residential
Residential
Residential
Residential
Residential
Residential
Residential
Residential
Residential
Residential
Residential
Residential
Residential
Residential
Residential
Residential
Residential
Residential
Residential
Residential
Residential
Residential
Residential
Residential
Residential
Residential
Residential
Residential
Residential
Residential
Reside |
| \$2222 \$2222 </td <td>\$\$-003486
\$\$-003487
\$\$-003487
\$\$-003488
\$\$-003488
\$\$-003886
\$\$-003886
\$\$-003887
\$\$-003852
\$\$-004192
\$\$-004192
\$\$-004496
\$\$-004496
\$\$-004496
\$\$-004496
\$\$-004496
\$\$-004496
\$\$-004496
\$\$-004496
\$\$-004496
\$\$-004496
\$\$-004496
\$\$-004496
\$\$-004496
\$\$-004496
\$\$-004496
\$\$-004496
\$\$-004496
\$\$-004496
\$\$-004496
\$\$-004496
\$\$-004496
\$\$-005011
\$\$-005013
\$\$-005013
\$\$-005015
\$\$-005317
\$\$-005320
\$\$-005321
\$\$-005372</td> <td>BANCROFT ST
BANCROFT ST
BANCROFT ST
BANCROFT ST
BARDUR DR
BELIAV DR
BELIAV DR
BELIAV DR
BELIAV DR
BELIAV DR
BELIAV DR
BEVER BL
BEVER BL
BEVER BL
BROCK HAVEN RD
BROCKHAVEN RD
CACTUSRIDGE ST
CACTUSRIDGE ST
CACTUSRIDGE ST
CACTUSRIDGE ST
CACTUSRIDGE ST
CACTUSRIDGE ST
CACTUSRIDGE ST
CACTUSRIDGE ST
CACLUSRIDGE ST
CACLUSRIDGE ST
CACLUSRIDGE ST
CALEB CT</td> <td>ELM ST
DATE ST
CEDAR ST
GARLAND DR
PICCARD AV
PALM (SB) AV
SANTA CHRISTINA CT
EAST MTN VIEW DR
PRECISION PARK IN
DEL SUR BL
TEQUILA WY
WHITE SAGE LN
ASH ST
CAREYBROOK LN
HIGHTREE LN
GATEWOOD IN
WOODRIDGE WY
BRIARWOOD IN
WOODRIDGE WY
BRIARWOOD RD
CHADWELL AV
CACTUSRIDGE ST
CACTUSRIDGE ST
CACTUSRIDGE CT
CACTUSRIDGE CT
CACTUSRIDGE ST
BEGIN
VIA TONGA</td> <td>GRAPE ST
ELM ST
ELM ST
DATE ST
MADDEN AV
PETERLYNN DR
SANTA CHRSTINA CT
END
SMTH ST
DEL SUR BL
SMTTHE AV
VIA ENCARTADORAS
END
WHITE SAGE LN
END
FALLS WY
OLD OAK DR
DEEP DELL RD
GATEWOOD I.N
WOORDIDGE WY
CAREYBROOK I.N
HIGHTREE LN
CAULFIELD DR
END
EDD ST
WHITE SAGE LN
CAULFIELD DR
END
PARROT ST
VIA TONGA
END</td> <td>3
3
8
8
8
8
8
8
8
8
8
8
8
8
8
8
8
8
8
9
9
9
9
9
9
9
9
9
9
9
9
9
9
9
9
9
9
9
9</td> <td>1289-F1
1289-F2
1289-F2
1330-C7
1350-F1
1330-87
1269-G3
1350-F2
1350-F2
1350-F2
1289-G2
1289-G2
1270-C1
1270-C2
1290-G4
1290-G5
1290-G5
1290-G5
1290-G5
1290-G5
1290-G5
1290-G5
1290-G5
1290-G5
1290-G5
1290-G5
1290-G5
1290-G5
1290-G5
1290-G5
1290-G5
1290-G5
1290-G5
1290-G5
1290-G5
1290-G5
1290-G5
1290-G5
1290-G5
1290-G5
1290-G5
1290-G5
1290-G5
1290-G5
1290-G5
1290-G5
1290-G5
1290-G5
1290-G5
1290-G5
1290-G5
1290-G5
1290-G5
1290-G5
1290-G5
1290-G5
1290-G5
1290-G5
1290-G5
1290-G5
1290-G5
1290-G5
1290-G5
1290-G5
1290-G5
1290-G5
1290-G5
1290-G5
1290-G5
1290-G5
1290-G5
1290-G5
1290-G5
1290-G5
1290-G5
1290-G5
1290-G5
1290-G5
1290-G5
1290-G5
1290-G5
1290-G5
1290-G5
1290-G5
1290-G5
1290-G5
1290-G5
1290-G5
1290-G5
1290-G5
1290-G5
1290-G5
1290-G5
1290-G5
1290-G5
1290-G5
1290-G5
1290-G5
1290-G5
1290-G5
1290-G5
1290-G5
1290-G5
1290-G5
1290-G5
1290-G5
1290-G5
1290-G5
1290-G5
1290-G5
1290-G5
1290-G5
1290-G5
1290-G5
1290-G5
1290-G5
1290-G5
1290-G5
1290-G5
1290-G5
1290-G5
1290-G5
1290-G5
1290-G5
1290-G5
1290-G5
1290-G5
1290-G5
1290-G5
1290-G5
1290-G5
1290-G5
1290-G5
1290-G5
1290-G5
1290-G5
1290-G5
1290-G5
1290-G5
1290-G5
1290-G5
1290-G5
1290-G5
1290-G5
1290-G5
1290-G5
1290-G5
1290-G5
1290-G5
1290-G5
1290-G5
1290-G5
1290-G5
1290-G5
1290-G5
1290-G5
1290-G5
1290-G5
1290-G5
1290-G5
1290-G5
1290-G5
1290-G5
1290-G5
1290-G5
1290-G5
1290-G5
1290-G5
1290-G5
1290-G5
1290-G2
1289-G2
1289-G2
1289-G2
1289-G2
1289-G2
1289-G2
1289-G2
1289-G2
1289-G2
1289-G2
1289-G2
1280-G2
1280-G2
1280-G2
1280-G2
1280-G2
1280-G2
1280-G2
1280-G2
1280-G2
1280-G2
1280-G2
1280-G2
1280-G2
1280-G2
1280-G2
1280-G2
1280-G2
1280-G2
1280-G2
1280-G2
1280-G2
1280-G2
1280-G2
1280-G2
1280-G2
1280-G2
1280-G2
1280-G2
1280-G2
1280-G2
1280-G2
1280-G2
1280-G2
1280-G2
1280-G2
1280-G2
1280-G2
1280-G2
1280-G2
1280-G2
1280-G2
1280-G2
1280-G2
1280-G2
1280-G2
128</td> <td>Thursday
Thursday
Thursday
Thursday
Thursday
Thursday
Thursday
Thursday
Thursday
Thursday
Thursday
Thursday
Thursday
Thursday
Thursday
Thursday
Thursday
Thursday
Thursday
Thursday
Thursday
Thursday
Thursday
Thursday
Thursday
Thursday</td> <td>GREATER GOLDEN HILL
GREATER GOLDEN HILL
GREATER GOLDEN HILL
OTAY MESA-NESTOR
OTAY MESA-NESTOR
OTAY MESA-NESTOR
OTAY MESA-NESTOR
OTAY MESA-NESTOR
OTAY MESA-NESTOR
SAN YSIDRO
SAN YSIDRO
CITY HEIGHTS
COLLEGE AREA
COLLEGE AREA
COL</td> <td>Residential
Residential
Residential
Residential
Residential
Residential
Residential
Residential
Residential
Local
Residential
Residential
Residential
Residential
Residential
Residential
Residential
Residential
Residential
Residential
Residential
Residential
Residential
Residential
Residential
Residential
Residential
Residential
Residential
Residential
Residential
Residential
Residential
Residential
Residential
Residential
Residential
Residential
Residential
Residential
Residential
Residential
Residential
Residential
Residential
Residential
Residential
Residential
Residential
Residential
Residential
Residential
Residential
Residential
Residential
Residential
Residential
Residential
Residential
Residential
Residential
Residential
Residential
Residential
Residential
Residential
Residential
Residential
Residential
Residential
Residential
Residential
Residential
Residential
Residential
Residential
Residential
Residential
Residential
Residential
Residential
Residential
Residential
Residential
Residential
Residential
Residential
Residential
Residential
Residential
Residential
Residential
Residential
Residential
Residential
Residential
Residential
Residential
Residential
Residential
Residential
Residential
Residential
Residential
Residential
Residential
Residential
Residential
Residential
Residential
Residential
Residential
Residential
Residential
Residential
Residential
Residential
Residential
Residential
Residential
Residential
Residential
Residential
Residential
Residential
Residential
Residential
Residential
Residential
Residential
Residential
Residential
Residential
Residential
Residential
Residential
Residential
Residential
Residential
Residential
Residential
Residential
Residential
Residential
Residential
Residential
Residential
Residential
Residential
Residential
Residential
Residential
Residential
Residential
Residential
Residential
Residential
Residential
Residential
Residential
Residential
Residential
Residential
Residential
Residential
Residential
Residential
Residential
Residential
Residential
Residential</td>
 | \$\$-003486
\$\$-003487
\$\$-003487
\$\$-003488
\$\$-003488
\$\$-003886
\$\$-003886
\$\$-003887
\$\$-003852
\$\$-004192
\$\$-004192
\$\$-004496
\$\$-004496
\$\$-004496
\$\$-004496
\$\$-004496
\$\$-004496
\$\$-004496
\$\$-004496
\$\$-004496
\$\$-004496
\$\$-004496
\$\$-004496
\$\$-004496
\$\$-004496
\$\$-004496
\$\$-004496
\$\$-004496
\$\$-004496
\$\$-004496
\$\$-004496
\$\$-004496
\$\$-005011
\$\$-005013
\$\$-005013
\$\$-005015
\$\$-005317
\$\$-005320
\$\$-005321
\$\$-005372

 | BANCROFT ST
BANCROFT ST
BANCROFT ST
BANCROFT ST
BARDUR DR
BELIAV DR
BELIAV DR
BELIAV DR
BELIAV DR
BELIAV DR
BELIAV DR
BEVER BL
BEVER BL
BEVER BL
BROCK HAVEN RD
BROCKHAVEN RD
CACTUSRIDGE ST
CACTUSRIDGE ST
CACTUSRIDGE ST
CACTUSRIDGE ST
CACTUSRIDGE ST
CACTUSRIDGE ST
CACTUSRIDGE ST
CACTUSRIDGE ST
CACLUSRIDGE ST
CACLUSRIDGE ST
CACLUSRIDGE ST
CALEB CT | ELM ST
DATE ST
CEDAR ST
GARLAND DR
PICCARD AV
PALM (SB) AV
SANTA CHRISTINA CT
EAST MTN VIEW DR
PRECISION PARK IN
DEL SUR BL
TEQUILA WY
WHITE SAGE LN
ASH ST
CAREYBROOK LN
HIGHTREE LN
GATEWOOD IN
WOODRIDGE WY
BRIARWOOD IN
WOODRIDGE WY
BRIARWOOD RD
CHADWELL AV
CACTUSRIDGE ST
CACTUSRIDGE ST
CACTUSRIDGE CT
CACTUSRIDGE CT
CACTUSRIDGE ST
BEGIN
VIA TONGA | GRAPE ST
ELM ST
ELM ST
DATE ST
MADDEN AV
PETERLYNN DR
SANTA CHRSTINA CT
END
SMTH ST
DEL SUR BL
SMTTHE AV
VIA ENCARTADORAS
END
WHITE SAGE LN
END
FALLS WY
OLD OAK DR
DEEP DELL RD
GATEWOOD I.N
WOORDIDGE WY
CAREYBROOK I.N
HIGHTREE LN
CAULFIELD DR
END
EDD ST
WHITE SAGE LN
CAULFIELD DR
END
PARROT ST
VIA TONGA
END | 3
3
8
8
8
8
8
8
8
8
8
8
8
8
8
8
8
8
8
9
9
9
9
9
9
9
9
9
9
9
9
9
9
9
9
9
9
9
9
 | 1289-F1
1289-F2
1289-F2
1330-C7
1350-F1
1330-87
1269-G3
1350-F2
1350-F2
1350-F2
1289-G2
1289-G2
1270-C1
1270-C2
1290-G4
1290-G5
1290-G5
1290-G5
1290-G5
1290-G5
1290-G5
1290-G5
1290-G5
1290-G5
1290-G5
1290-G5
1290-G5
1290-G5
1290-G5
1290-G5
1290-G5
1290-G5
1290-G5
1290-G5
1290-G5
1290-G5
1290-G5
1290-G5
1290-G5
1290-G5
1290-G5
1290-G5
1290-G5
1290-G5
1290-G5
1290-G5
1290-G5
1290-G5
1290-G5
1290-G5
1290-G5
1290-G5
1290-G5
1290-G5
1290-G5
1290-G5
1290-G5
1290-G5
1290-G5
1290-G5
1290-G5
1290-G5
1290-G5
1290-G5
1290-G5
1290-G5
1290-G5
1290-G5
1290-G5
1290-G5
1290-G5
1290-G5
1290-G5
1290-G5
1290-G5
1290-G5
1290-G5
1290-G5
1290-G5
1290-G5
1290-G5
1290-G5
1290-G5
1290-G5
1290-G5
1290-G5
1290-G5
1290-G5
1290-G5
1290-G5
1290-G5
1290-G5
1290-G5
1290-G5
1290-G5
1290-G5
1290-G5
1290-G5
1290-G5
1290-G5
1290-G5
1290-G5
1290-G5
1290-G5
1290-G5
1290-G5
1290-G5
1290-G5
1290-G5
1290-G5
1290-G5
1290-G5
1290-G5
1290-G5
1290-G5
1290-G5
1290-G5
1290-G5
1290-G5
1290-G5
1290-G5
1290-G5
1290-G5
1290-G5
1290-G5
1290-G5
1290-G5
1290-G5
1290-G5
1290-G5
1290-G5
1290-G5
1290-G5
1290-G5
1290-G5
1290-G5
1290-G5
1290-G5
1290-G5
1290-G5
1290-G5
1290-G5
1290-G5
1290-G5
1290-G5
1290-G5
1290-G5
1290-G5
1290-G5
1290-G5
1290-G5
1290-G5
1290-G5
1290-G5
1290-G5
1290-G5
1290-G5
1290-G5
1290-G5
1290-G5
1290-G5
1290-G5
1290-G5
1290-G5
1290-G5
1290-G5
1290-G5
1290-G5
1290-G5
1290-G5
1290-G2
1289-G2
1289-G2
1289-G2
1289-G2
1289-G2
1289-G2
1289-G2
1289-G2
1289-G2
1289-G2
1289-G2
1280-G2
1280-G2
1280-G2
1280-G2
1280-G2
1280-G2
1280-G2
1280-G2
1280-G2
1280-G2
1280-G2
1280-G2
1280-G2
1280-G2
1280-G2
1280-G2
1280-G2
1280-G2
1280-G2
1280-G2
1280-G2
1280-G2
1280-G2
1280-G2
1280-G2
1280-G2
1280-G2
1280-G2
1280-G2
1280-G2
1280-G2
1280-G2
1280-G2
1280-G2
1280-G2
1280-G2
1280-G2
1280-G2
1280-G2
1280-G2
1280-G2
1280-G2
1280-G2
1280-G2
1280-G2
128 | Thursday
Thursday
Thursday
Thursday
Thursday
Thursday
Thursday
Thursday
Thursday
Thursday
Thursday
Thursday
Thursday
Thursday
Thursday
Thursday
Thursday
Thursday
Thursday
Thursday
Thursday
Thursday
Thursday
Thursday
Thursday
Thursday
 | GREATER GOLDEN HILL
GREATER GOLDEN HILL
GREATER GOLDEN HILL
OTAY MESA-NESTOR
OTAY MESA-NESTOR
OTAY MESA-NESTOR
OTAY MESA-NESTOR
OTAY MESA-NESTOR
OTAY MESA-NESTOR
SAN YSIDRO
SAN YSIDRO
CITY HEIGHTS
COLLEGE AREA
COLLEGE AREA
COL | Residential
Residential
Residential
Residential
Residential
Residential
Residential
Residential
Residential
Local
Residential
Residential
Residential
Residential
Residential
Residential
Residential
Residential
Residential
Residential
Residential
Residential
Residential
Residential
Residential
Residential
Residential
Residential
Residential
Residential
Residential
Residential
Residential
Residential
Residential
Residential
Residential
Residential
Residential
Residential
Residential
Residential
Residential
Residential
Residential
Residential
Residential
Residential
Residential
Residential
Residential
Residential
Residential
Residential
Residential
Residential
Residential
Residential
Residential
Residential
Residential
Residential
Residential
Residential
Residential
Residential
Residential
Residential
Residential
Residential
Residential
Residential
Residential
Residential
Residential
Residential
Residential
Residential
Residential
Residential
Residential
Residential
Residential
Residential
Residential
Residential
Residential
Residential
Residential
Residential
Residential
Residential
Residential
Residential
Residential
Residential
Residential
Residential
Residential
Residential
Residential
Residential
Residential
Residential
Residential
Residential
Residential
Residential
Residential
Residential
Residential
Residential
Residential
Residential
Residential
Residential
Residential
Residential
Residential
Residential
Residential
Residential
Residential
Residential
Residential
Residential
Residential
Residential
Residential
Residential
Residential
Residential
Residential
Residential
Residential
Residential
Residential
Residential
Residential
Residential
Residential
Residential
Residential
Residential
Residential
Residential
Residential
Residential
Residential
Residential
Residential
Residential
Residential
Residential
Residential
Residential
Residential
Residential
Residential
Residential
Residential
Residential
Residential
Residential
Residential
Residential
Residential
Residential
Residential
Residential
Residential |
| S2222
 | \$\$-003486
\$\$-003487
\$\$-003487
\$\$-003488
\$\$-003488
\$\$-003866
\$\$-003886
\$\$-003886
\$\$-003886
\$\$-003887
\$\$-003887
\$\$-003887
\$\$-004912
\$\$-004912
\$\$-004912
\$\$-004973
\$\$-004973
\$\$-004973
\$\$-004973
\$\$-004973
\$\$-004973
\$\$-004973
\$\$-004973
\$\$-004973
\$\$-004973
\$\$-004973
\$\$-004973
\$\$-004973
\$\$-004973
\$\$-004973
\$\$-005011
\$\$-005011
\$\$-005012
\$\$-005014
\$\$-005015
\$\$-005115
\$\$-005316
\$\$-005317

 | BANCROFT ST
BANCROFT ST
BANCROFT ST
BARCROFT ST
BARBOUR DR
BELAN DR
BELAN DR
BELAN DR
BELAN DR
BELMONT AV
BEYER BL
BOCA DEL TULE
BRIDGEVIEW DR
BRIDGEVIEW DR
BROCKHAVEN RD
BROCKHAVEN RD | ELM ST
DATE ST
CEDAR ST
GARLAND DR
PICKARD AV
PALM (SB) AV
SANTA CHRISTINA CT
EAST MTN VIEW DR
PRECISION PARK IN
DEL SUR BL
TEQUILA WY
WHITE SAGE IN
ASH ST
SIENA ST
SIENA ST
SIENA ST
SIENA ST
SIENA ST
GAREWGOD IN
HIGHTREE IN
GATEWOOD IN
CARTYBROOK IN
HIGHTREE IN
GATEWOOD RD
CHADWELL AV
CACTUSRIDGE ST
WHITE SAGE LT
CACTUSRIDGE ST
BEGIN | GRAPE ST
ELM ST
ELM ST
DATE ST
MADDEN AV
PETERLINN DR
SANTA CHRISTINA CT
END
39TH ST
DEL SUR BL
SMYTHE AV
VIA ENCANTADORAS
END
WHITE SAGE IN
END
FALLS WY
OLD OAK DR
DEEP DEL RD
GATEWOOD LN
WOODRIDGE WY
CAREYBROOK LN
HIGHTREE LN
CALUFELD DR
CAREYBROOK LN
HIGHTREE LN
CALUFELD DR
CATUSVIEW DR
PARROT ST
VA TONGA | 3
3
8
8
8
8
8
8
8
8
8
8
8
8
8
8
8
8
8
9
9
9
9
9
9
9
9
9
9
9
9
9
9
9
9
9
9
9
9
 | 1289-F1
1289-F2
1289-F2
1330-C7
1330-F1
1330-B7
1330-B7
1330-B7
1330-B7
1350-F2
1350-F2
1350-F2
1289-G2
1270-C1
1270-C2
1290-G5
1290-G5
1290-G5
1290-G5
1290-G5
1290-G5
1290-G5
1290-G5
1290-G5
1290-G5
1290-G5
1290-G5
1290-G5
1290-G5
1290-G5
1290-G5
1290-G5
1290-G5
1290-G5
1290-G5
1290-G5
1290-G5
1290-G5
1290-G5
1290-G5
1290-G5
1290-G5
1290-G5
1290-G5
1290-G5
1290-G5
1290-G5
1290-G5
1290-G5
1290-G5
1290-G5
1290-G5
1290-G5
1290-G5
1290-G5
1290-G5
1290-G5
1290-G5
1290-G5
1290-G5
1290-G5
1290-G5
1290-G5
1290-G5
1290-G5
1290-G5
1290-G5
1290-G5
1290-G5
1290-G5
1290-G5
1330-F7
1290-G5
1290-G5
1330-F7
1290-G5
1330-F7
1290-G5
1330-F7
1290-G5
1330-F7
1290-G5
1330-F7
1290-G5
1330-F7
1290-G5
1330-F7
1290-G5
1330-F7
1290-G5
1330-F7
1290-G5
1330-F7
1290-G5
1330-F7
1290-G5
1330-F7
1290-G5
1330-F7
1290-G5
1330-F7
1289-G2
1289-G2
1289-G2
1330-F7
1289-G2
1289-G2
1289-G2
1330-F7
1289-G2
1289-G2
1289-G2
1289-G2
1289-G2
1289-G2
1289-G2
1289-G2
1289-G2
1289-G2
1289-G2
1289-G2
1289-G2
1289-G2
1289-G2
1289-G2
1289-G2
1289-G2
1289-G2
1289-G2
1289-G2
1289-G2
1289-G2
1289-G2
1289-G2
1289-G2
1289-G2
1289-G2
1289-G2
1289-G2
1289-G2
1289-G2
1289-G2
1289-G2
1289-G2
1289-G2
1289-G2
1289-G2
1289-G2
1289-G2
1289-G2
1289-G2
1289-G2
1289-G2
1289-G2
1289-G2
1289-G2
1289-G2
1289-G2
1289-G2
1289-G2
1289-G2
1289-G2
1289-G2
1289-G2
1289-G2
1289-G2
1289-G2
1289-G2
1289-G2
1289-G2
1289-G2
1289-G2
1289-G2
1289-G2
1289-G2
1289-G2
1289-G2
1289-G2
1289-G2
1289-G2
1289-G2
1289-G2
1289-G2
1289-G2
1289-G2
1289-G2
1289-G2
1289-G2
1289-G2
1289-G2
1289-G2
1289-G2
1289-G2
1289-G2
1289-G2
1289-G2
1289-G2
1289-G2
1289-G2
1289-G2
1289-G2
1289-G2
1289-G2
1289-G2
1289-G2
1289-G2
1289-G2
1289-G2
1289-G2
1289-G2
1289-G2
1289-G2
1289-G2
1289-G2
1289-G2
1289-G2
1289-G2
1289-G2
1289-G2
1289-G2
1289-G2
1289-G2
1289-G2
1289-G2
1289-G2
1289-G2
1289-G2
128 | Thursday
Thursday
Thursday
Thursday
Thursday
Thursday
Thursday
Thursday
Thursday
Thursday
Thursday
Thursday
Thursday
Thursday
Thursday
Thursday
Thursday
Thursday
Thursday
Thursday
Thursday
Thursday
Thursday
Thursday
Thursday
Thursday |
GREATER GOLDEN HILL
GREATER GOLDEN HILL
GREATER GOLDEN HILL
OTAY MESA-NESTOR
OTAY MESA-NESTOR
OTAY MESA-NESTOR
OTAY MESA-NESTOR
OTAY MESA-NESTOR
OTAY MESA-NESTOR
OTAY MESA-NESTOR
SAN YSIDRO
SAN YSIDRO
SAN YSIDRO
CITY HEIGHTS
CITLEGE AREA
COLLEGE AREA
COLLEGE AREA
COLLEGE AREA
COLLEGE AREA
SKYUNE-PARADISE HILLS
SKYUNE-PARADISE HILLS
SKYUNE-PARADISE HILLS
SKYUNE-PARADISE HILLS
SKYUNE-PARADISE HILLS
SKYUNE-PARADISE HILLS
SKYUNE-PARADISE HILLS
SKYUNE-PARADISE HILLS
CITY HEIGHTS
CITY HEIGHTS
CITY HEIGHTS
CITY HEIGHTS
CITY HEIGHTS
CITY HEIGHTS
CITY HEIGHTS
CITY HEIGHTS | Residential
Residential
Residential
Residential
Residential
Residential
Residential
Residential
Residential
Residential
Residential
Residential
Residential
Residential
Residential
Residential
Residential
Residential
Residential
Residential
Residential
Residential
Residential
Residential
Residential
Residential
Residential
Residential
Residential
Residential
Residential
Residential
Residential
Residential
Residential
Residential
Residential
Residential
Residential
Residential
Residential
Residential
Residential
Residential
Residential
Residential
Residential
Residential
Residential
Residential
Residential
Residential
Residential
Residential
Residential
Residential
Residential
Residential
Residential
Residential
Residential
Residential
Residential
Residential
Residential
Residential
Residential
Residential
Residential
Residential
Residential
Residential
Residential
Residential
Residential
Residential
Residential
Residential
Residential
Residential
Residential
Residential
Residential
Residential
Residential
Residential
Residential
Residential
Residential
Residential
Residential
Residential
Residential
Residential
Residential
Residential
Residential
Residential
Residential
Residential
Residential
Residential
Residential
Residential
Residential
Residential
Residential
Residential
Residential
Residential
Residential
Residential
Residential
Residential
Residential
Residential
Residential
Residential
Residential
Residential
Residential
Residential
Residential
Residential
Residential
Residential
Residential
Residential
Residential
Residential
Residential
Residential
Residential
Residential
Residential
Residential
Residential
Residential
Residential
Residential
Residential
Residential
Residential
Residential
Residential
Residential
Residential
Residential
Residential
Residential
Residential
Residential
Residential
Residential
Residential
Residential
Residential
Residential
Residential
Residential
Residential
Residential
Residential
Residential
Residential
Residential
Residential
Residential
Residential
Residential
Reside |
| \$2222 \$2222 </td <td>SS-003486 SS-003487 SS-003487 SS-003488 SS-003488 SS-003488 SS-003488 SS-003487 SS-003886 SS-003887 SS-003887 SS-003887 SS-004191 SS-004191 SS-004192 SS-004873 SS-004874 SS-004873 SS-004873 SS-004973 SS-004973 SS-004973 SS-005011 SS-005013 SS-005013 SS-005014 SS-005015 SS-005185 SS-005317 SS-005317 SS-005320 SS-005321 SS-005321 SS-00612 SS-00611 SS-006612</td> <td>BANCROFT ST
BANCROFT ST
BANCROFT ST
BANCROFT ST
BARDUR DR
BELIAY DR
BROCKBARE DL
BROCKHAWE ND
BROCKHAWE ND
BROCK</td> <td>ELM ST
DATE ST
CEDAR ST
GARLAND DR
PICCARD AV
PALM (SB) AV
SANTA CHRISTINA CT
EAST MTN VIEW DR
PRECISION PARK LN
DEL SUR BL
TEQUILA WY
WHITE SAGE LN
ASH ST
FALLS WY
G3RD ST
SIENA ST
CAREYBROOK LN
HIGHTREE LN
GATEWOOD LN
WOODRIDGE WY
BRIARWOOD RD
CHADWEL AV
CACTUSRIDGE ST
BEGIN
VIA TOMGA
WOODRIDGE ST
BEGIN
VIA TOMGA</td> <td>GRAPE ST
ELM ST
ELM ST
DATE ST
MADDEN AV
PETERLYNN DR
SANTA CHRISTINA CT
END
SANTA CHRISTINA CT
END
WHTE SAU ST
VIA ENCANTADORAS
VIA ENCANTADORAS
VIA ENCANTADORAS
VIA ENCANTADORAS
VIA ENCANTADORAS
VIA ENCANTADORAS
VIA ENCANTADORAS
VIA ENCANTADORAS
PALLS W
OLD OAK DR
DED PELL RD
GATEWOOD IN
WOORDIDGE WY
CAREYBROOK IN
HIGHTREE IN
CAUFIELD DR
END
EEDAR ST
WHTE SAGE IN
CACTUSRIDGE CT
CACTUSRIDGE TS
VIA TONGA
END
BROOKHAVEN RD
VAN NUYS ST
ARCHER ST</td> <td>3
3
3
8
8
8
8
8
8
8
8
8
8
8
8
8
8
8
8
8</td> <td>1289-F1
1289-F2
1289-F2
1330-C7
1350-F1
1330-B7
1269-G3
1350-F2
1350-F2
1350-F2
1289-G2
1289-G2
1289-G2
1290-G4
1290-G5
1290-G5
1290-G5
1290-G5
1290-G5
1290-G5
1289-G2
1289-G2
1289-G2
1289-G2
1289-G2
1289-G2
1289-G2
1289-G2
1289-G2
1289-G2
1289-G2
1289-G2
1289-G2
1289-G2
1289-G2
1289-G2
1289-G2
1289-G2
1289-G2
1289-G2
1289-G2
1289-G2
1289-G2
1289-G2
1289-G2
1289-G2
1289-G2
1289-G2
1289-G2
1289-G2
1289-G2
1289-G2
1289-G2
1289-G2
1289-G2
1289-G2
1289-G2
1289-G2
1289-G2
1289-G2
1289-G2
1289-G2
1289-G2
1289-G2
1289-G2
1289-G2
1289-G2
1289-G2
1289-G2
1289-G2
1289-G5
1290-G5
1290-G5
1290-G5
1290-G5
1290-G5
1290-G5
1290-G5
1289-G2
1289-G2
1289-G2
1289-G2
1289-G2
1289-G2
1289-G2
1289-G5
1290-G5
1290-G5
1290-G5
1290-G5
1290-G5
1290-G5
1290-G5
1290-G5
1290-G5
1290-G5
1290-G5
1290-G5
1290-G5
1290-G5
1290-G5
1290-G5
1290-G5
1290-G5
1290-G5
1290-G5
1290-G5
1290-G5
1290-G5
1290-G5
1290-G5
1290-G5
1290-G5
1290-G5
1290-G5
1290-G5
1290-G5
1290-G5
1290-G5
1290-G5
1290-G5
1290-G5
1290-G5
1290-G5
1290-G5
1290-G5
1290-G5
1290-G5
1290-G5
1290-G5
1290-G5
1290-G5
1290-G5
1290-G5
1290-G5
1290-G5
1290-G5
1290-G5
1290-G5
1290-G5
1290-G5
1290-G5
1290-G5
1290-G5
1290-G5
1290-G5
1290-G5
1290-G5
1290-G5
1290-G5
1290-G5
1290-G5
1290-G5
1290-G5
1290-G5
1290-G5
1290-G5
1290-G5
1290-G5
1290-G5
1290-G5
1290-G5
1290-G5
1290-G5
1290-G5
1290-G5
1290-G5
1290-G5
1290-G5
1290-G5
1290-G5
1290-G5
1290-G5
1290-G5
1290-G5
1290-G5
1290-G5
1290-G5
1290-G5
1290-G5
1207-H4
1207-H4
1207-H4
1207-H4
1207-H4
1207-H4
1207-H4
1207-H4
1207-H4
1207-H4
1207-H4
1207-H4
1207-H4
1207-H4
1207-H4
1207-H4
1207-H4
1207-H4
1207-H4
1207-H4
1207-H4
1207-H4
1207-H4
1207-H4
1207-H4
1207-H4
1207-H4
1207-H4
1207-H4
1207-H4
1207-H4
1207-H4
1207-H4
1207-H4
1207-H4
1207-H4
1207-H4
1207-H4
1207-H4
1207-H4
1207-H4
1207-H4
1207-H4
1207-H4
1207-H4
1207-H4
1207-H4
120</td> <td>Thursday
Thursday
Thursday
Thursday
Thursday
Thursday
Thursday
Thursday
Thursday
Thursday
Thursday
Thursday
Thursday
Thursday
Thursday
Thursday
Thursday
Thursday
Thursday
Thursday
Thursday
Thursday
Thursday
Thursday
Thursday
Thursday
Thursday
Thursday
Thursday
Thursday
Thursday
Thursday
Thursday
Thursday
Thursday
Thursday</td> <td>GREATER GOLDEN HILL
GREATER GOLDEN HILL
GREATER GOLDEN HILL
OTAY MESA-NESTOR
OTAY MESA-NESTOR
OTAY MESA-NESTOR
OTAY MESA-NESTOR
OTAY MESA-NESTOR
OTAY MESA-NESTOR
OTAY MESA-NESTOR
SAN YSIDRO
SAN YSIDRO
CITY HEIGHTS
COLLEGE AREA
COLLEGE AREA</td> <td>Residential
Residential
Residential
Residential
Residential
Residential
Residential
Residential
Residential
Residential
Residential
Residential
Residential
Residential
Residential
Residential
Residential
Residential
Residential
Residential
Residential
Local
Local
Local
Local
Local
Local
Local
Local
Residential
Residential
Residential
Residential
Residential
Residential
Residential
Residential
Residential
Residential
Residential
Residential
Residential
Residential
Residential
Residential
Residential
Residential
Residential
Residential
Residential
Residential
Residential
Residential
Residential
Residential
Residential
Residential
Residential
Residential
Residential
Residential
Residential
Residential
Residential
Residential</td> | SS-003486 SS-003487 SS-003487 SS-003488 SS-003488 SS-003488 SS-003488 SS-003487 SS-003886 SS-003887 SS-003887 SS-003887 SS-004191 SS-004191 SS-004192 SS-004873 SS-004874 SS-004873 SS-004873 SS-004973 SS-004973 SS-004973 SS-005011 SS-005013 SS-005013 SS-005014 SS-005015 SS-005185 SS-005317 SS-005317 SS-005320 SS-005321 SS-005321 SS-00612 SS-00611 SS-006612 | BANCROFT ST
BANCROFT ST
BANCROFT ST
BANCROFT ST
BARDUR DR
BELIAY DR
BROCKBARE DL
BROCKHAWE ND
BROCKHAWE ND
BROCK | ELM ST
DATE ST
CEDAR ST
GARLAND DR
PICCARD AV
PALM (SB) AV
SANTA CHRISTINA CT
EAST MTN VIEW DR
PRECISION PARK LN
DEL SUR BL
TEQUILA WY
WHITE SAGE LN
ASH ST
FALLS WY
G3RD ST
SIENA ST
CAREYBROOK LN
HIGHTREE LN
GATEWOOD LN
WOODRIDGE WY
BRIARWOOD RD
CHADWEL AV
CACTUSRIDGE ST
BEGIN
VIA TOMGA
WOODRIDGE ST
BEGIN
VIA TOMGA | GRAPE ST
ELM ST
ELM ST
DATE ST
MADDEN AV
PETERLYNN DR
SANTA CHRISTINA CT
END
SANTA CHRISTINA CT
END
WHTE SAU ST
VIA ENCANTADORAS
VIA ENCANTADORAS
VIA ENCANTADORAS
VIA ENCANTADORAS
VIA ENCANTADORAS
VIA ENCANTADORAS
VIA ENCANTADORAS
VIA ENCANTADORAS
PALLS W
OLD OAK DR
DED PELL RD
GATEWOOD IN
WOORDIDGE WY
CAREYBROOK IN
HIGHTREE IN
CAUFIELD DR
END
EEDAR ST
WHTE SAGE IN
CACTUSRIDGE CT
CACTUSRIDGE TS
VIA TONGA
END
BROOKHAVEN RD
VAN NUYS ST
ARCHER ST | 3
3
3
8
8
8
8
8
8
8
8
8
8
8
8
8
8
8
8
8 | 1289-F1
1289-F2
1289-F2
1330-C7
1350-F1
1330-B7
1269-G3
1350-F2
1350-F2
1350-F2
1289-G2
1289-G2
1289-G2
1290-G4
1290-G5
1290-G5
1290-G5
1290-G5
1290-G5
1290-G5
1289-G2
1289-G2
1289-G2
1289-G2
1289-G2
1289-G2
1289-G2
1289-G2
1289-G2
1289-G2
1289-G2
1289-G2
1289-G2
1289-G2
1289-G2
1289-G2
1289-G2
1289-G2
1289-G2
1289-G2
1289-G2
1289-G2
1289-G2
1289-G2
1289-G2
1289-G2
1289-G2
1289-G2
1289-G2
1289-G2
1289-G2
1289-G2
1289-G2
1289-G2
1289-G2
1289-G2
1289-G2
1289-G2
1289-G2
1289-G2
1289-G2
1289-G2
1289-G2
1289-G2
1289-G2
1289-G2
1289-G2
1289-G2
1289-G2
1289-G2
1289-G5
1290-G5
1290-G5
1290-G5
1290-G5
1290-G5
1290-G5
1290-G5
1289-G2
1289-G2
1289-G2
1289-G2
1289-G2
1289-G2
1289-G2
1289-G5
1290-G5
1290-G5
1290-G5
1290-G5
1290-G5
1290-G5
1290-G5
1290-G5
1290-G5
1290-G5
1290-G5
1290-G5
1290-G5
1290-G5
1290-G5
1290-G5
1290-G5
1290-G5
1290-G5
1290-G5
1290-G5
1290-G5
1290-G5
1290-G5
1290-G5
1290-G5
1290-G5
1290-G5
1290-G5
1290-G5
1290-G5
1290-G5
1290-G5
1290-G5
1290-G5
1290-G5
1290-G5
1290-G5
1290-G5
1290-G5
1290-G5
1290-G5
1290-G5
1290-G5
1290-G5
1290-G5
1290-G5
1290-G5
1290-G5
1290-G5
1290-G5
1290-G5
1290-G5
1290-G5
1290-G5
1290-G5
1290-G5
1290-G5
1290-G5
1290-G5
1290-G5
1290-G5
1290-G5
1290-G5
1290-G5
1290-G5
1290-G5
1290-G5
1290-G5
1290-G5
1290-G5
1290-G5
1290-G5
1290-G5
1290-G5
1290-G5
1290-G5
1290-G5
1290-G5
1290-G5
1290-G5
1290-G5
1290-G5
1290-G5
1290-G5
1290-G5
1290-G5
1290-G5
1290-G5
1290-G5
1290-G5
1290-G5
1290-G5
1290-G5
1207-H4
1207-H4
1207-H4
1207-H4
1207-H4
1207-H4
1207-H4
1207-H4
1207-H4
1207-H4
1207-H4
1207-H4
1207-H4
1207-H4
1207-H4
1207-H4
1207-H4
1207-H4
1207-H4
1207-H4
1207-H4
1207-H4
1207-H4
1207-H4
1207-H4
1207-H4
1207-H4
1207-H4
1207-H4
1207-H4
1207-H4
1207-H4
1207-H4
1207-H4
1207-H4
1207-H4
1207-H4
1207-H4
1207-H4
1207-H4
1207-H4
1207-H4
1207-H4
1207-H4
1207-H4
1207-H4
1207-H4
120 | Thursday
Thursday
Thursday
Thursday
Thursday
Thursday
Thursday
Thursday
Thursday
Thursday
Thursday
Thursday
Thursday
Thursday
Thursday
Thursday
Thursday
Thursday
Thursday
Thursday
Thursday
Thursday
Thursday
Thursday
Thursday
Thursday
Thursday
Thursday
Thursday
Thursday
Thursday
Thursday
Thursday
Thursday
Thursday
Thursday | GREATER GOLDEN HILL
GREATER GOLDEN HILL
GREATER GOLDEN HILL
OTAY MESA-NESTOR
OTAY MESA-NESTOR
OTAY MESA-NESTOR
OTAY MESA-NESTOR
OTAY MESA-NESTOR
OTAY MESA-NESTOR
OTAY MESA-NESTOR
SAN YSIDRO
SAN YSIDRO
CITY HEIGHTS
COLLEGE AREA
COLLEGE AREA | Residential
Residential
Residential
Residential
Residential
Residential
Residential
Residential
Residential
Residential
Residential
Residential
Residential
Residential
Residential
Residential
Residential
Residential
Residential
Residential
Residential
Local
Local
Local
Local
Local
Local
Local
Local
Residential
Residential
Residential
Residential
Residential
Residential
Residential
Residential
Residential
Residential
Residential
Residential
Residential
Residential
Residential
Residential
Residential
Residential
Residential
Residential
Residential
Residential
Residential
Residential
Residential
Residential
Residential
Residential
Residential
Residential
Residential
Residential
Residential
Residential
Residential
Residential |
| S2222 S2222 </td <td>\$\$-003486
\$\$-003487
\$\$-003487
\$\$-003488
\$\$-003488
\$\$-003488
\$\$-003488
\$\$-003886
\$\$-003886
\$\$-003886
\$\$-003887
\$\$-003887
\$\$-004972
\$\$-004972
\$\$-004972
\$\$-004973
\$\$-004972
\$\$-004973
\$\$-004973
\$\$-004973
\$\$-004973
\$\$-004973
\$\$-004973
\$\$-004973
\$\$-004973
\$\$-004973
\$\$-004973
\$\$-004973
\$\$-004973
\$\$-004973
\$\$-004973
\$\$-005011
\$\$-005011
\$\$-005011
\$\$-005013
\$\$-005013
\$\$-005013
\$\$-005013
\$\$-005013
\$\$-005013
\$\$-005013
\$\$-005013
\$\$-005013
\$\$-005316
\$\$-005312
\$\$-005321
\$\$-005321
\$\$-005321
\$\$-005321
\$\$-005321
\$\$-005321
\$\$-005321
\$\$-005321
\$\$-005321
\$\$-005321
\$\$-005321
\$\$-005321
\$\$-005321
\$\$-005321
\$\$-005321
\$\$-005321
\$\$-005321
\$\$-005321
\$\$-005613
\$\$-006613</td> <td>BANCROFT ST
BANCROFT ST
BANCROFT ST
BANCROFT ST
BARBOUR OR
BELAY DR
BELAY DR
BROKTAVER BL
BROCKBANK PL
BROCKBANK PL
BROCKBANK PL
BROCKBANK PL
BROCKHAVEN RD
BROCKHAVEN RD
BROCKHAVEN RD
BROCKHAVEN RD
BROCKHAVEN RD
BROCKHAVEN RD
BROCKHAVEN RD
BROCKHAVEN RD
BROCKHAVEN RD
BROCKHAVEN RD
CACTUSRIGE ST
CACTUSRIGE ST
CACTUSRIGE ST
CACTUSRIGE ST
CALLST
CALES CT
CALES T
CASS ST
CASS ST</td> <td>ELM ST
DATE ST
CEDAR ST
GARLAND DR
PICCARD AV
PALM (SB) AV
SANTA CHRISTINA CT
EAST MTN VIEW DR
PRECISION PARK IN
DEL SUR BL
TEQUILA WY
WHITE SAGE LN
ASH ST
SIENA ST
SIENA ST
GAREYBROOK LN
HIGHTREE LN
GATEWOOD LN
WOORDIGE WY
BRIARWOOD RD
CHADWELLAV
CACTUSRIGGE ST
UWINTE SAGE LN
CACTUSRIGGE ST
BEGIN
VIA TONGA
WOORDIGE WY
ARCHER ST
AGATE ST
TURQUOISE ST</td> <td>GRAPE ST
ELM ST
ELM ST
DATE ST
MADDEN AV
PETERLYNN DR
SANTA CHRISTINA CT
END
39TH ST
DEL SUR BL
SMYTHE AV
VIA ENGEN
END
WHTE SAGE LN
END
FALLS WY
OLD OAK DR
DEEP DELI RD
GATEWOOD LN
WOODRIDGE WY
CAREVBROOK LN
HIGHTREE LN
CALUFIELD DR
EEDD
ECDAR ST
WHTE SAGE LN
CACTUSVIEW DR
PARROT ST
VIA TONGA
END
END
END
CACTUSVIEW DR
PARROT ST
VIA TONGA
END</td> <td>3
3
3
8
8
8
8
8
8
8
8
8
8
8
8
8
8
9
9
9
9</td> <td>1289-F1
1289-F2
1289-F2
1330-C7
1350-F1
1330-87
1330-87
1269-G3
1350-F2
1350-F2
1350-F2
1289-G2
1270-C1
1270-C2
1290-G5
1290-G5
1290-G5
1290-G5
1290-G5
1290-G5
1290-G5
1290-G5
1290-G5
1290-G5
1290-G5
1290-G5
1289-G2
1289-G2
1289-G2
1289-G2
1289-G2
1289-G2
1289-G2
1289-G2
1289-G2
1289-G2
1289-G2
1289-G2
1289-G2
1289-G2
1289-G2
1289-G2
1289-G2
1289-G2
1289-G2
1289-G2
1289-G2
1289-G2
1289-G2
1289-G2
1289-G2
1289-G2
1289-G2
1289-G2
1289-G2
1289-G2
1289-G2
1289-G2
1289-G2
1289-G2
1289-G2
1289-G2
1289-G2
1289-G2
1289-G2
1289-G2
1289-G2
1289-G2
1289-G2
1289-G2
1289-G5
1290-G5
1290-G5
1290-G5
1290-G5
1290-G5
1290-G5
1290-G5
1290-G5
1290-G5
1290-G5
1290-G5
1290-G5
1290-G5
1290-G5
1290-G5
1290-G5
1290-G5
1290-G5
1290-G5
1290-G5
1290-G5
1290-G5
1290-G5
1290-G5
1290-G5
1290-G5
1290-G5
1290-G5
1290-G5
1290-G5
1290-G5
1290-G5
1290-G5
1290-G5
1290-G5
1290-G5
1290-G5
1290-G5
1290-G5
1290-G5
1290-G5
1290-G5
1290-G5
1290-G5
1290-G5
1290-G5
1290-G5
1290-G5
1290-G5
1290-G5
1290-G5
1290-G5
1290-G5
1290-G5
1290-G5
1290-G5
1290-G5
1290-G5
1290-G5
1290-G5
1290-G5
1290-G5
1290-G5
1290-G5
1290-G5
1290-G5
1290-G5
1290-G5
1290-G5
1290-G5
1290-G5
1290-G5
1290-G5
1290-G5
1290-G5
1290-G5
1290-G5
1290-G5
1290-G5
1290-G5
1290-G5
1290-G5
1290-G5
1290-G5
1290-G5
1290-G5
1290-G5
1290-G5
1290-G5
1290-G5
1290-G5
1290-G5
1290-G5
1290-G5
1290-G5
1290-G5
1290-G5
1290-G5
1290-G5
1290-G5
1290-G5
1290-G5
1290-G5
1290-G5
1290-G5
1290-G5
1290-G5
1290-G5
1290-G5
1290-G5
1290-G5
1290-G5
1290-G5
1290-G5
1290-G5
1290-G5
1290-G5
1290-G5
1290-G5
1290-G5
1290-G5
1290-H4
1290-H4
1290-H4
1290-H4
1290-H4
1290-H4
1290-H4
1290-H4
1290-H4
1290-H4
1290-H4
1290-H4
1290-H4
1290-H4
1290-H4
1290-H4
1290-H4
1290-H4
1290-H4
1290-H4
1290-H4
1290-H4
1290-H4
1290-H4
1290-H4
1290-H4
1290-H4
1290-H4
1290-H4
1290-H4
1290-H4
1290-H4
1290-H4
1290-H4
1290-H4
129</td> <td>Thursday
Thursday
Thursday
Thursday
Thursday
Thursday
Thursday
Thursday
Thursday
Thursday
Thursday
Thursday
Thursday
Thursday
Thursday
Thursday
Thursday
Thursday
Thursday
Thursday
Thursday
Thursday
Thursday
Thursday
Thursday
Thursday
Thursday
Thursday
Thursday
Thursday
Thursday
Thursday
Thursday
Thursday
Thursday
Thursday
Thursday
Thursday
Thursday
Thursday
Thursday
Thursday
Thursday
Thursday
Thursday
Thursday
Thursday
Thursday
Thursday
Thursday
Thursday
Thursday
Thursday
Thursday
Thursday</td> <td>GREATER GOLDEN HILL
GREATER GOLDEN HILL
GREATER GOLDEN HILL
OTAY MESA-NESTOR
OTAY MESA-NESTOR
OTAY MESA-NESTOR
OTAY MESA-NESTOR
OTAY MESA-NESTOR
NORMAL HEIGHTS
SAN YSIDRO
SAN YSIDRO
SAN YSIDRO
CITY HEIGHTS
CITY HEIGHTS
COLLEGE AREA
COLLEGE AREA
COLLEGE AREA
COLLEGE AREA
SKYLINE-PARADISE HILLS
SKYLINE-PARADISE HILLS
SKYLINE-PARADISE HILLS
SKYLINE-PARADISE HILLS
SKYLINE-PARADISE HILLS
SKYLINE-PARADISE HILLS
CITY HEIGHTS
CITY HEIGHTS</td> <td>Residential
Residential
Residential
Residential
Residential
Residential
Residential
Residential
Residential
Residential
Residential
Residential
Residential
Residential
Residential
Residential
Residential
Residential
Residential
Residential
Residential
Residential
Residential
Residential
Residential
Residential
Residential
Residential
Residential
Residential
Residential
Residential
Residential
Residential
Residential
Residential
Residential
Residential
Residential
Residential
Residential
Residential
Residential
Residential
Residential
Residential
Residential
Residential
Residential
Residential
Residential
Residential
Residential
Residential
Residential
Residential
Residential
Residential
Residential</td>
 | \$\$-003486
\$\$-003487
\$\$-003487
\$\$-003488
\$\$-003488
\$\$-003488
\$\$-003488
\$\$-003886
\$\$-003886
\$\$-003886
\$\$-003887
\$\$-003887
\$\$-004972
\$\$-004972
\$\$-004972
\$\$-004973
\$\$-004972
\$\$-004973
\$\$-004973
\$\$-004973
\$\$-004973
\$\$-004973
\$\$-004973
\$\$-004973
\$\$-004973
\$\$-004973
\$\$-004973
\$\$-004973
\$\$-004973
\$\$-004973
\$\$-004973
\$\$-005011
\$\$-005011
\$\$-005011
\$\$-005013
\$\$-005013
\$\$-005013
\$\$-005013
\$\$-005013
\$\$-005013
\$\$-005013
\$\$-005013
\$\$-005013
\$\$-005316
\$\$-005312
\$\$-005321
\$\$-005321
\$\$-005321
\$\$-005321
\$\$-005321
\$\$-005321
\$\$-005321
\$\$-005321
\$\$-005321
\$\$-005321
\$\$-005321
\$\$-005321
\$\$-005321
\$\$-005321
\$\$-005321
\$\$-005321
\$\$-005321
\$\$-005321
\$\$-005613
\$\$-006613

 | BANCROFT ST
BANCROFT ST
BANCROFT ST
BANCROFT ST
BARBOUR OR
BELAY DR
BELAY DR
BROKTAVER BL
BROCKBANK PL
BROCKBANK PL
BROCKBANK PL
BROCKBANK PL
BROCKHAVEN RD
BROCKHAVEN RD
BROCKHAVEN RD
BROCKHAVEN RD
BROCKHAVEN RD
BROCKHAVEN RD
BROCKHAVEN RD
BROCKHAVEN RD
BROCKHAVEN RD
BROCKHAVEN RD
CACTUSRIGE ST
CACTUSRIGE ST
CACTUSRIGE ST
CACTUSRIGE ST
CALLST
CALES CT
CALES T
CASS ST
CASS ST | ELM ST
DATE ST
CEDAR ST
GARLAND DR
PICCARD AV
PALM (SB) AV
SANTA CHRISTINA CT
EAST MTN VIEW DR
PRECISION PARK IN
DEL SUR BL
TEQUILA WY
WHITE SAGE LN
ASH ST
SIENA ST
SIENA ST
GAREYBROOK LN
HIGHTREE LN
GATEWOOD LN
WOORDIGE WY
BRIARWOOD RD
CHADWELLAV
CACTUSRIGGE ST
UWINTE SAGE LN
CACTUSRIGGE ST
BEGIN
VIA TONGA
WOORDIGE WY
ARCHER ST
AGATE ST
TURQUOISE ST | GRAPE ST
ELM ST
ELM ST
DATE ST
MADDEN AV
PETERLYNN DR
SANTA CHRISTINA CT
END
39TH ST
DEL SUR BL
SMYTHE AV
VIA ENGEN
END
WHTE SAGE LN
END
FALLS WY
OLD OAK DR
DEEP DELI RD
GATEWOOD LN
WOODRIDGE WY
CAREVBROOK LN
HIGHTREE LN
CALUFIELD DR
EEDD
ECDAR ST
WHTE SAGE LN
CACTUSVIEW DR
PARROT ST
VIA TONGA
END
END
END
CACTUSVIEW DR
PARROT ST
VIA TONGA
END | 3
3
3
8
8
8
8
8
8
8
8
8
8
8
8
8
8
9
9
9
9
 | 1289-F1
1289-F2
1289-F2
1330-C7
1350-F1
1330-87
1330-87
1269-G3
1350-F2
1350-F2
1350-F2
1289-G2
1270-C1
1270-C2
1290-G5
1290-G5
1290-G5
1290-G5
1290-G5
1290-G5
1290-G5
1290-G5
1290-G5
1290-G5
1290-G5
1290-G5
1289-G2
1289-G2
1289-G2
1289-G2
1289-G2
1289-G2
1289-G2
1289-G2
1289-G2
1289-G2
1289-G2
1289-G2
1289-G2
1289-G2
1289-G2
1289-G2
1289-G2
1289-G2
1289-G2
1289-G2
1289-G2
1289-G2
1289-G2
1289-G2
1289-G2
1289-G2
1289-G2
1289-G2
1289-G2
1289-G2
1289-G2
1289-G2
1289-G2
1289-G2
1289-G2
1289-G2
1289-G2
1289-G2
1289-G2
1289-G2
1289-G2
1289-G2
1289-G2
1289-G2
1289-G5
1290-G5
1290-G5
1290-G5
1290-G5
1290-G5
1290-G5
1290-G5
1290-G5
1290-G5
1290-G5
1290-G5
1290-G5
1290-G5
1290-G5
1290-G5
1290-G5
1290-G5
1290-G5
1290-G5
1290-G5
1290-G5
1290-G5
1290-G5
1290-G5
1290-G5
1290-G5
1290-G5
1290-G5
1290-G5
1290-G5
1290-G5
1290-G5
1290-G5
1290-G5
1290-G5
1290-G5
1290-G5
1290-G5
1290-G5
1290-G5
1290-G5
1290-G5
1290-G5
1290-G5
1290-G5
1290-G5
1290-G5
1290-G5
1290-G5
1290-G5
1290-G5
1290-G5
1290-G5
1290-G5
1290-G5
1290-G5
1290-G5
1290-G5
1290-G5
1290-G5
1290-G5
1290-G5
1290-G5
1290-G5
1290-G5
1290-G5
1290-G5
1290-G5
1290-G5
1290-G5
1290-G5
1290-G5
1290-G5
1290-G5
1290-G5
1290-G5
1290-G5
1290-G5
1290-G5
1290-G5
1290-G5
1290-G5
1290-G5
1290-G5
1290-G5
1290-G5
1290-G5
1290-G5
1290-G5
1290-G5
1290-G5
1290-G5
1290-G5
1290-G5
1290-G5
1290-G5
1290-G5
1290-G5
1290-G5
1290-G5
1290-G5
1290-G5
1290-G5
1290-G5
1290-G5
1290-G5
1290-G5
1290-G5
1290-G5
1290-G5
1290-G5
1290-G5
1290-G5
1290-G5
1290-G5
1290-G5
1290-G5
1290-G5
1290-G5
1290-G5
1290-G5
1290-H4
1290-H4
1290-H4
1290-H4
1290-H4
1290-H4
1290-H4
1290-H4
1290-H4
1290-H4
1290-H4
1290-H4
1290-H4
1290-H4
1290-H4
1290-H4
1290-H4
1290-H4
1290-H4
1290-H4
1290-H4
1290-H4
1290-H4
1290-H4
1290-H4
1290-H4
1290-H4
1290-H4
1290-H4
1290-H4
1290-H4
1290-H4
1290-H4
1290-H4
1290-H4
129 | Thursday
Thursday
Thursday
Thursday
Thursday
Thursday
Thursday
Thursday
Thursday
Thursday
Thursday
Thursday
Thursday
Thursday
Thursday
Thursday
Thursday
Thursday
Thursday
Thursday
Thursday
Thursday
Thursday
Thursday
Thursday
Thursday
Thursday
Thursday
Thursday
Thursday
Thursday
Thursday
Thursday
Thursday
Thursday
Thursday
Thursday
Thursday
Thursday
Thursday
Thursday
Thursday
Thursday
Thursday
Thursday
Thursday
Thursday
Thursday
Thursday
Thursday
Thursday
Thursday
Thursday
Thursday
Thursday | GREATER GOLDEN HILL
GREATER GOLDEN HILL
GREATER GOLDEN HILL
OTAY MESA-NESTOR
OTAY MESA-NESTOR
OTAY MESA-NESTOR
OTAY MESA-NESTOR
OTAY
MESA-NESTOR
NORMAL HEIGHTS
SAN YSIDRO
SAN YSIDRO
SAN YSIDRO
CITY HEIGHTS
CITY HEIGHTS
COLLEGE AREA
COLLEGE AREA
COLLEGE AREA
COLLEGE AREA
SKYLINE-PARADISE HILLS
SKYLINE-PARADISE HILLS
SKYLINE-PARADISE HILLS
SKYLINE-PARADISE HILLS
SKYLINE-PARADISE HILLS
SKYLINE-PARADISE HILLS
CITY HEIGHTS
CITY HEIGHTS | Residential
Residential
Residential
Residential
Residential
Residential
Residential
Residential
Residential
Residential
Residential
Residential
Residential
Residential
Residential
Residential
Residential
Residential
Residential
Residential
Residential
Residential
Residential
Residential
Residential
Residential
Residential
Residential
Residential
Residential
Residential
Residential
Residential
Residential
Residential
Residential
Residential
Residential
Residential
Residential
Residential
Residential
Residential
Residential
Residential
Residential
Residential
Residential
Residential
Residential
Residential
Residential
Residential
Residential
Residential
Residential
Residential
Residential
Residential |
| \$2222 \$2222 </td <td>SS-003486 SS-003487 SS-003487 SS-003488 SS-003488 SS-003488 SS-003488 SS-003481 SS-003867 SS-003886 SS-003887 SS-003887 SS-004191 SS-004191 SS-004192 SS-004873 SS-004874 SS-004873 SS-004873 SS-004973 SS-004973 SS-004973 SS-005011 SS-005013 SS-005013 SS-005014 SS-005015 SS-005185 SS-005317 SS-005317 SS-005312 SS-005320 SS-005321 SS-005321 SS-00612 SS-006612</td> <td>BANCROFT ST
BANCROFT ST
BANCROFT ST
BANCROFT ST
BARCBORT ST
BATEMAN AV
BELIAY DR
BELIAY DR
BROCKHAVEN RD
BROCKHAVEN RD
BROCKHAVEN RD
BROCKHAVEN RD
BROCKHAVEN RD
BROCKHAVEN RD
BROCKHAVEN RD
BROCKHAVEN RD
BROCKHAVEN RD
BROCKHAVEN RD
CACTUSRIGGE ST
CACTUSRIGE ST
CACTUSRIGE ST
CALLSRIGE ST
CALLSRIGE ST
CALLSRIGE ST
CALLSRIGE ST
CALLSRIGE ST
CALLSRIGE ST
CASS ST
CASS ST</td> <td>ELM ST
DATE ST
CEDAR ST
GARLAND DR
PICCARD AV
PALM (SB) AV
EAST MTN VEW DR
PRECISION PARK IN
DEL SUR BL
TEQUILA WY
WHITE SAGE IN
FALLS WY
63RD ST
SIENA ST
CAREYBROOK IN
HIGHTREE IN
GATEWOOD IN
CAREYBROOK IN
WOODRIDGE WY
WHITE SAGE IN
CACTUSRIGE ST
CACTUSRIGE ST
BEGIN
WIA TONGA
WOODRIDGE WY
ARCHER ST
AGATE ST
TURQUOISE ST
SAPPHILE ST</td> <td>GRAPE ST
ELM ST
ELM ST
DATE ST
MADDEN AV
PETERLYNN DR
SANTA CHRISTINA CT
END
SANTA CHRISTINA CT
END
WHTE SAU ST
VIA ENCANTADORAS
VIA ENCANTADORAS
VIA ENCANTADORAS
VIA ENCANTADORAS
VIA ENCANTADORAS
VIA ENCANTADORAS
VIA ENCANTADORAS
VIA ENCANTADORAS
PALLS W
OLD OAK DR
DED PELL RD
GATEWOOD IN
WOORDIDGE WY
CAREYBROOK IN
HIGHTREE IN
CAUFIELD DR
END
EEDAR ST
WHTE SAGE IN
CACTUSRIDGE CT
CACTUSRIDGE TS
VIA TONGA
END
BROOKHAVEN RD
VAN NUYS ST
ARCHER ST</td> <td>3
3
3
8
8
8
8
8
8
8
8
8
8
8
8
8
8
8
8
8</td> <td>1289-F1
1289-F2
1289-F2
1330-C7
1350-F1
1330-B7
1269-G3
1350-F2
1350-F2
1350-F2
1289-G2
1289-G2
1289-G2
1290-G4
1290-G5
1290-G5
1290-G5
1290-G5
1290-G5
1290-G5
1289-G2
1289-G2
1289-G2
1289-G2
1289-G2
1289-G2
1289-G2
1289-G2
1289-G2
1289-G2
1289-G2
1289-G2
1289-G2
1289-G2
1289-G2
1289-G2
1289-G2
1289-G2
1289-G2
1289-G2
1289-G2
1289-G2
1289-G2
1289-G2
1289-G2
1289-G2
1289-G2
1289-G2
1289-G2
1289-G2
1289-G2
1289-G2
1289-G2
1289-G2
1289-G2
1289-G2
1289-G2
1289-G2
1289-G2
1289-G2
1289-G2
1289-G2
1289-G2
1289-G2
1289-G2
1289-G2
1289-G2
1289-G2
1289-G2
1289-G2
1289-G5
1290-G5
1290-G5
1290-G5
1290-G5
1290-G5
1290-G5
1290-G5
1289-G2
1289-G2
1289-G2
1289-G2
1289-G2
1289-G2
1289-G2
1289-G5
1290-G5
1290-G5
1290-G5
1290-G5
1290-G5
1290-G5
1290-G5
1290-G5
1290-G5
1290-G5
1290-G5
1290-G5
1290-G5
1290-G5
1290-G5
1290-G5
1290-G5
1290-G5
1290-G5
1290-G5
1290-G5
1290-G5
1290-G5
1290-G5
1290-G5
1290-G5
1290-G5
1290-G5
1290-G5
1290-G5
1290-G5
1290-G5
1290-G5
1290-G5
1290-G5
1290-G5
1290-G5
1290-G5
1290-G5
1290-G5
1290-G5
1290-G5
1290-G5
1290-G5
1290-G5
1290-G5
1290-G5
1290-G5
1290-G5
1290-G5
1290-G5
1290-G5
1290-G5
1290-G5
1290-G5
1290-G5
1290-G5
1290-G5
1290-G5
1290-G5
1290-G5
1290-G5
1290-G5
1290-G5
1290-G5
1290-G5
1290-G5
1290-G5
1290-G5
1290-G5
1290-G5
1290-G5
1290-G5
1290-G5
1290-G5
1290-G5
1290-G5
1290-G5
1290-G5
1290-G5
1290-G5
1290-G5
1290-G5
1290-G5
1290-G5
1290-G5
1290-G5
1290-G5
1290-G5
1290-G5
1290-G5
1290-G5
1290-G5
1290-G5
1207-H4
1207-H4
1207-H4
1207-H4
1207-H4
1207-H4
1207-H4
1207-H4
1207-H4
1207-H4
1207-H4
1207-H4
1207-H4
1207-H4
1207-H4
1207-H4
1207-H4
1207-H4
1207-H4
1207-H4
1207-H4
1207-H4
1207-H4
1207-H4
1207-H4
1207-H4
1207-H4
1207-H4
1207-H4
1207-H4
1207-H4
1207-H4
1207-H4
1207-H4
1207-H4
1207-H4
1207-H4
1207-H4
1207-H4
1207-H4
1207-H4
1207-H4
1207-H4
1207-H4
1207-H4
1207-H4
1207-H4
120</td> <td>Thursday
Thursday
Thursday
Thursday
Thursday
Thursday
Thursday
Thursday
Thursday
Thursday
Thursday
Thursday
Thursday
Thursday
Thursday
Thursday
Thursday
Thursday
Thursday
Thursday
Thursday
Thursday
Thursday
Thursday
Thursday
Thursday
Thursday
Thursday
Thursday
Thursday
Thursday
Thursday
Thursday
Thursday
Thursday
Thursday
Thursday
Thursday
Thursday
Thursday
Thursday
Thursday
Thursday</td> <td>GREATER GOLDEN HILL
GREATER GOLDEN HILL
GREATER GOLDEN HILL
OTAY MESA-NESTOR
OTAY MESA-NESTOR
OTAY MESA-NESTOR
OTAY MESA-NESTOR
OTAY MESA-NESTOR
OTAY MESA-NESTOR
OTAY MESA-NESTOR
SAN YSIDRO
SAN YSIDRO
CITY HEIGHTS
COLLEGE AREA
COLLEGE AREA</td> <td>Residential Residential Residential</td>
 | SS-003486 SS-003487 SS-003487 SS-003488 SS-003488 SS-003488 SS-003488 SS-003481 SS-003867 SS-003886 SS-003887 SS-003887 SS-004191 SS-004191 SS-004192 SS-004873 SS-004874 SS-004873 SS-004873 SS-004973 SS-004973 SS-004973 SS-005011 SS-005013 SS-005013 SS-005014 SS-005015 SS-005185 SS-005317 SS-005317 SS-005312 SS-005320 SS-005321 SS-005321 SS-00612 SS-006612
 | BANCROFT ST
BANCROFT ST
BANCROFT ST
BANCROFT ST
BARCBORT ST
BATEMAN AV
BELIAY DR
BELIAY DR
BROCKHAVEN RD
BROCKHAVEN RD
BROCKHAVEN RD
BROCKHAVEN
RD
BROCKHAVEN RD
BROCKHAVEN RD
BROCKHAVEN RD
BROCKHAVEN RD
BROCKHAVEN RD
BROCKHAVEN RD
CACTUSRIGGE ST
CACTUSRIGE ST
CACTUSRIGE ST
CALLSRIGE ST
CALLSRIGE ST
CALLSRIGE ST
CALLSRIGE ST
CALLSRIGE ST
CALLSRIGE ST
CASS ST
CASS ST | ELM ST
DATE ST
CEDAR ST
GARLAND DR
PICCARD AV
PALM (SB) AV
EAST MTN VEW DR
PRECISION PARK IN
DEL SUR BL
TEQUILA WY
WHITE SAGE IN
FALLS WY
63RD ST
SIENA ST
CAREYBROOK IN
HIGHTREE IN
GATEWOOD IN
CAREYBROOK IN
WOODRIDGE WY
WHITE SAGE IN
CACTUSRIGE ST
CACTUSRIGE ST
BEGIN
WIA TONGA
WOODRIDGE WY
ARCHER ST
AGATE ST
TURQUOISE ST
SAPPHILE ST | GRAPE ST
ELM ST
ELM ST
DATE ST
MADDEN AV
PETERLYNN DR
SANTA CHRISTINA CT
END
SANTA CHRISTINA CT
END
WHTE SAU ST
VIA ENCANTADORAS
VIA ENCANTADORAS
VIA ENCANTADORAS
VIA ENCANTADORAS
VIA ENCANTADORAS
VIA ENCANTADORAS
VIA ENCANTADORAS
VIA ENCANTADORAS
PALLS W
OLD OAK DR
DED PELL RD
GATEWOOD IN
WOORDIDGE WY
CAREYBROOK IN
HIGHTREE IN
CAUFIELD DR
END
EEDAR ST
WHTE SAGE IN
CACTUSRIDGE CT
CACTUSRIDGE TS
VIA TONGA
END
BROOKHAVEN RD
VAN NUYS ST
ARCHER ST | 3
3
3
8
8
8
8
8
8
8
8
8
8
8
8
8
8
8
8
8
 | 1289-F1
1289-F2
1289-F2
1330-C7
1350-F1
1330-B7
1269-G3
1350-F2
1350-F2
1350-F2
1289-G2
1289-G2
1289-G2
1290-G4
1290-G5
1290-G5
1290-G5
1290-G5
1290-G5
1290-G5
1289-G2
1289-G2
1289-G2
1289-G2
1289-G2
1289-G2
1289-G2
1289-G2
1289-G2
1289-G2
1289-G2
1289-G2
1289-G2
1289-G2
1289-G2
1289-G2
1289-G2
1289-G2
1289-G2
1289-G2
1289-G2
1289-G2
1289-G2
1289-G2
1289-G2
1289-G2
1289-G2
1289-G2
1289-G2
1289-G2
1289-G2
1289-G2
1289-G2
1289-G2
1289-G2
1289-G2
1289-G2
1289-G2
1289-G2
1289-G2
1289-G2
1289-G2
1289-G2
1289-G2
1289-G2
1289-G2
1289-G2
1289-G2
1289-G2
1289-G2
1289-G5
1290-G5
1290-G5
1290-G5
1290-G5
1290-G5
1290-G5
1290-G5
1289-G2
1289-G2
1289-G2
1289-G2
1289-G2
1289-G2
1289-G2
1289-G5
1290-G5
1290-G5
1290-G5
1290-G5
1290-G5
1290-G5
1290-G5
1290-G5
1290-G5
1290-G5
1290-G5
1290-G5
1290-G5
1290-G5
1290-G5
1290-G5
1290-G5
1290-G5
1290-G5
1290-G5
1290-G5
1290-G5
1290-G5
1290-G5
1290-G5
1290-G5
1290-G5
1290-G5
1290-G5
1290-G5
1290-G5
1290-G5
1290-G5
1290-G5
1290-G5
1290-G5
1290-G5
1290-G5
1290-G5
1290-G5
1290-G5
1290-G5
1290-G5
1290-G5
1290-G5
1290-G5
1290-G5
1290-G5
1290-G5
1290-G5
1290-G5
1290-G5
1290-G5
1290-G5
1290-G5
1290-G5
1290-G5
1290-G5
1290-G5
1290-G5
1290-G5
1290-G5
1290-G5
1290-G5
1290-G5
1290-G5
1290-G5
1290-G5
1290-G5
1290-G5
1290-G5
1290-G5
1290-G5
1290-G5
1290-G5
1290-G5
1290-G5
1290-G5
1290-G5
1290-G5
1290-G5
1290-G5
1290-G5
1290-G5
1290-G5
1290-G5
1290-G5
1290-G5
1290-G5
1290-G5
1290-G5
1290-G5
1290-G5
1290-G5
1207-H4
1207-H4
1207-H4
1207-H4
1207-H4
1207-H4
1207-H4
1207-H4
1207-H4
1207-H4
1207-H4
1207-H4
1207-H4
1207-H4
1207-H4
1207-H4
1207-H4
1207-H4
1207-H4
1207-H4
1207-H4
1207-H4
1207-H4
1207-H4
1207-H4
1207-H4
1207-H4
1207-H4
1207-H4
1207-H4
1207-H4
1207-H4
1207-H4
1207-H4
1207-H4
1207-H4
1207-H4
1207-H4
1207-H4
1207-H4
1207-H4
1207-H4
1207-H4
1207-H4
1207-H4
1207-H4
1207-H4
120 | Thursday
Thursday
Thursday
Thursday
Thursday
Thursday
Thursday
Thursday
Thursday
Thursday
Thursday
Thursday
Thursday
Thursday
Thursday
Thursday
Thursday
Thursday
Thursday
Thursday
Thursday
Thursday
Thursday
Thursday
Thursday
Thursday
Thursday
Thursday
Thursday
Thursday
Thursday
Thursday
Thursday
Thursday
Thursday
Thursday
Thursday
Thursday
Thursday
Thursday
Thursday
Thursday
Thursday | GREATER GOLDEN HILL
GREATER GOLDEN HILL
GREATER GOLDEN HILL
OTAY MESA-NESTOR
OTAY MESA-NESTOR
OTAY MESA-NESTOR
OTAY MESA-NESTOR
OTAY MESA-NESTOR
OTAY MESA-NESTOR
OTAY MESA-NESTOR
SAN YSIDRO
SAN YSIDRO
CITY HEIGHTS
COLLEGE AREA
COLLEGE AREA | Residential
 |
| \$2222 \$2222 </td <td>SS-003486 SS-003487 SS-003487 SS-003488 SS-003488 SS-003488 SS-003488 SS-003487 SS-003886 SS-003887 SS-003887 SS-004972 SS-004972 SS-004972 SS-004973 SS-004972 SS-004972 SS-004973 SS-004973 SS-005011 SS-005013 SS-005013 SS-005013 SS-005136 SS-005131 SS-005316 SS-005317 SS-005321 SS-00612 SS-006612 SS-006613 SS-006614 SS-006615</td> <td>BANCROFT ST
BANCROFT ST
BANCROFT ST
BANCROFT ST
BARCBORT ST
BAREMAN AV
BELIAY DR
BELIAY DR
BELIAY DR
BELIAY DR
BELIAY DR
BEVER BL
BEYER BL
BEYER BL
BEYER BL
BEYER BL
BEYER BL
BEYER BL
BROCKAAVEN RD
BROCKBAVEW DR
BROCKBAVEN RD
BROCKHAVEN RD
CACTUSRIDGE ST
CACTUSRIDGE ST
CACTUSRIDGE ST
CALLSRIDGE ST
CASS ST
CASS ST
CASS ST
CASS ST</td> <td>ELM ST
DATE ST
CEDAR ST
GARLAND DR
PICCARD AV
PALM (SB) AV
EAST MTN VIEW DR
PRECISION PARK LM
DEL SUR BL
TEQUILA WY
WHITE SAGE LN
GARLWAY
GBRD ST
GARLST
GARLST
GARLST
CAREYBROOK LM
WOODRIDGE WY
BRIARWOOD IN
CHADWELL AV
CACTUSRIDGE ST
CACTUSRIDGE ST
CACTUSRIDGE ST
BEGIN
WA TONGA
WOODRIDGE WY
ARCHEN ST
AGATE ST
TURQUOSE ST
SAPPHIRE ST
TOURMALINE ST
TOURMALINE ST</td> <td>GRAPE ST
ELM ST
ELM ST
DATE ST
MADDEN AV
PETERLYNN DR
SANTA CHRISTINA CT
END
39TH ST
DEL SUR BL
SMYTHE AV
VIA ENCATADORAS
END
WHITE SAGE LN
GATEWOOD LN
GATEWOOD LN
GATEWOOD LN
CAREYBROOK LN
HIGHTREE LN
CALIFIELD DR
EEDD ELK RD
CATUSVIEW DR
CATUSVIEW DR
CACTUSVIEW DR
CACTUSVIEW DR
CACTUSVIEW DR
PARROT ST
VIA TONGA
END
SROOKHAVEN RD
VAN NUYS ST
ARCHER ST
ARCHER ST
ARCHER ST
SAPPHIRE ST
TURQUOISE ST
SAPPHIRE ST
TURUNALINE ST</td> <td>3
3
3
8
8
8
8
8
8
8
8
8
8
8
8
8
8
8
8
9
9
9
9
9
9
9
9
9
9
9
9
9
9
9
9
9
9
9
9</td> <td>1289-F1
1289-F2
1289-F2
1330-C7
1350-F1
1330-B7
1269-G3
1350-F2
1350-F3
1350-F2
1289-G2
1289-G2
1270-C1
1270-C1
1270-C2
1290-G4
1290-G5
1290-G5
1290-G5
1290-G5
1290-G5
1290-G5
1290-G5
1290-G5
1290-G5
1290-G5
1289-G2
1289-G2
1289-G2
1289-G2
1289-G2
1289-G2
1289-G2
1289-G2
1289-G2
1289-G2
1289-G2
1289-G2
1289-G2
1289-G2
1289-G2
1289-G2
1289-G2
1289-G2
1289-G2
1289-G5
1290-G5
1247-H4
1247-H4
1247-H4
1247-H4</td> <td>Thursday
Thursday
Thursday
Thursday
Thursday
Thursday
Thursday
Thursday
Thursday
Thursday
Thursday
Thursday
Thursday
Thursday
Thursday
Thursday
Thursday
Thursday
Thursday
Thursday
Thursday
Thursday
Thursday
Thursday
Thursday
Thursday
Thursday
Thursday
Thursday
Thursday
Thursday
Thursday
Thursday
Thursday
Thursday
Thursday
Thursday
Thursday
Thursday
Thursday
Thursday
Thursday
Thursday
Thursday
Thursday
Thursday
Thursday
Thursday
Thursday
Thursday
Thursday
Thursday
Thursday
Thursday
Thursday
Thursday
Thursday
Thursday
Thursday
Thursday
Thursday
Thursday
Thursday
Thursday
Thursday
Thursday
Thursday
Thursday
Thursday
Thursday
Thursday
Thursday
Thursday
Thursday
Thursday
Thursday
Thursday
Thursday
Thursday
Thursday
Thursday
Thursday
Thursday
Thursday
Thursday
Thursday
Thursday
Thursday
Thursday
Thursday
Thursday
Thursday
Thursday
Thursday
Thursday
Thursday
Thursday
Thursday
Thursday
Thursday
Thursday
Thursday
Thursday
Thursday
Thursday
Thursday
Thursday
Thursday
Thursday
Thursday
Thursday
Thursday
Thursday
Thursday
Thursday
Thursday
Thursday
Thursday
Thursday
Thursday
Thursday
Thursday
Thursday
Thursday
Thursday
Thursday
Thursday
Thursday
Thursday
Thursday
Thursday
Thursday
Thursday
Thursday
Thursday
Thursday
Thursday
Thursday
Thursday
Thursday
Thursday
Thursday
Thursday
Thursday
Thursday
Thursday
Thursday
Thursday
Thursday
Thursday
Thursday
Thursday</td> <td>GREATER GOLDEN HILL
GREATER GOLDEN HILL
GREATER GOLDEN HILL
OTAY MESA-NESTOR
OTAY MESA-NESTOR
OTAY MESA-NESTOR
OTAY MESA-NESTOR
OTAY MESA-NESTOR
NORMAL HEIGHTS
SAN YSIDRO
SAN YSIDRO
SAN YSIDRO
CITY HEIGHTS
CITLEGE AREA
COLLEGE AREA
COLLEGE AREA
COLLEGE AREA
SKYLINE-PARADISE HILLS
SKYLINE-PARADISE HILLS
SKYLINE-PARADISE HILLS
SKYLINE-PARADISE HILLS
SKYLINE-PARADISE HILLS
SKYLINE-PARADISE HILLS
SKYLINE-PARADISE HILLS
SKYLINE-PARADISE HILLS
CITY HEIGHTS
CITY HEIGHTS
CITY</td> <td>Residential Residential Local Local Local Local Local Local Local Residential Residential <t< td=""></t<></td>
 | SS-003486 SS-003487 SS-003487 SS-003488 SS-003488 SS-003488 SS-003488 SS-003487 SS-003886 SS-003887 SS-003887 SS-004972 SS-004972 SS-004972 SS-004973 SS-004972 SS-004972 SS-004973 SS-004973 SS-005011 SS-005013 SS-005013 SS-005013 SS-005136 SS-005131 SS-005316 SS-005317 SS-005321 SS-00612 SS-006612 SS-006613 SS-006614 SS-006615

 | BANCROFT ST
BANCROFT ST
BANCROFT ST
BANCROFT ST
BARCBORT ST
BAREMAN AV
BELIAY DR
BELIAY DR
BELIAY DR
BELIAY DR
BELIAY DR
BEVER BL
BEYER BL
BEYER BL
BEYER BL
BEYER BL
BEYER BL
BEYER BL
BROCKAAVEN RD
BROCKBAVEW DR
BROCKBAVEN RD
BROCKHAVEN RD
CACTUSRIDGE ST
CACTUSRIDGE ST
CACTUSRIDGE ST
CALLSRIDGE ST
CASS ST
CASS ST
CASS ST
CASS ST | ELM ST
DATE ST
CEDAR ST
GARLAND DR
PICCARD AV
PALM (SB) AV
EAST MTN VIEW DR
PRECISION PARK LM
DEL SUR BL
TEQUILA WY
WHITE SAGE LN
GARLWAY
GBRD ST
GARLST
GARLST
GARLST
CAREYBROOK LM
WOODRIDGE WY
BRIARWOOD IN
CHADWELL AV
CACTUSRIDGE ST
CACTUSRIDGE ST
CACTUSRIDGE ST
BEGIN
WA TONGA
WOODRIDGE WY
ARCHEN ST
AGATE ST
TURQUOSE ST
SAPPHIRE ST
TOURMALINE ST
TOURMALINE ST | GRAPE ST
ELM ST
ELM ST
DATE ST
MADDEN AV
PETERLYNN DR
SANTA CHRISTINA CT
END
39TH ST
DEL SUR BL
SMYTHE AV
VIA ENCATADORAS
END
WHITE SAGE LN
GATEWOOD LN
GATEWOOD LN
GATEWOOD LN
CAREYBROOK LN
HIGHTREE LN
CALIFIELD DR
EEDD ELK RD
CATUSVIEW DR
CATUSVIEW DR
CACTUSVIEW DR
CACTUSVIEW DR
CACTUSVIEW DR
PARROT ST
VIA TONGA
END
SROOKHAVEN RD
VAN NUYS ST
ARCHER ST
ARCHER ST
ARCHER ST
SAPPHIRE ST
TURQUOISE ST
SAPPHIRE ST
TURUNALINE ST | 3
3
3
8
8
8
8
8
8
8
8
8
8
8
8
8
8
8
8
9
9
9
9
9
9
9
9
9
9
9
9
9
9
9
9
9
9
9
9
 | 1289-F1
1289-F2
1289-F2
1330-C7
1350-F1
1330-B7
1269-G3
1350-F2
1350-F3
1350-F2
1289-G2
1289-G2
1270-C1
1270-C1
1270-C2
1290-G4
1290-G5
1290-G5
1290-G5
1290-G5
1290-G5
1290-G5
1290-G5
1290-G5
1290-G5
1290-G5
1289-G2
1289-G2
1289-G2
1289-G2
1289-G2
1289-G2
1289-G2
1289-G2
1289-G2
1289-G2
1289-G2
1289-G2
1289-G2
1289-G2
1289-G2
1289-G2
1289-G2
1289-G2
1289-G2
1289-G5
1290-G5
1247-H4
1247-H4
1247-H4
1247-H4 | Thursday
Thursday
Thursday
Thursday
Thursday
Thursday
Thursday
Thursday
Thursday
Thursday
Thursday
Thursday
Thursday
Thursday
Thursday
Thursday
Thursday
Thursday
Thursday
Thursday
Thursday
Thursday
Thursday
Thursday
Thursday
Thursday
Thursday
Thursday
Thursday
Thursday
Thursday
Thursday
Thursday
Thursday
Thursday
Thursday
Thursday
Thursday
Thursday
Thursday
Thursday
Thursday
Thursday
Thursday
Thursday
Thursday
Thursday
Thursday
Thursday
Thursday
Thursday
Thursday
Thursday
Thursday
Thursday
Thursday
Thursday
Thursday
Thursday
Thursday
Thursday
Thursday
Thursday
Thursday
Thursday
Thursday
Thursday
Thursday
Thursday
Thursday
Thursday
Thursday
Thursday
Thursday
Thursday
Thursday
Thursday
Thursday
Thursday
Thursday
Thursday
Thursday
Thursday
Thursday
Thursday
Thursday
Thursday
Thursday
Thursday
Thursday
Thursday
Thursday
Thursday
Thursday
Thursday
Thursday
Thursday
Thursday
Thursday
Thursday
Thursday
Thursday
Thursday
Thursday
Thursday
Thursday
Thursday
Thursday
Thursday
Thursday
Thursday
Thursday
Thursday
Thursday
Thursday
Thursday
Thursday
Thursday
Thursday
Thursday
Thursday
Thursday
Thursday
Thursday
Thursday
Thursday
Thursday
Thursday
Thursday
Thursday
Thursday
Thursday
Thursday
Thursday
Thursday
Thursday
Thursday
Thursday
Thursday
Thursday
Thursday
Thursday
Thursday
Thursday
Thursday
Thursday
Thursday
Thursday
Thursday
Thursday
Thursday
Thursday | GREATER GOLDEN HILL
GREATER GOLDEN HILL
GREATER GOLDEN HILL
OTAY MESA-NESTOR
OTAY MESA-NESTOR
OTAY MESA-NESTOR
OTAY MESA-NESTOR
OTAY MESA-NESTOR
NORMAL HEIGHTS
SAN YSIDRO
SAN YSIDRO
SAN YSIDRO
CITY HEIGHTS
CITLEGE AREA
COLLEGE AREA
COLLEGE AREA
COLLEGE AREA
SKYLINE-PARADISE HILLS
SKYLINE-PARADISE HILLS
SKYLINE-PARADISE HILLS
SKYLINE-PARADISE
HILLS
SKYLINE-PARADISE HILLS
SKYLINE-PARADISE HILLS
SKYLINE-PARADISE HILLS
SKYLINE-PARADISE HILLS
CITY HEIGHTS
CITY | Residential Local Local Local Local Local Local Local Residential Residential <t< td=""></t<> |
| \$2222 \$2222 </td <td>SS-003486 SS-003487 SS-003487 SS-003488 SS-003488 SS-003481 SS-003481 SS-003481 SS-003481 SS-003481 SS-003482 SS-003482 SS-003482 SS-004192 SS-004192 SS-004495 SS-005012 SS-005013 SS-005013 SS-005014 SS-005185 SS-005317 SS-005320 SS-005321 SS-005321 SS-005321 SS-005321 SS-005321 SS-005321 SS-005321 SS-005321 SS-005321 SS-006511 <td< td=""><td>BANCROFT ST
BANCROFT ST
BANCROFT ST
BANCROFT ST
BARCBORT ST
BATEMAN AV
BELIAY DR
BELIAY DR
BROCKHAVEN RD
BROCKHAVEN RD
CACTUSRIDGE ST
CACTUSRIDGE ST
CACTUSRIDGE ST
CACTUSRIDGE ST
CACTUSRIDGE ST
CACTUSRIDGE ST
CACTUSRIDGE ST
CACTUSRIDGE ST
CASS ST
CASS ST
CASS ST
CASS ST
CASS ST
CASS ST</td><td>ELM ST
DATE ST
CEDAR ST
GARLAND DR
PICCARD AV
PALM (SD) AV
SANTA CHRISTINA CT
EAST MTN NEW DR
PRECISION PARK IN
DEL SUR BL
TEQUILA WY
WHITE SAGE LN
ASH ST
CAREYBROOK LN
HIGHTREE LN
GATEWOOD IN
WOORNDGE WY
BRIARWOOD LN
CACTUSRIDGE ST
CACTUSRIDGE ST
CACTUSRIDGE ST
BEGIN
VIA TOMGA
WOORNDGE WY
ARCHER ST
AGATE ST
TURQUOISE ST
TURQUOISE ST
TOURMALINE ST
OPAL ST
OPAL ST</td><td>GRAPE ST
ELM ST
ELM ST
DATE ST
MADDEN AV
PETERLYNN DR
SANTA CHRISTINA CT
END
SANTA CHRISTINA CT
END
SANTA CHRISTINA CT
DEL SUR BL
SMYTHE AV
VIA ENCARTADORAS
END
WHITE SAGE LN
END
FALLS WY
OLD DAK DR
DEEP DELL RD
GATEWOOD LN
WOORDIDGE WY
CAREYBROOK LN
WOORDIDGE WY
CAREYBROOK LN
HIGHTREE LN
CAULFIELD DR
END
END
CEDAR ST
WHITE SAGE LN
CAULSTEW DR
PARROT ST
VIA TONGA
END
BROOKHAVEN RD
VAN NUYS ST
ARCHER ST
AGATE ST
TURQUOISE ST
SAPPHIRE ST
OPAL ST
OPAL ST</td><td>3
3
8
8
8
8
8
8
8
8
8
9
9
9
9
9
9
9
9
9
9
9
9
9</td><td>1289-F1
1289-F2
1289-F2
1330-C7
1350-F1
1330-87
1269-G3
1350-F2
1350-F2
1350-F2
1350-F2
1350-F2
1289-G2
1289-G2
1270-C1
1270-C2
1290-G4
1290-G5
1290-G5
1290-G5
1290-G5
1290-G5
1290-G5
1289-G2
1289-G2
1289-G2
1289-G2
1289-G2
1289-G2
1289-G2
1289-G2
1289-G2
1289-G2
1289-G2
1289-G2
1289-G2
1289-G2
1289-G2
1289-G2
1289-G2
1289-G2
1289-G2
1289-G2
1289-G2
1289-G2
1289-G2
1289-G2
1289-G2
1289-G2
1289-G2
1289-G2
1289-G2
1289-G2
1289-G2
1289-G2
1289-G2
1289-G2
1289-G2
1289-G2
1289-G2
1289-G2
1289-G2
1289-G2
1289-G2
1289-G2
1289-G2
1289-G2
1289-G2
1289-G2
1289-G2
1289-G2
1289-G2
1289-G2
1289-G2
1289-G2
1289-G2
1289-G2
1289-G2
1289-G2
1289-G2
1289-G2
1289-G2
1289-G2
1289-G2
1289-G2
1289-G2
1289-G2
1289-G2
1289-G2
1289-G2
1289-G2
1289-G5
1290-G5
1290-G5
1290-G5
1290-G5
1290-G5
1290-G5
1290-G5
1290-G5
1290-G5
1290-G5
1290-G5
1290-G5
1290-G5
1290-G5
1290-G5
1290-G5
1290-G5
1290-G5
1290-G5
1290-G5
1290-G5
1290-G5
1290-G5
1290-G5
1290-G5
1290-G5
1290-G5
1290-G5
1290-G5
1290-G5
1290-G5
1290-G5
1290-G5
1290-G5
1290-G5
1290-G5
1290-G5
1290-G5
1290-G5
1290-G5
1290-G5
1290-G5
1290-G5
1290-G5
1290-G5
1290-G5
1290-G5
1290-G5
1290-G5
1290-G5
1290-G5
1290-G5
1290-G5
1290-G5
1290-G5
1290-G5
1290-G5
1290-G5
1290-G5
1290-G5
1290-G5
1290-G5
1290-G5
1290-G5
1290-G5
1290-G5
1290-G5
1290-G5
1290-G5
1290-G5
1290-G5
1290-G5
1290-G5
1290-G5
1290-G5
1290-G5
1290-G5
1290-G5
1290-G5
1290-G5
1290-G5
1290-G5
1290-G5
1290-G5
1290-G5
1290-G5
1290-G5
1290-G5
1290-G5
1290-G5
1290-G5
1290-G5
1290-G5
1290-G5
1290-G5
1290-G5
1290-G5
1290-G5
1290-G5
1290-G5
1290-G5
1290-G5
1290-G5
1290-G5
1290-G5
1290-G5
1290-G5
1290-G5
1290-G5
1290-G5
1290-G5
1290-G5
1290-G5
1290-G5
1290-G5
1290-G5
1290-G5
1290-G5
1290-G5
1290-G5
1290-G5
1290-G5
1290-G5
1290-G5
1290-G5
1290-G5
1290-G5
1290-G5
1290-G5
1290-G5
1290-G5
1290-G5
1290-G5
1290-G5
1290-G5
120</td><td>Thursday
Thursday
Thursday
Thursday
Thursday
Thursday
Thursday
Thursday
Thursday
Thursday
Thursday
Thursday
Thursday
Thursday
Thursday
Thursday
Thursday
Thursday
Thursday
Thursday
Thursday
Thursday
Thursday
Thursday
Thursday
Thursday
Thursday
Thursday
Thursday
Thursday
Thursday
Thursday
Thursday
Thursday
Thursday
Thursday
Thursday
Thursday
Thursday
Thursday
Thursday
Thursday
Thursday
Thursday
Thursday
Thursday
Thursday
Thursday
Thursday
Thursday
Thursday
Thursday
Thursday
Thursday
Thursday
Thursday
Thursday
Thursday
Thursday
Thursday
Thursday
Thursday
Thursday
Thursday
Thursday
Thursday
Thursday
Thursday
Thursday
Thursday
Thursday
Thursday
Thursday
Thursday
Thursday
Thursday
Thursday
Thursday
Thursday
Thursday
Thursday
Thursday
Thursday
Thursday
Thursday
Thursday
Thursday
Thursday
Thursday
Thursday
Thursday
Thursday
Thursday
Thursday
Thursday
Thursday
Thursday
Thursday
Thursday
Thursday
Thursday
Thursday
Thursday
Thursday
Thursday
Thursday
Thursday
Thursday
Thursday
Thursday
Thursday
Thursday
Thursday
Thursday
Thursday
Thursday
Thursday
Thursday
Thursday
Thursday
Thursday
Thursday
Thursday
Thursday
Thursday
Thursday
Thursday
Thursday
Thursday
Thursday
Thursday
Thursday
Thursday
Thursday
Thursday
Thursday
Thursday
Thursday
Thursday
Thursday
Thursday
Thursday
Thursday
Thursday
Thursday
Thursday
Thursday
Thursday
Thursday
Thursday
Thursday
Thursday
Thursday
Thursday
Thursday
Thursday
Thursday
Thursday
Thursday
Thursday
Thursday
Thursday
Thursday
Thursday
Thursday
Thursday
Thursday
Thursday
Thursday</td><td>GREATER GOLDEN HILL
GREATER GOLDEN HILL
GREATER GOLDEN HILL
OTAY MESA-NESTOR
OTAY MESA-NESTOR
OTAY MESA-NESTOR
OTAY MESA-NESTOR
OTAY MESA-NESTOR
OTAY MESA-NESTOR
SAN YSIDRO
SAN YSIDRO
CITY HEIGHTS
COLLEGE AREA
COLLEGE AREA
SKYUNE-PARADISE HILLS
CITY HEIGHTS
CITY HE</td><td>Residential Residential Local Residential Local Local Local Local Local Local Local Local Residential <td< td=""></td<></td></td<></td> | SS-003486 SS-003487 SS-003487 SS-003488 SS-003488 SS-003481 SS-003481 SS-003481 SS-003481 SS-003481 SS-003482 SS-003482 SS-003482 SS-004192 SS-004192 SS-004495 SS-005012 SS-005013 SS-005013 SS-005014 SS-005185 SS-005317 SS-005320 SS-005321 SS-005321 SS-005321 SS-005321 SS-005321 SS-005321 SS-005321 SS-005321 SS-005321 SS-006511 <td< td=""><td>BANCROFT ST
BANCROFT ST
BANCROFT ST
BANCROFT ST
BARCBORT ST
BATEMAN AV
BELIAY DR
BELIAY DR
BROCKHAVEN RD
BROCKHAVEN RD
CACTUSRIDGE ST
CACTUSRIDGE ST
CACTUSRIDGE ST
CACTUSRIDGE ST
CACTUSRIDGE ST
CACTUSRIDGE ST
CACTUSRIDGE ST
CACTUSRIDGE ST
CASS ST
CASS ST
CASS ST
CASS ST
CASS ST
CASS ST</td><td>ELM ST
DATE ST
CEDAR ST
GARLAND DR
PICCARD AV
PALM (SD) AV
SANTA CHRISTINA CT
EAST MTN NEW DR
PRECISION PARK IN
DEL SUR BL
TEQUILA WY
WHITE SAGE LN
ASH ST
CAREYBROOK LN
HIGHTREE LN
GATEWOOD IN
WOORNDGE WY
BRIARWOOD LN
CACTUSRIDGE ST
CACTUSRIDGE ST
CACTUSRIDGE ST
BEGIN
VIA TOMGA
WOORNDGE WY
ARCHER ST
AGATE ST
TURQUOISE ST
TURQUOISE ST
TOURMALINE ST
OPAL ST
OPAL ST</td><td>GRAPE ST
ELM ST
ELM ST
DATE ST
MADDEN AV
PETERLYNN DR
SANTA CHRISTINA CT
END
SANTA CHRISTINA CT
END
SANTA CHRISTINA CT
DEL SUR BL
SMYTHE AV
VIA ENCARTADORAS
END
WHITE SAGE LN
END
FALLS WY
OLD DAK DR
DEEP DELL RD
GATEWOOD LN
WOORDIDGE WY
CAREYBROOK LN
WOORDIDGE WY
CAREYBROOK LN
HIGHTREE LN
CAULFIELD DR
END
END
CEDAR ST
WHITE SAGE LN
CAULSTEW DR
PARROT ST
VIA TONGA
END
BROOKHAVEN RD
VAN NUYS ST
ARCHER ST
AGATE ST
TURQUOISE ST
SAPPHIRE ST
OPAL ST
OPAL ST</td><td>3
3
8
8
8
8
8
8
8
8
8
9
9
9
9
9
9
9
9
9
9
9
9
9</td><td>1289-F1
1289-F2
1289-F2
1330-C7
1350-F1
1330-87
1269-G3
1350-F2
1350-F2
1350-F2
1350-F2
1350-F2
1289-G2
1289-G2
1270-C1
1270-C2
1290-G4
1290-G5
1290-G5
1290-G5
1290-G5
1290-G5
1290-G5
1289-G2
1289-G2
1289-G2
1289-G2
1289-G2
1289-G2
1289-G2
1289-G2
1289-G2
1289-G2
1289-G2
1289-G2
1289-G2
1289-G2
1289-G2
1289-G2
1289-G2
1289-G2
1289-G2
1289-G2
1289-G2
1289-G2
1289-G2
1289-G2
1289-G2
1289-G2
1289-G2
1289-G2
1289-G2
1289-G2
1289-G2
1289-G2
1289-G2
1289-G2
1289-G2
1289-G2
1289-G2
1289-G2
1289-G2
1289-G2
1289-G2
1289-G2
1289-G2
1289-G2
1289-G2
1289-G2
1289-G2
1289-G2
1289-G2
1289-G2
1289-G2
1289-G2
1289-G2
1289-G2
1289-G2
1289-G2
1289-G2
1289-G2
1289-G2
1289-G2
1289-G2
1289-G2
1289-G2
1289-G2
1289-G2
1289-G2
1289-G2
1289-G2
1289-G5
1290-G5
1290-G5
1290-G5
1290-G5
1290-G5
1290-G5
1290-G5
1290-G5
1290-G5
1290-G5
1290-G5
1290-G5
1290-G5
1290-G5
1290-G5
1290-G5
1290-G5
1290-G5
1290-G5
1290-G5
1290-G5
1290-G5
1290-G5
1290-G5
1290-G5
1290-G5
1290-G5
1290-G5
1290-G5
1290-G5
1290-G5
1290-G5
1290-G5
1290-G5
1290-G5
1290-G5
1290-G5
1290-G5
1290-G5
1290-G5
1290-G5
1290-G5
1290-G5
1290-G5
1290-G5
1290-G5
1290-G5
1290-G5
1290-G5
1290-G5
1290-G5
1290-G5
1290-G5
1290-G5
1290-G5
1290-G5
1290-G5
1290-G5
1290-G5
1290-G5
1290-G5
1290-G5
1290-G5
1290-G5
1290-G5
1290-G5
1290-G5
1290-G5
1290-G5
1290-G5
1290-G5
1290-G5
1290-G5
1290-G5
1290-G5
1290-G5
1290-G5
1290-G5
1290-G5
1290-G5
1290-G5
1290-G5
1290-G5
1290-G5
1290-G5
1290-G5
1290-G5
1290-G5
1290-G5
1290-G5
1290-G5
1290-G5
1290-G5
1290-G5
1290-G5
1290-G5
1290-G5
1290-G5
1290-G5
1290-G5
1290-G5
1290-G5
1290-G5
1290-G5
1290-G5
1290-G5
1290-G5
1290-G5
1290-G5
1290-G5
1290-G5
1290-G5
1290-G5
1290-G5
1290-G5
1290-G5
1290-G5
1290-G5
1290-G5
1290-G5
1290-G5
1290-G5
1290-G5
1290-G5
1290-G5
1290-G5
1290-G5
1290-G5
1290-G5
1290-G5
1290-G5
1290-G5
1290-G5
1290-G5
1290-G5
120</td><td>Thursday
Thursday
Thursday
Thursday
Thursday
Thursday
Thursday
Thursday
Thursday
Thursday
Thursday
Thursday
Thursday
Thursday
Thursday
Thursday
Thursday
Thursday
Thursday
Thursday
Thursday
Thursday
Thursday
Thursday
Thursday
Thursday
Thursday
Thursday
Thursday
Thursday
Thursday
Thursday
Thursday
Thursday
Thursday
Thursday
Thursday
Thursday
Thursday
Thursday
Thursday
Thursday
Thursday
Thursday
Thursday
Thursday
Thursday
Thursday
Thursday
Thursday
Thursday
Thursday
Thursday
Thursday
Thursday
Thursday
Thursday
Thursday
Thursday
Thursday
Thursday
Thursday
Thursday
Thursday
Thursday
Thursday
Thursday
Thursday
Thursday
Thursday
Thursday
Thursday
Thursday
Thursday
Thursday
Thursday
Thursday
Thursday
Thursday
Thursday
Thursday
Thursday
Thursday
Thursday
Thursday
Thursday
Thursday
Thursday
Thursday
Thursday
Thursday
Thursday
Thursday
Thursday
Thursday
Thursday
Thursday
Thursday
Thursday
Thursday
Thursday
Thursday
Thursday
Thursday
Thursday
Thursday
Thursday
Thursday
Thursday
Thursday
Thursday
Thursday
Thursday
Thursday
Thursday
Thursday
Thursday
Thursday
Thursday
Thursday
Thursday
Thursday
Thursday
Thursday
Thursday
Thursday
Thursday
Thursday
Thursday
Thursday
Thursday
Thursday
Thursday
Thursday
Thursday
Thursday
Thursday
Thursday
Thursday
Thursday
Thursday
Thursday
Thursday
Thursday
Thursday
Thursday
Thursday
Thursday
Thursday
Thursday
Thursday
Thursday
Thursday
Thursday
Thursday
Thursday
Thursday
Thursday
Thursday
Thursday
Thursday
Thursday
Thursday
Thursday
Thursday
Thursday
Thursday
Thursday
Thursday</td><td>GREATER GOLDEN HILL
GREATER GOLDEN HILL
GREATER GOLDEN HILL
OTAY MESA-NESTOR
OTAY MESA-NESTOR
OTAY MESA-NESTOR
OTAY MESA-NESTOR
OTAY MESA-NESTOR
OTAY MESA-NESTOR
SAN YSIDRO
SAN YSIDRO
CITY HEIGHTS
COLLEGE AREA
COLLEGE AREA
SKYUNE-PARADISE HILLS
CITY HEIGHTS
CITY HE</td><td>Residential Residential Local Residential Local Local Local Local Local Local Local Local Residential <td< td=""></td<></td></td<> | BANCROFT ST
BANCROFT ST
BANCROFT ST
BANCROFT ST
BARCBORT ST
BATEMAN AV
BELIAY DR
BELIAY DR
BROCKHAVEN RD
BROCKHAVEN RD
CACTUSRIDGE ST
CACTUSRIDGE ST
CACTUSRIDGE ST
CACTUSRIDGE ST
CACTUSRIDGE ST
CACTUSRIDGE ST
CACTUSRIDGE ST
CACTUSRIDGE ST
CASS ST
CASS ST
CASS ST
CASS ST
CASS ST
CASS ST | ELM ST
DATE ST
CEDAR ST
GARLAND DR
PICCARD AV
PALM (SD) AV
SANTA CHRISTINA CT
EAST MTN NEW DR
PRECISION PARK IN
DEL SUR BL
TEQUILA WY
WHITE SAGE LN
ASH ST
CAREYBROOK LN
HIGHTREE LN
GATEWOOD IN
WOORNDGE WY
BRIARWOOD LN
CACTUSRIDGE ST
CACTUSRIDGE ST
CACTUSRIDGE ST
BEGIN
VIA TOMGA
WOORNDGE WY
ARCHER ST
AGATE ST
TURQUOISE ST
TURQUOISE ST
TOURMALINE ST
OPAL ST
OPAL ST | GRAPE ST
ELM ST
ELM ST
DATE ST
MADDEN AV
PETERLYNN DR
SANTA CHRISTINA CT
END
SANTA CHRISTINA CT
END
SANTA CHRISTINA CT
DEL SUR BL
SMYTHE AV
VIA ENCARTADORAS
END
WHITE SAGE LN
END
FALLS WY
OLD DAK DR
DEEP DELL RD
GATEWOOD LN
WOORDIDGE WY
CAREYBROOK LN
WOORDIDGE WY
CAREYBROOK LN
HIGHTREE LN
CAULFIELD DR
END
END
CEDAR ST
WHITE SAGE LN
CAULSTEW DR
PARROT ST
VIA TONGA
END
BROOKHAVEN RD
VAN NUYS ST
ARCHER ST
AGATE ST
TURQUOISE ST
SAPPHIRE ST
OPAL ST
OPAL ST | 3
3
8
8
8
8
8
8
8
8
8
9
9
9
9
9
9
9
9
9
9
9
9
9 | 1289-F1
1289-F2
1289-F2
1330-C7
1350-F1
1330-87
1269-G3
1350-F2
1350-F2
1350-F2
1350-F2
1350-F2
1289-G2
1289-G2
1270-C1
1270-C2
1290-G4
1290-G5
1290-G5
1290-G5
1290-G5
1290-G5
1290-G5
1289-G2
1289-G2
1289-G2
1289-G2
1289-G2
1289-G2
1289-G2
1289-G2
1289-G2
1289-G2
1289-G2
1289-G2
1289-G2
1289-G2
1289-G2
1289-G2
1289-G2
1289-G2
1289-G2
1289-G2
1289-G2
1289-G2
1289-G2
1289-G2
1289-G2
1289-G2
1289-G2
1289-G2
1289-G2
1289-G2
1289-G2
1289-G2
1289-G2
1289-G2
1289-G2
1289-G2
1289-G2
1289-G2
1289-G2
1289-G2
1289-G2
1289-G2
1289-G2
1289-G2
1289-G2
1289-G2
1289-G2
1289-G2
1289-G2
1289-G2
1289-G2
1289-G2
1289-G2
1289-G2
1289-G2
1289-G2
1289-G2
1289-G2
1289-G2
1289-G2
1289-G2
1289-G2
1289-G2
1289-G2
1289-G2
1289-G2
1289-G2
1289-G2
1289-G5
1290-G5
1290-G5
1290-G5
1290-G5
1290-G5
1290-G5
1290-G5
1290-G5
1290-G5
1290-G5
1290-G5
1290-G5
1290-G5
1290-G5
1290-G5
1290-G5
1290-G5
1290-G5
1290-G5
1290-G5
1290-G5
1290-G5
1290-G5
1290-G5
1290-G5
1290-G5
1290-G5
1290-G5
1290-G5
1290-G5
1290-G5
1290-G5
1290-G5
1290-G5
1290-G5
1290-G5
1290-G5
1290-G5
1290-G5
1290-G5
1290-G5
1290-G5
1290-G5
1290-G5
1290-G5
1290-G5
1290-G5
1290-G5
1290-G5
1290-G5
1290-G5
1290-G5
1290-G5
1290-G5
1290-G5
1290-G5
1290-G5
1290-G5
1290-G5
1290-G5
1290-G5
1290-G5
1290-G5
1290-G5
1290-G5
1290-G5
1290-G5
1290-G5
1290-G5
1290-G5
1290-G5
1290-G5
1290-G5
1290-G5
1290-G5
1290-G5
1290-G5
1290-G5
1290-G5
1290-G5
1290-G5
1290-G5
1290-G5
1290-G5
1290-G5
1290-G5
1290-G5
1290-G5
1290-G5
1290-G5
1290-G5
1290-G5
1290-G5
1290-G5
1290-G5
1290-G5
1290-G5
1290-G5
1290-G5
1290-G5
1290-G5
1290-G5
1290-G5
1290-G5
1290-G5
1290-G5
1290-G5
1290-G5
1290-G5
1290-G5
1290-G5
1290-G5
1290-G5
1290-G5
1290-G5
1290-G5
1290-G5
1290-G5
1290-G5
1290-G5
1290-G5
1290-G5
1290-G5
1290-G5
1290-G5
1290-G5
1290-G5
1290-G5
1290-G5
1290-G5
1290-G5
1290-G5
1290-G5
1290-G5
1290-G5
120 | Thursday
Thursday
Thursday
Thursday
Thursday
Thursday
Thursday
Thursday
Thursday
Thursday
Thursday
Thursday
Thursday
Thursday
Thursday
Thursday
Thursday
Thursday
Thursday
Thursday
Thursday
Thursday
Thursday
Thursday
Thursday
Thursday
Thursday
Thursday
Thursday
Thursday
Thursday
Thursday
Thursday
Thursday
Thursday
Thursday
Thursday
Thursday
Thursday
Thursday
Thursday
Thursday
Thursday
Thursday
Thursday
Thursday
Thursday
Thursday
Thursday
Thursday
Thursday
Thursday
Thursday
Thursday
Thursday
Thursday
Thursday
Thursday
Thursday
Thursday
Thursday
Thursday
Thursday
Thursday
Thursday
Thursday
Thursday
Thursday
Thursday
Thursday
Thursday
Thursday
Thursday
Thursday
Thursday
Thursday
Thursday
Thursday
Thursday
Thursday
Thursday
Thursday
Thursday
Thursday
Thursday
Thursday
Thursday
Thursday
Thursday
Thursday
Thursday
Thursday
Thursday
Thursday
Thursday
Thursday
Thursday
Thursday
Thursday
Thursday
Thursday
Thursday
Thursday
Thursday
Thursday
Thursday
Thursday
Thursday
Thursday
Thursday
Thursday
Thursday
Thursday
Thursday
Thursday
Thursday
Thursday
Thursday
Thursday
Thursday
Thursday
Thursday
Thursday
Thursday
Thursday
Thursday
Thursday
Thursday
Thursday
Thursday
Thursday
Thursday
Thursday
Thursday
Thursday
Thursday
Thursday
Thursday
Thursday
Thursday
Thursday
Thursday
Thursday
Thursday
Thursday
Thursday
Thursday
Thursday
Thursday
Thursday
Thursday
Thursday
Thursday
Thursday
Thursday
Thursday
Thursday
Thursday
Thursday
Thursday
Thursday
Thursday
Thursday
Thursday
Thursday
Thursday
Thursday
Thursday
Thursday | GREATER GOLDEN HILL
GREATER GOLDEN HILL
GREATER GOLDEN HILL
OTAY MESA-NESTOR
OTAY MESA-NESTOR
OTAY MESA-NESTOR
OTAY MESA-NESTOR
OTAY MESA-NESTOR
OTAY MESA-NESTOR
SAN YSIDRO
SAN YSIDRO
CITY HEIGHTS
COLLEGE AREA
COLLEGE AREA
SKYUNE-PARADISE HILLS
CITY HEIGHTS
CITY HE | Residential Local Residential Local Local Local Local Local Local Local Local Residential Residential Residential Residential Residential Residential Residential Residential Residential Residential <td< td=""></td<> |
| \$2222 \$2222 </td <td>SS-003486 SS-003487 SS-003487 SS-003488 SS-003488 SS-003488 SS-003488 SS-003487 SS-003886 SS-003887 SS-003887 SS-004972 SS-004972 SS-004972 SS-004973 SS-004972 SS-004972 SS-004973 SS-004973 SS-005011 SS-005013 SS-005013 SS-005013 SS-005136 SS-005131 SS-005316 SS-005317 SS-005321 SS-00612 SS-006612 SS-006613 SS-006614 SS-006615</td> <td>BANCROFT ST
BANCROFT ST
BANCROFT ST
BANCROFT ST
BARCBORT ST
BAREMAN AV
BELIAY DR
BELIAY DR
BELIAY DR
BELIAY DR
BELIAY DR
BEVER BL
BEYER BL
BEYER BL
BEYER BL
BEYER BL
BEYER BL
BEYER BL
BROCKAAVEN RD
BROCKBAVEW DR
BROCKBAVEN RD
BROCKHAVEN RD
CACTUSRIDGE ST
CACTUSRIDGE ST
CACTUSRIDGE ST
CALLSRIDGE ST
CASS ST
CASS ST
CASS ST
CASS ST</td> <td>ELM ST
DATE ST
CEDAR ST
GARLAND DR
PICCARD AV
PALM (SB) AV
EAST MTN VIEW DR
PRECISION PARK LM
DEL SUR BL
TEQUILA WY
WHITE SAGE LN
GARLWAY
GBRD ST
GARLST
GARLST
GARLST
CAREYBROOK LM
WOODRIDGE WY
BRIARWOOD IN
CHADWELL AV
CACTUSRIDGE ST
CACTUSRIDGE ST
CACTUSRIDGE ST
BEGIN
WA TONGA
WOODRIDGE WY
ARCHEN ST
AGATE ST
TURQUOSE ST
SAPPHIRE ST
TOURMALINE ST
TOURMALINE ST</td> <td>GRAPE ST
ELM ST
ELM ST
DATE ST
MADDEN AV
PETERLYNN DR
SANTA CHRISTINA CT
END
39TH ST
DEL SUR BL
SMYTHE AV
VIA ENCATADORAS
END
WHITE SAGE LN
GATEWOOD LN
GATEWOOD LN
GATEWOOD LN
CAREYBROOK LN
HIGHTREE LN
CALIFIELD DR
EEDD ELK RD
CATUSVIEW DR
CATUSVIEW DR
CACTUSVIEW DR
CACTUSVIEW DR
CACTUSVIEW DR
PARROT ST
VIA TONGA
END
SROOKHAVEN RD
VAN NUYS ST
ARCHER ST
ARCHER ST
ARCHER ST
SAPPHIRE ST
TURQUOISE ST
SAPPHIRE ST
TURUNALINE ST</td> <td>3
3
3
8
8
8
8
8
8
8
8
8
8
8
8
8
8
8
8
9
9
9
9
9
9
9
9
9
9
9
9
9
9
9
9
9
9
9
9</td> <td>1289-F1
1289-F2
1289-F2
1330-C7
1350-F1
1330-B7
1269-G3
1350-F2
1350-F3
1350-F2
1289-G2
1289-G2
1270-C1
1270-C1
1270-C2
1290-G4
1290-G5
1290-G5
1290-G5
1290-G5
1290-G5
1290-G5
1290-G5
1290-G5
1290-G5
1289-G2
1289-G2
1289-G2
1289-G2
1289-G2
1289-G2
1289-G2
1289-G2
1289-G2
1289-G2
1289-G2
1289-G2
1289-G2
1289-G2
1289-G2
1289-G2
1289-G2
1289-G2
1289-G2
1289-G2
1289-G5
1290-G5
1247-H4
1247-H4
1247-H4
1247-H4</td> <td>Thursday
Thursday
Thursday
Thursday
Thursday
Thursday
Thursday
Thursday
Thursday
Thursday
Thursday
Thursday
Thursday
Thursday
Thursday
Thursday
Thursday
Thursday
Thursday
Thursday
Thursday
Thursday
Thursday
Thursday
Thursday
Thursday
Thursday
Thursday
Thursday
Thursday
Thursday
Thursday
Thursday
Thursday
Thursday
Thursday
Thursday
Thursday
Thursday
Thursday
Thursday
Thursday
Thursday
Thursday
Thursday
Thursday
Thursday
Thursday
Thursday
Thursday
Thursday
Thursday
Thursday
Thursday
Thursday
Thursday
Thursday
Thursday
Thursday
Thursday
Thursday
Thursday
Thursday
Thursday
Thursday
Thursday
Thursday
Thursday
Thursday
Thursday
Thursday
Thursday
Thursday
Thursday
Thursday
Thursday
Thursday
Thursday
Thursday
Thursday
Thursday
Thursday
Thursday
Thursday
Thursday
Thursday
Thursday
Thursday
Thursday
Thursday
Thursday
Thursday
Thursday
Thursday
Thursday
Thursday
Thursday
Thursday
Thursday
Thursday
Thursday
Thursday
Thursday
Thursday
Thursday
Thursday
Thursday
Thursday
Thursday
Thursday
Thursday
Thursday
Thursday
Thursday
Thursday
Thursday
Thursday
Thursday
Thursday
Thursday
Thursday
Thursday
Thursday
Thursday
Thursday
Thursday
Thursday
Thursday
Thursday
Thursday
Thursday
Thursday
Thursday
Thursday
Thursday
Thursday
Thursday
Thursday
Thursday
Thursday
Thursday
Thursday
Thursday
Thursday
Thursday
Thursday
Thursday
Thursday
Thursday
Thursday
Thursday
Thursday</td> <td>GREATER GOLDEN HILL
GREATER GOLDEN HILL
GREATER GOLDEN HILL
OTAY MESA-NESTOR
OTAY MESA-NESTOR
OTAY MESA-NESTOR
OTAY MESA-NESTOR
OTAY MESA-NESTOR
NORMAL HEIGHTS
SAN YSIDRO
SAN YSIDRO
SAN YSIDRO
CITY HEIGHTS
CITLEGE AREA
COLLEGE AREA
COLLEGE AREA
COLLEGE AREA
SKYLINE-PARADISE HILLS
SKYLINE-PARADISE HILLS
SKYLINE-PARADISE HILLS
SKYLINE-PARADISE HILLS
SKYLINE-PARADISE HILLS
SKYLINE-PARADISE HILLS
SKYLINE-PARADISE HILLS
SKYLINE-PARADISE HILLS
CITY HEIGHTS
CITY HEIGHTS
CITY</td> <td>Residential Residential Local Local Local Local Local Local Local Residential Residential <t< td=""></t<></td>
 | SS-003486 SS-003487 SS-003487 SS-003488 SS-003488 SS-003488 SS-003488 SS-003487 SS-003886 SS-003887 SS-003887 SS-004972 SS-004972 SS-004972 SS-004973 SS-004972 SS-004972 SS-004973 SS-004973 SS-005011 SS-005013 SS-005013 SS-005013 SS-005136 SS-005131 SS-005316 SS-005317 SS-005321 SS-00612 SS-006612 SS-006613 SS-006614 SS-006615

 | BANCROFT ST
BANCROFT ST
BANCROFT ST
BANCROFT ST
BARCBORT ST
BAREMAN AV
BELIAY DR
BELIAY DR
BELIAY DR
BELIAY DR
BELIAY DR
BEVER BL
BEYER BL
BEYER BL
BEYER BL
BEYER BL
BEYER BL
BEYER BL
BROCKAAVEN RD
BROCKBAVEW DR
BROCKBAVEN RD
BROCKHAVEN RD
CACTUSRIDGE ST
CACTUSRIDGE ST
CACTUSRIDGE ST
CALLSRIDGE ST
CASS ST
CASS ST
CASS ST
CASS ST | ELM ST
DATE ST
CEDAR ST
GARLAND DR
PICCARD AV
PALM (SB) AV
EAST MTN VIEW DR
PRECISION PARK LM
DEL SUR BL
TEQUILA WY
WHITE SAGE LN
GARLWAY
GBRD ST
GARLST
GARLST
GARLST
CAREYBROOK LM
WOODRIDGE WY
BRIARWOOD IN
CHADWELL AV
CACTUSRIDGE ST
CACTUSRIDGE ST
CACTUSRIDGE ST
BEGIN
WA TONGA
WOODRIDGE WY
ARCHEN ST
AGATE ST
TURQUOSE ST
SAPPHIRE ST
TOURMALINE ST
TOURMALINE ST | GRAPE ST
ELM ST
ELM ST
DATE ST
MADDEN AV
PETERLYNN DR
SANTA CHRISTINA CT
END
39TH ST
DEL SUR BL
SMYTHE AV
VIA ENCATADORAS
END
WHITE SAGE LN
GATEWOOD LN
GATEWOOD LN
GATEWOOD LN
CAREYBROOK LN
HIGHTREE LN
CALIFIELD DR
EEDD ELK RD
CATUSVIEW DR
CATUSVIEW DR
CACTUSVIEW DR
CACTUSVIEW DR
CACTUSVIEW DR
PARROT ST
VIA TONGA
END
SROOKHAVEN RD
VAN NUYS ST
ARCHER ST
ARCHER ST
ARCHER ST
SAPPHIRE ST
TURQUOISE ST
SAPPHIRE ST
TURUNALINE ST | 3
3
3
8
8
8
8
8
8
8
8
8
8
8
8
8
8
8
8
9
9
9
9
9
9
9
9
9
9
9
9
9
9
9
9
9
9
9
9
 | 1289-F1
1289-F2
1289-F2
1330-C7
1350-F1
1330-B7
1269-G3
1350-F2
1350-F3
1350-F2
1289-G2
1289-G2
1270-C1
1270-C1
1270-C2
1290-G4
1290-G5
1290-G5
1290-G5
1290-G5
1290-G5
1290-G5
1290-G5
1290-G5
1290-G5
1289-G2
1289-G2
1289-G2
1289-G2
1289-G2
1289-G2
1289-G2
1289-G2
1289-G2
1289-G2
1289-G2
1289-G2
1289-G2
1289-G2
1289-G2
1289-G2
1289-G2
1289-G2
1289-G2
1289-G2
1289-G5
1290-G5
1247-H4
1247-H4
1247-H4
1247-H4 | Thursday
Thursday
Thursday
Thursday
Thursday
Thursday
Thursday
Thursday
Thursday
Thursday
Thursday
Thursday
Thursday
Thursday
Thursday
Thursday
Thursday
Thursday
Thursday
Thursday
Thursday
Thursday
Thursday
Thursday
Thursday
Thursday
Thursday
Thursday
Thursday
Thursday
Thursday
Thursday
Thursday
Thursday
Thursday
Thursday
Thursday
Thursday
Thursday
Thursday
Thursday
Thursday
Thursday
Thursday
Thursday
Thursday
Thursday
Thursday
Thursday
Thursday
Thursday
Thursday
Thursday
Thursday
Thursday
Thursday
Thursday
Thursday
Thursday
Thursday
Thursday
Thursday
Thursday
Thursday
Thursday
Thursday
Thursday
Thursday
Thursday
Thursday
Thursday
Thursday
Thursday
Thursday
Thursday
Thursday
Thursday
Thursday
Thursday
Thursday
Thursday
Thursday
Thursday
Thursday
Thursday
Thursday
Thursday
Thursday
Thursday
Thursday
Thursday
Thursday
Thursday
Thursday
Thursday
Thursday
Thursday
Thursday
Thursday
Thursday
Thursday
Thursday
Thursday
Thursday
Thursday
Thursday
Thursday
Thursday
Thursday
Thursday
Thursday
Thursday
Thursday
Thursday
Thursday
Thursday
Thursday
Thursday
Thursday
Thursday
Thursday
Thursday
Thursday
Thursday
Thursday
Thursday
Thursday
Thursday
Thursday
Thursday
Thursday
Thursday
Thursday
Thursday
Thursday
Thursday
Thursday
Thursday
Thursday
Thursday
Thursday
Thursday
Thursday
Thursday
Thursday
Thursday
Thursday
Thursday
Thursday
Thursday
Thursday
Thursday | GREATER GOLDEN HILL
GREATER GOLDEN HILL
GREATER GOLDEN HILL
OTAY MESA-NESTOR
OTAY MESA-NESTOR
OTAY MESA-NESTOR
OTAY MESA-NESTOR
OTAY MESA-NESTOR
NORMAL HEIGHTS
SAN YSIDRO
SAN YSIDRO
SAN YSIDRO
CITY HEIGHTS
CITLEGE AREA
COLLEGE AREA
COLLEGE AREA
COLLEGE AREA
SKYLINE-PARADISE HILLS
SKYLINE-PARADISE HILLS
SKYLINE-PARADISE HILLS
SKYLINE-PARADISE
HILLS
SKYLINE-PARADISE HILLS
SKYLINE-PARADISE HILLS
SKYLINE-PARADISE HILLS
SKYLINE-PARADISE HILLS
CITY HEIGHTS
CITY | Residential Local Local Local Local Local Local Local Residential Residential <t< td=""></t<> |
| \$2222 \$2222 </td <td>SS-003486 SS-003487 SS-003487 SS-003488 SS-003488 SS-003487 SS-003488 SS-003487 SS-003867 SS-003886 SS-003887 SS-003887 SS-004191 SS-004191 SS-004495 SS-004874 SS-004874 SS-004874 SS-004873 SS-0004874 SS-0004873 SS-0004874 SS-0004874 SS-000511 SS-000513 SS-005014 SS-005015 SS-005185 SS-005317 SS-0005317 SS-0005317 SS-0005312 SS-0005312 SS-000614 SS-000615</td> <td>BANCROFT ST
BANCROFT ST
BANCROFT ST
BANCROFT ST
BARDUR DR
BELIAY DR
BROCKBARE DL
BROCKHAVEN RD
BROCKHAVEN RD
CACTUSRIGGE ST
CACTUSRIGGE ST
CASS ST
CAUFIELD DR</td> <td>ELM ST
DATE ST
CEDAR ST
GARLAND DR
PICCARD AV
PALM (SB) AV
SANTA CHRISTINA CT
EAST MTN VIEW DR
PRECISION PARK IN
DEL SUR BL
TEQUILA WY
WHITE SAGE IN
ASH ST
FALLS WY
G3RD ST
SIENA ST
CAREYBROOK IN
HIGHTREE IN
GATEWOOD IN
WOODRIDGE WY
BRIARWOOD RD
CHADWELL AV
CACTUSRIDGE ST
BEGIN
WHITE SAGE IN
CACTUSRIDGE ST
BEGIN
VIA TONGA
WOODRIDGE WY
ARCHER ST
TOURMALINE ST
OPAL ST
LORING ST
WILBUR AV
MADEN AV
DRACMA DR</td> <td>GRAPE ST
ELM ST
ELM ST
DATE ST
MADDEN AV
PETERLYNN DR
SANTA CHRSTINA CT
END
SANTA CHRSTINA CT
END
SANTA CHRSTINA CT
END
WHITE SAGE LN
END
FALLS WY
OLD DAK DR
DEEP DELL RD
GATEWOOD I.N
WOOR DOED MAY
CAREYBROOK I.N
HIGHTREE LN
CAULFIELD DR
END
END
CEDAR ST
WHITE SAGE LN
CACTUSRIDGE CT
VIA TONGA
END
BROOKHAVEN RD
VAN NUYS ST
ARCHER ST
AGATE ST
TURQUIDIES ST
SAPPHIRE ST
OPALST
LDRING ST
DOEN AV</td> <td>3
3
8
8
8
8
8
8
8
8
8
8
8
8
8</td> <td>1289-F1
1289-F2
1289-F2
1330-C7
1350-F1
1330-B7
1330-B7
1330-B7
1350-F2
1350-F2
1350-F2
1350-F2
1350-F2
1289-G2
1289-G2
1270-C1
1270-C2
1290-G4
1290-G5
1290-G5
1290-G5
1290-G5
1290-G5
1290-G5
1289-G2
1289-G2
1289-G2
1289-G2
1289-G2
1289-G2
1289-G2
1289-G2
1289-G2
1289-G2
1289-G2
1289-G2
1289-G2
1289-G2
1289-G2
1289-G2
1289-G2
1289-G2
1289-G2
1289-G2
1289-G2
1289-G2
1289-G2
1289-G2
1289-G2
1289-G2
1289-G2
1289-G2
1289-G2
1289-G2
1289-G2
1289-G2
1289-G2
1289-G2
1289-G2
1289-G2
1289-G2
1289-G2
1289-G2
1289-G2
1289-G2
1289-G2
1289-G2
1289-G2
1289-G2
1289-G2
1289-G2
1289-G2
1289-G2
1289-G2
1289-G2
1289-G2
1289-G2
1289-G2
1289-G2
1289-G2
1289-G2
1289-G2
1289-G2
1289-G2
1289-G2
1289-G2
1289-G2
1289-G2
1289-G2
1289-G2
1289-G2
1289-G2
1289-G2
1289-G2
1289-G2
1289-G2
1289-G2
1289-G2
1289-G2
1289-G2
1289-G2
1289-G2
1289-G2
1289-G2
1289-G2
1289-G2
1289-G2
1289-G2
1289-G2
1289-G2
1289-G2
1289-G2
1289-G2
1289-G2
1289-G2
1289-G2
1289-G2
1289-G2
1289-G2
1289-G2
1289-G2
1289-G2
1289-G2
1289-G2
1289-G2
1289-G2
1289-G2
1289-G2
1289-G2
1289-G2
1289-G2
1289-G2
1289-G2
1289-G2
1289-G2
1289-G2
1289-G2
1289-G2
1289-G2
1289-G2
1289-G2
1289-G2
1289-G2
1289-G2
1289-G2
1289-G2
1289-G2
1289-G2
1289-G2
1289-G2
1289-G2
1289-G2
1289-G2
1289-G2
1289-G2
1289-G2
1289-G2
1289-G2
1289-G2
1289-G2
1289-G2
1289-G2
1289-G2
1289-G2
1289-G2
1289-G2
1289-G2
1289-G2
1289-G2
1289-G2
1287-H4
1247-H4
1247-H5
1230-C7
1330-C7
1330-C7
1330-C7
1330-C7
1330-C7
1330-C7
1330-C7
1330-C7
1330-C7
1330-C7
1330-C7
1330-C7
1330-C7
1330-C7
1330-C7
1330-C7
1330-C7
1330-C7
1330-C7
1330-C7
1330-C7
1330-C7
1330-C7
1330-C7
1330-C7
1330-C7
1330-C7
1330-C7
1330-C7
130-C7
130-C7
130-C7
130-C7
130-C7
130-C7
130-C7
130-C7
130-C7
130-C7
130-C7
130-C7
130-C7
130-C7
130-C7
130-C7
130-C7
130-C7
130-C7
130-C7
130-C7
130-C7
130-C7
130-C7
130-C7
130-C7
120-C7
120</td> <td>Thursday
Thursday
Thursday
Thursday
Thursday
Thursday
Thursday
Thursday
Thursday
Thursday
Thursday
Thursday
Thursday
Thursday
Thursday
Thursday
Thursday
Thursday
Thursday
Thursday
Thursday
Thursday
Thursday
Thursday
Thursday
Thursday
Thursday
Thursday
Thursday
Thursday
Thursday
Thursday
Thursday
Thursday
Thursday
Thursday
Thursday
Thursday
Thursday
Thursday
Thursday
Thursday
Thursday
Thursday
Thursday
Thursday
Thursday
Thursday
Thursday
Thursday
Thursday
Thursday
Thursday
Thursday
Thursday
Thursday
Thursday
Thursday
Thursday
Thursday
Thursday
Thursday
Thursday
Thursday
Thursday
Thursday
Thursday
Thursday
Thursday
Thursday
Thursday
Thursday
Thursday
Thursday
Thursday
Thursday
Thursday
Thursday
Thursday
Thursday
Thursday
Thursday
Thursday
Thursday
Thursday
Thursday
Thursday
Thursday
Thursday
Thursday
Thursday
Thursday
Thursday
Thursday
Thursday
Thursday
Thursday
Thursday
Thursday
Thursday
Thursday
Thursday
Thursday
Thursday
Thursday
Thursday
Thursday
Thursday
Thursday
Thursday
Thursday
Thursday
Thursday
Thursday
Thursday
Thursday
Thursday
Thursday
Thursday
Thursday
Thursday
Thursday
Thursday
Thursday
Thursday
Thursday
Thursday
Thursday
Thursday
Thursday
Thursday
Thursday
Thursday
Thursday
Thursday
Thursday
Thursday
Thursday
Thursday
Thursday
Thursday
Thursday
Thursday
Thursday
Thursday
Thursday
Thursday
Thursday
Thursday
Thursday
Thursday
Thursday
Thursday
Thursday
Thursday
Thursday
Thursday
Thursday
Thursday
Thursday
Thursday
Thursday
Thursday
Thursday
Thursday
Thursday
Thursday
Thursday
Thursday</td> <td>GREATER GOLDEN HILL
GREATER GOLDEN HILL
GREATER GOLDEN HILL
OTAY MESA-NESTOR
OTAY MESA-NESTOR
OTAY MESA-NESTOR
OTAY MESA-NESTOR
OTAY MESA-NESTOR
OTAY MESA-NESTOR
OTAY MESA-NESTOR
SAN YSIDRO
SAN YSIDRO
CITY HEIGHTS
COLLEGE AREA
COLLEGE AREA
SKYUNE-PARADISE HILLS
SKYUNE-PARADISE HILLS
SKYUNE-PARADISE HILLS
CITY HEIGHTS
CITY HEIGHT</td>
<td>Residential
Residential
Residential
Residential
Residential
Residential
Residential
Residential
Residential
Residential
Residential
Residential
Residential
Residential
Residential
Residential
Residential
Residential
Residential
Residential
Residential
Residential
Residential
Residential
Residential
Residential
Residential
Residential
Residential
Residential
Residential
Residential
Residential
Residential
Residential
Residential
Residential
Residential
Residential
Residential
Residential
Residential
Residential
Residential
Residential
Residential
Residential
Residential
Residential
Residential
Residential
Residential
Residential
Residential
Residential
Residential
Residential
Residential
Residential
Residential
Residential
Residential
Residential
Residential
Residential
Residential
Residential
Residential
Residential
Residential
Residential
Residential
Residential
Residential
Residential
Residential
Residential
Residential
Residential
Residential
Residential
Residential
Residential
Residential
Residential
Residential
Residential
Residential
Residential
Residential
Residential
Residential
Residential
Residential
Residential
Residential
Residential
Residential
Residential
Residential
Residential
Residential
Residential
Residential
Residential
Residential
Residential
Residential
Residential
Residential
Residential
Residential
Residential
Residential
Residential
Residential
Residential
Residential
Residential
Residential
Residential
Residential
Residential
Residential
Residential
Residential
Residential
Residential
Residential
Residential
Residential
Residential
Residential
Residential
Residential
Residential
Residential
Residential
Residential
Residential
Residential
Residential
Residential
Residential
Residential
Residential
Residential
Residential
Residential
Residential
Residential
Residential
Residential
Residential
Residential
Residential
Residential
Residential
Residential
Residential
Residential
Residential
Residential
Residential
Residential
Residential
Residential
Residential
Residential
Residential
Reside</td> | SS-003486 SS-003487 SS-003487 SS-003488 SS-003488 SS-003487 SS-003488 SS-003487 SS-003867 SS-003886 SS-003887 SS-003887 SS-004191 SS-004191 SS-004495 SS-004874 SS-004874 SS-004874 SS-004873 SS-0004874 SS-0004873 SS-0004874 SS-0004874 SS-000511 SS-000513 SS-005014 SS-005015 SS-005185 SS-005317 SS-0005317 SS-0005317 SS-0005312 SS-0005312 SS-000614 SS-000615

 | BANCROFT ST
BANCROFT ST
BANCROFT ST
BANCROFT ST
BARDUR DR
BELIAY DR
BROCKBARE DL
BROCKHAVEN RD
BROCKHAVEN RD
CACTUSRIGGE ST
CACTUSRIGGE ST
CASS ST
CAUFIELD DR | ELM ST
DATE ST
CEDAR ST
GARLAND DR
PICCARD AV
PALM (SB) AV
SANTA CHRISTINA CT
EAST MTN VIEW DR
PRECISION PARK IN
DEL SUR BL
TEQUILA WY
WHITE SAGE IN
ASH ST
FALLS WY
G3RD ST
SIENA ST
CAREYBROOK IN
HIGHTREE IN
GATEWOOD IN
WOODRIDGE WY
BRIARWOOD RD
CHADWELL AV
CACTUSRIDGE ST
BEGIN
WHITE SAGE IN
CACTUSRIDGE ST
BEGIN
VIA TONGA
WOODRIDGE WY
ARCHER ST
TOURMALINE ST
OPAL ST
LORING ST
WILBUR AV
MADEN AV
DRACMA DR | GRAPE ST
ELM ST
ELM ST
DATE ST
MADDEN AV
PETERLYNN DR
SANTA CHRSTINA CT
END
SANTA CHRSTINA CT
END
SANTA CHRSTINA CT
END
WHITE SAGE LN
END
FALLS WY
OLD DAK DR
DEEP DELL RD
GATEWOOD I.N
WOOR DOED MAY
CAREYBROOK I.N
HIGHTREE LN
CAULFIELD DR
END
END
CEDAR ST
WHITE SAGE LN
CACTUSRIDGE CT
VIA TONGA
END
BROOKHAVEN RD
VAN NUYS ST
ARCHER ST
AGATE ST
TURQUIDIES ST
SAPPHIRE ST
OPALST
LDRING ST
DOEN AV | 3
3
8
8
8
8
8
8
8
8
8
8
8
8
8
 | 1289-F1
1289-F2
1289-F2
1330-C7
1350-F1
1330-B7
1330-B7
1330-B7
1350-F2
1350-F2
1350-F2
1350-F2
1350-F2
1289-G2
1289-G2
1270-C1
1270-C2
1290-G4
1290-G5
1290-G5
1290-G5
1290-G5
1290-G5
1290-G5
1289-G2
1289-G2
1289-G2
1289-G2
1289-G2
1289-G2
1289-G2
1289-G2
1289-G2
1289-G2
1289-G2
1289-G2
1289-G2
1289-G2
1289-G2
1289-G2
1289-G2
1289-G2
1289-G2
1289-G2
1289-G2
1289-G2
1289-G2
1289-G2
1289-G2
1289-G2
1289-G2
1289-G2
1289-G2
1289-G2
1289-G2
1289-G2
1289-G2
1289-G2
1289-G2
1289-G2
1289-G2
1289-G2
1289-G2
1289-G2
1289-G2
1289-G2
1289-G2
1289-G2
1289-G2
1289-G2
1289-G2
1289-G2
1289-G2
1289-G2
1289-G2
1289-G2
1289-G2
1289-G2
1289-G2
1289-G2
1289-G2
1289-G2
1289-G2
1289-G2
1289-G2
1289-G2
1289-G2
1289-G2
1289-G2
1289-G2
1289-G2
1289-G2
1289-G2
1289-G2
1289-G2
1289-G2
1289-G2
1289-G2
1289-G2
1289-G2
1289-G2
1289-G2
1289-G2
1289-G2
1289-G2
1289-G2
1289-G2
1289-G2
1289-G2
1289-G2
1289-G2
1289-G2
1289-G2
1289-G2
1289-G2
1289-G2
1289-G2
1289-G2
1289-G2
1289-G2
1289-G2
1289-G2
1289-G2
1289-G2
1289-G2
1289-G2
1289-G2
1289-G2
1289-G2
1289-G2
1289-G2
1289-G2
1289-G2
1289-G2
1289-G2
1289-G2
1289-G2
1289-G2
1289-G2
1289-G2
1289-G2
1289-G2
1289-G2
1289-G2
1289-G2
1289-G2
1289-G2
1289-G2
1289-G2
1289-G2
1289-G2
1289-G2
1289-G2
1289-G2
1289-G2
1289-G2
1289-G2
1289-G2
1289-G2
1289-G2
1289-G2
1289-G2
1289-G2
1289-G2
1289-G2
1289-G2
1289-G2
1289-G2
1289-G2
1289-G2
1287-H4
1247-H4
1247-H5
1230-C7
1330-C7
1330-C7
1330-C7
1330-C7
1330-C7
1330-C7
1330-C7
1330-C7
1330-C7
1330-C7
1330-C7
1330-C7
1330-C7
1330-C7
1330-C7
1330-C7
1330-C7
1330-C7
1330-C7
1330-C7
1330-C7
1330-C7
1330-C7
1330-C7
1330-C7
1330-C7
1330-C7
1330-C7
1330-C7
130-C7
130-C7
130-C7
130-C7
130-C7
130-C7
130-C7
130-C7
130-C7
130-C7
130-C7
130-C7
130-C7
130-C7
130-C7
130-C7
130-C7
130-C7
130-C7
130-C7
130-C7
130-C7
130-C7
130-C7
130-C7
130-C7
120-C7
120 |
Thursday
Thursday
Thursday
Thursday
Thursday
Thursday
Thursday
Thursday
Thursday
Thursday
Thursday
Thursday
Thursday
Thursday
Thursday
Thursday
Thursday
Thursday
Thursday
Thursday
Thursday
Thursday
Thursday
Thursday
Thursday
Thursday
Thursday
Thursday
Thursday
Thursday
Thursday
Thursday
Thursday
Thursday
Thursday
Thursday
Thursday
Thursday
Thursday
Thursday
Thursday
Thursday
Thursday
Thursday
Thursday
Thursday
Thursday
Thursday
Thursday
Thursday
Thursday
Thursday
Thursday
Thursday
Thursday
Thursday
Thursday
Thursday
Thursday
Thursday
Thursday
Thursday
Thursday
Thursday
Thursday
Thursday
Thursday
Thursday
Thursday
Thursday
Thursday
Thursday
Thursday
Thursday
Thursday
Thursday
Thursday
Thursday
Thursday
Thursday
Thursday
Thursday
Thursday
Thursday
Thursday
Thursday
Thursday
Thursday
Thursday
Thursday
Thursday
Thursday
Thursday
Thursday
Thursday
Thursday
Thursday
Thursday
Thursday
Thursday
Thursday
Thursday
Thursday
Thursday
Thursday
Thursday
Thursday
Thursday
Thursday
Thursday
Thursday
Thursday
Thursday
Thursday
Thursday
Thursday
Thursday
Thursday
Thursday
Thursday
Thursday
Thursday
Thursday
Thursday
Thursday
Thursday
Thursday
Thursday
Thursday
Thursday
Thursday
Thursday
Thursday
Thursday
Thursday
Thursday
Thursday
Thursday
Thursday
Thursday
Thursday
Thursday
Thursday
Thursday
Thursday
Thursday
Thursday
Thursday
Thursday
Thursday
Thursday
Thursday
Thursday
Thursday
Thursday
Thursday
Thursday
Thursday
Thursday
Thursday
Thursday
Thursday
Thursday
Thursday
Thursday
Thursday
Thursday
Thursday
Thursday | GREATER GOLDEN HILL
GREATER GOLDEN HILL
GREATER GOLDEN HILL
OTAY MESA-NESTOR
OTAY MESA-NESTOR
OTAY MESA-NESTOR
OTAY MESA-NESTOR
OTAY MESA-NESTOR
OTAY MESA-NESTOR
OTAY MESA-NESTOR
SAN YSIDRO
SAN YSIDRO
CITY HEIGHTS
COLLEGE AREA
COLLEGE AREA
SKYUNE-PARADISE HILLS
SKYUNE-PARADISE HILLS
SKYUNE-PARADISE HILLS
CITY HEIGHTS
CITY HEIGHT | Residential
Residential
Residential
Residential
Residential
Residential
Residential
Residential
Residential
Residential
Residential
Residential
Residential
Residential
Residential
Residential
Residential
Residential
Residential
Residential
Residential
Residential
Residential
Residential
Residential
Residential
Residential
Residential
Residential
Residential
Residential
Residential
Residential
Residential
Residential
Residential
Residential
Residential
Residential
Residential
Residential
Residential
Residential
Residential
Residential
Residential
Residential
Residential
Residential
Residential
Residential
Residential
Residential
Residential
Residential
Residential
Residential
Residential
Residential
Residential
Residential
Residential
Residential
Residential
Residential
Residential
Residential
Residential
Residential
Residential
Residential
Residential
Residential
Residential
Residential
Residential
Residential
Residential
Residential
Residential
Residential
Residential
Residential
Residential
Residential
Residential
Residential
Residential
Residential
Residential
Residential
Residential
Residential
Residential
Residential
Residential
Residential
Residential
Residential
Residential
Residential
Residential
Residential
Residential
Residential
Residential
Residential
Residential
Residential
Residential
Residential
Residential
Residential
Residential
Residential
Residential
Residential
Residential
Residential
Residential
Residential
Residential
Residential
Residential
Residential
Residential
Residential
Residential
Residential
Residential
Residential
Residential
Residential
Residential
Residential
Residential
Residential
Residential
Residential
Residential
Residential
Residential
Residential
Residential
Residential
Residential
Residential
Residential
Residential
Residential
Residential
Residential
Residential
Residential
Residential
Residential
Residential
Residential
Residential
Residential
Residential
Residential
Residential
Residential
Residential
Residential
Residential
Residential
Residential
Residential
Reside |
S2222 S2222 </td <td>SS-003486 SS-003487 SS-003487 SS-003488 SS-003488 SS-003488 SS-003488 SS-003488 SS-003487 SS-003887 SS-003887 SS-003887 SS-004972 SS-004496 SS-004496 SS-004497 SS-004497 SS-004497 SS-004497 SS-004497 SS-004497 SS-004497 SS-004973 SS-005011 SS-005013 SS-005013 SS-005014 SS-005185 SS-005185 SS-0051816 SS-005318 SS-005319 SS-005321 SS-005321 SS-006513 SS-006513 SS-006613 SS-006613 SS-006613 SS-006615 SS-006617 SS-006618 SS-006617 SS-0066172 <</td> <td>BANCROFT ST BANCROFT ST BANCROFT ST BANCROFT ST BARCROFT ST BARCROFT ST BARCROFT ST BARCROFT ST BARCROFT ST BARCROFT ST BELAY DR BELAY DR BELAY DR BELAY DR BELAY DR BELAY DR BELAY DR BELAY DR BELAY DR BROKTAVER BL BROCKBANK PL BROCKBANK PL BROCKBANK PL BROCKBANK PL BROCKBANK PL BROCKHAVEN RD BROOKHAVEN RD BROOKHAVEN RD BROOKHAVEN RD BROOKHAVEN RD BROOKHAVEN RD BROOKHAVEN RD BROOKHAVEN RD BROOKHAVEN RD BROCKHAVEN RD BROCKHAVEN RD BROCKHAVEN RD BROCKHAVEN RD BROCKHAVEN RD CACTUSRIDGE ST CACTUSRIDGE ST CACTUSRIDGE ST CALEB CT CALEB CT CASS ST CASS ST CASS</td> <td>ELM ST DATE ST CEDAR ST GARLAND DR PICCARD AV PALM (SB) AV SANTA CHRISTINA CT EAST MTN VIEW DR PRECISION PARK IN DEL SUR BL TEQUILA WY WHITE SAGE LN ASH ST SIENA ST GAREYBROOK LN HIGHTREE LN GATEWOOD LN WOORDGE WY BRIARWOOD RD CHADWEL AV CACTUSRIDGE ST BEGIN VIA TONGA WOORDGE ST BEGIN VIA TONGA WOORDGE WY ARCHER ST AGHTE ST TURQUOISE ST SAPPHIRE ST UNITANDA ADR GARLAND DR</td> <td>GRAPE ST ELM ST ELM ST DATE ST MADDEN AV PETERLYNN DR SANTA (HRISTINA CT END SMTTA (HRISTINA CT END WHITE SAU END FALLS WY OLD OAK DR DEEP DEL RD GATEWOOD LN WOODDRIDGE WY CALFFIELD DR CALFFIELD DR CALFFIELD DR CALFFIELD DR CALFFIELD DR CALFFIELD R CALFFIELD R CALFFIELD</td> <td>3 3 8 8 8 8 8 8 8 8 8 8 9 9 9 9 9 9 9 4 4 4 4 4 4 4 4 4 4 4 4 4</td> <td>1289-F1 1289-F2 1289-F2 1330-C7 1350-F1 1330-B7 1330-B7 1269-G3 1350-F2 1289-G2 1289-G2 1289-G2 1270-C1 1270-C1 1270-C2 1290-G4 1290-G5 1200-G5 120</td> <td>Thursday Thursday</td> <td>GREATER GOLDEN HILL GREATER GOLDEN HILL GREATER GOLDEN HILL OTAY MESA-NESTOR OTAY MESA-NESTOR OTAY MESA-NESTOR OTAY MESA-NESTOR OTAY MESA-NESTOR NORMAL HEIGHTS SAN YSIDRO SAN YSIDRO CITY HEIGHTS CITY HEIGHTS CITY HEIGHTS COLLEGE AREA SKYLINE-PARADISE HILLS SKYLINE-PARADISE HILLS CITY HEIGHTS CITY HEIGHTS</td> <td>Residential Residential Reside</td>	SS-003486 SS-003487 SS-003487 SS-003488 SS-003488 SS-003488 SS-003488 SS-003488 SS-003487 SS-003887 SS-003887 SS-003887 SS-004972 SS-004496 SS-004496 SS-004497 SS-004497 SS-004497 SS-004497 SS-004497 SS-004497 SS-004497 SS-004973 SS-005011 SS-005013 SS-005013 SS-005014 SS-005185 SS-005185 SS-0051816 SS-005318 SS-005319 SS-005321 SS-005321 SS-006513 SS-006513 SS-006613 SS-006613 SS-006613 SS-006615 SS-006617 SS-006618 SS-006617 SS-0066172 <	BANCROFT ST BANCROFT ST BANCROFT ST BANCROFT ST BARCROFT ST BARCROFT ST BARCROFT ST BARCROFT ST BARCROFT ST BARCROFT ST BELAY DR BELAY DR BELAY DR BELAY DR BELAY DR BELAY DR BELAY DR BELAY DR BELAY DR BROKTAVER BL BROCKBANK PL BROCKBANK PL BROCKBANK PL BROCKBANK PL BROCKBANK PL BROCKHAVEN RD BROOKHAVEN RD BROOKHAVEN RD BROOKHAVEN RD BROOKHAVEN RD BROOKHAVEN RD BROOKHAVEN RD BROOKHAVEN RD BROOKHAVEN RD BROCKHAVEN RD BROCKHAVEN RD BROCKHAVEN RD BROCKHAVEN RD BROCKHAVEN RD CACTUSRIDGE ST CACTUSRIDGE ST CACTUSRIDGE ST CALEB CT CALEB CT CASS ST CASS	ELM ST DATE ST CEDAR ST GARLAND DR PICCARD AV PALM (SB) AV SANTA CHRISTINA CT EAST MTN VIEW DR PRECISION PARK IN DEL SUR BL TEQUILA WY WHITE SAGE LN ASH ST SIENA ST GAREYBROOK LN HIGHTREE LN GATEWOOD LN WOORDGE WY BRIARWOOD RD CHADWEL AV CACTUSRIDGE ST BEGIN VIA TONGA WOORDGE ST BEGIN VIA TONGA WOORDGE WY ARCHER ST AGHTE ST TURQUOISE ST SAPPHIRE ST UNITANDA ADR GARLAND DR	GRAPE ST ELM ST ELM ST DATE ST MADDEN AV PETERLYNN DR SANTA (HRISTINA CT END SMTTA (HRISTINA CT END WHITE SAU END FALLS WY OLD OAK DR DEEP DEL RD GATEWOOD LN WOODDRIDGE WY CALFFIELD DR CALFFIELD DR CALFFIELD DR CALFFIELD DR CALFFIELD DR CALFFIELD R CALFFIELD	3 3 8 8 8 8 8 8 8 8 8 8 9 9 9 9 9 9 9 4 4 4 4 4 4 4 4 4 4 4 4 4	1289-F1 1289-F2 1289-F2 1330-C7 1350-F1 1330-B7 1330-B7 1269-G3 1350-F2 1289-G2 1289-G2 1289-G2 1270-C1 1270-C1 1270-C2 1290-G4 1290-G5 1200-G5 120	Thursday Thursday	GREATER GOLDEN HILL GREATER GOLDEN HILL GREATER GOLDEN HILL OTAY MESA-NESTOR OTAY MESA-NESTOR OTAY MESA-NESTOR OTAY MESA-NESTOR OTAY MESA-NESTOR NORMAL HEIGHTS SAN YSIDRO SAN YSIDRO CITY HEIGHTS CITY HEIGHTS CITY HEIGHTS COLLEGE AREA SKYLINE-PARADISE HILLS SKYLINE-PARADISE HILLS CITY HEIGHTS CITY HEIGHTS	Residential Reside
\$2222 \$2222 </td <td>SS-003486 SS-003487 SS-003487 SS-003488 SS-003488 SS-003486 SS-003486 SS-003487 SS-003487 SS-003487 SS-003886 SS-003887 SS-004191 SS-004192 SS-004874 SS-004873 SS-005011 SS-005012 SS-005013 SS-005014 SS-005015 SS-00517 SS-005185 SS-005317 SS-005317 SS-005317 SS-005317 SS-006513 SS-006613 SS-006614 SS-006617 SS-006617 SS-006728 SS-006728</td> <td>BANCROFT ST BANCROFT ST BANCROFT ST BANCROFT ST BANCROFT ST BARCBORT ST BATEMAN AV BELIAY DR BELIAY DR BEL</td> <td>ELM ST DATE ST CEDAR ST GARLAND DR PICCARD AV PALM (SB) AV SANTA CHRISTINA CT EAST MTN VIEW DR PRECISION PARK IN DEL SUR BL TEQUILA WY WHTE SAGE LN GATEWOOD IN GARD ST SIENA ST CAREYBROOK IN GATEWOOD IN WOODRIDGE WY BRIARWOOD RD CHADWELL AV CACTUSRIGGE ST CACTUSRIGGE ST AGATE ST TURQUOISE ST SAPPHIRE ST TURQUOISE ST SAPPHIRE ST TURQUOISE ST SAPPHIRE ST URBUR AV MADDEN AV DRACMA DR GARLAND DR GARLAND DR CATHAN FST</td> <td>GRAPE ST ELM ST ELM ST DATE ST MADDEN AV PETERLYNN DR SANTA (HRISTINA CT END SANTA (HRISTINA CT END SANTA (HRISTINA CT END WHITE SAGE LN END FALLS WY OLD OAK DR DEEP DELL RD GATEWOOD LN WOORDIDGE WY CAREYBROOK LN WOORDIDGE WY CAREYBROOK LN WOORDIDGE WY CAREYBROOK LN WOORDIDGE WY CAREYBROOK LN WOORDIDGE WY CAREYBROOK LN WOORDIDGE WY CAREYBROOK LN WITTE SAGE LN CAULFIELD DR END END BROOKHAVEN RD BROOKHAVEN RD WAN IVYS ST ARCHER ST AGATE ST TURQUOISE ST SAPPHIRE ST TOURMALINE ST OPAL ST LORING ST EVER BL MADDEN AV DRACMA DR DEABRORN DR</td> <td>3 3 8 8 8 8 8 8 8 8 8 8 8 8 8</td> <td>1289-F1 1289-F2 1289-F2 1330-C7 1350-F1 1330-87 1330-87 1269-G3 1350-F2 1350-F2 1350-F2 1289-G2 1289-G2 1289-G2 1270-C1 1270-C2 1290-G4 1290-G5 1290-G5 1290-G5 1290-G5 1290-G5 1290-G5 1290-G5 1289-G2 1289-G5 1247-H4 1247-H4 1247-H4 1247-H4 1247-H5 1247-H5 1247-H5 1330-C7 1330-C7 1330-C7</td> <td>Thursday Thursday</td> <td>GREATER GOLDEN HILL GREATER GOLDEN HILL GREATER GOLDEN HILL OTAY MESA-NESTOR OTAY MESA-NESTOR OTAY MESA-NESTOR OTAY MESA-NESTOR OTAY MESA-NESTOR OTAY MESA-NESTOR OTAY MESA-NESTOR OTAY MESA-NESTOR CITY HEIGHTS COLLEGE AREA COLLEGE AREA PACIFIC BEACH PACIFIC BEACH PACIF</td> <td>Residential Residential Reside</td>	SS-003486 SS-003487 SS-003487 SS-003488 SS-003488 SS-003486 SS-003486 SS-003487 SS-003487 SS-003487 SS-003886 SS-003887 SS-004191 SS-004192 SS-004874 SS-004873 SS-005011 SS-005012 SS-005013 SS-005014 SS-005015 SS-00517 SS-005185 SS-005317 SS-005317 SS-005317 SS-005317 SS-006513 SS-006613 SS-006614 SS-006617 SS-006617 SS-006728 SS-006728	BANCROFT ST BANCROFT ST BANCROFT ST BANCROFT ST BANCROFT ST BARCBORT ST BATEMAN AV BELIAY DR BELIAY DR BEL	ELM ST DATE ST CEDAR ST GARLAND DR PICCARD AV PALM (SB) AV SANTA CHRISTINA CT EAST MTN VIEW DR PRECISION PARK IN DEL SUR BL TEQUILA WY WHTE SAGE LN GATEWOOD IN GARD ST SIENA ST CAREYBROOK IN GATEWOOD IN WOODRIDGE WY BRIARWOOD RD CHADWELL AV CACTUSRIGGE ST CACTUSRIGGE ST AGATE ST TURQUOISE ST SAPPHIRE ST TURQUOISE ST SAPPHIRE ST TURQUOISE ST SAPPHIRE ST URBUR AV MADDEN AV DRACMA DR GARLAND DR GARLAND DR CATHAN FST	GRAPE ST ELM ST ELM ST DATE ST MADDEN AV PETERLYNN DR SANTA (HRISTINA CT END SANTA (HRISTINA CT END SANTA (HRISTINA CT END WHITE SAGE LN END FALLS WY OLD OAK DR DEEP DELL RD GATEWOOD LN WOORDIDGE WY CAREYBROOK LN WOORDIDGE WY CAREYBROOK LN WOORDIDGE WY CAREYBROOK LN WOORDIDGE WY CAREYBROOK LN WOORDIDGE WY CAREYBROOK LN WOORDIDGE WY CAREYBROOK LN WITTE SAGE LN CAULFIELD DR END END BROOKHAVEN RD BROOKHAVEN RD WAN IVYS ST ARCHER ST AGATE ST TURQUOISE ST SAPPHIRE ST TOURMALINE ST OPAL ST LORING ST EVER BL MADDEN AV DRACMA DR DEABRORN DR	3 3 8 8 8 8 8 8 8 8 8 8 8 8 8	1289-F1 1289-F2 1289-F2 1330-C7 1350-F1 1330-87 1330-87 1269-G3 1350-F2 1350-F2 1350-F2 1289-G2 1289-G2 1289-G2 1270-C1 1270-C2 1290-G4 1290-G5 1290-G5 1290-G5 1290-G5 1290-G5 1290-G5 1290-G5 1289-G2 1289-G5 1247-H4 1247-H4 1247-H4 1247-H4 1247-H5 1247-H5 1247-H5 1330-C7 1330-C7 1330-C7	Thursday Thursday	GREATER GOLDEN HILL GREATER GOLDEN HILL GREATER GOLDEN HILL OTAY MESA-NESTOR OTAY MESA-NESTOR OTAY MESA-NESTOR OTAY MESA-NESTOR OTAY MESA-NESTOR OTAY MESA-NESTOR OTAY MESA-NESTOR OTAY MESA-NESTOR CITY HEIGHTS COLLEGE AREA COLLEGE AREA PACIFIC BEACH PACIFIC BEACH PACIF	Residential Reside
\$2222 \$2222 </td <td>SS-003486 SS-003487 SS-003487 SS-003488 SS-003488 SS-003481 SS-003481 SS-003481 SS-003887 SS-003887 SS-003887 SS-003887 SS-004191 SS-004192 SS-004496 SS-004874 SS-004874 SS-004873 SS-004874 SS-004873 SS-004874 SS-004874 SS-004873 SS-004874 SS-004873 SS-005012 SS-005013 SS-005015 SS-005015 SS-005317 SS-005318 SS-005320 SS-005321 SS-005321 SS-005321 SS-005321 SS-0065317 SS-0065317 SS-006531 SS-006614 SS-006615 SS-006614 SS-006728 SS-006728 SS-006731</td> <td>BANCROFT ST BANCROFT ST BANCROFT ST BANCROFT ST BANCROFT ST BARENDUR DR BELIAV DR BELIAV DR BELIAV DR BELIAV DR BELIAV DR BELIAV DR BELIAV DR BELIAV DR BELIAV DR BEVER BL BEVER BL BEVER BL BEVER BL BEVER BL BEVER BL BEVER BL BROCKAAVEN RD BROCKHAVEN RD CACTUSRIDGE ST CACTUSRIDGE ST CACTUSRIDGE ST CACTUSRIDGE ST CALEB CT CALEB CT CALEB CT CASS ST CASS ST CAUFIELD DR CAUFIELD DR CAUFIELD DR CAUFIELD DR</td> <td>ELM ST DATE ST CEDAR ST GARLAND DR PICCARD AV PALM (SB) AV EARLAND DR EAST MTN VIEW DR PRECISION PARK LM DEL SUR BL TEQUILA WY WHITE SAGE LN GARLW WY GBRD ST GARLS WY GBRD ST GARLS WY GBRD ST GARLS WY GBRD ST GARLWOOD LM WOODRIDGE WY BRIARWOOD RD CHADWELL AV CACTUSRIDGE ST CACTUSKINGE ST CACTUSKINGE ST BEGIN WA TONGA WOODRIDGE WY ARCHENST AGATE ST TOURMALINE ST TOURMALINE ST TOURMALINE ST TOURMALINE ST CORREST CACTUSKING ST UNITES SAFEN CACTUSKINGE ST CACTUSKINGE ST CACTUSKINGE ST CACTUSKINGE ST CACTUSKINGE ST CACTUSKINGE ST CACTUSKINGE ST TOURMALINE ST TOURMALINE ST TOURMALINE ST TOURMALINE ST TOURMALINE ST TOURMALINE ST DEARBORN DR BURWOOD PL</td> <td>GRAPE ST ELM ST ELM ST ELM ST DATE ST MADDEN AV PETERIVINDR SANTA CHRISTINA CT END SANTA CHRISTINA CT END SANTA CHRISTINA CT DEL SUR BL SMYTHE AV VIA ENCANTADORAS END FALLS W OLD OAK DR DEEP DELL RD GATEWOOD LN WOORDIDGE WY CAREYBROOK LN WOORDIDGE WY CAREYBROOK LN CAUFIELD DR END END CEDAR ST WHITE SAGE LN CAUFIELD DR END END BROOKHAVEN RD VAN NU'S ST ARCHER ST AGATE ST TURQUOISE ST DURMALINE ST OPAL ST UDRING ST BEYER BL MADDEN AV GARLAND DR GARLAND DR GARLAND DR GARLAND DR GARLAND DR GARLAND DR GARLAND DR C27LH (SB) ST</td> <td>3 3 8 8 8 8 8 8 8 8 8 8 8 8 8</td> <td>1289-F1 1289-F2 1289-F2 1330-C7 1350-F1 1330-B7 1330-B7 1330-B7 1330-B7 1330-B7 1289-G2 1289-G2 1289-G2 1270-C1 1270-C1 1270-C2 1290-G5 1290-G5 1290-G5 1290-G5 1290-G5 1290-G5 1290-G5 1290-G5 1290-G5 1290-G5 1290-G5 1290-G5 1290-G5 1290-G5 1289-G2 1289-G2 1289-G2 1289-G2 1289-G2 1289-G2 1289-G2 1289-G2 1289-G2 1289-G2 1289-G2 1289-G2 1289-G5 1290-G5 1247-H4 1247-H4 1247-H4 1247-H4 1247-H5 1330-C7 1330-C7 1330-C7 1330-C7 1330-C7</td> <td>Thursday Thursday</td> <td>GREATER GOLDEN HILL GREATER GOLDEN HILL GREATER GOLDEN HILL OTAY MESA-NESTOR OTAY MESA-NESTOR OTAY MESA-NESTOR OTAY MESA-NESTOR OTAY MESA-NESTOR OTAY MESA-NESTOR OTAY MESA-NESTOR OTAY MESA-NESTOR CITY HEIGHTS COLLEGE AREA COLLEGE AREA PACIFIC BEACH PACIFIC BEACH PA</td> <td>Residential Residential Reside</td>	SS-003486 SS-003487 SS-003487 SS-003488 SS-003488 SS-003481 SS-003481 SS-003481 SS-003887 SS-003887 SS-003887 SS-003887 SS-004191 SS-004192 SS-004496 SS-004874 SS-004874 SS-004873 SS-004874 SS-004873 SS-004874 SS-004874 SS-004873 SS-004874 SS-004873 SS-005012 SS-005013 SS-005015 SS-005015 SS-005317 SS-005318 SS-005320 SS-005321 SS-005321 SS-005321 SS-005321 SS-0065317 SS-0065317 SS-006531 SS-006614 SS-006615 SS-006614 SS-006728 SS-006728 SS-006731	BANCROFT ST BANCROFT ST BANCROFT ST BANCROFT ST BANCROFT ST BARENDUR DR BELIAV DR BELIAV DR BELIAV DR BELIAV DR BELIAV DR BELIAV DR BELIAV DR BELIAV DR BELIAV DR BEVER BL BEVER BL BEVER BL BEVER BL BEVER BL BEVER BL BEVER BL BROCKAAVEN RD BROCKHAVEN RD CACTUSRIDGE ST CACTUSRIDGE ST CACTUSRIDGE ST CACTUSRIDGE ST CALEB CT CALEB CT CALEB CT CASS ST CASS ST CAUFIELD DR CAUFIELD DR CAUFIELD DR CAUFIELD DR	ELM ST DATE ST CEDAR ST GARLAND DR PICCARD AV PALM (SB) AV EARLAND DR EAST MTN VIEW DR PRECISION PARK LM DEL SUR BL TEQUILA WY WHITE SAGE LN GARLW WY GBRD ST GARLS WY GBRD ST GARLS WY GBRD ST GARLS WY GBRD ST GARLWOOD LM WOODRIDGE WY BRIARWOOD RD CHADWELL AV CACTUSRIDGE ST CACTUSKINGE ST CACTUSKINGE ST BEGIN WA TONGA WOODRIDGE WY ARCHENST AGATE ST TOURMALINE ST TOURMALINE ST TOURMALINE ST TOURMALINE ST CORREST CACTUSKING ST UNITES SAFEN CACTUSKINGE ST CACTUSKINGE ST CACTUSKINGE ST CACTUSKINGE ST CACTUSKINGE ST CACTUSKINGE ST CACTUSKINGE ST TOURMALINE ST TOURMALINE ST TOURMALINE ST TOURMALINE ST TOURMALINE ST TOURMALINE ST DEARBORN DR BURWOOD PL	GRAPE ST ELM ST ELM ST ELM ST DATE ST MADDEN AV PETERIVINDR SANTA CHRISTINA CT END SANTA CHRISTINA CT END SANTA CHRISTINA CT DEL SUR BL SMYTHE AV VIA ENCANTADORAS END FALLS W OLD OAK DR DEEP DELL RD GATEWOOD LN WOORDIDGE WY CAREYBROOK LN WOORDIDGE WY CAREYBROOK LN CAUFIELD DR END END CEDAR ST WHITE SAGE LN CAUFIELD DR END END BROOKHAVEN RD VAN NU'S ST ARCHER ST AGATE ST TURQUOISE ST DURMALINE ST OPAL ST UDRING ST BEYER BL MADDEN AV GARLAND DR GARLAND DR GARLAND DR GARLAND DR GARLAND DR GARLAND DR GARLAND DR C27LH (SB) ST	3 3 8 8 8 8 8 8 8 8 8 8 8 8 8	1289-F1 1289-F2 1289-F2 1330-C7 1350-F1 1330-B7 1330-B7 1330-B7 1330-B7 1330-B7 1289-G2 1289-G2 1289-G2 1270-C1 1270-C1 1270-C2 1290-G5 1290-G5 1290-G5 1290-G5 1290-G5 1290-G5 1290-G5 1290-G5 1290-G5 1290-G5 1290-G5 1290-G5 1290-G5 1290-G5 1289-G2 1289-G2 1289-G2 1289-G2 1289-G2 1289-G2 1289-G2 1289-G2 1289-G2 1289-G2 1289-G2 1289-G2 1289-G5 1290-G5 1247-H4 1247-H4 1247-H4 1247-H4 1247-H5 1330-C7 1330-C7 1330-C7 1330-C7 1330-C7	Thursday Thursday	GREATER GOLDEN HILL GREATER GOLDEN HILL GREATER GOLDEN HILL OTAY MESA-NESTOR OTAY MESA-NESTOR OTAY MESA-NESTOR OTAY MESA-NESTOR OTAY MESA-NESTOR OTAY MESA-NESTOR OTAY MESA-NESTOR OTAY MESA-NESTOR CITY HEIGHTS COLLEGE AREA COLLEGE AREA PACIFIC BEACH PACIFIC BEACH PA	Residential Reside
\$2222 \$2222 </td <td>SS-003486 SS-003487 SS-003487 SS-003488 SS-003488 SS-003488 SS-003488 SS-003481 SS-003481 SS-003867 SS-003886 SS-003887 SS-004191 SS-004192 SS-004495 SS-005112 SS-005013 SS-005013 SS-005112 SS-005112 SS-005112 SS-005112 SS-005112 SS-005113 SS-005114 SS-005317 SS-005317 SS-005318 SS-005320 SS-005317 SS-006511 SS-006512 <td< td=""><td>BANCROFT ST BANCROFT ST BANCROFT ST BANCROFT ST BANCROFT ST BARCBORT ST BATEMAN AV BELIAY DR BELIAY DR BROCKHAVEN RD BROCKHAVEN RD CACTUSRIDGE ST CACTUSRIDGE ST CACTUSRIDGE ST CACTUSRIDGE ST CACTUSRIDGE ST CACTUSRIDGE ST CACTUSRIDGE ST CASS ST CAUFFIELD RR CAUFFIELD RR CAUFFIELD RR CAUFFIELD RR</td><td>ELM ST DATE ST CEDAR ST GARLAND DR PICCARD AV PALM (SD) AV SANTA CHRISTINA CT EAST MTN VIEW DR PRECISION PARK IN DEL SUR BL TEQUILA WY WHITE SAGE LN ASH ST FALLS WY G3RD ST SIENA ST CAREYBROOK LN HIGHTREE LN GATEWOOD IN WOODRIDGE WY BRIARWOOD RD CHADWELL AV CACTUSRIDGE ST WHITE SAGE IN CACTUSRIDGE ST BEGIN VIA TONGA WOODRIDGE WY ARCHER ST AGATE ST TOURMALINE ST TOURMALINE ST OPALST WIEDTS AND DR GARLAND DR GARLAND DR GARLAND DR GARLAND DR GARLAND DR CATING ST</td><td>GRAPE ST ELM ST ELM ST DATE ST MADDEN AV PETERLYNN DR SANTA CHRSTINA CT END SANTA CHRSTINA CT END SANTA CHRSTINA CT END WHITE SAGE LN END FALLS WY OLD DAK DR DEEP DELL RD GATEWOOD LN WHITE SAGE LN OLD DAK DR DEEP DELL RD GATEWOOD LN WOORDIGG WY CAREYBROOK LN WOORDIGG WY CAREYBROOK LN WHITE SAGE LN CAULFIELD DR END END CEDAR ST WHITE SAGE LN CACTUSRIDGE CT CACTUSRIDGE CT CACTUSRIDGE CT CACTUSRIDGE ST WHITE SAGE LN CACH ST VAN NUYS ST ARCHER ST AGATE ST TOURMALINE ST OPALST LORING ST END GARLAND DR GARLAND DR GARLAND DR CATTIN ST</td><td>3 3 8 8 8 8 8 8 8 8 8 8 8 8 8</td><td>1289-F1 1289-F2 1289-F2 1330-C7 1350-F1 1330-87 1269-G3 1350-F2 1350-F2 1350-F2 1289-G2 1289-G2 1289-G2 1270-C1 1270-C2 1290-G4 1290-G5 1290-G5 1290-G5 1290-G5 1290-G5 1290-G5 1290-G5 1289-G2 128</td><td>Thursday Thursday</td><td>GREATER GOLDEN HILL GREATER GOLDEN HILL GREATER GOLDEN HILL OTAY MESA-NESTOR OTAY MESA-NESTOR OTAY MESA-NESTOR OTAY MESA-NESTOR OTAY MESA-NESTOR OTAY MESA-NESTOR OTAY MESA-NESTOR CITY HEIGHTS COLLEGE AREA COLLEGE AREA SKYUNE-PARADISE HILLS SKYUNE-PARADISE HILLS CITY HEIGHTS CITY HEIGHTS CIT</td><td>Residential Residential Reside</td></td<></td>	SS-003486 SS-003487 SS-003487 SS-003488 SS-003488 SS-003488 SS-003488 SS-003481 SS-003481 SS-003867 SS-003886 SS-003887 SS-004191 SS-004192 SS-004495 SS-005112 SS-005013 SS-005013 SS-005112 SS-005112 SS-005112 SS-005112 SS-005112 SS-005113 SS-005114 SS-005317 SS-005317 SS-005318 SS-005320 SS-005317 SS-006511 SS-006512 <td< td=""><td>BANCROFT ST BANCROFT ST BANCROFT ST BANCROFT ST BANCROFT ST BARCBORT ST BATEMAN AV BELIAY DR BELIAY DR BROCKHAVEN RD BROCKHAVEN RD CACTUSRIDGE ST CACTUSRIDGE ST CACTUSRIDGE ST CACTUSRIDGE ST CACTUSRIDGE ST CACTUSRIDGE ST CACTUSRIDGE ST CASS ST CAUFFIELD RR CAUFFIELD RR CAUFFIELD RR CAUFFIELD RR</td><td>ELM ST DATE ST CEDAR ST GARLAND DR PICCARD AV PALM (SD) AV SANTA CHRISTINA CT EAST MTN VIEW DR PRECISION PARK IN DEL SUR BL TEQUILA WY WHITE SAGE LN ASH ST FALLS WY G3RD ST SIENA ST CAREYBROOK LN HIGHTREE LN GATEWOOD IN WOODRIDGE WY BRIARWOOD RD CHADWELL AV CACTUSRIDGE ST WHITE SAGE IN CACTUSRIDGE ST BEGIN VIA TONGA WOODRIDGE WY ARCHER ST AGATE ST TOURMALINE ST TOURMALINE ST OPALST WIEDTS AND DR GARLAND DR GARLAND DR GARLAND DR GARLAND DR GARLAND DR CATING ST</td><td>GRAPE ST ELM ST ELM ST DATE ST MADDEN AV PETERLYNN DR SANTA CHRSTINA CT END SANTA CHRSTINA CT END SANTA CHRSTINA CT END WHITE SAGE LN END FALLS WY OLD DAK DR DEEP DELL RD GATEWOOD LN WHITE SAGE LN OLD DAK DR DEEP DELL RD GATEWOOD LN WOORDIGG WY CAREYBROOK LN WOORDIGG WY CAREYBROOK LN WHITE SAGE LN CAULFIELD DR END END CEDAR ST WHITE SAGE LN CACTUSRIDGE CT CACTUSRIDGE CT CACTUSRIDGE CT CACTUSRIDGE ST WHITE SAGE LN CACH ST VAN NUYS ST ARCHER ST AGATE ST TOURMALINE ST OPALST LORING ST END GARLAND DR GARLAND DR GARLAND DR CATTIN ST</td><td>3 3 8 8 8 8 8 8 8 8 8 8 8 8 8</td><td>1289-F1 1289-F2 1289-F2 1330-C7 1350-F1 1330-87 1269-G3 1350-F2 1350-F2 1350-F2 1289-G2 1289-G2 1289-G2 1270-C1 1270-C2 1290-G4 1290-G5 1290-G5 1290-G5 1290-G5 1290-G5 1290-G5 1290-G5 1289-G2 128</td><td>Thursday Thursday</td><td>GREATER GOLDEN HILL GREATER GOLDEN HILL GREATER GOLDEN HILL OTAY MESA-NESTOR OTAY MESA-NESTOR OTAY MESA-NESTOR OTAY MESA-NESTOR OTAY MESA-NESTOR OTAY MESA-NESTOR OTAY MESA-NESTOR CITY HEIGHTS COLLEGE AREA COLLEGE AREA SKYUNE-PARADISE HILLS SKYUNE-PARADISE HILLS CITY HEIGHTS CITY HEIGHTS CIT</td><td>Residential Residential Reside</td></td<>	BANCROFT ST BANCROFT ST BANCROFT ST BANCROFT ST BANCROFT ST BARCBORT ST BATEMAN AV BELIAY DR BELIAY DR BROCKHAVEN RD BROCKHAVEN RD CACTUSRIDGE ST CACTUSRIDGE ST CACTUSRIDGE ST CACTUSRIDGE ST CACTUSRIDGE ST CACTUSRIDGE ST CACTUSRIDGE ST CASS ST CAUFFIELD RR CAUFFIELD RR CAUFFIELD RR CAUFFIELD RR	ELM ST DATE ST CEDAR ST GARLAND DR PICCARD AV PALM (SD) AV SANTA CHRISTINA CT EAST MTN VIEW DR PRECISION PARK IN DEL SUR BL TEQUILA WY WHITE SAGE LN ASH ST FALLS WY G3RD ST SIENA ST CAREYBROOK LN HIGHTREE LN GATEWOOD IN WOODRIDGE WY BRIARWOOD RD CHADWELL AV CACTUSRIDGE ST WHITE SAGE IN CACTUSRIDGE ST BEGIN VIA TONGA WOODRIDGE WY ARCHER ST AGATE ST TOURMALINE ST TOURMALINE ST OPALST WIEDTS AND DR GARLAND DR GARLAND DR GARLAND DR GARLAND DR GARLAND DR CATING ST	GRAPE ST ELM ST ELM ST DATE ST MADDEN AV PETERLYNN DR SANTA CHRSTINA CT END SANTA CHRSTINA CT END SANTA CHRSTINA CT END WHITE SAGE LN END FALLS WY OLD DAK DR DEEP DELL RD GATEWOOD LN WHITE SAGE LN OLD DAK DR DEEP DELL RD GATEWOOD LN WOORDIGG WY CAREYBROOK LN WOORDIGG WY CAREYBROOK LN WHITE SAGE LN CAULFIELD DR END END CEDAR ST WHITE SAGE LN CACTUSRIDGE CT CACTUSRIDGE CT CACTUSRIDGE CT CACTUSRIDGE ST WHITE SAGE LN CACH ST VAN NUYS ST ARCHER ST AGATE ST TOURMALINE ST OPALST LORING ST END GARLAND DR GARLAND DR GARLAND DR CATTIN ST	3 3 8 8 8 8 8 8 8 8 8 8 8 8 8	1289-F1 1289-F2 1289-F2 1330-C7 1350-F1 1330-87 1269-G3 1350-F2 1350-F2 1350-F2 1289-G2 1289-G2 1289-G2 1270-C1 1270-C2 1290-G4 1290-G5 1290-G5 1290-G5 1290-G5 1290-G5 1290-G5 1290-G5 1289-G2 128	Thursday Thursday	GREATER GOLDEN HILL GREATER GOLDEN HILL GREATER GOLDEN HILL OTAY MESA-NESTOR OTAY MESA-NESTOR OTAY MESA-NESTOR OTAY MESA-NESTOR OTAY MESA-NESTOR OTAY MESA-NESTOR OTAY MESA-NESTOR CITY HEIGHTS COLLEGE AREA COLLEGE AREA SKYUNE-PARADISE HILLS SKYUNE-PARADISE HILLS CITY HEIGHTS CITY HEIGHTS CIT	Residential Reside
S2222 S2222 </td <td>SS-003486 SS-003487 SS-003487 SS-003488 SS-003488 SS-003488 SS-003488 SS-003488 SS-003487 SS-003887 SS-003887 SS-003887 SS-004191 SS-004191 SS-004496 SS-004496 SS-004497 SS-004497 SS-004497 SS-004497 SS-004497 SS-004497 SS-004973 SS-005011 SS-005013 SS-005014 SS-005013 SS-005185 SS-005185 SS-005317 SS-005317 SS-005318 SS-005317 SS-005317 SS-005318 SS-005317 SS-005318 SS-005317 SS-005318 SS-006531 SS-006512 SS-006612 SS-006613 SS-006614 <ts< td=""><td>BANCROFT ST BANCROFT ST BANCROFT ST BANCROFT ST BARCROFT ST BARCROFT ST BARCROFT ST BARCROFT ST BARCROFT ST BARCROFT ST BELMOTT AV BELIAY DR BELIAY DR BELIAY DR BELIAY DR BELIAY DR BELIAY DR BELIAY DR BROCKHAVEN BL BROCKHAVEN DR BROCKHAVEN RD BROCKHAVEN RD CACTUSRIDGE ST CACTUSRIDGE ST CACTUSRIDGE ST CALUSRIDGE ST CALUSRIDGE ST CALEB CT CALEB CT CALES ST CASS ST C</td><td>ELM ST DATE ST CEDAR ST GARLAND DR PICCARD AV PALM (SB) AV SANTA CHRISTINA CT EAST MTN VEW DR PRECISION PARK LN DEL SUR BL TEQUILA WY WHITE SAGE LN ASH ST CAREYBROK LN GIRD ST SIENA ST CAREYBROK LN HIGHTREE LN GATEWOOD LN GATEWOOD LN WOODRIDGE WY BRIARWOOD RD CHADWELLAV CACTUSRIDGE ST BEGIN WHITE SAGE LN CACTUSRIDGE ST BEGIN WA TONGA WOODRIDGE WY ARCHER ST AGATE ST TURQUOISE ST I DURAL ST OPAL ST URING ST WILBUR AV MADDEN AV GARLAND DR GARLAND DR 27TH (SB) ST DEARBORN DR BURWOOD PL</td><td>GRAPE ST ELM ST ELM ST DATE ST MADDEN AV PETERLYNN DR SANTA CHRISTINA CT END SMTA CHRISTINA CT END SMTH ST DEL SUR BL SMTHE AV VIA ENCANTADORAS END WHITE SAGE LN END FALLS WY OLD OAK DR DED PELL RD GATEWOOD IN WOORDDOG WY CAREYBROOK LN HIGHTREE LN CALFIELD DR END CEDAR ST WHITE SAGE LN CALFIELD DR END CEDAR ST WHITE SAGE IN CACTUSVIEW DR PAROT ST VIA TONGA END BROOKHAVEN RD VAN NUYS ST ARCHER ST AGATE ST JURQUOISE ST SAPPHIRE ST OPALST LORING ST BEYER BL MADDEN AV DRACMA DR 227TH (SB) ST 27TH (SB) ST 27TH (SB) ST 27TH SUN ST 27TH (SB) ST 27TH SUN ST 27</td><td>3 3 8 8 8 8 8 8 8 8 8 8 8 8 8</td><td>1289-F1 1289-F2 1289-F2 1330-C7 1350-F1 1330-87 1269-G3 1350-F2 1350-F2 1350-F2 1289-G2 1289-G2 1270-C1 1270-C2 1290-G4 1290-G5 1290-G5 1290-G5 1290-G5 1290-G5 1290-G5 1290-G5 1290-G5 1290-G5 1290-G5 1289-G2 128</td><td>Thursday Thursday Thursday Thursday Thursday Thursday Thursday Thursday Thursday Thursday Thursday Friday Friday Thursday</td><td>GREATER GOLDEN HILL GREATER GOLDEN HILL GREATER GOLDEN HILL OTAY MESA-RESTOR OTAY MESA-NESTOR OTAY MESA-NESTOR OTAY MESA-NESTOR OTAY MESA-NESTOR OTAY MESA-NESTOR OTAY MESA-NESTOR OTAY MESA-NESTOR CITLY HEIGHTS CITLY HEIGHTS CITLY HEIGHTS SKYLINE-PARADISE HILLS SKYLINE-PARADISE HILLS OTAY MESA-NESTOR OTAY MESA-NESTOR SKYLINE-PARADISE HILLS PACIFIC BEACH PACIFIC BEACH PACIFIC BEACH PACIFIC BEACH PACIFIC BEACH PACIFIC BEACH PACIFIC BEACH PACIFIC BEACH PACIFIC BEACH OTAY MESA-NESTOR OTAY MESA-NESTOR</td><td>Residential Residential Local Local Local Residential Residential</td></ts<></td>	SS-003486 SS-003487 SS-003487 SS-003488 SS-003488 SS-003488 SS-003488 SS-003488 SS-003487 SS-003887 SS-003887 SS-003887 SS-004191 SS-004191 SS-004496 SS-004496 SS-004497 SS-004497 SS-004497 SS-004497 SS-004497 SS-004497 SS-004973 SS-005011 SS-005013 SS-005014 SS-005013 SS-005185 SS-005185 SS-005317 SS-005317 SS-005318 SS-005317 SS-005317 SS-005318 SS-005317 SS-005318 SS-005317 SS-005318 SS-006531 SS-006512 SS-006612 SS-006613 SS-006614 <ts< td=""><td>BANCROFT ST BANCROFT ST BANCROFT ST BANCROFT ST BARCROFT ST BARCROFT ST BARCROFT ST BARCROFT ST BARCROFT ST BARCROFT ST BELMOTT AV BELIAY DR BELIAY DR BELIAY DR BELIAY DR BELIAY DR BELIAY DR BELIAY DR BROCKHAVEN BL BROCKHAVEN DR BROCKHAVEN RD BROCKHAVEN RD CACTUSRIDGE ST CACTUSRIDGE ST CACTUSRIDGE ST CALUSRIDGE ST CALUSRIDGE ST CALEB CT CALEB CT CALES ST CASS ST C</td><td>ELM ST DATE ST CEDAR ST GARLAND DR PICCARD AV PALM (SB) AV SANTA CHRISTINA CT EAST MTN VEW DR PRECISION PARK LN DEL SUR BL TEQUILA WY WHITE SAGE LN ASH ST CAREYBROK LN GIRD ST SIENA ST CAREYBROK LN HIGHTREE LN GATEWOOD LN GATEWOOD LN WOODRIDGE WY BRIARWOOD RD CHADWELLAV CACTUSRIDGE ST BEGIN WHITE SAGE LN CACTUSRIDGE ST BEGIN WA TONGA WOODRIDGE WY ARCHER ST AGATE ST TURQUOISE ST I DURAL ST OPAL ST URING ST WILBUR AV MADDEN AV GARLAND DR GARLAND DR 27TH (SB) ST DEARBORN DR BURWOOD PL</td><td>GRAPE ST ELM ST ELM ST DATE ST MADDEN AV PETERLYNN DR SANTA CHRISTINA CT END SMTA CHRISTINA CT END SMTH ST DEL SUR BL SMTHE AV VIA ENCANTADORAS END WHITE SAGE LN END FALLS WY OLD OAK DR DED PELL RD GATEWOOD IN WOORDDOG WY CAREYBROOK LN HIGHTREE LN CALFIELD DR END CEDAR ST WHITE SAGE LN CALFIELD DR END CEDAR ST WHITE SAGE IN CACTUSVIEW DR PAROT ST VIA TONGA END BROOKHAVEN RD VAN NUYS ST ARCHER ST AGATE ST JURQUOISE ST SAPPHIRE ST OPALST LORING ST BEYER BL MADDEN AV DRACMA DR 227TH (SB) ST 27TH (SB) ST 27TH (SB) ST 27TH SUN ST 27TH (SB) ST 27TH SUN ST 27</td><td>3 3 8 8 8 8 8 8 8 8 8 8 8 8 8</td><td>1289-F1 1289-F2 1289-F2 1330-C7 1350-F1 1330-87 1269-G3 1350-F2 1350-F2 1350-F2 1289-G2 1289-G2 1270-C1 1270-C2 1290-G4 1290-G5 1290-G5 1290-G5 1290-G5 1290-G5 1290-G5 1290-G5 1290-G5 1290-G5 1290-G5 1289-G2 128</td><td>Thursday Thursday Thursday Thursday Thursday Thursday Thursday Thursday Thursday Thursday Thursday Friday Friday Thursday</td><td>GREATER GOLDEN HILL GREATER GOLDEN HILL GREATER GOLDEN HILL OTAY MESA-RESTOR OTAY MESA-NESTOR OTAY MESA-NESTOR OTAY MESA-NESTOR OTAY MESA-NESTOR OTAY MESA-NESTOR OTAY MESA-NESTOR OTAY MESA-NESTOR CITLY HEIGHTS CITLY HEIGHTS CITLY HEIGHTS SKYLINE-PARADISE HILLS SKYLINE-PARADISE HILLS OTAY MESA-NESTOR OTAY MESA-NESTOR SKYLINE-PARADISE HILLS PACIFIC BEACH PACIFIC BEACH PACIFIC BEACH PACIFIC BEACH PACIFIC BEACH PACIFIC BEACH PACIFIC BEACH PACIFIC BEACH PACIFIC BEACH OTAY MESA-NESTOR OTAY MESA-NESTOR</td><td>Residential Residential Local Local Local Residential Residential</td></ts<>	BANCROFT ST BANCROFT ST BANCROFT ST BANCROFT ST BARCROFT ST BARCROFT ST BARCROFT ST BARCROFT ST BARCROFT ST BARCROFT ST BELMOTT AV BELIAY DR BELIAY DR BELIAY DR BELIAY DR BELIAY DR BELIAY DR BELIAY DR BROCKHAVEN BL BROCKHAVEN DR BROCKHAVEN RD BROCKHAVEN RD CACTUSRIDGE ST CACTUSRIDGE ST CACTUSRIDGE ST CALUSRIDGE ST CALUSRIDGE ST CALEB CT CALEB CT CALES ST CASS ST C	ELM ST DATE ST CEDAR ST GARLAND DR PICCARD AV PALM (SB) AV SANTA CHRISTINA CT EAST MTN VEW DR PRECISION PARK LN DEL SUR BL TEQUILA WY WHITE SAGE LN ASH ST CAREYBROK LN GIRD ST SIENA ST CAREYBROK LN HIGHTREE LN GATEWOOD LN GATEWOOD LN WOODRIDGE WY BRIARWOOD RD CHADWELLAV CACTUSRIDGE ST BEGIN WHITE SAGE LN CACTUSRIDGE ST BEGIN WA TONGA WOODRIDGE WY ARCHER ST AGATE ST TURQUOISE ST I DURAL ST OPAL ST URING ST WILBUR AV MADDEN AV GARLAND DR GARLAND DR 27TH (SB) ST DEARBORN DR BURWOOD PL	GRAPE ST ELM ST ELM ST DATE ST MADDEN AV PETERLYNN DR SANTA CHRISTINA CT END SMTA CHRISTINA CT END SMTH ST DEL SUR BL SMTHE AV VIA ENCANTADORAS END WHITE SAGE LN END FALLS WY OLD OAK DR DED PELL RD GATEWOOD IN WOORDDOG WY CAREYBROOK LN HIGHTREE LN CALFIELD DR END CEDAR ST WHITE SAGE LN CALFIELD DR END CEDAR ST WHITE SAGE IN CACTUSVIEW DR PAROT ST VIA TONGA END BROOKHAVEN RD VAN NUYS ST ARCHER ST AGATE ST JURQUOISE ST SAPPHIRE ST OPALST LORING ST BEYER BL MADDEN AV DRACMA DR 227TH (SB) ST 27TH (SB) ST 27TH (SB) ST 27TH SUN ST 27TH (SB) ST 27TH SUN ST 27	3 3 8 8 8 8 8 8 8 8 8 8 8 8 8	1289-F1 1289-F2 1289-F2 1330-C7 1350-F1 1330-87 1269-G3 1350-F2 1350-F2 1350-F2 1289-G2 1289-G2 1270-C1 1270-C2 1290-G4 1290-G5 1290-G5 1290-G5 1290-G5 1290-G5 1290-G5 1290-G5 1290-G5 1290-G5 1290-G5 1289-G2 128	Thursday Thursday Thursday Thursday Thursday Thursday Thursday Thursday Thursday Thursday Thursday Friday Friday Thursday	GREATER GOLDEN HILL GREATER GOLDEN HILL GREATER GOLDEN HILL OTAY MESA-RESTOR OTAY MESA-NESTOR OTAY MESA-NESTOR OTAY MESA-NESTOR OTAY MESA-NESTOR OTAY MESA-NESTOR OTAY MESA-NESTOR OTAY MESA-NESTOR CITLY HEIGHTS CITLY HEIGHTS CITLY HEIGHTS SKYLINE-PARADISE HILLS SKYLINE-PARADISE HILLS OTAY MESA-NESTOR OTAY MESA-NESTOR SKYLINE-PARADISE HILLS PACIFIC BEACH PACIFIC BEACH PACIFIC BEACH PACIFIC BEACH PACIFIC BEACH PACIFIC BEACH PACIFIC BEACH PACIFIC BEACH PACIFIC BEACH OTAY MESA-NESTOR OTAY MESA-NESTOR	Residential Local Local Local Residential
\$2222 \$2222 </td <td>SS-003486 SS-003487 SS-003487 SS-003488 SS-003488 SS-003488 SS-003488 SS-003481 SS-003481 SS-003867 SS-003886 SS-003887 SS-004191 SS-004192 SS-004495 SS-005112 SS-005013 SS-005013 SS-005014 SS-005015 SS-005185 SS-005317 SS-005320 SS-005321 SS-005321 SS-005321 SS-005321 SS-005321 SS-006511 SS-006512 SS-006611 SS-006612 SS-006614 SS-006615 <td< td=""><td>BANCROFT ST BANCROFT ST BANCROFT ST BANCROFT ST BANCROFT ST BARCBORT ST BATEMAN AV BELIAY DR BELIAY DR BROCKHAVEN RD BROCKHAVEN RD CACTUSRIDGE ST CACTUSRIDGE ST CACTUSRIDGE ST CACTUSRIDGE ST CACTUSRIDGE ST CACTUSRIDGE ST CACTUSRIDGE ST CASS ST CAUFFIELD RR CAUFFIELD RR CAUFFIELD RR CAUFFIELD RR</td><td>ELM ST DATE ST CEDAR ST GARLAND DR PICCARD AV PALM (SD) AV SANTA CHRISTINA CT EAST MTN VIEW DR PRECISION PARK IN DEL SUR BL TEQUILA WY WHITE SAGE LN ASH ST FALLS WY G3RD ST SIENA ST CAREYBROOK LN HIGHTREE LN GATEWOOD IN WOODRIDGE WY BRIARWOOD RD CHADWELL AV CACTUSRIDGE ST WHITE SAGE IN CACTUSRIDGE ST BEGIN VIA TONGA WOODRIDGE WY ARCHER ST AGATE ST TOURMALINE ST TOURMALINE ST OPALST WIEDTS AND DR GARLAND DR GARLAND DR GARLAND DR GARLAND DR GARLAND DR CATING ST</td><td>GRAPE ST ELM ST ELM ST DATE ST MADDEN AV PETERLYNN DR SANTA CHRSTINA CT END SANTA CHRSTINA CT END SANTA CHRSTINA CT END WHITE SAGE LN END FALLS WY OLD DAK DR DEEP DELL RD GATEWOOD LN WOOR DIDGE WY CAREYBROOK LN HIGHTREE LN CAULFIELD DR END END CEDAR ST WHITE SAGE LN CAULFIELD DR END END BROOKHAVEN RD VAN NUYS ST ARCHER ST AGATE ST TOURMALINE ST TOURMALINE ST OPALST LORING ST BEYER BL MADDEN AV DRACMA DR 27TH (SB) ST BROOD PL GRANADA AV 29TH ST DALE ST</td><td>3 3 8 8 8 8 8 9 8 8 8 8 8 8 8 8 8 8 8 <t< td=""><td>1289-F1 1289-F2 1289-F2 1330-C7 1350-F1 1330-B7 1330-B7 1330-B7 1350-F2 1350-F2 1350-F2 1350-F2 1289-G2 1289-G2 1289-G2 1270-C1 1270-C2 1290-G4 1290-G5 1290-G5 1290-G5 1290-G5 1290-G5 1290-G5 1290-G5 1289-G2 128</td><td>Thursday Thursday</td><td>GREATER GOLDEN HILL GREATER GOLDEN HILL GREATER GOLDEN HILL OTAY MESA-NESTOR OTAY MESA-NESTOR OTAY MESA-NESTOR OTAY MESA-NESTOR OTAY MESA-NESTOR OTAY MESA-NESTOR OTAY MESA-NESTOR CITY HEIGHTS COLLEGE AREA COLLEGE AREA SKYUNE-PARADISE HILLS SKYUNE-PARADISE HILLS SKYUNE-PARADISE HILLS SKYUNE-PARADISE HILLS CITY HEIGHTS CITY HEIGHT</td><td>Residential Residential Reside</td></t<></td></td<></td>	SS-003486 SS-003487 SS-003487 SS-003488 SS-003488 SS-003488 SS-003488 SS-003481 SS-003481 SS-003867 SS-003886 SS-003887 SS-004191 SS-004192 SS-004495 SS-005112 SS-005013 SS-005013 SS-005014 SS-005015 SS-005185 SS-005317 SS-005320 SS-005321 SS-005321 SS-005321 SS-005321 SS-005321 SS-006511 SS-006512 SS-006611 SS-006612 SS-006614 SS-006615 <td< td=""><td>BANCROFT ST BANCROFT ST BANCROFT ST BANCROFT ST BANCROFT ST BARCBORT ST BATEMAN AV BELIAY DR BELIAY DR BROCKHAVEN RD BROCKHAVEN RD CACTUSRIDGE ST CACTUSRIDGE ST CACTUSRIDGE ST CACTUSRIDGE ST CACTUSRIDGE ST CACTUSRIDGE ST CACTUSRIDGE ST CASS ST CAUFFIELD RR CAUFFIELD RR CAUFFIELD RR CAUFFIELD RR</td><td>ELM ST DATE ST CEDAR ST GARLAND DR PICCARD AV PALM (SD) AV SANTA CHRISTINA CT EAST MTN VIEW DR PRECISION PARK IN DEL SUR BL TEQUILA WY WHITE SAGE LN ASH ST FALLS WY G3RD ST SIENA ST CAREYBROOK LN HIGHTREE LN GATEWOOD IN WOODRIDGE WY BRIARWOOD RD CHADWELL AV CACTUSRIDGE ST WHITE SAGE IN CACTUSRIDGE ST BEGIN VIA TONGA WOODRIDGE WY ARCHER ST AGATE ST TOURMALINE ST TOURMALINE ST OPALST WIEDTS AND DR GARLAND DR GARLAND DR GARLAND DR GARLAND DR GARLAND DR CATING ST</td><td>GRAPE ST ELM ST ELM ST DATE ST MADDEN AV PETERLYNN DR SANTA CHRSTINA CT END SANTA CHRSTINA CT END SANTA CHRSTINA CT END WHITE SAGE LN END FALLS WY OLD DAK DR DEEP DELL RD GATEWOOD LN WOOR DIDGE WY CAREYBROOK LN HIGHTREE LN CAULFIELD DR END END CEDAR ST WHITE SAGE LN CAULFIELD DR END END BROOKHAVEN RD VAN NUYS ST ARCHER ST AGATE ST TOURMALINE ST TOURMALINE ST OPALST LORING ST BEYER BL MADDEN AV DRACMA DR 27TH (SB) ST BROOD PL GRANADA AV 29TH ST DALE ST</td><td>3 3 8 8 8 8 8 9 8 8 8 8 8 8 8 8 8 8 8 <t< td=""><td>1289-F1 1289-F2 1289-F2 1330-C7 1350-F1 1330-B7 1330-B7 1330-B7 1350-F2 1350-F2 1350-F2 1350-F2 1289-G2 1289-G2 1289-G2 1270-C1 1270-C2 1290-G4 1290-G5 1290-G5 1290-G5 1290-G5 1290-G5 1290-G5 1290-G5 1289-G2 128</td><td>Thursday Thursday</td><td>GREATER GOLDEN HILL GREATER GOLDEN HILL GREATER GOLDEN HILL OTAY MESA-NESTOR OTAY MESA-NESTOR OTAY MESA-NESTOR OTAY MESA-NESTOR OTAY MESA-NESTOR OTAY MESA-NESTOR OTAY MESA-NESTOR CITY HEIGHTS COLLEGE AREA COLLEGE AREA SKYUNE-PARADISE HILLS SKYUNE-PARADISE HILLS SKYUNE-PARADISE HILLS SKYUNE-PARADISE HILLS CITY HEIGHTS CITY HEIGHT</td><td>Residential Residential Reside</td></t<></td></td<>	BANCROFT ST BANCROFT ST BANCROFT ST BANCROFT ST BANCROFT ST BARCBORT ST BATEMAN AV BELIAY DR BELIAY DR BROCKHAVEN RD BROCKHAVEN RD CACTUSRIDGE ST CACTUSRIDGE ST CACTUSRIDGE ST CACTUSRIDGE ST CACTUSRIDGE ST CACTUSRIDGE ST CACTUSRIDGE ST CASS ST CAUFFIELD RR CAUFFIELD RR CAUFFIELD RR CAUFFIELD RR	ELM ST DATE ST CEDAR ST GARLAND DR PICCARD AV PALM (SD) AV SANTA CHRISTINA CT EAST MTN VIEW DR PRECISION PARK IN DEL SUR BL TEQUILA WY WHITE SAGE LN ASH ST FALLS WY G3RD ST SIENA ST CAREYBROOK LN HIGHTREE LN GATEWOOD IN WOODRIDGE WY BRIARWOOD RD CHADWELL AV CACTUSRIDGE ST WHITE SAGE IN CACTUSRIDGE ST BEGIN VIA TONGA WOODRIDGE WY ARCHER ST AGATE ST TOURMALINE ST TOURMALINE ST OPALST WIEDTS AND DR GARLAND DR GARLAND DR GARLAND DR GARLAND DR GARLAND DR CATING ST	GRAPE ST ELM ST ELM ST DATE ST MADDEN AV PETERLYNN DR SANTA CHRSTINA CT END SANTA CHRSTINA CT END SANTA CHRSTINA CT END WHITE SAGE LN END FALLS WY OLD DAK DR DEEP DELL RD GATEWOOD LN WOOR DIDGE WY CAREYBROOK LN HIGHTREE LN CAULFIELD DR END END CEDAR ST WHITE SAGE LN CAULFIELD DR END END BROOKHAVEN RD VAN NUYS ST ARCHER ST AGATE ST TOURMALINE ST TOURMALINE ST OPALST LORING ST BEYER BL MADDEN AV DRACMA DR 27TH (SB) ST BROOD PL GRANADA AV 29TH ST DALE ST	3 3 8 8 8 8 8 9 8 8 8 8 8 8 8 8 8 8 8 <t< td=""><td>1289-F1 1289-F2 1289-F2 1330-C7 1350-F1 1330-B7 1330-B7 1330-B7 1350-F2 1350-F2 1350-F2 1350-F2 1289-G2 1289-G2 1289-G2 1270-C1 1270-C2 1290-G4 1290-G5 1290-G5 1290-G5 1290-G5 1290-G5 1290-G5 1290-G5 1289-G2 128</td><td>Thursday Thursday</td><td>GREATER GOLDEN HILL GREATER GOLDEN HILL GREATER GOLDEN HILL OTAY MESA-NESTOR OTAY MESA-NESTOR OTAY MESA-NESTOR OTAY MESA-NESTOR OTAY MESA-NESTOR OTAY MESA-NESTOR OTAY MESA-NESTOR CITY HEIGHTS COLLEGE AREA COLLEGE AREA SKYUNE-PARADISE HILLS SKYUNE-PARADISE HILLS SKYUNE-PARADISE HILLS SKYUNE-PARADISE HILLS CITY HEIGHTS CITY HEIGHT</td><td>Residential Residential Reside</td></t<>	1289-F1 1289-F2 1289-F2 1330-C7 1350-F1 1330-B7 1330-B7 1330-B7 1350-F2 1350-F2 1350-F2 1350-F2 1289-G2 1289-G2 1289-G2 1270-C1 1270-C2 1290-G4 1290-G5 1290-G5 1290-G5 1290-G5 1290-G5 1290-G5 1290-G5 1289-G2 128	Thursday Thursday	GREATER GOLDEN HILL GREATER GOLDEN HILL GREATER GOLDEN HILL OTAY MESA-NESTOR OTAY MESA-NESTOR OTAY MESA-NESTOR OTAY MESA-NESTOR OTAY MESA-NESTOR OTAY MESA-NESTOR OTAY MESA-NESTOR CITY HEIGHTS COLLEGE AREA COLLEGE AREA SKYUNE-PARADISE HILLS SKYUNE-PARADISE HILLS SKYUNE-PARADISE HILLS SKYUNE-PARADISE HILLS CITY HEIGHTS CITY HEIGHT	Residential Reside
S2222 S2222 </td <td>SS-003486 SS-003487 SS-003488 SS-003488 SS-003488 SS-003488 SS-003488 SS-003488 SS-003487 SS-003887 SS-003887 SS-003887 SS-004972 SS-004496 SS-004496 SS-004497 SS-004497 SS-004497 SS-004497 SS-004497 SS-004497 SS-004497 SS-004497 SS-004973 SS-005013 SS-005013 SS-005014 SS-005013 SS-00517 SS-005318 SS-005317 SS-005318 SS-005317 SS-005318 SS-005317 SS-005318 SS-005317 SS-0065321 SS-0065321 SS-0065321 SS-006612 SS-006613 SS-006613 SS-006613 <</td> <td>BANCROFT ST BANCROFT ST BANCROFT ST BANCROFT ST BANCROFT ST BARCROFT ST BATEMAN AV BEELAY DR BELEAV DR BELEAY DR BELEAY DR BELEAY DR BELEAY DR BELEAY DR BELEAY DR BELEAY DR BENCROMT AV BEVER BL BROCKBANK PL BROCKBANK PL BROKBANK PL BROKBANK PL BROKBANK PL BROKBANK</td> <td>ELM ST DATE ST CEDAR ST GARLAND DR PICCARD AV PALM (SB) AV SANTA CHRISTINA CT EAST MTN VIEW DR PRECISION PARK LN DEL SUR BL TEQUILA WY WHITE SAGE LN ASH ST CAREYBROK LN GIRD ST SIENA ST CAREYBROK LN HIGHTREE LN GATEWOOD LN WOODRIDGE WY BRIARWOOD RD CHADWEL AV CACTUSRIDGE ST EGIN WHITE SAGE LN WOODRIDGE ST BEGIN WOODRIDGE ST BEGIN WOODRIDGE ST DURGA ST UNA TONGA WOODRIDGE ST DURGA ST UNA TONGA WOODRIDGE ST DURGA ST UNA TONGA WOODRIDGE ST DURGA ST UNA TONGA WOODRIDGE ST BEGIN VIA TONGA WOODRIDGE ST DURGA ND AGATE ST TURQUOISE ST DURGANDR ST DOPAL ST DORANDR AV MADDEN AV MADDEN AV MADDEN AV STH ST GRANADA AV 29TH ST BANCKOFT ST</td> <td>GRAPE ST ELM ST ELM ST DATE ST MADDEN AV PETERLYNN DR SANTA (HRISTINA CT END 39TH ST DEL SJR BL SMYTHE AV VIA ENCATHADORAS END WHITE SAGE LN WHITE SAGE LN WHITE SAGE LN WOORIDGE WY CAREYBROOK LN HIGHTREE LN CAREYBROOK LN HIGHTREE LN CAREYBROOK LN HIGHTREE LN CALFIELD DR END CEDAR ST WHITE SAGE LN CACTUSVIEW DR PAROT ST VIA TOMA END BROOKHAVEN RD VAN NUYS ST ARCHER ST AGATE ST TUURMALINE ST TUURMALINE ST DOPAL ST UN RTST BROOK AV DRACM AD BROOKHAVEN RD VAN NUYS ST AGATE ST DOPAL ST UN ROM ST BROOK AD DRACMA DR DEARBORN DR GARLAND DR 27TH (SB) ST 33R0 ST</td> <td>3 3 8 8 8 8 8 8 8 8 8 8 8 8 8</td> <td>1289-F1 1289-F2 1289-F2 1330-C7 1350-F1 1330-B7 1330-B7 1269-G3 1350-F2 1350-F2 1289-G2 1289-G2 1289-G2 1270-C1 1270-C1 1270-C2 1290-G5 1289-G2 1289-G2 1289-G2 1289-G2 1289-G2 1289-G2 1289-G2 1289-G2 1289-G2 1289-G2 1289-G2 1289-G2 1289-G2 1289-G2 1289-G2 1289-G2 1289-G2 1289-G2 1330-F7 1330-F7 1330-F7 1330-C7 1289-F2 1289-F2 1289-F2</td> <td>Thursday Thursday</td> <td>GREATER GOLDEN HILL GREATER GOLDEN HILL GREATER GOLDEN HILL OTAY MESA-NESTOR OTAY MESA-NESTOR OTAY MESA-NESTOR OTAY MESA-NESTOR OTAY MESA-NESTOR OTAY MESA-NESTOR OTAY MESA-NESTOR OTAY MESA-NESTOR CITY HEIGHTS CITY HEIGHTS CITY HEIGHTS SKYLINE-PARADISE HILLS SKYLINE-PARADISE HILLS OTAY MESA-NESTOR CITY HEIGHTS CITY HEIGHTS CITY</td> <td>Residential Residential Reside</td>	SS-003486 SS-003487 SS-003488 SS-003488 SS-003488 SS-003488 SS-003488 SS-003488 SS-003487 SS-003887 SS-003887 SS-003887 SS-004972 SS-004496 SS-004496 SS-004497 SS-004497 SS-004497 SS-004497 SS-004497 SS-004497 SS-004497 SS-004497 SS-004973 SS-005013 SS-005013 SS-005014 SS-005013 SS-00517 SS-005318 SS-005317 SS-005318 SS-005317 SS-005318 SS-005317 SS-005318 SS-005317 SS-0065321 SS-0065321 SS-0065321 SS-006612 SS-006613 SS-006613 SS-006613 <	BANCROFT ST BANCROFT ST BANCROFT ST BANCROFT ST BANCROFT ST BARCROFT ST BATEMAN AV BEELAY DR BELEAV DR BELEAY DR BELEAY DR BELEAY DR BELEAY DR BELEAY DR BELEAY DR BELEAY DR BENCROMT AV BEVER BL BROCKBANK PL BROCKBANK PL BROKBANK PL BROKBANK PL BROKBANK PL BROKBANK	ELM ST DATE ST CEDAR ST GARLAND DR PICCARD AV PALM (SB) AV SANTA CHRISTINA CT EAST MTN VIEW DR PRECISION PARK LN DEL SUR BL TEQUILA WY WHITE SAGE LN ASH ST CAREYBROK LN GIRD ST SIENA ST CAREYBROK LN HIGHTREE LN GATEWOOD LN WOODRIDGE WY BRIARWOOD RD CHADWEL AV CACTUSRIDGE ST EGIN WHITE SAGE LN WOODRIDGE ST BEGIN WOODRIDGE ST BEGIN WOODRIDGE ST DURGA ST UNA TONGA WOODRIDGE ST DURGA ST UNA TONGA WOODRIDGE ST DURGA ST UNA TONGA WOODRIDGE ST DURGA ST UNA TONGA WOODRIDGE ST BEGIN VIA TONGA WOODRIDGE ST DURGA ND AGATE ST TURQUOISE ST DURGANDR ST DOPAL ST DORANDR AV MADDEN AV MADDEN AV MADDEN AV STH ST GRANADA AV 29TH ST BANCKOFT ST	GRAPE ST ELM ST ELM ST DATE ST MADDEN AV PETERLYNN DR SANTA (HRISTINA CT END 39TH ST DEL SJR BL SMYTHE AV VIA ENCATHADORAS END WHITE SAGE LN WHITE SAGE LN WHITE SAGE LN WOORIDGE WY CAREYBROOK LN HIGHTREE LN CAREYBROOK LN HIGHTREE LN CAREYBROOK LN HIGHTREE LN CALFIELD DR END CEDAR ST WHITE SAGE LN CACTUSVIEW DR PAROT ST VIA TOMA END BROOKHAVEN RD VAN NUYS ST ARCHER ST AGATE ST TUURMALINE ST TUURMALINE ST DOPAL ST UN RTST BROOK AV DRACM AD BROOKHAVEN RD VAN NUYS ST AGATE ST DOPAL ST UN ROM ST BROOK AD DRACMA DR DEARBORN DR GARLAND DR 27TH (SB) ST 33R0 ST	3 3 8 8 8 8 8 8 8 8 8 8 8 8 8	1289-F1 1289-F2 1289-F2 1330-C7 1350-F1 1330-B7 1330-B7 1269-G3 1350-F2 1350-F2 1289-G2 1289-G2 1289-G2 1270-C1 1270-C1 1270-C2 1290-G5 1289-G2 1289-G2 1289-G2 1289-G2 1289-G2 1289-G2 1289-G2 1289-G2 1289-G2 1289-G2 1289-G2 1289-G2 1289-G2 1289-G2 1289-G2 1289-G2 1289-G2 1289-G2 1330-F7 1330-F7 1330-F7 1330-C7 1289-F2 1289-F2 1289-F2	Thursday Thursday	GREATER GOLDEN HILL GREATER GOLDEN HILL GREATER GOLDEN HILL OTAY MESA-NESTOR OTAY MESA-NESTOR OTAY MESA-NESTOR OTAY MESA-NESTOR OTAY MESA-NESTOR OTAY MESA-NESTOR OTAY MESA-NESTOR OTAY MESA-NESTOR CITY HEIGHTS CITY HEIGHTS CITY HEIGHTS SKYLINE-PARADISE HILLS SKYLINE-PARADISE HILLS OTAY MESA-NESTOR CITY HEIGHTS CITY	Residential Reside
\$2222 \$2222 </td <td>SS-003486 SS-003487 SS-003487 SS-003488 SS-003488 SS-003488 SS-003488 SS-003481 SS-003867 SS-003886 SS-003887 SS-003887 SS-004191 SS-004191 SS-004495 SS-004495 SS-004874 SS-004874 SS-004873 SS-0004873 SS-0004874 SS-0004873 SS-0004874 SS-000511 SS-000513 SS-000513 SS-000514 SS-000515 SS-0005317 SS-0005317 SS-0005318 SS-0005320 SS-0005321 SS-0005321 SS-000614 SS-000614 SS-000614 SS-000614 SS-000614 SS-0006172 SS-0006173 SS-0006729 SS-0006731 SS-0006731 <</td> <td>BANCROFT ST BANCROFT ST BANCROFT ST BANCROFT ST BANCROFT ST BARCBORT ST BATEMAN AV BELIAY DR BELIAY DR BEL</td> <td>ELM ST DATE ST CEDAR ST GARLAND DR PICCARD AV PALM (SB) AV SANTA CHRISTINA CT EAST MTN VIEW DR PRECISION PARK IN DEL SUR BL TEQUILA WY WHITE SAGE LN ASH ST FALLS WY G3RD ST SIENA ST CAREYBROOK LN HIGHTREE LN GATEWOOD IN WOODRIDGE WY BRIARWOOD RD CHADWELL AV CACTUSRIDGE ST BEGIN WHITE SAGE LN CACTUSRIDGE ST BEGIN VIA TONGA WOODRIDGE WY ARCHER ST TOURMALINE ST OPAL ST TOURMALINE ST OPAL ST LORING ST WIEBURA V MADDEN AV DRACMA DR GARLAND DR 271H (JB) ST DEARBORN DR BURWOOD PL CUNARD ST 281H ST CARLAND FS 271H ST</td> <td>GRAPE ST ELM ST ELM ST DATE ST MADDEN AV PETERLYNN DR SANTA (HRSTINA CT END 39TH ST DEL SUR BL SMYTHE AV VIA ENCARTADORAS END FALLS WI OLD OAK DR DEEP DELL RD GATEWOOD LN WHITE SAGE LN END FALLS WI OLD OAK DR DEEP DELL RD GATEWOOD LN WOODRIDGE WY CAREYBROOK IN WOORDIDGE WY CAREYBROOK IN WOORDIDGE WY CAREYBROOK IN WHITE SAGE LN CAULFIELD DR END END ECDAR ST WHITE SAGE LN CACTUSRIDGE CT CACTUSRIDGE CT CACTUSRIDGE ST SAPPHIRE ST ARCHER ST ARCHER ST ARCHER ST OPAL ST UDRING ST EVAN UNT ST DARCHAR DR DEARBORN DR GARLAND DR 27TH (BS) ST BURWOOD PL GRANADA AV 29TH ST DALE ST 33RD ST FELTON ST</td> <td>3 3 8 8 8 8 8 8 8 8 8 8 8 8 8</td> <td>1289-F1 1289-F2 1289-F2 1330-C7 1350-F1 1330-B7 1330-B7 1330-B7 1350-F2 1350-F2 1350-F2 1350-F2 1289-G2 1289-G2 1289-G2 1270-C1 1270-C2 1290-G4 1290-G5 1290-G5 1290-G5 1290-G5 1290-G5 1290-G5 1290-G5 1289-G2 128</td> <td>Thursday Thursday</td> <td>GREATER GOLDEN HILL GREATER GOLDEN HILL GREATER GOLDEN HILL OTAY MESA-NESTOR OTAY MESA-NESTOR OTAY MESA-NESTOR OTAY MESA-NESTOR OTAY MESA-NESTOR OTAY MESA-NESTOR OTAY MESA-NESTOR OTAY MESA-NESTOR CITY HEIGHTS COLLEGE AREA COLLEGE AREA SKYLINE-PARADISE HILLS SKYLINE-PARADISE HILLS SKYLINE-PARADISE HILLS CITY HEIGHTS CITY HEIGHTS</td> <td>Residential Residential Reside</td>	SS-003486 SS-003487 SS-003487 SS-003488 SS-003488 SS-003488 SS-003488 SS-003481 SS-003867 SS-003886 SS-003887 SS-003887 SS-004191 SS-004191 SS-004495 SS-004495 SS-004874 SS-004874 SS-004873 SS-0004873 SS-0004874 SS-0004873 SS-0004874 SS-000511 SS-000513 SS-000513 SS-000514 SS-000515 SS-0005317 SS-0005317 SS-0005318 SS-0005320 SS-0005321 SS-0005321 SS-000614 SS-000614 SS-000614 SS-000614 SS-000614 SS-0006172 SS-0006173 SS-0006729 SS-0006731 SS-0006731 <	BANCROFT ST BANCROFT ST BANCROFT ST BANCROFT ST BANCROFT ST BARCBORT ST BATEMAN AV BELIAY DR BELIAY DR BEL	ELM ST DATE ST CEDAR ST GARLAND DR PICCARD AV PALM (SB) AV SANTA CHRISTINA CT EAST MTN VIEW DR PRECISION PARK IN DEL SUR BL TEQUILA WY WHITE SAGE LN ASH ST FALLS WY G3RD ST SIENA ST CAREYBROOK LN HIGHTREE LN GATEWOOD IN WOODRIDGE WY BRIARWOOD RD CHADWELL AV CACTUSRIDGE ST BEGIN WHITE SAGE LN CACTUSRIDGE ST BEGIN VIA TONGA WOODRIDGE WY ARCHER ST TOURMALINE ST OPAL ST TOURMALINE ST OPAL ST LORING ST WIEBURA V MADDEN AV DRACMA DR GARLAND DR 271H (JB) ST DEARBORN DR BURWOOD PL CUNARD ST 281H ST CARLAND FS 271H ST	GRAPE ST ELM ST ELM ST DATE ST MADDEN AV PETERLYNN DR SANTA (HRSTINA CT END 39TH ST DEL SUR BL SMYTHE AV VIA ENCARTADORAS END FALLS WI OLD OAK DR DEEP DELL RD GATEWOOD LN WHITE SAGE LN END FALLS WI OLD OAK DR DEEP DELL RD GATEWOOD LN WOODRIDGE WY CAREYBROOK IN WOORDIDGE WY CAREYBROOK IN WOORDIDGE WY CAREYBROOK IN WHITE SAGE LN CAULFIELD DR END END ECDAR ST WHITE SAGE LN CACTUSRIDGE CT CACTUSRIDGE CT CACTUSRIDGE ST SAPPHIRE ST ARCHER ST ARCHER ST ARCHER ST OPAL ST UDRING ST EVAN UNT ST DARCHAR DR DEARBORN DR GARLAND DR 27TH (BS) ST BURWOOD PL GRANADA AV 29TH ST DALE ST 33RD ST FELTON ST	3 3 8 8 8 8 8 8 8 8 8 8 8 8 8	1289-F1 1289-F2 1289-F2 1330-C7 1350-F1 1330-B7 1330-B7 1330-B7 1350-F2 1350-F2 1350-F2 1350-F2 1289-G2 1289-G2 1289-G2 1270-C1 1270-C2 1290-G4 1290-G5 1290-G5 1290-G5 1290-G5 1290-G5 1290-G5 1290-G5 1289-G2 128	Thursday Thursday	GREATER GOLDEN HILL GREATER GOLDEN HILL GREATER GOLDEN HILL OTAY MESA-NESTOR OTAY MESA-NESTOR OTAY MESA-NESTOR OTAY MESA-NESTOR OTAY MESA-NESTOR OTAY MESA-NESTOR OTAY MESA-NESTOR OTAY MESA-NESTOR CITY HEIGHTS COLLEGE AREA COLLEGE AREA SKYLINE-PARADISE HILLS SKYLINE-PARADISE HILLS SKYLINE-PARADISE HILLS CITY HEIGHTS CITY HEIGHTS	Residential Reside
\$2222 \$2222 </td <td>SS-003486 SS-003487 SS-003487 SS-003488 SS-003488 SS-003488 SS-003488 SS-003661 SS-003886 SS-003887 SS-003887 SS-003887 SS-004874 SS-004874 SS-004874 SS-004874 SS-004874 SS-004874 SS-004873 SS-004874 SS-004874 SS-004873 SS-004874 SS-004874 SS-004873 SS-005011 SS-005013 SS-005013 SS-005014 SS-005015 SS-00517 SS-005185 SS-005317 SS-005317 SS-005317 SS-005317 SS-005317 SS-006131 SS-006131 SS-006614 SS-006617 SS-006728 SS-006728 SS-006728</td> <td>BANCROFT ST BANCROFT ST BANCROFT ST BANCROFT ST BANCROFT ST BARCROFT ST BATEMAN AV BEELAY DR BELEAV DR BELEAY DR BELEAY DR BELEAY DR BELEAY DR BELEAY DR BELEAY DR BELEAY DR BENCROMT AV BEVER BL BROCKBANK PL BROCKBANK PL BROKBANK PL BROKBANK PL BROKBANK PL BROKBANK</td> <td>ELM ST DATE ST CEDAR ST GARLAND DR PICCARD AV PALM (SB) AV SANTA CHRISTINA CT EAST MTN VIEW DR PRECISION PARK IN DEL SUR BL TEQUILA WY WHTE SAGE LN GASTEN ST GARDAS ST SIENA ST CAREYBROOK IN HIGHTREE LN GATEWOOD IN WOODRIDGE WY WHTE SAGE IN CACTUSRIDGE ST CACTUSRIDGE ST DEGIN WHTE SAGE IN CACTUSRIDGE ST SAPPHIRE ST TORMALINE ST CACTUSRIDGE ST SAPPHIRE ST TORMALINE ST DARACMA DR GARLAND DR GARLAND DR CATURE ST SAPPHIRE ST TORMALINE ST DARACMA DR GARLAND DR Z 2TH (SB) ST DEARDAN AV 2 2TH ST BANCROFT ST 3 3RD ST</td> <td>GRAPE ST ELM ST ELM ST DATE ST MADDEN AV PETERLYNN DR SANTA (HRISTINA CT END 39TH ST DEL SJR BL SMYTHE AV VIA ENCATHADORAS END WHITE SAGE LN WHITE SAGE LN WHITE SAGE LN WOORIDGE WY CAREYBROOK LN HIGHTREE LN CAREYBROOK LN HIGHTREE LN CAREYBROOK LN HIGHTREE LN CALFIELD DR END CEDAR ST WHITE SAGE LN CACTUSVIEW DR PAROT ST VIA TOMA END BROOKHAVEN RD VAN NUYS ST ARCHER ST AGATE ST TUURMALINE ST TUURMALINE ST DOPAL ST UN RTST BROOK AV DRACM AD BROOKHAVEN RD VAN NUYS ST AGATE ST DOPAL ST UN ROM ST BROOK AD DRACMA DR DEARBORN DR GARLAND DR 27TH (SB) ST 33R0 ST</td> <td>3 3 8 8 8 8 8 8 8 8 8 8 8 8 8</td> <td>1289-F1 1289-F2 1289-F2 1330-C7 1350-F1 1330-87 1330-87 1269-G3 1350-F2 1350-F2 1350-F2 1289-G2 1289-G2 1289-G2 1270-C1 1270-C2 1290-G4 1290-G5 1290-G5 1290-G5 1290-G5 1290-G5 1290-G5 1290-G5 1290-G5 1290-G5 1289-G2 1330-F7 1330-F7 1330-F7 1330-C7 1320-C7 1320-C7 1320-C7 1320-C7 1320-C7 1320-C7 1320-C7 1320-C7 1320-C7 1320-C7 1320-C7 1320-C7 1320-C7 1320-C7 1320-C7 1320-C7 1320-C7 1320-C7 1320-C7 1220-C7 1220-C7 1220-C7 1220-C7 1220-C7 1220-C7 1220-C7 122</td> <td>Thursday Thursday</td> <td>GREATER GOLDEN HILL GREATER GOLDEN HILL GREATER GOLDEN HILL OTAY MESA-NESTOR OTAY MESA-NESTOR OTAY MESA-NESTOR OTAY MESA-NESTOR OTAY MESA-NESTOR OTAY MESA-NESTOR OTAY MESA-NESTOR OTAY MESA-NESTOR CITY HEIGHTS CITY HEIGHTS CITY HEIGHTS SKYLINE-PARADISE HILLS SKYLINE-PARADISE HILLS OTAY MESA-NESTOR CITY HEIGHTS CITY HEIGHTS CITY</td> <td>Residential Residential Reside</td>	SS-003486 SS-003487 SS-003487 SS-003488 SS-003488 SS-003488 SS-003488 SS-003661 SS-003886 SS-003887 SS-003887 SS-003887 SS-004874 SS-004874 SS-004874 SS-004874 SS-004874 SS-004874 SS-004873 SS-004874 SS-004874 SS-004873 SS-004874 SS-004874 SS-004873 SS-005011 SS-005013 SS-005013 SS-005014 SS-005015 SS-00517 SS-005185 SS-005317 SS-005317 SS-005317 SS-005317 SS-005317 SS-006131 SS-006131 SS-006614 SS-006617 SS-006728 SS-006728 SS-006728	BANCROFT ST BANCROFT ST BANCROFT ST BANCROFT ST BANCROFT ST BARCROFT ST BATEMAN AV BEELAY DR BELEAV DR BELEAY DR BELEAY DR BELEAY DR BELEAY DR BELEAY DR BELEAY DR BELEAY DR BENCROMT AV BEVER BL BROCKBANK PL BROCKBANK PL BROKBANK PL BROKBANK PL BROKBANK PL BROKBANK	ELM ST DATE ST CEDAR ST GARLAND DR PICCARD AV PALM (SB) AV SANTA CHRISTINA CT EAST MTN VIEW DR PRECISION PARK IN DEL SUR BL TEQUILA WY WHTE SAGE LN GASTEN ST GARDAS ST SIENA ST CAREYBROOK IN HIGHTREE LN GATEWOOD IN WOODRIDGE WY WHTE SAGE IN CACTUSRIDGE ST CACTUSRIDGE ST DEGIN WHTE SAGE IN CACTUSRIDGE ST SAPPHIRE ST TORMALINE ST CACTUSRIDGE ST SAPPHIRE ST TORMALINE ST DARACMA DR GARLAND DR GARLAND DR CATURE ST SAPPHIRE ST TORMALINE ST DARACMA DR GARLAND DR Z 2TH (SB) ST DEARDAN AV 2 2TH ST BANCROFT ST 3 3RD ST	GRAPE ST ELM ST ELM ST DATE ST MADDEN AV PETERLYNN DR SANTA (HRISTINA CT END 39TH ST DEL SJR BL SMYTHE AV VIA ENCATHADORAS END WHITE SAGE LN WHITE SAGE LN WHITE SAGE LN WOORIDGE WY CAREYBROOK LN HIGHTREE LN CAREYBROOK LN HIGHTREE LN CAREYBROOK LN HIGHTREE LN CALFIELD DR END CEDAR ST WHITE SAGE LN CACTUSVIEW DR PAROT ST VIA TOMA END BROOKHAVEN RD VAN NUYS ST ARCHER ST AGATE ST TUURMALINE ST TUURMALINE ST DOPAL ST UN RTST BROOK AV DRACM AD BROOKHAVEN RD VAN NUYS ST AGATE ST DOPAL ST UN ROM ST BROOK AD DRACMA DR DEARBORN DR GARLAND DR 27TH (SB) ST 33R0 ST	3 3 8 8 8 8 8 8 8 8 8 8 8 8 8	1289-F1 1289-F2 1289-F2 1330-C7 1350-F1 1330-87 1330-87 1269-G3 1350-F2 1350-F2 1350-F2 1289-G2 1289-G2 1289-G2 1270-C1 1270-C2 1290-G4 1290-G5 1290-G5 1290-G5 1290-G5 1290-G5 1290-G5 1290-G5 1290-G5 1290-G5 1289-G2 1330-F7 1330-F7 1330-F7 1330-C7 1320-C7 1320-C7 1320-C7 1320-C7 1320-C7 1320-C7 1320-C7 1320-C7 1320-C7 1320-C7 1320-C7 1320-C7 1320-C7 1320-C7 1320-C7 1320-C7 1320-C7 1320-C7 1320-C7 1220-C7 1220-C7 1220-C7 1220-C7 1220-C7 1220-C7 1220-C7 122	Thursday Thursday	GREATER GOLDEN HILL GREATER GOLDEN HILL GREATER GOLDEN HILL OTAY MESA-NESTOR OTAY MESA-NESTOR OTAY MESA-NESTOR OTAY MESA-NESTOR OTAY MESA-NESTOR OTAY MESA-NESTOR OTAY MESA-NESTOR OTAY MESA-NESTOR CITY HEIGHTS CITY HEIGHTS CITY HEIGHTS SKYLINE-PARADISE HILLS SKYLINE-PARADISE HILLS OTAY MESA-NESTOR CITY HEIGHTS CITY	Residential Reside

Work Order Number S2222 S2222 S2222 S2222									Functional
\$2222 \$2222	Segment ID	Street Name	Cross Street 1	Cross Street 2	CD	TB Map Page	Trash Day	Community	Classification
S2222	SS-006861 SS-007084	CHADWELL AV CHEROKEE AV	CUNARD ST ADAMS AV	BURWOOD PL EAST MTN VIEW DR	8	1330-C7 1269-G3	Thursday Friday	OTAY MESA-NESTOR NORMAL HEIGHTS	Residential Residential
622222	SS-007084 SS-007140	CHICO ST	SEQUOIA ST	LAMONT ST	2	1269-03 1248-B6	Monday	PACIFIC BEACH	Residential
S2222	SS-007141	CHICO ST	KENDALL ST	SEQUOIA ST	2	1248-A6	Monday	PACIFIC BEACH	Residential
S2222 S2222	SS-007142 SS-007235	CHICO ST CIRCLE DR	SHASTA ST 39TH ST	KENDALL ST 39TH ST	2	1248-A6 1269-G3	Monday Friday	PACIFIC BEACH NORMAL HEIGHTS	Residential Residential
\$2222	SS-008251	CRESTON DR	SELMA PL	BEVERLY ST	4	1290-B3	Friday	ENCANTO	Residential
S2222	SS-008364	CTE LORO	VIA DEL TANIDO	END	8	1350-E3	Thursday	SAN YSIDRO	Residential
S2222 S2222	SS-008449 SS-008450	CUNARD ST CUNARD ST	ELM AV CHADWELL AV	CHADWELL AV CAULFIELD DR	8	1330-B7 1330-B7	Thursday Thursday	OTAY MESA-NESTOR OTAY MESA-NESTOR	Local Local
\$2222	SS-008693	DANOBER DR	KIMSUE WY	ENERO WY	8	1350-F1	Thursday	OTAY MESA-NESTOR	Residential
S2222	SS-008735	DARWIN WY	KOSTNER DR	RANSOM ST	8	1350-G1	Thursday	OTAY MESA-NESTOR	Residential
S2222 S2222	SS-008737 SS-008738	DARWIN WY DARWIN WY	NEVIN ST RANSOM ST	GAI DR NEVIN ST	8	1350-G1 1350-G1	Thursday Thursday	OTAY MESA-NESTOR OTAY MESA-NESTOR	Residential Residential
\$2222	SS-008805	DAWNELL DR	KIMSUE WY	ENERO WY	8	1350-F1	Thursday	OTAY MESA-NESTOR	Residential
S2222	SS-008833	DEARBORN DR	CAULFIELD DR	FLAX DR	8	1350-C1	Thursday	OTAY MESA-NESTOR	Local
S2222 S2222	SS-008894 SS-008895	DEEROCK PL DEEROCK PL	BLACKPOOL RD HUNTHAVEN RD	END BLACKPOOL RD	4	1290-G4 1290-G4	Thursday Thursday	SKYLINE-PARADISE HILLS SKYLINE-PARADISE HILLS	Residential Residential
\$2222	SS-008896	DEEROCK PL	BLOOMFIELD RD	HUNTHAVEN RD	4	1290-G4	Thursday	SKYLINE-PARADISE HILLS	Residential
S2222	SS-008897	DEEROCK PL	GRIBBLE ST	BLOOMFIELD RD	4	1290-G4	Thursday	SKYLINE-PARADISE HILLS	Residential
S2222 S2222	SS-008898 SS-009134	DEEROCK PL DESTY ST	SKYLINE DR PALM (SB) AV	GRIBBLE ST GOULD LN	4	1290-G4 1330-C7	Thursday Thursday	SKYLINE-PARADISE HILLS OTAY MESA-NESTOR	Residential Residential
S2222	SS-009135	DESTY ST	GOULD LN	MC BURNEY CT	8	1330-C7	Thursday	OTAY MESA-NESTOR	Residential
S2222	SS-009136	DESTY ST	MC BURNEY CT	HOLDERNESS LN	8	1330-C7 1330-C7	Thursday	OTAY MESA-NESTOR	Local
S2222 S2222	SS-009137 SS-009138	DESTY ST DESTY ST	HOLDERNESS LN DESTY CT	DESTY CT ELM AV	8	1330-C7	Thursday Thursday	OTAY MESA-NESTOR OTAY MESA-NESTOR	Local
S2222	SS-009340	DONAX AV	DAHLIA CT	MADDEN AV	8	1330-C7	Thursday	OTAY MESA-NESTOR	Local
S2222	SS-009554	DUNWOOD WY	LEDGEWOOD LN	ROSEBUD LN	4	1290-G5	Thursday	SKYLINE-PARADISE HILLS	Residential
S2222 S2222	SS-010363 SS-010364	ENERO ST ENERO ST	PETERLYNN DR TWINING AV	TWINING AV ILEXEY AV	8	1350-F1 1350-F1	Thursday Thursday	OTAY MESA-NESTOR OTAY MESA-NESTOR	Residential Residential
S2222	SS-010365	ENERO ST	ILEXEY AV	KOSTNER DR	8	1350-G1	Thursday	OTAY MESA-NESTOR	Residential
S2222	SS-010366	ENERO WY	DAWNELL DR	DANOBER DR	8	1350-F1	Thursday	OTAY MESA-NESTOR	Residential
S2222 S2222	SS-010367 SS-010694	ENERO WY EWING ST	KENALAN DR RINCON ST	DAWNELL DR RINCON ST	8	1350-F1 1270-D2	Thursday Friday	OTAY MESA-NESTOR COLLEGE AREA	Residential Residential
\$2222 \$2222	SS-011009	FELTON ST	CEDAR ST	END	3	1270-D2 1289-F2	Thursday	GREATER GOLDEN HILL	Residential
S2222	SS-011010	FELTON ST	ASH ST	BEECH ST	3	1289-F2	Thursday	GREATER GOLDEN HILL	Residential
S2222 S2222	SS-011011 SS-011018	FELTON ST FELTON ST	A ST BEECH ST	ASH ST CEDAR ST	3	1289-F2 1289-F2	Thursday Thursday	GREATER GOLDEN HILL GREATER GOLDEN HILL	Residential Residential
\$2222 \$2222	SS-011018 SS-011082	FIEGER ST	HANNA ST	TIMOTHY DR	4	1289-F2 1290-B1	Friday	EASTERN AREA	Collector
S2222	SS-011083	FIEGER ST	TIMOTHY DR	HANNA ST	4	1290-B1	Friday	EASTERN AREA	Collector
S2222 S2222	SS-011199 SS-011859	FLAX CT GARLAND DR	BEGIN BARBOUR DR	27TH (SB) ST CAULFIELD DR	8	1350-C1 1330-C7	Thursday Thursday	OTAY MESA-NESTOR OTAY MESA-NESTOR	Residential Local
\$2222 \$2222	SS-011855	GARLAND DR	CAULFIELD DR	FLAX DR	8	1350-C1	Thursday	OTAY MESA-NESTOR	Local
S2222	SS-011904	GARY CT	BEGIN	GARY ST	9	1270-D2	Friday	COLLEGE AREA	Residential
S2222 S2222	SS-011907 SS-011908	GARY ST GARY ST	GARY CT MONTEZUMA RD	END GARY CT	9	1270-D2 1270-D2	Friday Friday	COLLEGE AREA COLLEGE AREA	Residential Residential
\$2222 \$2222	SS-011908	GART ST GATEWOOD LN	BRIARWOOD RD	HIGHTREE PL	4	1270-D2 1290-G6	Thursday	SKYLINE-PARADISE HILLS	Residential
\$2222	SS-011933	GATEWOOD LN	HIGHTREE PL	BROOKHAVEN RD	4	1290-G5	Thursday	SKYLINE-PARADISE HILLS	Residential
S2222 S2222	SS-012180	GLADING DR GOULD LN	PICCARD AV DESTY ST	RALPH WY END	8	1330-F7 1330-C7	Thursday	OTAY MESA-NESTOR	Residential
\$2222 \$2222	SS-012425 SS-012551	GOULD LN GRAPE ST	32ND ST	32ND ST	8	1330-C7 1289-E1	Thursday Thursday	OTAY MESA-NESTOR GREATER GOLDEN HILL	Residential Residential
S2222	SS-012565	GRAPE ST	32ND ST	BANCROFT ST	3	1289-E1	Thursday	GREATER GOLDEN HILL	Residential
S2222	SS-012566	GRAPE ST	BANCROFT ST	33RD ST	3	1289-F1	Thursday	GREATER GOLDEN HILL	Residential
\$2222 \$2222	SS-012567 SS-012568	GRAPE ST GRAPE ST	31ST ST EDGEMONT ST	EDGEMONT ST 32ND ST	3	1289-E1 1289-E1	Thursday Thursday	GREATER GOLDEN HILL GREATER GOLDEN HILL	Residential Residential
S2222	SS-012736	GRIBBLE ST	SIENA ST	OLD OAK DR	4	1290-G4	Thursday	SKYLINE-PARADISE HILLS	Residential
S2222	SS-012738 SS-013013	GRIBBLE ST	OLD OAK DR	DEEROCK PL	4	1290-G4	Thursday	SKYLINE-PARADISE HILLS	Residential Residential
\$2222 \$2222	SS-013013 SS-013252	HANNA ST HAWTHORN ST	FIEGER ST FERN ST	55TH ST 31ST ST	4	1290-B1 1289-E1	Friday Thursday	EASTERN AREA GREATER GOLDEN HILL	Residential
S2222	SS-013485	HIGHLAND AV	DWIGHT ST	LANDIS ST	9	1269-H6	Friday	CITY HEIGHTS	Residential
S2222	SS-013486	HIGHLAND AV	MYRTLE AV	DWIGHT ST	9	1269-H6	Friday	CITY HEIGHTS SKYLINE-PARADISE HILLS	Residential
\$2222 \$2222	SS-013507 SS-013508	HIGHTREE LN HIGHTREE PL	HIGHTREE PL HIGHTREE LN	BROOKHAVEN RD GATEWOOD LN	4	1290-G5 1290-G6	Thursday Thursday	SKYLINE-PARADISE HILLS	Residential Residential
S2222	SS-013509	HIGHTREE PL	GATEWOOD LN	WOODRIDGE WY	4	1290-G6	Thursday	SKYLINE-PARADISE HILLS	Residential
S2222	SS-013700	HONEYCUTT ST	FORTUNA AV	PACIFIC BEACH DR	2	1248-B6	Monday	PACIFIC BEACH	Residential
S2222 S2222	SS-013701 SS-013979	HONEYCUTT ST ILEXEY AV	CROWN POINT DR KIMSUE WY	FORTUNA AV ENERO ST	2	1248-B6 1350-G1	Monday Thursday	PACIFIC BEACH OTAY MESA-NESTOR	Residential Residential
S2222	SS-014346	IVY ST	FERN ST	31ST ST	3	1289-E1	Thursday	GREATER GOLDEN HILL	Residential
S2222	SS-014351	IVY ST	01ST AV	02ND AV	3	1289-A1	Wednesday	UPTOWN	Residential
\$2222 \$2222	SS-014352 SS-014353	IVY ST IVY ST	02ND AV 03RD AV	03RD AV 04TH AV	3	1289-A1 1289-A1	Wednesday Wednesday	UPTOWN	Residential Residential
S2222	SS-014355	IVY ST	05TH AV	06TH AV	3	1289-A1	Wednesday	UPTOWN	Residential
S2222 S2222	SS-014359 SS-014774	IVY ST JUNIPER ST	31ST ST 01ST AV	END 02ND AV	3	1289-E1 1289-A1	Thursday Wednesday	GREATER GOLDEN HILL UPTOWN	Collector Residential
S2222 S2222	SS-014774 SS-014775	JUNIPER ST	01ST AV 02ND AV	03RD AV	3	1289-A1 1289-A1	Wednesday Wednesday	UPTOWN	Residential
S2222	SS-014776	JUNIPER ST	03RD AV	04TH AV	3	1289-A1	Wednesday	UPTOWN	Residential
S2222	SS-014777	JUNIPER ST	04TH AV	05TH AV	3	1289-A1	Wednesday	UPTOWN	Residential
S2222 S2222	SS-014866 SS-014867	KALMIA ST KALMIA ST	01ST AV 02ND AV	02ND AV 03RD AV	3	1289-A1 1289-A1	Wednesday Wednesday	UPTOWN	Residential Residential
S2222	SS-014868	KALMIA ST	03RD AV	04TH AV	3	1289-A1	Wednesday	UPTOWN	Collector
S2222	SS-014869	KALMIA ST	04TH AV	05TH AV	3	1289-A1	Wednesday	UPTOWN	Collector
S2222 S2222	SS-014870 SS-015080	KALMIA ST KENALAN DR	05TH AV KIMSUE WY	06TH AV ENERO WY	3	1289-A1 1350-F1	Wednesday Thursday	UPTOWN OTAY MESA-NESTOR	Residential Residential
S2222	SS-015233	KIMSUE WY	BEGIN	PICCARD AV	8	1350-F1	Thursday	OTAY MESA-NESTOR	Residential
S2222	SS-015234	KIMSUE WY	PETERLYNN DR	TWINING AV	8	1350-F1	Thursday	OTAY MESA-NESTOR	Residential
\$2222 \$2222	SS-015235 SS-015236	KIMSUE WY KIMSUE WY	ILEXEY AV TWINING AV	KOSTNER DR ILEXEY AV	8 8	1350-G1 1350-F1	Thursday Thursday	OTAY MESA-NESTOR OTAY MESA-NESTOR	Residential Residential
S2222	SS-015230	KIMSUE WY	PICCARD AV	KENALAN DR	8	1350-F1	Thursday	OTAY MESA-NESTOR	Residential
S2222	SS-015358	KRENNING ST	THORNTON PL	END	4	1270-B7	Friday	EASTERN AREA	Residential
\$2222 \$2222	SS-015363 SS-016242	KRENNING ST LEDGEWOOD LN	COLLEGE GROVE DR LEDGEWOOD PL	THORNTON PL DUNWOOD WY	4	1270-B7 1290-G5	Friday Thursday	EASTERN AREA SKYLINE-PARADISE HILLS	Residential Residential
3/111	SS-016242	LEDGEWOOD LN	DUNWOOD WY	BROOKHAVEN RD	4	1290-G5	Thursday	SKYLINE-PARADISE HILLS	Collector
\$2222 \$2222	SS-016244	LEDGEWOOD PL	RIDGECREST DR	LEDGEWOOD LN	4	1290-G5	Thursday	SKYLINE-PARADISE HILLS	Collector
\$2222 \$2222	SS-016451 SS-016454	LINCOLN AV LINCOLN AV	FLORIDA ST ALABAMA ST	ALABAMA ST MISSISSIPPI ST	3	1269-C5 1269-C5	Thursday	GREATER NORTH PARK GREATER NORTH PARK	Collector Collector
S2222 S2222 S2222	SS-016454 SS-016455	LINCOLN AV	ALABAMA ST MISSISSIPPI ST	LOUISIANA ST	3	1269-D5	Thursday Thursday	GREATER NORTH PARK	Collector
\$2222 \$2222			LOUISIANA ST	TEXAS ST	3	1269-D5	Thursday	GREATER NORTH PARK	Collector
\$2222 \$2222 \$2222 \$2222 \$2222 \$2222 \$2222 \$2222	SS-016456	LINCOLN AV							
S2222	SS-016456 SS-016457	LINCOLN AV	TEXAS ST	ARIZONA ST	3	1269-D5	Thursday	GREATER NORTH PARK	Collector
S2222 S2222	SS-016456 SS-016457 SS-016458	LINCOLN AV LINCOLN AV	TEXAS ST ARIZONA ST	HAMILTON ST	3 3 4	1269-D5 1269-D5 1290-F3	Thursday	GREATER NORTH PARK	Collector
S2222	SS-016456 SS-016457	LINCOLN AV	TEXAS ST		3	1269-D5	1 1		

Work Order									Functional
Number	Segment ID	Street Name	Cross Street 1	Cross Street 2	CD	TB Map Page	Trash Day	Community	Classification
\$2222 \$2222	SS-016578 SS-016579	LISBON ST LISBON ST	PORTER ST 71ST ST	PONS ST PORTER ST	4	1290-F3 1290-F3	Thursday Thursday	SKYLINE-PARADISE HILLS SKYLINE-PARADISE HILLS	Collector Collector
\$2222 \$2222	SS-016579	LISBON ST	PIDGEON ST	71ST ST	4	1290-F3 1290-F3	Thursday	SKYLINE-PARADISE HILLS	Collector
S2222	SS-016581	LISBON ST	FLICKER ST	PIDGEON ST	4	1290-F3	Thursday	SKYLINE-PARADISE HILLS	Collector
\$2222 \$2222	SS-016582 SS-016583	LISBON ST LISBON ST	CHESTER ST 69TH ST	FLICKER ST CHESTER ST	4	1290-F3 1290-E3	Thursday Thursday	SKYLINE-PARADISE HILLS SKYLINE-PARADISE HILLS	Collector Collector
\$2222 \$2222	SS-010585	MADDEN AV	DONAX AV	BARBOUR DR	8	1330-C7	Thursday	OTAY MESA-NESTOR	Local
\$2222	SS-017087	MADDEN AV	BARBOUR DR	MADDEN CT	8	1330-C7	Thursday	OTAY MESA-NESTOR	Local
S2222	SS-017088	MADDEN AV	MADDEN CT	CAULFIELD DR	8	1330-C7	Thursday	OTAY MESA-NESTOR	Local
S2222 S2222	SS-017089 SS-017090	MADDEN AV MADDEN AV	CAULFIELD DR FLAX DR	FLAX DR CORONADO (SB) AV	8	1350-C1 1350-C1	Thursday Thursday	OTAY MESA-NESTOR OTAY MESA-NESTOR	Local
\$2222	SS-017092	MADDEN CT	BEGIN	MADDEN AV	8	1330-C7	Thursday	OTAY MESA-NESTOR	Local
S2222	SS-017829	MC BURNEY CT	DESTY ST	END	8	1330-C7	Thursday	OTAY MESA-NESTOR	Residential
S2222 S2222	SS-018023 SS-018127	MELROSE PL MERIVALE AV	BEGIN EAST MTN VIEW DR	ROSWELL ST 39TH ST	4	1290-B3 1269-G3	Friday Friday	ENCANTO NORMAL HEIGHTS	Residential Residential
\$2222	SS-020421	OLD OAK DR	GRIBBLE ST	BRONTE PL	4	1290-G4	Thursday	SKYLINE-PARADISE HILLS	Residential
S2222	SS-020545	OMEGA DR	ALTA VIEW DR	BROADRICK WY	4	1310-F1	Thursday	SKYLINE-PARADISE HILLS	Residential
\$2222 \$2222	SS-020546 SS-020547	OMEGA DR OMEGA DR	BROADRICK WY REDBARK WY	REDBARK WY ARISTOTLE DR	4	1310-F1 1310-F1	Thursday Thursday	SKYLINE-PARADISE HILLS SKYLINE-PARADISE HILLS	Residential Residential
52222	SS-020548	OMEGA DR	ARISTOTLE DR	SULA WY	4	1310-F1	Thursday	SKYLINE-PARADISE HILLS	Residential
S2222	SS-020549	OMEGA DR	SULA WY	PARTHENON DR	4	1310-F1	Thursday	SKYLINE-PARADISE HILLS	Residential
S2222 S2222	SS-020550 SS-020551	OMEGA DR OMEGA DR	PARTHENON DR SYLVY WY	SYLVY WY PARKSIDE AV	4	1310-F1 1310-F1	Thursday Thursday	SKYLINE-PARADISE HILLS SKYLINE-PARADISE HILLS	Residential Residential
\$2222 \$2222	SS-020331	PACIFIC BEACH DR	HONEYCUTT ST	MORRELL ST	2	1248-B6	Monday	PACIFIC BEACH	Residential
S2222	SS-020870	PACIFIC BEACH DR	LAMONT ST	HONEYCUTT ST	2	1248-B6	Monday	PACIFIC BEACH	Residential
S2222	SS-021330	PARROT ST	CACTUSRIDGE ST	ROWAN ST	9	1289-G2	Thursday	CITY HEIGHTS	Local
\$2222 \$2222	SS-021331 SS-021336	PARROT ST PARTHENON DR	CACTUSVIEW DR OMEGA DR	CACTUSRIDGE ST END	9 4	1289-G2 1310-F1	Thursday Thursday	CITY HEIGHTS SKYLINE-PARADISE HILLS	Local Residential
S2222	SS-021755	PICCARD AV	PALM (SB) AV	COLEMAN AV	8	1330-F7	Thursday	OTAY MESA-NESTOR	Local
S2222	SS-021756	PICCARD AV	COLEMAN AV	RENE DR GLADING DR	8	1330-F7	Thursday	OTAY MESA-NESTOR	Prime
\$2222 \$2222	SS-021757 SS-021758	PICCARD AV PICCARD AV	RENE DR GLADING DR	GLADING DR COLDWELL LN	8	1330-F7 1330-F7	Thursday Thursday	OTAY MESA-NESTOR OTAY MESA-NESTOR	Prime Prime
S2222	SS-021759	PICCARD AV	COLDWELL LN	BLACKWOOD DR	8	1330-F7	Thursday	OTAY MESA-NESTOR	Prime
\$2222	SS-021760	PICCARD AV	BLACKWOOD DR	AREY DR	8	1330-F7	Thursday	OTAY MESA-NESTOR	Prime
\$2222 \$2222	SS-022135 SS-022136	POLK AV POLK AV	33RD ST WABASH AV	WABASH AV 34TH ST	9 9	1269-F5 1269-F5	Friday Friday	CITY HEIGHTS CITY HEIGHTS	Residential Residential
S2222	SS-022130	POLK AV	WILSON AV	36TH ST	9	1269-F5	Friday	CITY HEIGHTS	Residential
\$2222	SS-022139	POLK AV	36TH ST	CHEROKEE AV	9	1269-G5	Friday	CITY HEIGHTS	Residential
S2222 S2222	SS-022140 SS-022141	POLK AV POLK AV	CHEROKEE AV 37TH ST	37TH ST 38TH ST	9 9	1269-G5 1269-G5	Friday Friday	CITY HEIGHTS CITY HEIGHTS	Residential Residential
\$2222 \$2222	SS-022141 SS-022142	POLK AV POLK AV	38TH ST	39TH ST	9	1269-G5	Friday	CITY HEIGHTS	Residential
S2222	SS-022143	POLK AV	39TH ST	40TH ST	9	1269-G5	Friday	CITY HEIGHTS	Residential
S2222	SS-022219	PONS ST	JAMACHA RD	LISBON ST	4	1290-F3	Thursday	SKYLINE-PARADISE HILLS	Residential
\$2222 \$2222	SS-022254 SS-022651	PORTER ST RALPH WY	JAMACHA RD COLEMAN AV	LISBON ST RENE DR	4	1290-F3 1330-F7	Thursday Thursday	SKYLINE-PARADISE HILLS OTAY MESA-NESTOR	Residential Residential
S2222	SS-022652	RALPH WY	RENE DR	GLADING DR	8	1330-F7	Thursday	OTAY MESA-NESTOR	Residential
S2222	SS-022746	RANSOM ST	DARWIN WY	MARGE WY	8	1350-G1	Thursday	OTAY MESA-NESTOR	Residential
S2222 S2222	SS-023033 SS-023168	RENE DR RIDGECREST DR	PICCARD AV LEDGEWOOD PL	RALPH WY BROOKHAVEN RD	8	1330-F7 1290-G5	Thursday Thursday	OTAY MESA-NESTOR SKYLINE-PARADISE HILLS	Residential Residential
S2222	SS-023235	RINCON ST	EWING ST	TIPTON ST	9	1270-D2	Friday	COLLEGE AREA	Residential
S2222	SS-023236	RINCON ST	EWING ST	EWING ST	9	1270-D2	Monday	COLLEGE AREA	Residential
S2222 S2222	SS-023272 SS-023491	RITVA PL ROOSEVELT AV	ALSACIA ST LAMONT ST	END CROWN POINT DR	4	1290-F7 1248-B7	Thursday Monday	SKYLINE-PARADISE HILLS PACIFIC BEACH	Residential Residential
S2222	SS-023492	ROOSEVELT AV	SEQUOIA ST	LAMONT ST	2	1248-B7	Monday	PACIFIC BEACH	Residential
S2222	SS-023493	ROOSEVELT AV	KENDALL ST	SEQUOIA ST	2	1248-B7	Monday	PACIFIC BEACH	Local
\$2222 \$2222	SS-023494 SS-023495	ROOSEVELT AV ROOSEVELT AV	SHASTA ST JEWELL ST	KENDALL ST SHASTA ST	2	1248-A7 1248-A7	Monday Monday	PACIFIC BEACH PACIFIC BEACH	Local
\$2222	SS-023520	ROSEBUD LN	DUNWOOD WY	WOODRIDGE WY	4	1290-G5	Thursday	SKYLINE-PARADISE HILLS	Residential
S2222	SS-024253	SANTA CHRISTINA CT	BEEJAY DR	END	8	1330-B7	Thursday	OTAY MESA-NESTOR	Residential
\$2222 \$2222	SS-024729 SS-024730	SELMA PL SELMA PL	CRESTON DR BEGIN	ROSWELL ST CRESTON DR	4	1290-B3 1290-B3	Friday Friday	ENCANTO ENCANTO	Residential
\$2222	SS-025078	SKYLINE DR	GREENLAWN DR	BOWIE ST	4	1290-H4	Thursday	SKYLINE-PARADISE HILLS	Collector
S2222	SS-025079	SKYLINE DR	S SYCHAR RD	LAUSANNE DR	4	1290-F4	Thursday	SKYLINE-PARADISE HILLS	Major
\$2222 \$2222	SS-025082 SS-025085	SKYLINE DR SKYLINE DR	LAUSANNE DR MEADOWBROOK DR	S SIENA ST GREENLAWN DR	4	1290-G4 1290-H4	Thursday Thursday	SKYLINE-PARADISE HILLS SKYLINE-PARADISE HILLS	Major Major
\$2222 \$2222	SS-025085	SKYLINE DR	S SIENA ST	DEEROCK PL	4	1290-G4	Thursday	SKYLINE-PARADISE HILLS	Major
\$2222	SS-025088	SKYLINE DR	DEEROCK PL	MEADOWBROOK DR	4	1290-G4	Thursday	SKYLINE-PARADISE HILLS	Major
\$2222 \$2222	SS-025284 SS-025285	SOUTH VISTA AV SOUTH VISTA AV	AVERIL RD BLACKSHAW LN	VISTA (SB) LN AVERIL RD	8	1350-E3 1350-F3	Thursday Thursday	SAN YSIDRO SAN YSIDRO	Prime Residential
\$2222 \$2222	SS-025285	SULA WY	OMEGA DR	END	4	1350-F5 1310-F1	Thursday	SKYLINE-PARADISE HILLS	Residential
S2222	SS-026061	SYLVY WY	OMEGA DR	5110					Residentia
S2222				END	4	1310-F1	Thursday	SKYLINE-PARADISE HILLS	Residential
\$2222	SS-026282 SS-026283	TEQUILA WY	DAIRY MART RD	BOCA DEL TULE	8	1350-E2	Thursday	SAN YSIDRO	Residential Residential
\$2222 \$2222	SS-026282 SS-026283 SS-026284								Residential
S2222 S2222	SS-026283 SS-026284 SS-026454	TEQUILA WY TEQUILA WY TEQUILA WY THORNTON PL	DAIRY MART RD BOCA DEL TULE ISLA DEL CAMPANERO KRENNING ST	BOCA DEL TULE ISLA DEL CAMPANERO VIA ENCANTADORAS END	8 8 8 4	1350-E2 1350-E2 1350-E2 1350-E2 1270-B7	Thursday Thursday Thursday Friday	SAN YSIDRO SAN YSIDRO SAN YSIDRO EASTERN AREA	Residential Residential Residential Residential Residential
\$2222 \$2222 \$2222	SS-026283 SS-026284 SS-026454 SS-026523	TEQUILA WY TEQUILA WY TEQUILA WY THORNTON PL TIMOTHY DR	DAIRY MART RD BOCA DEL TULE ISLA DEL CAMPANERO KRENNING ST FIEGER ST	BOCA DEL TULE ISLA DEL CAMPANERO VIA ENCANTADORAS END 55TH ST	8 8 4 4	1350-E2 1350-E2 1350-E2 1270-B7 1290-B1	Thursday Thursday Thursday Friday Friday	SAN YSIDRO SAN YSIDRO SAN YSIDRO EASTERN AREA EASTERN AREA	Residential Residential Residential Residential Residential Residential
S2222 S2222	SS-026283 SS-026284 SS-026454	TEQUILA WY TEQUILA WY TEQUILA WY THORNTON PL	DAIRY MART RD BOCA DEL TULE ISLA DEL CAMPANERO KRENNING ST	BOCA DEL TULE ISLA DEL CAMPANERO VIA ENCANTADORAS END	8 8 8 4	1350-E2 1350-E2 1350-E2 1350-E2 1270-B7	Thursday Thursday Thursday Friday	SAN YSIDRO SAN YSIDRO SAN YSIDRO EASTERN AREA	Residential Residential Residential Residential Residential
S2222 S2222 S2222 S2222 S2222 S2222 S2222 S2222	SS-026283 SS-026284 SS-026454 SS-026523 SS-026525 SS-026526 SS-026535	TEQUILA WY TEQUILA WY THORNTON PL TIMOTHY DR TIMOTHY DR TIMOTHY DR TIMOTHY DR TIPTON ST	DAIRY MART RD BOCA DEL TULE ISLA DEL CAMPANERO KRENNING ST FIEGER ST FIEGER ST 63RD ST	BOCA DEL TULE ISLA DEL CAMPANERO VIA ENCANTADORAS END SSTH ST FIEGER ST PIROTTE DR RINCON ST	8 8 4 4 4 4 9	1350-E2 1350-E2 1350-E2 1270-B7 1290-B1 1290-B1 1290-B1 1290-B1 1270-D2	Thursday Thursday Thursday Friday Friday Friday Friday Friday	SAN YSIDRO SAN YSIDRO SAN YSIDRO EASTERN AREA EASTERN AREA EASTERN AREA EASTERN AREA COLLEGE AREA	Residential Residential Residential Residential Residential Residential Residential Residential Residential
\$2222 \$2222 \$2222 \$2222 \$2222 \$2222 \$2222 \$2222 \$2222 \$2222	SS-026283 SS-026284 SS-026454 SS-026523 SS-026525 SS-026526 SS-026535 SS-026536	TEQUILA WY TEQUILA WY TEQUILA WY THORNTON PL TIMOTHY DR TIMOTHY DR TIMOTHY DR TIPTON ST TIPTON ST	DAIRY MART RD BOCA DEL TULE ISLA DEL CAMPANERO KRENNING ST FIEGER ST PIROTTE DR FIEGER ST 63RD ST EWING ST	BOCA DEL TULE ISLA DEL CAMPANERO VIA ENCANTADORAS END SSTH ST FIEGER ST PIROTTE DR RINCCON ST 63RD ST	8 8 4 4 4 4 9 9	1350-E2 1350-E2 1350-E2 1270-B7 1290-B1 1290-B1 1290-B1 1290-B1 1270-D2 1270-D2	Thursday Thursday Thursday Friday Friday Friday Friday Friday Friday	SAN YSIDRO SAN YSIDRO SAN YSIDRO EASTERN AREA EASTERN AREA EASTERN AREA COLLEGE AREA COLLEGE AREA	Residential Residential Residential Residential Residential Residential Residential Residential Residential Residential
S2222 S2222 S2222 S2222 S2222 S2222 S2222 S2222	SS-026283 SS-026284 SS-026454 SS-026523 SS-026525 SS-026526 SS-026535	TEQUILA WY TEQUILA WY THORNTON PL TIMOTHY DR TIMOTHY DR TIMOTHY DR TIMOTHY DR TIPTON ST	DAIRY MART RD BOCA DEL TULE ISLA DEL CAMPANERO KRENNING ST FIEGER ST FIEGER ST 63RD ST	BOCA DEL TULE ISLA DEL CAMPANERO VIA ENCANTADORAS END SSTH ST FIEGER ST PIROTTE DR RINCON ST	8 8 4 4 4 4 9	1350-E2 1350-E2 1350-E2 1270-B7 1290-B1 1290-B1 1290-B1 1290-B1 1270-D2	Thursday Thursday Thursday Friday Friday Friday Friday Friday	SAN YSIDRO SAN YSIDRO SAN YSIDRO EASTERN AREA EASTERN AREA EASTERN AREA EASTERN AREA COLLEGE AREA	Residential Residential Residential Residential Residential Residential Residential Residential Residential
\$2222 \$2222 \$2222 \$2222 \$2222 \$2222 \$2222 \$2222 \$2222 \$2222 \$2222 \$2222 \$2222	SS-026283 SS-026284 SS-026454 SS-026523 SS-026525 SS-026525 SS-026525 SS-026525 SS-026525 SS-026525 SS-026526 SS-027719 SS-027720 SS-027725	TEQUILA WY TEQUILA WY TEQUILA WY THORNTON PL TIMOTHY DR TIMOTHY DR TIPTON ST TIPTON ST TIPTON ST VIA DEL TANIDO VIA ENCANTADORAS	DARY MART RD BOCA DEL TULE ISLA DEL CAMPANERO KRENNING ST PIROTTE DR FIEGER ST G3RD ST EWING ST BEGIN CTE LORO BOCA DEL TULE	BOCA DEL TULE ISLA DEL CAMPANERO VIA ENCANTADORAS END S5TH ST FIEGER ST PIROTTE DR RINCON ST G 3RD ST CTE LORO VISTA (SB) LIN TEQUILA WY	8 8 4 4 4 4 9 9 9 8 8 8 8	1350-E2 1350-E2 1350-E2 1270-B7 1290-B1 1290-B1 1290-B1 1270-D2 1270-D2 1350-E3 1350-E3 1350-E2	Thursday Thursday Thursday Friday Friday Friday Friday Friday Friday Thursday Thursday Thursday	SAN YSIDRO SAN YSIDRO SAN YSIDRO EASTERN AREA EASTERN AREA EASTERN AREA COLLEGE AREA COLLEGE AREA COLLEGE AREA SAN YSIDRO SAN YSIDRO SAN YSIDRO	Residential Residential Residential Residential Residential Residential Residential Residential Residential Residential Residential Residential Residential Residential
S2222	\$\$-026283 \$\$-026284 \$\$-026454 \$\$-026523 \$\$-026523 \$\$-026525 \$\$-026535 \$\$-026535 \$\$-026535 \$\$-027719 \$\$-027720 \$\$-027735 \$\$-027736	TEQUILA WY TEQUILA WY TEQUILA WY THORNTON PL TIMOTHY DR TIMOTHY DR TIMOTHY DR TIPTON ST VIA DEL TANIDO VIA DEL TANIDO VIA DEL TANIDO VIA ENCANTADORAS	DAIRY MART RD BOCA DEL TULE ISLA DEL CAMPAIRRO KRENNING ST FIEGER ST PIROTTE DR FIEGER ST 63RD ST EWING ST BEGIN CTE LORO BOCA DEL TULE TEQUILA WY	BOCA DEL TULE ISLA DEL CAMPANERO VIA ENCANTADORAS END S5TH ST FIEGER ST PIROTTE DR RINCON ST G3RD ST CTE LORO VISTA (SB) LN TEQUILA WY VISTA (SB) LN	8 8 4 4 4 9 9 9 8 8 8 8 8 8	1350-E2 1350-E2 1350-E2 1270-B7 1290-B1 1290-B1 1290-B1 1270-D2 1270-D2 1350-E3 1350-E3 1350-E2 1350-E3	Thursday Thursday Thursday Friday Friday Friday Friday Friday Thursday Thursday Thursday Thursday	SAN YSIDRO SAN YSIDRO SAN YSIDRO EASTERN AREA EASTERN AREA EASTERN AREA COLLEGE AREA COLLEGE AREA COLLEGE AREA SAN YSIDRO SAN YSIDRO SAN YSIDRO SAN YSIDRO	Residential Residential Residential Residential Residential Residential Residential Residential Residential Residential Residential Residential Residential Residential Residential
\$2222 \$2222 \$2222 \$2222 \$2222 \$2222 \$2222 \$2222 \$2222 \$2222 \$2222 \$2222 \$2222	SS-026283 SS-026284 SS-026454 SS-026523 SS-026525 SS-026525 SS-026525 SS-026525 SS-026525 SS-026525 SS-026526 SS-027719 SS-027720 SS-027725	TEQUILA WY TEQUILA WY TEQUILA WY THORNTON PL TIMOTHY DR TIMOTHY DR TIPTON ST TIPTON ST TIPTON ST VIA DEL TANIDO VIA ENCANTADORAS	DARY MART RD BOCA DEL TULE ISLA DEL CAMPANERO KRENNING ST PIROTTE DR FIEGER ST G3RD ST EWING ST BEGIN CTE LORO BOCA DEL TULE	BOCA DEL TULE ISLA DEL CAMPANERO VIA ENCANTADORAS END S5TH ST FIEGER ST PIROTTE DR RINCON ST G 3RD ST CTE LORO VISTA (SB) LIN TEQUILA WY	8 8 4 4 4 4 9 9 9 8 8 8 8	1350-E2 1350-E2 1350-E2 1270-B7 1290-B1 1290-B1 1290-B1 1270-D2 1270-D2 1350-E3 1350-E3 1350-E2	Thursday Thursday Thursday Friday Friday Friday Friday Friday Friday Thursday Thursday Thursday	SAN YSIDRO SAN YSIDRO SAN YSIDRO EASTERN AREA EASTERN AREA EASTERN AREA COLLEGE AREA COLLEGE AREA COLLEGE AREA SAN YSIDRO SAN YSIDRO SAN YSIDRO	Residential Residential Residential Residential Residential Residential Residential Residential Residential Residential Residential Residential Residential Residential Residential Residential Residential
\$2222 \$2222	\$\$-026283 \$\$-026284 \$\$-026454 \$\$-026523 \$\$-026526 \$\$-026526 \$\$-026526 \$\$-026526 \$\$-026536 \$\$-027719 \$\$-027719 \$\$-027735 \$\$-027736	TEQUILA WY TEQUILA WY TEQUILA WY THORNTON PL TIMOTHY DR TIMOTHY DR TIMOTHY DR TIPTON ST VIA DEL TANIDO VIA DEL TANIDO VIA DEL TANIDO VIA ENCANTADORAS VIA ENCANTADORAS	DARY MART RD BOCA DEL TULE ISLA DEL CAMPANERO KRENNING ST FIEGER ST PIROTTE DR FIEGER ST 63RD ST EWING ST BEGIN CTE LORO BOCA DEL TULE TEQUILA WY VISTA (SB) LN	BOCA DEL TULE ISLA DEL CAMPANERO VIA ENCANTADORAS END SSTH ST PIEGER ST PIEGER ST PIROTTE DR RINCON ST G3RD ST CTE LORO VISTA (SB) IN TEQUILA WY VISTA (SB) IN END	8 8 4 4 4 9 9 8 8 8 8 8 8 8 8 2 2	1350-E2 1350-E2 1350-E2 1270-B7 1290-B1 1290-B1 1270-D2 1270-D2 1350-E3 1350-E3 1350-E3	Thursday Thursday Thursday Friday Friday Friday Friday Friday Thursday Thursday Thursday Thursday	SAN YSIDRO SAN YSIDRO SAN YSIDRO EASTERN AREA EASTERN AREA EASTERN AREA COLLEGE AREA COLLEGE AREA SAN YSIDRO SAN YSIDRO SAN YSIDRO SAN YSIDRO SAN YSIDRO	Residential Residential Residential Residential Residential Residential Residential Residential Residential Residential Residential Residential Residential Residential Residential
\$2222 \$2222	\$\$-026283 \$\$-026284 \$\$-0265454 \$\$-026525 \$\$-026525 \$\$-026526 \$\$-026526 \$\$-026526 \$\$-026536 \$\$-027739 \$\$-027736 \$\$-027736 \$\$-027736 \$\$-027736 \$\$-027776	TEQUILA WY TEQUILA WY TEQUILA WY THORNTON PL TIMOTHY DR TIMOTHY DR TIMOTHY DR TIPTON ST TIPTON ST TIPTON ST VIA DEL TANIDO VIA ENCANTADORAS VIA ENCANTADORAS VIA ENCANTADORAS VIA LAS CUMBRES	DARY MART RD BOCA DEL TULE ISLA DEL CAMPANERO KRENNING ST FIEGER ST FIEGER ST FIEGER ST GROD ST EWING ST BEGIN CTE LORO BOCA DEL TULE TEQUILA WY VISTA (SB) LN CIRRUS ST FRIARS RD LINDA VISTA RD	BOCA DEL TULE ISLA DEL CAMPANERO VIA ENCANTADORAS END SSTH ST FIEGER ST PIROTTE DR RINCON ST G3RD ST CTE LORO VISTA (SB) LN TEQUILA WY VISTA (SB) LN END CAM COSTANERO CIRRUS ST END	8 8 4 4 4 9 9 8 8 8 8 8 8 8 8 8 2 2 2 2	1350-E2 1350-E2 1350-E2 1270-B7 1290-B1 1290-B1 1290-B1 1270-D2 1270-D2 1350-E3 1350-E3 1350-E3 1350-E3 1350-E3 1350-E3 1350-E3 1268-H3 1268-H2	Thursday Thursday Friday Friday Friday Friday Friday Friday Thursday Thursday Thursday Thursday Thursday Thursday Wednesday Wednesday	SAN YSIDRO SAN YSIDRO SAN YSIDRO EASTERN AREA EASTERN AREA EASTERN AREA EASTERN AREA COLLEGE AREA COLLEGE AREA SAN YSIDRO SAN YSIDRO SAN YSIDRO SAN YSIDRO SAN YSIDRO LINDA VISTA LINDA VISTA	Residential Residential
\$2222 \$2222	\$5-026283 \$5-026284 \$5-0268454 \$5-0268454 \$5-026525 \$5-026525 \$5-026526 \$5-026536 \$5-027735 \$5-027735 \$5-027735 \$5-027735 \$5-027735 \$5-027775 \$5-027775	TEQUILA WY TEQUILA WY TEQUILA WY THORNTON PL TIMOTHY DR TIMOTHY DR TIMOTHY DR TIMOTHY DR TIPTON ST TIPTON ST VIA DEL TANIDO VIA ENCANTADORAS VIA ENCANTADORAS VIA ENCANTADORAS VIA ENCANTADORAS VIA LAS CUMBRES VIA LAS CUMBRES	DARY MART RD BOCA DEL TULE ISLA DEL CAMPANERO KRENNING ST PIROTTE DR FIEGER ST G3RD ST EWING ST BEGIN CTE LORO BOCA DEL TULE TEQUILA WY VISTA (SB) LIN CIRRUS ST FRIARS RD LINDA VISTA RD CAM COSTANERO	BOCA DEL TULE ISLA DEL CAMPANERO VIA ENCANTADORAS END SSTH ST FIEGER ST PIROTTE DR RINCON ST G BRD ST CTE LORO VISTA (SB) LN TEQUILA WY VISTA (SB) LN END CAM COSTANERO CIRRUS ST END LINDA VISTA RD	8 8 4 4 4 9 9 8 8 8 8 8 8 8 2 2 2 2 2	1350-E2 1350-E2 1350-E2 1270-B7 1290-B1 1290-B1 1290-B1 1270-D2 1270-D2 1350-E3 1350-E3 1350-E3 1350-E3 1350-E3 1350-E3 1268-H3 1268-H3 1268-H2	Thursday Thursday Friday Friday Friday Friday Friday Friday Thursday Thursday Thursday Thursday Wednesday Wednesday Wednesday	SAN YSIDRO SAN YSIDRO SAN YSIDRO EASTERN AREA EASTERN AREA EASTERN AREA EASTERN AREA COLLEGE AREA COLLEGE AREA COLLEGE AREA SAN YSIDRO SAN YSIDRO SAN YSIDRO SAN YSIDRO SAN YSIDRO SAN YSIDRO LINDA VISTA LINDA VISTA LINDA VISTA	Residential Residential Residential Residential Residential Residential Residential Residential Residential Residential Residential Residential Residential Residential Residential Major Major
\$2222 \$2222	\$\$-026283 \$\$-026284 \$\$-0265454 \$\$-026525 \$\$-026525 \$\$-026526 \$\$-026526 \$\$-026526 \$\$-026536 \$\$-027739 \$\$-027736 \$\$-027736 \$\$-027736 \$\$-027736 \$\$-027776	TEQUILA WY TEQUILA WY TEQUILA WY THORNTON PL TIMOTHY DR TIMOTHY DR TIMOTHY DR TIPTON ST TIPTON ST TIPTON ST VIA DEL TANIDO VIA ENCANTADORAS VIA ENCANTADORAS VIA ENCANTADORAS VIA LAS CUMBRES	DARY MART RD BOCA DEL TULE ISLA DEL CAMPANERO KRENNING ST FIEGER ST FIEGER ST FIEGER ST GROD ST EWING ST BEGIN CTE LORO BOCA DEL TULE TEQUILA WY VISTA (SB) LN CIRRUS ST FRIARS RD LINDA VISTA RD	BOCA DEL TULE ISLA DEL CAMPANERO VIA ENCANTADORAS END SSTH ST FIEGER ST PIROTTE DR RINCON ST G3RD ST CTE LORO VISTA (SB) LN TEQUILA WY VISTA (SB) LN END CAM COSTANERO CIRRUS ST END	8 8 4 4 4 9 9 8 8 8 8 8 8 8 8 8 2 2 2 2	1350-E2 1350-E2 1350-E2 1270-B7 1290-B1 1290-B1 1290-B1 1270-D2 1270-D2 1350-E3 1350-E3 1350-E3 1350-E3 1350-E3 1350-E3 1350-E3 1268-H3 1268-H2	Thursday Thursday Friday Friday Friday Friday Friday Friday Thursday Thursday Thursday Thursday Thursday Thursday Wednesday Wednesday	SAN YSIDRO SAN YSIDRO SAN YSIDRO EASTERN AREA EASTERN AREA EASTERN AREA EASTERN AREA COLLEGE AREA COLLEGE AREA SAN YSIDRO SAN YSIDRO SAN YSIDRO SAN YSIDRO SAN YSIDRO LINDA VISTA LINDA VISTA	Residential Residential
\$2222 \$2222	\$5-026283 \$5-026284 \$5-026454 \$5-026454 \$5-026525 \$5-026525 \$5-026526 \$5-026536 \$5-027730 \$5-027736 \$5-027735 \$5-027736 \$5-027775 \$5-027775 \$5-027776 \$5-027777 \$5-0277778	TEQUILA WY TEQUILA WY TEQUILA WY THORNTON PL TIMOTHY DR TIMOTHY DR TIMOTHY DR TIMOTHY DR TIPTON ST TIPTON ST VIA DEL TANIDO VIA DEL TANIDO VIA ENCANTADORAS VIA ENCANTADORAS VIA ENCANTADORAS VIA LAS CUMBRES VIA LAS CUMBRES VIA LAS CUMBRES VIA LAS CUMBRES VIA TONGA VISTA (SB) LN VISTA (SB) LN	DARY MART RD BOCA DEL TULE ISLA DEL CAMPANERO KRENNING ST PIEGER ST PIEGER ST FIEGER ST G3RD ST EWING ST BEGIN CTE LORO BOCA DEL TULE TEQUILA WY VISTA (SB) LN CIRRUS ST FIRIARS RD LINDA VISTA RD CAMCOSTANERO PICADOR BL VIA DEL TANIDO VIA LAS TONADAS	BOCA DEL TULE ISLA DEL CAMPANERO VIA ENCANTADORAS END SSTH ST FIEGER ST PIROTTE DR RINCON ST G 3RD ST CTE LORO VISTA (SB) LN TEQUILA WY VISTA (SB) LN TEQUILA WY VISTA (SB) LN CAM COSTANERO CIRRUS ST END LINDA VISTA RD CALEB CT CTE AMALIA PEACEFUL CT	8 8 4 4 4 4 9 9 9 9 9 8 8 8 8 8 8 8 8 2 2 2 2 2 2 2	1350-E2 1350-E2 1350-E2 1270-B7 1290-B1 1290-B1 1290-B1 1290-B1 1270-D2 1270-D2 1350-E3 1350-E3 1350-E3 1350-E3 1268-H2 1268-H2 1268-H2 1268-H2 1268-H2 1350-E3 1350-E3	Thursday Thursday Thursday Friday Friday Friday Friday Triday Thursday Thursday Thursday Thursday Wednesday Wednesday Wednesday Wednesday Thursday Thursday Thursday Thursday	SAN YSIDRO SAN YSIDRO SAN YSIDRO EASTERN AREA EASTERN AREA EASTERN AREA EASTERN AREA COLLEGE AREA COLLEGE AREA COLLEGE AREA SAN YSIDRO SAN YSIDRO SAN YSIDRO SAN YSIDRO SAN YSIDRO LINDA VISTA LINDA VISTA LINDA VISTA LINDA VISTA COTAY MESA-NESTOR SAN YSIDRO SAN YSIDRO SAN YSIDRO SAN YSIDRO SAN YSIDRO SAN YSIDRO SAN YSIDRO	Residential Residential Residential Residential Residential Residential Residential Residential Residential Residential Residential Residential Residential Residential Residential Major Prime Major Local Prime
S2222	\$\$-026283 \$\$-026284 \$\$-026624 \$\$-026525 \$\$-026525 \$\$-026525 \$\$-026526 \$\$-026526 \$\$-026526 \$\$-027739 \$\$-027736 \$\$-027778 \$\$-027778 \$\$-027778 \$\$-027778 \$\$-027776 \$\$-027778 \$\$-027776 \$\$-022776 \$\$-022708 \$\$-0220842\$\$\$-028044\$\$\$-028044\$\$\$-028044\$\$\$-028044\$\$\$-028044\$\$\$-028046\$\$\$-028044\$\$\$-028046\$\$\$-028044\$\$\$-028046\$\$\$-028044\$\$\$-028046\$\$-028046\$\$-02806\$\$-028046\$\$-02806\$\$-02806\$\$-02806\$\$-02806\$\$-02806\$\$-02806\$\$-02806\$\$-02806	TEQUILA WY TEQUILA WY TEQUILA WY THORNTON PL TIMOTHY DR TIMOTHY DR TIMOTHY DR TIPTON ST TIPTON ST VIA DEL TANIDO VIA ELCANIDO ST VIA DEL TANIDO VIA ENCANTADORAS VIA LAS CUMBRES VIA LAS CUMBRES	DARY MART RD BOCA DEL TULE ISLA DEL CAMPANERO KRENNING ST FIEGER ST PIROTTE DR FIEGER ST 63RD ST EWING ST BEGIN CTE LORO BOCA DEL TULE TEQUILA WY VISTA (SB) IN CIRULS ST FIRIARS RD LINDA VISTA RD CAM COSTANERO PICADOR BL VIA LAS TONADAS BRIDGEVIEW DR	BOCA DEL TULE ISLA DEL CAMPANERO VIA ENCANTADORAS END SSTH ST PIEGER ST PIROTTE DR RINCON ST G3RD ST CTE LORO VISTA (SB) IN TEQUILA WY VISTA (SB) IN TEQUILA WY VISTA (SB) LIN END CAM COSTANERO CIRRUS ST END LINDA VISTA RD CALEB CT CCTE AMALIA PEACEFUL CT CACTUSRIDGE ST	8 8 4 4 4 9 9 9 9 9 8 8 8 8 8 8 8 2 2 2 2 2 2 2 8 8 8 8	1350-E2 1350-E2 1350-E2 1270-B7 1290-B1 1290-B1 1290-B1 1270-D2 1270-D2 1350-E3 1350-E3 1350-E3 1350-E3 1268-H3 1268-H2 1350-E3 1268-H2 1350-E3 1350-E3 1268-H2 1350-E3 1268-B3 1289-B3 128	Thursday Thursday Thursday Friday Friday Friday Friday Friday Thursday Thursday Thursday Thursday Thursday Wednesday Wednesday Wednesday Wednesday Thursday Thursday Thursday Thursday	SAN YSIDRO SAN YSIDRO SAN YSIDRO EASTERN AREA EASTERN AREA EASTERN AREA COLLEGE AREA COLLEGE AREA COLLEGE AREA COLLEGE AREA SAN YSIDRO SAN YSIDRO SAN YSIDRO SAN YSIDRO SAN YSIDRO LINDA VISTA LINDA VISTA LINDA VISTA LINDA VISTA SAN YSIDRO SAN YSIDRO	Residential Residential Residential Residential Residential Residential Residential Residential Residential Residential Residential Residential Residential Residential Residential Residential Residential Residential Costor Major Drime Local Prime
\$2222 \$2222	\$5-026283 \$5-026284 \$5-026454 \$5-026454 \$5-026525 \$5-026525 \$5-026526 \$5-026536 \$5-027730 \$5-027736 \$5-027735 \$5-027736 \$5-027775 \$5-027775 \$5-027776 \$5-027777 \$5-0277778	TEQUILA WY TEQUILA WY TEQUILA WY THORNTON PL TIMOTHY DR TIMOTHY DR TIMOTHY DR TIMOTHY DR TIPTON ST TIPTON ST VIA DEL TANIDO VIA DEL TANIDO VIA ENCANTADORAS VIA ENCANTADORAS VIA ENCANTADORAS VIA LAS CUMBRES VIA LAS CUMBRES VIA LAS CUMBRES VIA LAS CUMBRES VIA TONGA VISTA (SB) LN VISTA (SB) LN	DARY MART RD BOCA DEL TULE ISLA DEL CAMPANERO KRENNING ST PIEGER ST PIEGER ST FIEGER ST G3RD ST EWING ST BEGIN CTE LORO BOCA DEL TULE TEQUILA WY VISTA (SB) LN CIRRUS ST FIRIARS RD LINDA VISTA RD CAMCOSTANERO PICADOR BL VIA DEL TANIDO VIA LAS TONADAS	BOCA DEL TULE ISLA DEL CAMPANERO VIA ENCANTADORAS END SSTH ST FIEGER ST PIROTTE DR RINCON ST G 3RD ST CTE LORO VISTA (SB) LN TEQUILA WY VISTA (SB) LN TEQUILA WY VISTA (SB) LN CAM COSTANERO CIRRUS ST END LINDA VISTA RD CALEB CT CTE AMALIA PEACEFUL CT	8 8 4 4 4 4 9 9 9 9 9 8 8 8 8 8 8 8 8 2 2 2 2 2 2 2	1350-E2 1350-E2 1350-E2 1270-B7 1290-B1 1290-B1 1290-B1 1290-B1 1270-D2 1270-D2 1350-E3 1350-E3 1350-E3 1350-E3 1268-H2 1268-H2 1268-H2 1268-H2 1268-H2 1350-E3 1350-E3	Thursday Thursday Thursday Friday Friday Friday Friday Triday Thursday Thursday Thursday Thursday Wednesday Wednesday Wednesday Wednesday Thursday Thursday Thursday Thursday	SAN YSIDRO SAN YSIDRO SAN YSIDRO EASTERN AREA EASTERN AREA EASTERN AREA EASTERN AREA COLLEGE AREA COLLEGE AREA COLLEGE AREA SAN YSIDRO SAN YSIDRO SAN YSIDRO SAN YSIDRO SAN YSIDRO LINDA VISTA LINDA VISTA LINDA VISTA LINDA VISTA COTAY MESA-NESTOR SAN YSIDRO SAN YSIDRO SAN YSIDRO SAN YSIDRO SAN YSIDRO SAN YSIDRO SAN YSIDRO	Residential Residential Residential Residential Residential Residential Residential Residential Residential Residential Residential Residential Residential Residential Residential Major Prime Major Local Prime
S2222 S2222 </td <td>\$5-026283 \$5-026284 \$5-0268454 \$5-0266454 \$5-026525 \$5-026525 \$5-026526 \$5-026536 \$5-027730 \$5-027730 \$5-027735 \$5-027735 \$5-027735 \$5-027735 \$5-027775 \$5-027775 \$5-027778 \$5-027778 \$5-027778 \$5-027778 \$5-027778</td> <td>TEQUILA WY TEQUILA WY TEQUILA WY THORNTON PL TIMOTHY DR TIMOTHY DR TIMOTHY DR TIPTON ST TIPTON ST TIPTON ST VIA DEL TANIDO VIA ENCANTADORAS VIA ENCANTADORAS VIA ENCANTADORAS VIA ENCANTADORAS VIA LAS CUMBRES VIA COMBRES VIA COM</td> <td>DARY MART RD BOCA DEL TULE ISLA DEL CAMPANERO KRENNING ST PIEGER ST PIEGER ST G BRD ST E EVING ST BEGIN CTE LORO BOCA DEL TULE TEQUILA WY VISTA (SB) LN CIRRUS ST FRIARS RD LINDA VISTA RD CAM COSTANERO PICADOR BL VIA DEL TANIDO VIA LAS TONADAS BRIDGEVIEW DR</td> <td>BOCA DEL TULE ISLA DEL CAMPANERO VIA ENCANTADORAS END S5TH ST FIEGER ST PIROTTE DR RINCON ST 63RD ST CTE LORO VISTA (SB) LN TEQUILA WY VISTA (SB) LN TEQUILA WY VISTA (SB) LN END CAM COSTANERO CIRRUS ST END LINDA VISTA RD CALEB CT CTE AMALIA PEACEFUL CT CACUSRIDGE ST LOUISIANA ST</td> <td>8 8 4 4 4 9 9 9 8 8 8 8 8 8 8 8 8 8 2 2 2 2 2 2 2</td> <td>1350-E2 1350-E2 1350-E2 1270-B7 1290-B1 1290-B1 1290-B1 1270-D2 1270-D2 1350-E3 1350-E3 1350-E3 1350-E3 1268-G3 1268-H2 1350-E3 1350-E3 1350-E3 1350-E3 1350-E3 1350-E3 1350-E3 1350-E3 1350-E3 1350-E3 1350-E3 1350-E3 1350-E3 1350-E3 1269-D5 1269-D5 1269-D5</td> <td>Thursday Thursday Thursday Friday Friday Friday Friday Friday Thursday Thursday Thursday Thursday Wednesday Wednesday Wednesday Wednesday Thursday Thursday Thursday Thursday Thursday</td> <td>SAN YSIDRO SAN YSIDRO SAN YSIDRO EASTERN AREA EASTERN AREA EASTERN AREA EASTERN AREA COLLEGE AREA COLLEGE AREA COLLEGE AREA COLLEGE AREA SAN YSIDRO SAN YSIDRO SAN YSIDRO SAN YSIDRO LINDA VISTA LINDA VISTA LINDA VISTA LINDA VISTA COTAY MESA-NESTOR SAN YSIDRO SAN YSIDRO CITY HEIGHTS GREATER NORTH PARK</td> <td>Residential Residential Residential Residential Residential Residential Residential Residential Residential Residential Residential Residential Residential Residential Residential Residential Major Major Prime Major Local Prime Prime Prime</td>	\$5-026283 \$5-026284 \$5-0268454 \$5-0266454 \$5-026525 \$5-026525 \$5-026526 \$5-026536 \$5-027730 \$5-027730 \$5-027735 \$5-027735 \$5-027735 \$5-027735 \$5-027775 \$5-027775 \$5-027778 \$5-027778 \$5-027778 \$5-027778 \$5-027778	TEQUILA WY TEQUILA WY TEQUILA WY THORNTON PL TIMOTHY DR TIMOTHY DR TIMOTHY DR TIPTON ST TIPTON ST TIPTON ST VIA DEL TANIDO VIA ENCANTADORAS VIA ENCANTADORAS VIA ENCANTADORAS VIA ENCANTADORAS VIA LAS CUMBRES VIA COMBRES VIA COM	DARY MART RD BOCA DEL TULE ISLA DEL CAMPANERO KRENNING ST PIEGER ST PIEGER ST G BRD ST E EVING ST BEGIN CTE LORO BOCA DEL TULE TEQUILA WY VISTA (SB) LN CIRRUS ST FRIARS RD LINDA VISTA RD CAM COSTANERO PICADOR BL VIA DEL TANIDO VIA LAS TONADAS BRIDGEVIEW DR	BOCA DEL TULE ISLA DEL CAMPANERO VIA ENCANTADORAS END S5TH ST FIEGER ST PIROTTE DR RINCON ST 63RD ST CTE LORO VISTA (SB) LN TEQUILA WY VISTA (SB) LN TEQUILA WY VISTA (SB) LN END CAM COSTANERO CIRRUS ST END LINDA VISTA RD CALEB CT CTE AMALIA PEACEFUL CT CACUSRIDGE ST LOUISIANA ST	8 8 4 4 4 9 9 9 8 8 8 8 8 8 8 8 8 8 2 2 2 2 2 2 2	1350-E2 1350-E2 1350-E2 1270-B7 1290-B1 1290-B1 1290-B1 1270-D2 1270-D2 1350-E3 1350-E3 1350-E3 1350-E3 1268-G3 1268-H2 1350-E3 1350-E3 1350-E3 1350-E3 1350-E3 1350-E3 1350-E3 1350-E3 1350-E3 1350-E3 1350-E3 1350-E3 1350-E3 1350-E3 1269-D5 1269-D5 1269-D5	Thursday Thursday Thursday Friday Friday Friday Friday Friday Thursday Thursday Thursday Thursday Wednesday Wednesday Wednesday Wednesday Thursday Thursday Thursday Thursday Thursday	SAN YSIDRO SAN YSIDRO SAN YSIDRO EASTERN AREA EASTERN AREA EASTERN AREA EASTERN AREA COLLEGE AREA COLLEGE AREA COLLEGE AREA COLLEGE AREA SAN YSIDRO SAN YSIDRO SAN YSIDRO SAN YSIDRO LINDA VISTA LINDA VISTA LINDA VISTA LINDA VISTA COTAY MESA-NESTOR SAN YSIDRO SAN YSIDRO CITY HEIGHTS GREATER NORTH PARK	Residential Residential Residential Residential Residential Residential Residential Residential Residential Residential Residential Residential Residential Residential Residential Residential Major Major Prime Major Local Prime Prime Prime
S2222 S2222 </td <td>\$5-026283 \$5-026284 \$5-026845 \$5-0268454 \$5-026525 \$5-026525 \$5-026526 \$5-026536 \$5-027735 \$5-027735 \$5-027735 \$5-027735 \$5-027735 \$5-027735 \$5-027775 \$5-027775 \$5-027778 \$5-028042 \$5-028042 \$5-028042 \$5-028042 \$5-028728 \$5-028748</td> <td>TEQUILA WY TEQUILA WY TEQUILA WY THORNTON PL TIMOTHY DR TIMOTHY DR TIPTON ST TIPTON ST TIPTON ST TIPTON ST VIA DEL TANIDO VIA ENCANTADORAS VIA LAS CUMBRES VIA LAS CUMBRES VIA LAS CUMBRES VIA LAS CUMBRES VIA TONGA VISTA (SB) LN VISTA (SB) LN WIGHTMAN ST WIGHTMAN ST</td> <td>DARY MART RD BOCA DEL TULE ISLA DEL CAMPANERO KRENNING ST PIEGER ST PIEGER ST BEGIN CTE LORO BOCA DEL TULE TEQUILA WY VISTA (SB) LN CIRRUS ST FRIARS RD LINDA VISTA RD CAM COSTANERO PICADOR BL VIA DEL TANIDO VIA LAS TONADAS BRIDGEVIEW DR MISSISIPI ST LOUISIANA ST</td> <td>BOCA DEL TULE ISLA DEL CAMPANERO VIA ENCANTADORAS END S5TH ST FIEGER ST PIROTTE DR RINCON ST G SRD ST CTE LORO VISTA (SB) LIN TEQUILA WY VISTA (SB) LIN TEQUILA WY VISTA (SB) LIN TEQUILA WY VISTA (SB) LIN TEQUILA WY VISTA (SB) LIN CAM COSTANERO CIRRUS ST END LINDA VISTA RD CALEB CT CTE AMALIA PEACEFUL CT CACTUSRIDGE ST LOUISIANA ST TEXAS ST ARIZONA ST ARIZONA ST</td> <td>8 8 4 4 4 9 9 8 8 8 8 8 8 8 8 8 2 2 2 2 2 2 2 2 8 8 8 8 8 9 3 3 3 3 3 3</td> <td>1350-E2 1350-E2 1350-E2 1270-B7 1290-B1 1290-B1 1290-B1 1270-D2 1270-D2 1350-E3 1350-E3 1350-E3 1350-E3 1350-E3 1268-H3 1268-H3 1268-H3 1268-H2 1330-F7 1330-F3 1350-E3 1350-E3 1269-D5 1269-D5 1269-D5 1269-D5</td> <td>Thursday Thursday Friday Friday Friday Friday Friday Thursday Thursday Thursday Thursday Wednesday Wednesday Wednesday Wednesday Wednesday Thursday Thursday Thursday Thursday Thursday Thursday Thursday Thursday Thursday</td> <td>SAN YSIDRO SAN YSIDRO SAN YSIDRO EASTERN AREA EASTERN AREA EASTERN AREA EASTERN AREA COLLEGE AREA COLLEGE AREA COLLEGE AREA COLLEGE AREA SAN YSIDRO SAN YSIDRO SAN YSIDRO SAN YSIDRO SAN YSIDRO LINDA VISTA LINDA VISTA LINDA VISTA LINDA VISTA OTAY MESA-NESTOR SAN YSIDRO SAN SYIDRO SAN SYIDRO SAN SYIDRO SAN SYIDRO SAN SYIDRO SAN SYIDRO SAN SYIDRO SAN SYIDRO SAN SYIDRO CITY HEIGHTS GREATER NORTH PARK GREATER NORTH PARK</td> <td>Residential Residential Residential Residential Residential Residential Residential Residential Residential Residential Residential Residential Residential Residential Residential Residential Major Major Local Prime Prime Prime Local Residential Residential Residential Residential Residential Residential Residential Residential Residential Residential Residential Residential Residential Residential</td>	\$5-026283 \$5-026284 \$5-026845 \$5-0268454 \$5-026525 \$5-026525 \$5-026526 \$5-026536 \$5-027735 \$5-027735 \$5-027735 \$5-027735 \$5-027735 \$5-027735 \$5-027775 \$5-027775 \$5-027778 \$5-028042 \$5-028042 \$5-028042 \$5-028042 \$5-028728 \$5-028748	TEQUILA WY TEQUILA WY TEQUILA WY THORNTON PL TIMOTHY DR TIMOTHY DR TIPTON ST TIPTON ST TIPTON ST TIPTON ST VIA DEL TANIDO VIA ENCANTADORAS VIA LAS CUMBRES VIA LAS CUMBRES VIA LAS CUMBRES VIA LAS CUMBRES VIA TONGA VISTA (SB) LN VISTA (SB) LN WIGHTMAN ST WIGHTMAN ST	DARY MART RD BOCA DEL TULE ISLA DEL CAMPANERO KRENNING ST PIEGER ST PIEGER ST BEGIN CTE LORO BOCA DEL TULE TEQUILA WY VISTA (SB) LN CIRRUS ST FRIARS RD LINDA VISTA RD CAM COSTANERO PICADOR BL VIA DEL TANIDO VIA LAS TONADAS BRIDGEVIEW DR MISSISIPI ST LOUISIANA ST	BOCA DEL TULE ISLA DEL CAMPANERO VIA ENCANTADORAS END S5TH ST FIEGER ST PIROTTE DR RINCON ST G SRD ST CTE LORO VISTA (SB) LIN TEQUILA WY VISTA (SB) LIN TEQUILA WY VISTA (SB) LIN TEQUILA WY VISTA (SB) LIN TEQUILA WY VISTA (SB) LIN CAM COSTANERO CIRRUS ST END LINDA VISTA RD CALEB CT CTE AMALIA PEACEFUL CT CACTUSRIDGE ST LOUISIANA ST TEXAS ST ARIZONA ST ARIZONA ST	8 8 4 4 4 9 9 8 8 8 8 8 8 8 8 8 2 2 2 2 2 2 2 2 8 8 8 8 8 9 3 3 3 3 3 3	1350-E2 1350-E2 1350-E2 1270-B7 1290-B1 1290-B1 1290-B1 1270-D2 1270-D2 1350-E3 1350-E3 1350-E3 1350-E3 1350-E3 1268-H3 1268-H3 1268-H3 1268-H2 1330-F7 1330-F3 1350-E3 1350-E3 1269-D5 1269-D5 1269-D5 1269-D5	Thursday Thursday Friday Friday Friday Friday Friday Thursday Thursday Thursday Thursday Wednesday Wednesday Wednesday Wednesday Wednesday Thursday Thursday Thursday Thursday Thursday Thursday Thursday Thursday Thursday	SAN YSIDRO SAN YSIDRO SAN YSIDRO EASTERN AREA EASTERN AREA EASTERN AREA EASTERN AREA COLLEGE AREA COLLEGE AREA COLLEGE AREA COLLEGE AREA SAN YSIDRO SAN YSIDRO SAN YSIDRO SAN YSIDRO SAN YSIDRO LINDA VISTA LINDA VISTA LINDA VISTA LINDA VISTA OTAY MESA-NESTOR SAN YSIDRO SAN SYIDRO SAN SYIDRO SAN SYIDRO SAN SYIDRO SAN SYIDRO SAN SYIDRO SAN SYIDRO SAN SYIDRO SAN SYIDRO CITY HEIGHTS GREATER NORTH PARK GREATER NORTH PARK	Residential Residential Residential Residential Residential Residential Residential Residential Residential Residential Residential Residential Residential Residential Residential Residential Major Major Local Prime Prime Prime Local Residential Residential Residential Residential Residential Residential Residential Residential Residential Residential Residential Residential Residential Residential
S2222 S2222 </td <td>\$5-026283 \$5-026284 \$5-026454 \$5-026525 \$5-026525 \$5-026526 \$5-026526 \$5-026526 \$5-027720 \$5-027735 \$5-027735 \$5-027735 \$5-027735 \$5-027735 \$5-027775 \$5-027776 \$5-027776 \$5-027776 \$5-027777 \$5-027776 \$5-027777 \$5-027776 \$5-027776 \$5-027776 \$5-027776 \$5-027776 \$5-027776 \$5-027776 \$5-027776 \$5-027776 \$5-027776 \$5-027776 \$5-028749 \$5-028748 \$5-028748</td> <td>TEQUILA WY TEQUILA WY TEQUILA WY THORNTON PL TIMOTHY DR TIMOTHY DR TIMOTHY DR TIPTON ST TIPTON ST VIA DEL TANIDO VIA DEL TANIDO VIA DEL TANIDO VIA ENCANTADORAS VIA LAS CUMBRES VIA TANAS T WIGHTMAN ST</td> <td>DARY MART RD BOCA DEL TULE ISLA DEL CAMPANERO KRENNING ST FIEGER ST PIROTTE DR FIEGER ST EWING ST BEGIN CTE LORO BOCA DEL TULE TEQUILA WY VISTA (58) LN CIRRUS ST FIRIARS RD LINDA VISTA RD CAM COSTANERO PICADOR BL VIA DEL TANIDO VIA LAS TONADAS BRIDGEVIEW DR MISSISSIPPI ST LOUISINAN ST TEXAS ST ARIZONA ST ARIZONA ST ARIZONA ST</td> <td>BOCA DEL TULE ISLA DEL CAMPANERO VIA ENCANTADORAS END SSTH ST PREGER ST PROTTE DR RINCON ST GSRD ST CTE LORO VISTA (SB) LN TEQUILA WY VISTA (SB) LN TEQUILA WY VISTA (SB) LN END CAM COSTANERO CIRRUS ST END LINDA VISTA RD CALEB CT CTE AMALIA PEACEPLU CT CACTUSRIDGE ST LOUISIANA ST ARIZONAS ST ARIZONAS ST ARIZONAS ST ARIZONAS ST ARIZONAS T</td> <td>8 8 4 4 4 9 9 8 8 8 8 8 8 8 8 2 2 2 2 2 2 2 2 2 2</td> <td>1350-E2 1350-E2 1350-E2 1270-B7 1290-B1 1290-B1 1290-B1 1270-D2 1370-D2 1350-E3 1350-E3 1350-E3 1350-E3 1350-E3 1350-E3 1350-E3 1350-E3 1350-E3 1350-E3 1350-E3 1350-E3 1268-H2 1330-E7 1350-E3 1269-D5 126</td> <td>Thursday Thursday Thursday Friday Friday Friday Friday Thirsday Thursday Thursday Thursday Thursday Wednesday Wednesday Wednesday Wednesday Wednesday Thursday Thursday Thursday Thursday Thursday Thursday Thursday Thursday Thursday Thursday Thursday Thursday</td> <td>SAN YSIDRO SAN YSIDRO SAN YSIDRO EASTERN AREA EASTERN AREA EASTERN AREA COLLEGE AREA COLLEGE AREA COLLEGE AREA SAN YSIDRO SAN YSIDRO SAN YSIDRO SAN YSIDRO SAN YSIDRO SAN YSIDRO SAN YSIDRO CAN YSIDRO SAN YSIDRO CAN YSIDRO CITY HEIGHTS GREATER NORTH PARK GREATER NORTH PARK GREATER NORTH PARK</td> <td>Residential Residential</td>	\$5-026283 \$5-026284 \$5-026454 \$5-026525 \$5-026525 \$5-026526 \$5-026526 \$5-026526 \$5-027720 \$5-027735 \$5-027735 \$5-027735 \$5-027735 \$5-027735 \$5-027775 \$5-027776 \$5-027776 \$5-027776 \$5-027777 \$5-027776 \$5-027777 \$5-027776 \$5-027776 \$5-027776 \$5-027776 \$5-027776 \$5-027776 \$5-027776 \$5-027776 \$5-027776 \$5-027776 \$5-027776 \$5-028749 \$5-028748 \$5-028748	TEQUILA WY TEQUILA WY TEQUILA WY THORNTON PL TIMOTHY DR TIMOTHY DR TIMOTHY DR TIPTON ST TIPTON ST VIA DEL TANIDO VIA DEL TANIDO VIA DEL TANIDO VIA ENCANTADORAS VIA LAS CUMBRES VIA TANAS T WIGHTMAN ST	DARY MART RD BOCA DEL TULE ISLA DEL CAMPANERO KRENNING ST FIEGER ST PIROTTE DR FIEGER ST EWING ST BEGIN CTE LORO BOCA DEL TULE TEQUILA WY VISTA (58) LN CIRRUS ST FIRIARS RD LINDA VISTA RD CAM COSTANERO PICADOR BL VIA DEL TANIDO VIA LAS TONADAS BRIDGEVIEW DR MISSISSIPPI ST LOUISINAN ST TEXAS ST ARIZONA ST ARIZONA ST ARIZONA ST	BOCA DEL TULE ISLA DEL CAMPANERO VIA ENCANTADORAS END SSTH ST PREGER ST PROTTE DR RINCON ST GSRD ST CTE LORO VISTA (SB) LN TEQUILA WY VISTA (SB) LN TEQUILA WY VISTA (SB) LN END CAM COSTANERO CIRRUS ST END LINDA VISTA RD CALEB CT CTE AMALIA PEACEPLU CT CACTUSRIDGE ST LOUISIANA ST ARIZONAS ST ARIZONAS ST ARIZONAS ST ARIZONAS ST ARIZONAS T	8 8 4 4 4 9 9 8 8 8 8 8 8 8 8 2 2 2 2 2 2 2 2 2 2	1350-E2 1350-E2 1350-E2 1270-B7 1290-B1 1290-B1 1290-B1 1270-D2 1370-D2 1350-E3 1350-E3 1350-E3 1350-E3 1350-E3 1350-E3 1350-E3 1350-E3 1350-E3 1350-E3 1350-E3 1350-E3 1268-H2 1330-E7 1350-E3 1269-D5 126	Thursday Thursday Thursday Friday Friday Friday Friday Thirsday Thursday Thursday Thursday Thursday Wednesday Wednesday Wednesday Wednesday Wednesday Thursday Thursday Thursday Thursday Thursday Thursday Thursday Thursday Thursday Thursday Thursday Thursday	SAN YSIDRO SAN YSIDRO SAN YSIDRO EASTERN AREA EASTERN AREA EASTERN AREA COLLEGE AREA COLLEGE AREA COLLEGE AREA SAN YSIDRO SAN YSIDRO SAN YSIDRO SAN YSIDRO SAN YSIDRO SAN YSIDRO SAN YSIDRO CAN YSIDRO SAN YSIDRO CAN YSIDRO CITY HEIGHTS GREATER NORTH PARK GREATER NORTH PARK GREATER NORTH PARK	Residential Residential
S2222 S2222 </td <td>\$5-026283 \$5-026284 \$5-026845 \$5-0268454 \$5-026525 \$5-026525 \$5-026526 \$5-026536 \$5-027735 \$5-027735 \$5-027735 \$5-027735 \$5-027735 \$5-027735 \$5-027775 \$5-027775 \$5-027778 \$5-028042 \$5-028042 \$5-028042 \$5-028042 \$5-028728 \$5-028748</td> <td>TEQUILA WY TEQUILA WY TEQUILA WY THORNTON PL TIMOTHY DR TIMOTHY DR TIPTON ST TIPTON ST TIPTON ST TIPTON ST VIA DEL TANIDO VIA ENCANTADORAS VIA LAS CUMBRES VIA LAS CUMBRES VIA LAS CUMBRES VIA LAS CUMBRES VIA TONGA VISTA (SB) LN VISTA (SB) LN WIGHTMAN ST WIGHTMAN ST</td> <td>DARY MART RD BOCA DEL TULE ISLA DEL CAMPANERO KRENNING ST PIEGER ST PIEGER ST BEGIN CTE LORO BOCA DEL TULE TEQUILA WY VISTA (SB) LN CIRRUS ST FRIARS RD LINDA VISTA RD CAM COSTANERO PICADOR BL VIA DEL TANIDO VIA LAS TONADAS BRIDGEVIEW DR MISSISIPI ST LOUISIANA ST</td> <td>BOCA DEL TULE ISLA DEL CAMPANERO VIA ENCANTADORAS END S5TH ST FIEGER ST PIROTTE DR RINCON ST G SRD ST CTE LORO VISTA (SB) LIN TEQUILA WY VISTA (SB) LIN TEQUILA WY VISTA (SB) LIN TEQUILA WY VISTA (SB) LIN TEQUILA WY VISTA (SB) LIN CAM COSTANERO CIRRUS ST END LINDA VISTA RD CALEB CT CTE AMALIA PEACEFUL CT CACTUSRIDGE ST LOUISIANA ST TEXAS ST ARIZONA ST ARIZONA ST</td> <td>8 8 4 4 4 9 9 8 8 8 8 8 8 8 8 8 2 2 2 2 2 2 2 2 8 8 8 8 8 9 3 3 3 3 3 3</td> <td>1350-E2 1350-E2 1350-E2 1270-B7 1290-B1 1290-B1 1290-B1 1270-D2 1270-D2 1350-E3 1350-E3 1350-E3 1350-E3 1350-E3 1268-H3 1268-H3 1268-H3 1268-H2 1330-F7 1330-F3 1350-E3 1350-E3 1269-D5 1269-D5 1269-D5 1269-D5</td> <td>Thursday Thursday Friday Friday Friday Friday Friday Thursday Thursday Thursday Thursday Wednesday Wednesday Wednesday Wednesday Wednesday Thursday Thursday Thursday Thursday Thursday Thursday Thursday Thursday Thursday</td> <td>SAN YSIDRO SAN YSIDRO SAN YSIDRO EASTERN AREA EASTERN AREA EASTERN AREA EASTERN AREA COLLEGE AREA COLLEGE AREA COLLEGE AREA COLLEGE AREA SAN YSIDRO SAN YSIDRO SAN YSIDRO SAN YSIDRO SAN YSIDRO LINDA VISTA LINDA VISTA LINDA VISTA LINDA VISTA OTAY MESA-NESTOR SAN YSIDRO SAN SYIDRO SAN SYIDRO SAN SYIDRO SAN SYIDRO SAN SYIDRO SAN SYIDRO SAN SYIDRO SAN SYIDRO SAN SYIDRO CITY HEIGHTS GREATER NORTH PARK GREATER NORTH PARK</td> <td>Residential Residential Residential Residential Residential Residential Residential Residential Residential Residential Residential Residential Residential Residential Residential Residential Major Major Local Prime Prime Prime Local Residential Residential Residential Residential Residential Residential Residential Residential Residential Residential Residential Residential Residential Residential</td>	\$5-026283 \$5-026284 \$5-026845 \$5-0268454 \$5-026525 \$5-026525 \$5-026526 \$5-026536 \$5-027735 \$5-027735 \$5-027735 \$5-027735 \$5-027735 \$5-027735 \$5-027775 \$5-027775 \$5-027778 \$5-028042 \$5-028042 \$5-028042 \$5-028042 \$5-028728 \$5-028748	TEQUILA WY TEQUILA WY TEQUILA WY THORNTON PL TIMOTHY DR TIMOTHY DR TIPTON ST TIPTON ST TIPTON ST TIPTON ST VIA DEL TANIDO VIA ENCANTADORAS VIA LAS CUMBRES VIA LAS CUMBRES VIA LAS CUMBRES VIA LAS CUMBRES VIA TONGA VISTA (SB) LN VISTA (SB) LN WIGHTMAN ST WIGHTMAN ST	DARY MART RD BOCA DEL TULE ISLA DEL CAMPANERO KRENNING ST PIEGER ST PIEGER ST BEGIN CTE LORO BOCA DEL TULE TEQUILA WY VISTA (SB) LN CIRRUS ST FRIARS RD LINDA VISTA RD CAM COSTANERO PICADOR BL VIA DEL TANIDO VIA LAS TONADAS BRIDGEVIEW DR MISSISIPI ST LOUISIANA ST	BOCA DEL TULE ISLA DEL CAMPANERO VIA ENCANTADORAS END S5TH ST FIEGER ST PIROTTE DR RINCON ST G SRD ST CTE LORO VISTA (SB) LIN TEQUILA WY VISTA (SB) LIN TEQUILA WY VISTA (SB) LIN TEQUILA WY VISTA (SB) LIN TEQUILA WY VISTA (SB) LIN CAM COSTANERO CIRRUS ST END LINDA VISTA RD CALEB CT CTE AMALIA PEACEFUL CT CACTUSRIDGE ST LOUISIANA ST TEXAS ST ARIZONA ST ARIZONA ST	8 8 4 4 4 9 9 8 8 8 8 8 8 8 8 8 2 2 2 2 2 2 2 2 8 8 8 8 8 9 3 3 3 3 3 3	1350-E2 1350-E2 1350-E2 1270-B7 1290-B1 1290-B1 1290-B1 1270-D2 1270-D2 1350-E3 1350-E3 1350-E3 1350-E3 1350-E3 1268-H3 1268-H3 1268-H3 1268-H2 1330-F7 1330-F3 1350-E3 1350-E3 1269-D5 1269-D5 1269-D5 1269-D5	Thursday Thursday Friday Friday Friday Friday Friday Thursday Thursday Thursday Thursday Wednesday Wednesday Wednesday Wednesday Wednesday Thursday Thursday Thursday Thursday Thursday Thursday Thursday Thursday Thursday	SAN YSIDRO SAN YSIDRO SAN YSIDRO EASTERN AREA EASTERN AREA EASTERN AREA EASTERN AREA COLLEGE AREA COLLEGE AREA COLLEGE AREA COLLEGE AREA SAN YSIDRO SAN YSIDRO SAN YSIDRO SAN YSIDRO SAN YSIDRO LINDA VISTA LINDA VISTA LINDA VISTA LINDA VISTA OTAY MESA-NESTOR SAN YSIDRO SAN SYIDRO SAN SYIDRO SAN SYIDRO SAN SYIDRO SAN SYIDRO SAN SYIDRO SAN SYIDRO SAN SYIDRO SAN SYIDRO CITY HEIGHTS GREATER NORTH PARK GREATER NORTH PARK	Residential Residential Residential Residential Residential Residential Residential Residential Residential Residential Residential Residential Residential Residential Residential Residential Major Major Local Prime Prime Prime Local Residential Residential Residential Residential Residential Residential Residential Residential Residential Residential Residential Residential Residential Residential
S2222 S2222 </td <td>\$5-026283 \$5-026284 \$5-026544 \$5-026545 \$5-026525 \$5-026525 \$5-026526 \$5-026526 \$5-027730 \$5-027736 \$5-027736 \$5-027736 \$5-027736 \$5-027775 \$5-027775 \$5-027775 \$5-027775 \$5-027775 \$5-027776 \$5-027776 \$5-027776 \$5-027776 \$5-027776 \$5-027776 \$5-027776 \$5-027776 \$5-027776 \$5-027776 \$5-027776 \$5-027776 \$5-027776 \$5-027776 \$5-027776 \$5-027776 \$5-027776 \$5-027776 \$5-028778 \$5-0287879 \$5-028748 \$5-028748 \$5-028759</td> <td>TEQUILA WY TEQUILA WY TEQUILA WY THORNTON PL TIMOTHY DR TIMOTHY DR TIMOTHY DR TIPTON ST TIPTON ST TIPTON ST VIA DEL TANIDO VIA DEL TANIDO VIA DEL TANIDO VIA DEL TANIDO VIA ENCANTADORAS VIA LAS CUMBRES VIA DIAS AND VIA VIA VIA VIA VIA VIA VIA VIA VIA VIA</td> <td>DARY MART RD BOCA DEL TULE ISLA DEL CAMPANERO KRENNING ST FIEGER ST FIEGER ST BEGIN CTE LORO BOCA DEL TULE BEGIN CTE LORO BOCA DEL TULE TEQUILA WY VISTA (SB) IN CIRULS ST FIRIARS RD LINDA VISTA RD LINDA VISTA RD CAM COSTANERO VIA LAS TONADAS BRIDGEVIEW DR MISSISSIPPI ST LOUISINANA ST TEXAS ST ARIZONA ST ARIZONA ST ARIZONA ST ARIZONA ST ARIZONA ST</td> <td>BOCA DEL TULE ISLA DEL CAMPANERO VIA ENCANTADORAS END SSTH ST PIEGER ST PIROTTE DR RINCON ST G3RD ST CTE LORO VISTA (SB) IN TEQUILA WY VISTA (SB) IN TEXAS END CARES CT CTE AMALIA PEACEFUL CT CACTUSRIDGE ST LOUISIANA ST ARIZONA ST ARIZONA</td> <td>8 8 4 4 4 9 9 9 8 8 8 8 8 8 8 8 8 8 8 8</td> <td>1350-E2 1350-E2 1350-E2 1270-B7 1290-B1 1290-B1 1290-B1 1270-D2 1270-D2 1350-E3 1350-E3 1350-E3 1350-E3 1350-E3 1268-H2 1268-H2 1350-E3 1268-H2 1350-E3 1268-H2 1350-E3 1268-D5 1269-D5 126</td> <td>Thursday Thursday Thursday Friday Friday Friday Friday Friday Thursday Thursday Thursday Thursday Thursday Wednesday Wednesday Wednesday Wednesday Wednesday Wednesday Thursday Thursday Thursday Thursday Thursday Thursday Thursday Thursday Thursday Thursday Thursday Thursday Thursday Thursday Thursday Thursday Thursday</td> <td>SAN YSIDRO SAN YSIDRO SAN YSIDRO EASTERN AREA EASTERN AREA EASTERN AREA COLLEGE AREA COLLEGE AREA COLLEGE AREA COLLEGE AREA SAN YSIDRO SAN YSIDRO SAN YSIDRO SAN YSIDRO SAN YSIDRO SAN YSIDRO LINDA VISTA LINDA VISTA LINDA VISTA LINDA VISTA COTAY MESA-NESTOR SAN YSIDRO CITY HEIGHTS GREATER NORTH PARK GREATER NORTH PARK GREATER NORTH PARK GREATER NORTH PARK GREATER NORTH PARK GREATER NORTH PARK</td> <td>Residential Residential</td>	\$5-026283 \$5-026284 \$5-026544 \$5-026545 \$5-026525 \$5-026525 \$5-026526 \$5-026526 \$5-027730 \$5-027736 \$5-027736 \$5-027736 \$5-027736 \$5-027775 \$5-027775 \$5-027775 \$5-027775 \$5-027775 \$5-027776 \$5-027776 \$5-027776 \$5-027776 \$5-027776 \$5-027776 \$5-027776 \$5-027776 \$5-027776 \$5-027776 \$5-027776 \$5-027776 \$5-027776 \$5-027776 \$5-027776 \$5-027776 \$5-027776 \$5-027776 \$5-028778 \$5-0287879 \$5-028748 \$5-028748 \$5-028759	TEQUILA WY TEQUILA WY TEQUILA WY THORNTON PL TIMOTHY DR TIMOTHY DR TIMOTHY DR TIPTON ST TIPTON ST TIPTON ST VIA DEL TANIDO VIA DEL TANIDO VIA DEL TANIDO VIA DEL TANIDO VIA ENCANTADORAS VIA LAS CUMBRES VIA DIAS AND VIA	DARY MART RD BOCA DEL TULE ISLA DEL CAMPANERO KRENNING ST FIEGER ST FIEGER ST BEGIN CTE LORO BOCA DEL TULE BEGIN CTE LORO BOCA DEL TULE TEQUILA WY VISTA (SB) IN CIRULS ST FIRIARS RD LINDA VISTA RD LINDA VISTA RD CAM COSTANERO VIA LAS TONADAS BRIDGEVIEW DR MISSISSIPPI ST LOUISINANA ST TEXAS ST ARIZONA ST ARIZONA ST ARIZONA ST ARIZONA ST ARIZONA ST	BOCA DEL TULE ISLA DEL CAMPANERO VIA ENCANTADORAS END SSTH ST PIEGER ST PIROTTE DR RINCON ST G3RD ST CTE LORO VISTA (SB) IN TEQUILA WY VISTA (SB) IN TEXAS END CARES CT CTE AMALIA PEACEFUL CT CACTUSRIDGE ST LOUISIANA ST ARIZONA	8 8 4 4 4 9 9 9 8 8 8 8 8 8 8 8 8 8 8 8	1350-E2 1350-E2 1350-E2 1270-B7 1290-B1 1290-B1 1290-B1 1270-D2 1270-D2 1350-E3 1350-E3 1350-E3 1350-E3 1350-E3 1268-H2 1268-H2 1350-E3 1268-H2 1350-E3 1268-H2 1350-E3 1268-D5 1269-D5 126	Thursday Thursday Thursday Friday Friday Friday Friday Friday Thursday Thursday Thursday Thursday Thursday Wednesday Wednesday Wednesday Wednesday Wednesday Wednesday Thursday Thursday Thursday Thursday Thursday Thursday Thursday Thursday Thursday Thursday Thursday Thursday Thursday Thursday Thursday Thursday Thursday	SAN YSIDRO SAN YSIDRO SAN YSIDRO EASTERN AREA EASTERN AREA EASTERN AREA COLLEGE AREA COLLEGE AREA COLLEGE AREA COLLEGE AREA SAN YSIDRO SAN YSIDRO SAN YSIDRO SAN YSIDRO SAN YSIDRO SAN YSIDRO LINDA VISTA LINDA VISTA LINDA VISTA LINDA VISTA COTAY MESA-NESTOR SAN YSIDRO CITY HEIGHTS GREATER NORTH PARK GREATER NORTH PARK GREATER NORTH PARK GREATER NORTH PARK GREATER NORTH PARK GREATER NORTH PARK	Residential Residential
S2222 S2222 </td <td>\$5-026283 \$5-026284 \$5-02684 \$5-026454 \$5-026525 \$5-026525 \$5-026526 \$5-026526 \$5-026536 \$5-027735 \$5-028748 \$5-028752 \$</td> <td>TEQUILA WY TEQUILA WY TEQUILA WY THORNTON PL TIMOTHY DR TIMOTHY DR TIMOTHY DR TIPTON ST TIPTON ST TIPTON ST TIPTON ST VIA DEL TANIDO VIA ENCANTADORAS VIA ENCANTADORAS</td> <td>DARY MART RD BOCA DEL TULE ISLA DEL CAMPANERO KRENNING ST PIEGER ST PIEGER ST G3RD ST EWING ST BEGIN CTE LORO BOCA DEL TULE TEQUILA WY VISTA (SB) LN CIRRUS ST FRIARS RD LINDA VISTA RD CAM COSTANERO PICADOR BL VIA DEL TANIDO VIA LAS TONADAS BRIDGEVIEW DR MISSISSPI ST LOUISIANA ST ARIXOLD AV VILLA TR PERSHING AV</td> <td>BOCA DEL TULE ISLA DEL CAMPANERO VIA ENCANTADORAS END S5TH ST FIEGER ST PIROTTE DR RINCON ST G 3RD ST CTE LORO VISTA (SB) LIN TEQUILA WY VISTA (SB) LIN TEQUILA WY VISTA (SB) LIN TEQUILA WY VISTA (SB) LIN CAM COSTANERO CIRRUS ST END LINDA VISTA RD CALEB CT CTE AMALIA PEACEFUL CT CACLUSINGE ST LOUISIANA ST TEXAS ST ARIZONA ST ARIZONA ST ARIOLD AV VILLA TR PERSHING AV 28TH ST</td> <td>8 8 4 4 4 9 9 9 8 8 8 8 8 8 8 8 8 8 8 8</td> <td>1350-E2 1350-E2 1350-E2 1270-B7 1290-B1 1290-B1 1290-B1 1270-D2 1270-D2 1350-E3 1350-E3 1350-E3 1350-E3 1350-E3 1268-H3 1268-H3 1268-H3 1268-H3 1268-H3 1268-H2 1330-E7 1350-E3 1350-E3 1350-E3 1269-D5 126</td> <td>Thursday Thursday Friday Friday Friday Friday Friday Thursday Thursday Thursday Thursday Wednesday Wednesday Wednesday Wednesday Wednesday Thursday</td> <td>SAN YSIDRO SAN YSIDRO SAN YSIDRO EASTERN AREA EASTERN AREA EASTERN AREA COLLEGE AREA COLLEGE AREA COLLEGE AREA COLLEGE AREA COLLEGE AREA SAN YSIDRO SAN YSIDRO SAN YSIDRO SAN YSIDRO SAN YSIDRO SAN YSIDRO LINDA VISTA LINDA VISTA LINDA VISTA LINDA VISTA LINDA VISTA CITY HEGATES CATY SIDRO SAN YSIDRO SAN YSIDRO SAN YSIDRO SAN YSIDRO CITY HEIGHTS GERATER NORTH PARK GREATER NORTH PARK GREATER NORTH PARK GREATER NORTH PARK GREATER NORTH PARK</td> <td>Residential Residential</td>	\$5-026283 \$5-026284 \$5-02684 \$5-026454 \$5-026525 \$5-026525 \$5-026526 \$5-026526 \$5-026536 \$5-027735 \$5-028748 \$5-028752 \$	TEQUILA WY TEQUILA WY TEQUILA WY THORNTON PL TIMOTHY DR TIMOTHY DR TIMOTHY DR TIPTON ST TIPTON ST TIPTON ST TIPTON ST VIA DEL TANIDO VIA ENCANTADORAS VIA ENCANTADORAS	DARY MART RD BOCA DEL TULE ISLA DEL CAMPANERO KRENNING ST PIEGER ST PIEGER ST G3RD ST EWING ST BEGIN CTE LORO BOCA DEL TULE TEQUILA WY VISTA (SB) LN CIRRUS ST FRIARS RD LINDA VISTA RD CAM COSTANERO PICADOR BL VIA DEL TANIDO VIA LAS TONADAS BRIDGEVIEW DR MISSISSPI ST LOUISIANA ST ARIXOLD AV VILLA TR PERSHING AV	BOCA DEL TULE ISLA DEL CAMPANERO VIA ENCANTADORAS END S5TH ST FIEGER ST PIROTTE DR RINCON ST G 3RD ST CTE LORO VISTA (SB) LIN TEQUILA WY VISTA (SB) LIN TEQUILA WY VISTA (SB) LIN TEQUILA WY VISTA (SB) LIN CAM COSTANERO CIRRUS ST END LINDA VISTA RD CALEB CT CTE AMALIA PEACEFUL CT CACLUSINGE ST LOUISIANA ST TEXAS ST ARIZONA ST ARIZONA ST ARIOLD AV VILLA TR PERSHING AV 28TH ST	8 8 4 4 4 9 9 9 8 8 8 8 8 8 8 8 8 8 8 8	1350-E2 1350-E2 1350-E2 1270-B7 1290-B1 1290-B1 1290-B1 1270-D2 1270-D2 1350-E3 1350-E3 1350-E3 1350-E3 1350-E3 1268-H3 1268-H3 1268-H3 1268-H3 1268-H3 1268-H2 1330-E7 1350-E3 1350-E3 1350-E3 1269-D5 126	Thursday Thursday Friday Friday Friday Friday Friday Thursday Thursday Thursday Thursday Wednesday Wednesday Wednesday Wednesday Wednesday Thursday	SAN YSIDRO SAN YSIDRO SAN YSIDRO EASTERN AREA EASTERN AREA EASTERN AREA COLLEGE AREA COLLEGE AREA COLLEGE AREA COLLEGE AREA COLLEGE AREA SAN YSIDRO SAN YSIDRO SAN YSIDRO SAN YSIDRO SAN YSIDRO SAN YSIDRO LINDA VISTA LINDA VISTA LINDA VISTA LINDA VISTA LINDA VISTA CITY HEGATES CATY SIDRO SAN YSIDRO SAN YSIDRO SAN YSIDRO SAN YSIDRO CITY HEIGHTS GERATER NORTH PARK GREATER NORTH PARK GREATER NORTH PARK GREATER NORTH PARK GREATER NORTH PARK	Residential Residential

Work Order	Segment ID	Street Name	Cross Street 1	Cross Street 2	CD	TB Map Page	Trash Day	Community	Functional
Number									Classification
S2222	SS-029063	WOODRIDGE WY	HIGHTREE PL	CAREYBROOK LN	4	1290-G6	Thursday	SKYLINE-PARADISE HILLS	Residential
S2222	SS-029453	S 39TH ST	TEAK ST	HEMLOCK ST	9	1289-G5	Wednesday	SOUTHEASTERN SAN DIEGO	Residential
S2222	SS-029454	S 39TH ST	HEMLOCK ST	T ST	9	1289-G5	Wednesday	SOUTHEASTERN SAN DIEGO	Residential
S2222	SS-029460	S 39TH ST	FRANKLIN AV	OCEAN VIEW BL	9	1289-G5	Wednesday	SOUTHEASTERN SAN DIEGO	Residential
S2222	SS-029461	S 39TH ST	OCEAN VIEW BL	TEAK ST	9	1289-G5	Wednesday	SOUTHEASTERN SAN DIEGO	Residential
S2222	SS-029462	S 39TH ST	T ST	FLORENCE ST	9	1289-G5	Wednesday	SOUTHEASTERN SAN DIEGO	Residential
S2222	SS-029849	W IVY ST	FRONT ST	ALBATROSS ST	3	1289-A1	Wednesday	UPTOWN	Residential
S2222	SS-029850	W IVY ST	ALBATROSS ST	BRANT ST	3	1289-A1	Wednesday	UPTOWN	Residential
\$2222	SS-029851	W IVY ST	01ST AV	FRONT ST	3	1289-A1	Wednesday	UPTOWN	Residential
\$2222	SS-029852	W IVY ST	BRANT ST	UNION ST	3	1289-A1	Wednesday	UPTOWN	Residential
\$2222	SS-030329	TWINING AV	PALM (SB) AV	COLEMAN AV	8	1330-F7	Thursday	OTAY MESA-NESTOR	Prime
S2222	SS-030330	TWINING AV	COLEMAN AV	COLEMAN CT	8	1330-F7	Thursday	OTAY MESA-NESTOR	Prime
S2222	SS-030331	TWINING AV	COLEMAN CT	COLDWELL LN	8	1330-F7	Thursday	OTAY MESA-NESTOR	Prime
S2222	SS-030332	TWINING AV	COLDWELL LN	DAVES WY	8	1330-F7	Thursday	OTAY MESA-NESTOR	Prime
S2222	SS-030333	TWINING AV	DAVES WY	DEBBYANN PL	8	1330-F7	Thursday	OTAY MESA-NESTOR	Prime
S2222	SS-030334	TWINING AV	DEBBYANN PL	AREY DR	8	1330-F7	Thursday	OTAY MESA-NESTOR	Prime
S2222	SS-030335	TWINING AV	AREY DR	KIMSUE WY	8	1350-F1	Thursday	OTAY MESA-NESTOR	Prime
S2222	SS-030336	TWINING AV	KIMSUE WY	ENERO ST	8	1350-F1	Thursday	OTAY MESA-NESTOR	Prime
\$2222	SS-030337	TWINING AV	ENERO ST	DEL SOL BL	8	1350-F1	Thursday	OTAY MESA-NESTOR	Prime
S2222	SS-031227	RIVIERA SUMMIT RD	CASA NOVA CT	DEL SOL BL	8	1350-H1	Thursday	OTAY MESA	Residential
S2222	SS-031228	RIVIERA SUMMIT RD	BEGIN	CASA NOVA CT	8	1350-H1	Thursday	OTAY MESA	Residential
S2222	SS-031229	CASA NOVA CT	BEGIN	RIVIERA SUMMIT RD	8	1350-H1	Thursday	OTAY MESA	Residential
\$2222	SS-031230	RIVIERA POINTE ST	DEL SOL BL	DEL SOL BL	8	1350-H2	Thursday	OTAY MESA	Residential
\$2222	SS-031231	RIVIERA SUMMIT RD	DEL SOL BL	CASA DEL SOL CT	8	1350-H1	Thursday	OTAY MESA	Residential
\$2222	SS-031232	RIVIERA SUMMIT RD	CASA DEL SOL CT	RIVIERA SHORES ST	8	1350-H1	Thursday	OTAY MESA	Residential
S2222	SS-031233	RIVIERA SUMMIT RD	RIVIERA SHORES ST	PACIFIC RIVIERA WY	8	1350-H2	Thursday	OTAY MESA	Residential
\$2222	SS-031235	RIVIERA SHORES ST	PACIFIC RIVIERA WY	DEL SOL BL	8	1350-H1	Thursday	OTAY MESA	Residential
\$2222	SS-031236	RIVIERA SHORES ST	RIVIERA SUMMIT RD	PACIFIC RIVIERA WY	8	1350-H1	Thursday	OTAY MESA	Residential
\$2222	SS-031237	RIVIERA SHORES ST	DEL SOL BL	RIVIERA SUMMIT RD	8	1350-G1	Thursday	OTAY MESA	Residential
S2222	SS-031238	PACIFIC RIVIERA WY	RIVIERA SUMMIT RD	RIVIERA SHORES ST	8	1350-H2	Thursday	OTAY MESA	Residential
\$2222	SS-031239	PACIFIC RIVIERA WY	BEGIN	RIVIERA SUMMIT RD	8	1350-G2	Thursday	OTAY MESA	Residential
\$2222	SS-031455	CTE AMALIA	VISTA (SB) LN	END	8	1350-E3	Thursday	SAN YSIDRO	Prime
S2222	SS-031456	PEACEFUL CT	BEGIN	VISTA (SB) LN	8	1350-E3	Thursday	SAN YSIDRO	Residential
S2222	SS-031718	VISTA (SB) LN	CTE AMALIA	VIA LAS TONADAS	8	1350-E3	Thursday	SAN YSIDRO	Prime
S2222	SS-031719	VISTA (SB) LN	PEACEFUL CT	SOUTH VISTA AV	8	1350-E3	Thursday	SAN YSIDRO	Prime

APPENDIX K

ADVANCED CONSTRUCTION NOTICE



ASPHALT REPAIR, CRACK SEAL, SLURRY SEAL



Construction Notice

The City of San Diego has contracted with **[INSERT CONTRACTOR NAME]** to perform maintenance on certain streets in your neighborhood. **Over the next two to three months, [INSERT CONTRACTOR NAME]** will complete preventive maintenance to fill pavement cracks and add a slurry seal coating to help preserve asphalt streets near your address. Please accept our apology for any inconveniences this work may cause. Your patience and cooperation will help to get this work completed safely and with minimal interruption of your daily activities.

Work will be performed between the hours of **8:30 AM and 3:30 PM**. The general order of work will include:

- 1. "No Parking" signs set out 72 hours in advance of the work.
- 2. Asphalt repairs, crack seal, weed abatement, and street sweeping
- 3. Placement of slurry seal; typically 7-14 days following the asphalt repairs. Occasionally, two coats of slurry seal are applied on two different days.

How will I be affected?

Before 7 a.m. on the day of the slurry seal work, residential streets may be completely closed to all vehicles. That makes it important to plan ahead for parking on a street nearby or for leaving home before 7 a.m. that day. It is also important to help keep the street dry before the work begins. Please turn off any sprinklers or other irrigation systems the night before.

When possible, some streets will be slurry sealed in stages to allow for limited access while the work is underway. It is important to obey the traffic control and "No Parking" warnings and to stay off the slurry seal until the street is reopened for traffic – normally by 5 p.m. the same day.

1

What can I expect once the work is completed?

Slurry seal has a light brown color when it is first applied to the street. It changes color to black after a few hours of exposure to sunlight and heat. That change is important and helps confirm that the newly sealed street is ready for vehicle traffic. *Again, it is important to protect new slurry seal work by staying off the street until traffic control and parking restrictions are removed by work crews.*

Slurry seal can appear rough-at-the-edges when first applied and may even show some tire tracks or minor gouges once vehicles are allowed back on to the recently sealed streets. These marks will disappear as more traffic travels across the street and as the sealant continues to dry over time.

Please note: Slurry seal is used to protect streets in generally good condition from further deterioration and does not return streets to "as new" condition. Slurry seal helps to extend a street's life by three to seven years. Complete replacements are limited to those streets that are in fair to poor condition.

What about trash pickup on the day of the work?

If the day of the planned slurry seal work falls on the same day as your trash collection, please bring your trash bins out early. Work crews will coordinate with the trash hauler to ensure your trash is collected prior to street closure for that day.

What about regular street sweeping?

Regular street sweeping will be suspended during the slurry seal work to allow the new coating to properly set. The entire street sweeping route will be suspended allowing you to park on nearby streets normally affected by "no-parking" restrictions associated with those routes.

When will street striping and markings be restored?

Any striping or markings covered over by the slurry seal effort will be restored within a few weeks following the work. Some temporary markers or signs may be installed to help with traffic control until the striping is restored.

Contact Information:

For any questions related to the slurry seal work planned in your neighborhood, please contact the Project Manager at **[INSERT CONTRACTOR NAME]** - **[INSERT CONTRACTOR PHONE NUMBER]**. You may also submit questions or requests for additional services via the City's *Get It Done* system at https://www.sandiego.gov/get-it-done.

ATTACHMENT F

RESERVED

ATTACHMENT G

CONTRACT AGREEMENT

ATTACHMENT G

CONTRACT AGREEMENT

CONSTRUCTION CONTRACT

This contract is made and entered into between THE CITY OF SAN DIEGO, a municipal corporation, herein called "City", and **Pavement Coatings Co.**, herein called "Contractor" for construction of **Slurry Seal Group 2222**; Bid No. **K-22-2111-DBB-3**; in the total amount <u>Five Million Three Hundred Forty Two Thousand Nine Hundred Thirty Six Dollars and Ninety Seven Cents (\$5,342,936.97)</u>, which is comprised of the Base Bid.

IN CONSIDERATION of the payments to be made hereunder and the mutual undertakings of the parties hereto, City and Contractor agree as follows:

- 1. The following are incorporated into this contract as though fully set forth herein:
 - (a) The attached Faithful Performance and Payment Bonds.
 - (b) The attached Proposal included in the Bid documents by the Contractor.
 - (c) Reference Standards listed in the Instruction to Bidders and the Supplementary Special Provisions (SSP).
 - (d) That certain documents entitled **Slurry Seal Group 2222**, on file in the office of the Purchasing & Contracting Department as Document No. **21005049**, as well as all matters referenced therein.
- 2. The Contractor shall perform and be bound by all the terms and conditions of this contract and in strict conformity therewith shall perform and complete in a good and workmanlike manner **Slurry Seal Group 2222**, Bid Number **K-22-2111-DBB-3**, San Diego, California.
- 3. For such performances, the City shall pay to Contractor the amounts set forth at the times and in the manner and with such additions or deductions as are provided for in this contract, and the Contractor shall accept such payment in full satisfaction of all claims incident to such performances.
- 4. No claim or suit whatsoever shall be made or brought by Contractor against any officer, agent, or employee of the City for or on account of anything done or omitted to be done in connection with this contract, nor shall any such officer, agent, or employee be liable hereunder.
- 5. This contract is effective as of the date that the Mayor or designee signs the agreement and is approved by the City Attorney in accordance with San Diego Charter Section 40.

IN WITNESS WHEREOF, this Agreement is signed by the City of San Diego, acting by and through its Mayor or designee, pursuant to or Municipal Code Section 22.3102 authorizing such execution.

THE CITY OF SAN DIEGO

APPROVED AS TO FORM

Date: 10/28/2022

By

Print Name: <u>Berric Doringo</u> Deputy Director Purchasing & Contracting Department

Mara W. Elliott, City Attorney

By

Print Name: Cassandra Mougin Deputy City Attorney

Date: 10/6/2022

CONTRACTOR Βv

Print Name: Doug Ford

Title: President

Date:

City of San Diego License No.: B2011011250

State Contractor's License No.: 303609

DEPARTMENT OF INDUSTRIAL RELATIONS (DIR) REGISTRATION NUMBER: 1000003382

CERTIFICATIONS AND FORMS

The Bidder, by submitting its electronic bid, agrees to and certifies under penalty of perjury under the laws of the State of California, that the certifications, forms and affidavits submitted as part of this bid are true and correct.

BIDDER'S GENERAL INFORMATION

To the City of

Pursuant to "Notice Inviting Bids", specifications, and requirements on file with the City Clerk, and subject to all provisions of the Charter and Ordinances of the City of San Diego and applicable laws and regulations of the United States and the State of California, the undersigned hereby proposes to furnish to the City of San Diego, complete at the prices stated herein, the items or services hereinafter mentioned. The undersigned further warrants that this bid is not made in the interest of, or on behalf of, any undisclosed person, partnership, company, association, organization, or corporation; that the bid is genuine and not collusive or sham; that the bidder has not directly or indirectly induced or solicited any other bidder to put in a false or sham bid, and has not directly or indirectly colluded, conspired, connived, or agreed with any bidder or anyone else to put in a sham bid, or that anyone shall refrain from bidding; that the bidder has not in any manner, directly or indirectly, sought by agreement, communication, or conference with anyone to fix the bid price of the bidder or any other bidder, or to fix any overhead, profit, or cost element of the bid price, or of that of any other bidder, or to secure any advantage against the public body awarding the contract of anyone interested in the proposed contract; that all statements contained in the bid are true; and, further, that the bidder has not, directly or indirectly, submitted his or her bid price or any breakdown thereof, or the contents thereof, or divulged information or data relative thereto, or paid, and will not pay, any fee to any corporation, partnership, company, association, organization, bid depository, or to any member or agent thereof to effectuate a collusive or sham bid.

The undersigned bidder(s) further warrants that bidder(s) has thoroughly examined and understands the entire Contract Documents (plans and specifications) and the Bidding Documents therefore, and that by submitting said Bidding Documents as its bid proposal, bidder(s) acknowledges and is bound by the entire Contract Documents, including any addenda issued thereto, as such Contract Documents incorporated by reference in the Bidding Documents.

NON-COLLUSION AFFIDAVIT TO BE EXECUTED BY BIDDER AND SUBMITTED WITH BID UNDER 23 UNITED STATES CODE 112 AND PUBLIC CONTRACT CODE 7106

State of California

County of San Diego

The bidder, being first duly sworn, deposes and says that he or she is authorized by the party making the foregoing bid that the bid is not made in the interest of, or on behalf of, any undisclosed person, partnership, company, association, organization, or corporation; that the bid is genuine and not collusive or sham; that the bidder has not directly or indirectly induced or solicited any other bidder to put in a false or sham bid, and has not directly or indirectly colluded, conspired, connived, or agreed with any bidder or anyone else to put in a sham bid, or that anyone shall refrain from bidding; that the bidder has not in any manner, directly or indirectly, sought by agreement, communication, or conference with anyone to fix the bid price of the bidder or any other bidder, or to fix any overhead, profit, or cost element of the bid price, or of that of any other bidder, or to secure any advantage against the public body awarding the contract of anyone interested in the proposed contract; that all statements contained in the bid are true; and further, that the bidder has not, directly or indirectly, submitted his or her bid price or any breakdown thereof, or the contents thereof, or divulged information or data relative thereto, or paid, and will not pay, any fee to any corporation, partnership, company association, organization, bid depository, or to any member or agent thereof to effectuate a collusive or sham bid.

COVID-19 VACCINATION ORDINANCE

CERTIFICATION OF COMPLIANCE

I hereby certify that I am familiar with the requirements of San Diego Ordinance No. O-21398 implementing the City's Mandatory COVID-19 Vaccination Policy.

TERMS OF COMPLIANCE

The City's Mandatory COVID-19 Vaccination Policy, outlined in San Diego Ordinance O-21398 (Nov. 29, 2021), requires ALL City contractors, who interact in close contact with City employees while providing contracted services indoors in City facilities or while performing bargaining unit work while indoors, to be fully vaccinated against COVID-19, effective January 3, 2022, as a condition for provision or continued provision of contracted services.

- 1. "City contractor" means a person who has contracted with the City of San Diego to provide public works, goods, services, franchise, or consultant services for or on behalf of the City, and includes a subcontractor, vendor, franchisee, consultant, or any of their respective officers, directors, shareholders, partners, managers, employees, or other individuals associated with the contractor, subcontractor, consultant, or vendor. "Person" means any natural person, firm, joint venture, joint stock company, partnership, association, club, company, corporation business trust or organization.
- 2. "Fully vaccinated" means a person has received, at least 14 days prior, either the second dose in a two-dose COVID-19 vaccine series or a single-dose COVID-19 vaccine, or otherwise meets the criteria for full vaccination against COVID-19 as stated in applicable public health guidance, orders, or law. Acceptable COVID-19 vaccines must be approved by the U.S. Food and Drug Administration (FDA) or authorized for emergency use by the FDA or the World Health Organization.
- 3. "Close contact" means a City contractor is **within 6 feet** of a City employee for a **cumulative total of 15 minutes or more over a 24-hour period** (for example, three individual 5-minute exposures for a total of 15 minutes).
- 4. City contractors who interact in close contact with City employees must fully comply with the City's Mandatory COVID-19 Vaccination Policy, which may include a reporting program that tracks employee vaccination status.
- 5. City contractors with employees or subcontractors who interact in close contact with City employees must certify that those members of their workforce, and subcontractors regardless of tier, who work indoors at a City facility, are fully vaccinated and that the City contractor has a program to track employee compliance.
- 6. City contractors that have an Occupational Safety and Health Administration compliant testing program for members of their workforce, as a reasonable accommodation, may be considered for compliance.

Non-compliance with the City's Mandatory COVID-19 Vaccination Policy may result in termination of a contract for cause, pursuant to the City's General Terms and Provisions, Reference Standards, and the San Diego Municipal Code.

DRUG-FREE WORKPLACE

I hereby certify that I am familiar with the requirements of San Diego City Council Policy No. 100-17 regarding Drug-Free Workplace as outlined in the WHITEBOOK, Section 5-1.3, "Drug-Free Workplace", of the project specifications, and that;

This company has in place a drug-free workplace program that complies with said policy. I further certify that each subcontract agreement for this project contains language which indicates the subcontractor's agreement to abide by the provisions of subdivisions a) through c) of the policy as outlined.

AMERICANS WITH DISABILITIES ACT (ADA) COMPLIANCE CERTIFICATION

I hereby certify that I am familiar with the requirements of San Diego City Council Policy No. 100-4 regarding the Americans With Disabilities Act (ADA) outlined in the WHITEBOOK, Section 5-1.2, "California Building Code, California Code of Regulations Title 24 and Americans with Disabilities Act". of the project specifications, and that:

This company has in place workplace program that complies with said policy. I further certify that each subcontract agreement for this project contains language which indicates the subcontractor's agreement to abide by the provisions of the policy as outlined.

CONTRACTOR STANDARDS – PLEDGE OF COMPLIANCE

I declare under penalty of perjury that I am authorized to make this certification on behalf of the company submitting this bid/proposal, that as Contractor, I am familiar with the requirements of City of San Diego Municipal Code § 22.3004 regarding Contractor Standards as outlined in the WHITEBOOK, Section 5-1.4, ("Contractor Standards and Pledge of Compliance"), of the project specifications, and that Contractor has complied with those requirements.

I further certify that each of the Contractor's subcontractors has completed a Pledge of Compliance attesting under penalty of perjury of having complied with City of San Diego Municipal Code § 22.3004.

EQUAL BENEFITS ORDINANCE CERTIFICATION

I declare under penalty of perjury that I am familiar with the requirements of and in compliance with the City of San Diego Municipal Code § 22.4300 regarding Equal Benefits Ordinance.

EQUAL PAY ORDINANCE CERTIFICATION

Contractor shall comply with the Equal Pay Ordinance (EPO) codified in the San Diego Municipal Code (SDMC) at section 22.4801 through 22.4809, unless compliance is not required based on an exception listed in SDMC section 22.4804.

Contractor shall require all of its subcontractors to certify compliance with the EPO in their written subcontracts.

Contractor must post a notice informing its employees of their rights under the EPO in the workplace or job site.

By signing this Contract with the City of San Diego, Contractor acknowledges the EPO requirements and pledges ongoing compliance with the requirements of SDMC Division 48, section 22.4801 et seq., throughout the duration of this Contract.

PRODUCT ENDORSEMENT

I declare under penalty of perjury that I acknowledge and agree to comply with the provisions of City of San Diego Administrative Regulation 95.65, concerning product endorsement. Any advertisement identifying or referring to the City as the user of a product or service requires the prior written approval of the City.

AFFIDAVIT OF DISPOSAL

(To be submitted upon completion of Construction pursuant to the contracts Certificate of Completion)

WHEREAS, on the _____ DAY OF _____, 2____ the undersigned entered into and executed a contract with the City of San Diego, a municipal corporation, for:

Slurry Seal Group 2222

(Project Title)

as particularly described in said contract and identified as Bid No. **K-22-2111-DBB-3**; SAP No. (IO) **21005049**; and **WHEREAS**, the specification of said contract requires the Contractor to affirm that "all brush, trash, debris, and surplus materials resulting from this project have been disposed of in a legal manner"; and **WHEREAS**, said contract has been completed and all surplus materials disposed of:

NOW, THEREFORE, in consideration of the final payment by the City of San Diego to said Contractor under the terms of said contract, the undersigned Contractor, does hereby affirm that all surplus materials as described in said contract have been disposed of at the following location(s)

and that they have been disposed of according to all applicable laws and regulations.

Dated this ______, ____, _____,

Ву:_____

Contractor

ATTEST:

State of _____ County of _____

On this______ DAY OF _____, 2____, before the undersigned, a Notary Public in and for said County and State, duly commissioned and sworn, personally appeared______ known to me to be the ______ Contractor named in the foregoing Release, and whose name is subscribed thereto, and acknowledged to me that said Contractor executed the said Release.

Notary Public in and for said County and State

COMPANY LETTERHEAD

CERTIFICATE OF COMPLIANCE

Materials and Workmanship Compliance

For Contract or Task_____

I certify that the material listed below complies with the materials and workmanship requirements of the Caltrans Contract Plans, Special Provisions, Standard Specifications, and Standard Plans for the contract listed above.

I also certify that I am an official representative for _______, the manufacturer of the material listed above. Furthermore, I certify that where California test methods, physical or chemical test requirements are part of the specifications, that the manufacturer has performed the necessary quality control to substantiate this certification.

Material Description:

Manufacturer:
Model:
Serial Number (if applicable)
Quantity to be supplied:
Remarks:
Signed by:
Printed Name:
Title:
Company:
Date:

City of San Diego

Engineering & Capital Projects Department, CMFE Division

NOTICE OF MATERIALS TO BE USED

То:		Date:
	Resident Engineer	

You are hereby notified that the materials required for use under Contract No. <u>-</u> for construction of ______

in the City of San Diego, will be obtained from sources herein designated.

CONTRACT ITEM NO. (Bid Item)	KIND OF MATERIAL (Category)	NAME AND ADDRESS WHERE MATERIAL CAN BE INSPECTED (At Source)

It is requested that you arrange for a sampling, testing, and inspection of the materials prior to delivery, in accordance with Section 4 – CONTROL OF MATERIALS of the WHITEBOOK, where it is practicable, and in accordance with your policy. It is understood that source inspection does not relieve the Contractor of full responsibility for incorporating in the work, materials that comply in all respects with the contract plans and specifications, nor does it preclude subsequent rejection of materials found to be undesirable or unsuitable.

Distribution:

Supplier

Signature of Supplier

Address

, 20

LIST OF SUBCONTRACTORS

*** PROVIDED FOR ILLUSTRATIVE PURPOSES ONLY *** TO BE SUBMITTED IN ELECTRONIC FORMAT ONLY*** SEE INSTRUCTIONS TO BIDDERS, FOR FURTHER INFORMATION

In accordance with the requirements of the "Subletting and Subcontracting Fair Practices Act", Section 4100, of the California Public Contract Code (PCC), the Bidder is to list below the name, address and license number of each Subcontractor who will perform work, labor, render services or specially fabricate and install a portion [type] of the work or improvement, in an amount of or in excess of 0.5% of the Contractor's total Bid. Failure to comply with this requirement may result in the Bid being rejected as non-responsive. The Contractor is to list only one Subcontractor for each portion of the Work. The Bidder's attention is directed to the Special Provisions – General; Paragraph 2-3 Subcontracts, which stipulates the percentage of the Work to be performed with the Bidder's own forces. The Bidder is to also list all SLBE, ELBE, DBE, DVBE, MBE, WBE, OBE, SDB, WoSB, HUBZone, and SDVOSB Subcontractors for which the Bidders are seeking recognition towards achieving any mandatory, voluntary, or both subcontracting participation percentages.

NAME, ADDRESS AND TELEPHONE NUMBER OF SUBCONTRACTOR	CONSTRUCTOR OR DESIGNER	SUBCONTRACTOR LICENSE NUMBER	TYPE OF WORK	DOLLAR VALUE OF SUBCONTRACT	MBE, WBE, DBE, DVBE, OBE, ELBE, SLBE, SDB, WoSB, HUBZone, OR SDVOSB®	WHERE CERTIFIED®	CHECK IF JOINT VENTURE PARTNERSHIP
Name:							
Name:							

① As appropriate, Bidder shall identify Subcontractor as one of the following and shall include a valid proof of certification (except for OBE, SLBE and ELBE):
Certified Minority Business Enterprise

	Certified Minority Business Enterprise	IVIBE	Certified woman Business Enterprise	VVBE
	Certified Disadvantaged Business Enterprise	DBE	Certified Disabled Veteran Business Enterprise	DVBE
	Other Business Enterprise	OBE	Certified Emerging Local Business Enterprise	ELBE
	Certified Small Local Business Enterprise	SLBE	Small Disadvantaged Business	SDB
	Woman-Owned Small Business	WoSB	HUBZone Business	HUBZone
	Service-Disabled Veteran Owned Small Business	SDVOSB		
2	As appropriate, Bidder shall indicate if Subcontractor is certif	ied by:		
	City of San Diego	CITY	State of California Department of Transportation	CALTRANS
	California Public Utilities Commission	CPUC		
	State of California's Department of General Services	CADoGS	City of Los Angeles	LA
	State of California	CA	U.S. Small Business Administration	SBA

The Bidder will not receive any subcontracting participation percentages if the Bidder fails to submit the required proof of certification.

NAMED EQUIPMENT/MATERIAL SUPPLIER LIST

*** PROVIDED FOR ILLUSTRATIVE PURPOSES ONLY *** TO BE SUBMITTED IN ELECTRONIC FORMAT ONLY *** SEE INSTRUCTIONS TO BIDDERS FOR FURTHER INFORMATION

	TERIALS OR SUPPLIES	DOLLAR VALUE OF MATERIAL OR SUPPLIES	SUPPLIER (Yes/No)	MANUFACTURER (Yes/No)	MBE, WBE, DBE, DVBE, OBE, ELBE, SLBE, SDB, WoSB, HUBZone, OR SDVOSB①	WHERE CERTIFIED @
Name:						
Name:Address: City:						
① As appropriate, Bidder shall identify Vendor/Supplier Certified Minority Business Enterprise Certified Disadvantaged Business Enterprise Other Business Enterprise	r as one of the follo MB DB OB	E Certifi E Certifi E Certifi	ed Woman Bus ed Disabled Ve ed Emerging Lo	of certification (except siness Enterprise steran Business Enterp ocal Business Enterpri	prise	WBE DVBE ELBE

Certified Small Local Business Enterprise SLBE Small Disadvantaged Business SDB Woman-Owned Small Business WoSB **HUBZone Business** HUBZone Service-Disabled Veteran Owned Small Business SDVOSB As appropriate, Bidder shall indicate if Vendor/Supplier is certified by: 2 State of California Department of Transportation City of San Diego CITY CALTRANS California Public Utilities Commission CPUC State of California's Department of General Services CADoGS City of Los Angeles LA State of California CA U.S. Small Business Administration SBA

The Bidder will not receive any subcontracting participation percentages if the Bidder fails to submit the required proof of certification.

ELECTRONICALLY SUBMITTED FORMS

FAILURE TO FULLY <u>COMPLETE</u> AND SUBMIT ANY OF THE FOLLOWING FORMS WILL DEEM YOUR BID NON-RESPONSIVE.

PLANETBIDS WILL NOT ALLOW FOR BID SUBMISSIONS WITHOUT THE ATTACHMENT OF THESE FORMS

The following forms are to be completed by the bidder and submitted (uploaded) electronically with the bid in PlanetBids.

- A. BID BOND See Instructions to Bidders, Bidders Guarantee of Good Faith (Bid Security) for further instructions
- **B. CONTRACTOR'S CERTIFICATION OF PENDING ACTIONS**
- C. MANDATORY DISCLOSURE OF BUSINESS INTERESTS FORM
- D. DEBARMENT AND SUSPENSION CERTIFICATION FOR PRIME CONTRACTOR
- E. DEBARMENT AND SUSPENSION CERTIFICATION FOR SUBCONTRACTORS, SUPPLIERS AND MANUFACTURERS

BID BOND

See Instructions to Bidders, Bidder Guarantee of Good Faith (Bid Security)

KNOW ALL MEN BY THESE PRESENTS,

That Pavement Coatings Co.	as Principal,
and The Ohio Casualty Insurance Company as Su	Surety, are held
and firmly bound unto The City of San Diego hereinafter called "OWNER	۶," in the sum
of 10% OF THE TOTAL BID AMOUNT for the payment of which sum, well and truly	to be made, we
bind ourselves, our heirs, executors, administrators, successors, and assigns, joint	tly and severally,
firmly by these presents.	

WHEREAS, said Principal has submitted a Bid to said OWNER to perform the WORK required under the bidding schedule(s) of the OWNER's Contract Documents entitled

Slurry Seal Group 2222

NOW THEREFORE, if said Principal is awarded a contract by said OWNER and, within the time and in the manner required in the "Notice Inviting Bids" enters into a written Agreement on the form of agreement bound with said Contract Documents, furnishes the required certificates of insurance, and furnishes the required Performance Bond and Payment Bond, then this obligation shall be null and void, otherwise it shall remain in full force and effect. In the event suit is brought upon this bond by said OWNER and OWNER prevails, said Surety shall pay all costs incurred by said OWNER in such suit, including a reasonable attorney's fee to be fixed by the court.

SIGNED AND SEALED, this <u>5th</u> day of <u>July</u>, 20<u>22</u>

(SEAL) Pavement Coatings Co (Principal) By: (Signature) James Wu, Vice President (SEALAND NOTARIAL ACKNOWLEDGEMENT OF SURETY)

Brian A. McGoldrick, Attorney-in-Fact

CALIFORNIA ALL-PURPOSE ACKNOWLEDGMENT

CIVIL CODE § 1189

	er officer completing this certificate verifies only the identity of the individual who signed the certificate is attached, and not the truthfulness, accuracy, or validity of that document.
State of California County ofSan Berna) ardino)
On July 5, 2022	before me, Brigid Lopez, Notary Public
Date	Here Insert Name and Title of the Officer
personally appeared	Brian A. McGoldrick
	Name(s) of Signer(s)

who proved to me on the basis of satisfactory evidence to be the person(s) whose name(s) is/axe subscribed to the within instrument and acknowledged to me that he/sixe/tixey executed the same in his/lixer/tixesir authorized capacity(ixes), and that by his/ixes/tixesir signature(s) on the instrument the person(s), or the entity upon behalf of which the person(s) acted, executed the instrument.



I certify under PENALTY OF PERJURY under the laws of the State of California that the foregoing paragraph is true and correct.

WITNESS my hand and official seal.

Signature Signature of Notary Public

Place Notary Seal Above

Though this section is optional, completing this information can deter alteration of the document or fraudulent reattachment of this form to an unimended document.

Description of Attached I	Document			
Title or Type of Document		Docu	iment Date:	
Number of Pages:	Signer(s) Other Than	Mamed Above: _		
Capacity(ies) Claimed by		~		
Signer's Name:				
Corporate Officer - Title	e(s):	Corporate Officer — Title(s):		
Partner - Limited	General	Partner -	Limited General	
Individual Attor	ney in Fact	Individual	Attorney in Fact	
Trustee Guard	dian or Conservator	Trustee	Guardian or Conservator	
Other:		Other:		
Signer Is Representing:		Signer Is Repre	senting:	

©2014 National Notary Association • www.NationalNotary.org • 1-800-US NOTARY (1-800-876-6827) Item #5907

CALIFORNIA ALL-PURPOSE ACKNOWLEDGMENT

A notary public or other officer completing this certificate verifies only the identity of the individual who signed the document to which this certificate is attached, and not the truthfulness, accuracy, or validity of that document.

	of California ty of <u>Riverside</u>))
On	7/21/2022	before me,	Corbin Tyler Pierce, Notary Public
	Date		Here Insert Name and Title of the Officer
perso	nally appeared		James Wu
			Name(b) of Signer(b)

who proved to me on the basis of satisfactory evidence to be the person(s) whose name(s) is/dre subscribed to the within instrument and acknowledged to me that he/she/th/ey executed the same in his/her/th/eir authorized capacity(ies), and that by his/her/th/eir signature(s) on the instrument the person(s), or the entity upon behalf of which the person(s) acted, executed the instrument.

I certify under PENALTY OF PERJURY under the laws of the State of California that the foregoing paragraph is true and correct.



WITNESS my hand and official seal.

Signature (

Signature of Notary Public

Place Notary Seal Above

1.1.0

Commission # 2342474 My Comm. Expires Jan 19, 2025

OPTIONAL -

Though this section is optional, completing this information can deter alteration of the document or fraudulent reattachment of this form to an unintended document.

Description of	Attached Document			
Title or Type of	of Document: Bid Bond	Docu	ument Date: 7/5/2022	
Number of Pa	ges: Signer(s) Other Tha	n Named Above:		
Capacity(ies)	Claimed by Signer(s)			
Signer's Name		Signer's Name:		
Corporate Officer - Title(s):		Corporate Officer - Title(s):		
Partner -	Limited General		Limited General	
Individual	Attorney in Fact		Attorney in Fact	
	Guardian or Conservator		Guardian or Conservator	
Signer Is Representing:		Signer Is Representing:		
-				

©2014 National Notary Association • www.NationalNotary.org • 1-800-US NOTARY (1-800-876-6827) Item #5907



This Power of Attorney limits the acts of those named herein, and they have no authority to bind the Company except in the manner and to the extent herein stated.

> Liberty Mutual Insurance Company The Ohio Casualty Insurance Company West American Insurance Company


Certificate No: 8205623-971991

POWER OF ATTORNEY

KNOWN ALL PERSONS BY THESE PRESENTS: That The Ohio Casualty Insurance Company is a corporation duly organized under the laws of the State of New Hampshire, that Liberty Mutual Insurance Company is a corporation duly organized under the laws of the State of Massachusetts, and West American Insurance Company is a corporation duly organized under the laws of the State of Indiana (herein collectively called the "Companies"), pursuant to and by authority herein set forth, does hereby name, constitute and appoint, Brian A. McGoldrick; Brigid Lopez; Evett Lam; Richard L. Wells

all of the city of ______ Placentia ______ state of ______ CA _____ each individually if there be more than one named, its true and lawful attorney-in-fact to make, execute, seal, acknowledge and deliver, for and on its behalf as surety and as its act and deed, any and all undertakings, bonds, recognizances and other surety obligations, in pursuance of these presents and shall be as binding upon the Companies as if they have been duly signed by the president and attested by the secretary of the Companies in their own proper persons.

IN WITNESS WHEREOF, this Power of Attorney has been subscribed by an authorized officer or official of the Companies and the corporate seals of the Companies have been affixed thereto this 20th day of May , 2021 .



Certificate of Designation – The President of the Company, acting pursuant to the Bylaws of the Company, authorized David M. Carey, Assistant Secretary to appoint such automeys-infact as may be necessary to act on behalf of the Company to make, execute, seal, acknowledge and deliver as surely any and all undertakings, bonds, recognizances and other surely obligations.

Authorization – By unanimous consent of the Company's Board of Directors, the Company consents that facsimile or mechanically reproduced signature of any assistant secretary of the Company, wherever appearing upon a certified copy of any power of attorney issued by the Company in connection with surety bonds, shall be valid and binding upon the Company with the same force and effect as though manually affixed.

I, Renee C. Llewellyn, the undersigned, Assistant Secretary, The Ohio Casualty Insurance Gompany, Liberty Mutual Insurance Company, and West American Insurance Company do hereby certify that the original power of attorney of which the foregoing is a full, true and correct copy of the Power of Attorney executed by said Companies, is in full force and effect and has not been revoked.

IN TESTIMONY WHEREOF, I have hereunto set my hand and affixed the seals of said Companies this 5th day of July , 2022



LMS-12873 LMIC OCIC WAIC Multi Co 02/21

CONTRACTOR'S CERTIFICATION OF PENDING ACTIONS

As part of its bid or proposal (Non-Price Proposal in the case of Design-Build contracts), the Bidder shall provide to the City a list of all instances within the past 10 years where a complaint was filed or pending against the Bidder in a legal or administrative proceeding alleging that Bidder discriminated against its employees, subcontractors, vendors or suppliers, and a description of the status or resolution of that complaint, including any remedial action taken.

CHECK ONE BOX ONLY.

- The undersigned certifies that within the past 10 years the Bidder has NOT been the subject of a complaint or pending action in a legal administrative proceeding alleging that Bidder discriminated against its employees, subcontractors, vendors or suppliers.

The undersigned certifies that within the past 10 years the Bidder has been the subject of a complaint or pending action in a legal administrative proceeding alleging that Bidder discriminated against its employees, subcontractors, vendors or suppliers. A description of the status or resolution of that complaint, including any remedial action taken and the applicable dates is as follows:

DATE OF CLAIM	LOCATION	DESCRIPTION OF CLAIM	LITIGATION (Y/N)	STATUS	RESOLUTION/REMEDIAL ACTION TAKEN
		N/A			
	9				

Contractor Name: Pavement Coatings Co.

James Wu Certified By Vice President Title Mame Date 7/21/2022 Signature **USE ADDITIONAL FORMS AS NECESSARY**

Mandatory Disclosure of Business Interests Form

BIDDER/PROPOSER INFORMATION

Legal Name		DBA		
Pavement Coatings Co.		None		
Street Address	City	State	Zip	
10240 San Sevaine Way Jurupa	Valley	CA 91752		
Contact Person, Title		Phone Fax		
James Wu- Vice President	nt 714-826-3011 714-826-3129		714-826-3129	

Provide the name, identity, and precise nature of the interest* of all persons who are directly or indirectly involved** in this proposed transaction (SDMC § 21.0103).

* The precise nature of the interest includes:

- the percentage ownership interest in a party to the transaction,
- the percentage ownership interest in any firm, corporation, or partnership that will receive funds from the
- transaction, the value of any financial interest in the transaction,
- any contingent interest in the transaction and the value of such interest should the contingency be satisfied, and any
- philanthropic, scientific, artistic, or property interest in the transaction.

** Directly or indirectly involved means pursuing the transaction by:

- communicating or negotiating with City officers or employees,
- submitting or preparing applications, bids, proposals or other documents for purposes of contracting with the City,
- or directing or supervising the actions of persons engaged in the above activity.

Name	Title/Position
Doug Ford	President
City and State of Residence	Employer (if different than Bidder/Proposer)
Jurupa Valley, CA	Pavement Coatings Co.
terest in the transaction	

General Contractors- 50% or Greater

Name	Title/Position
James Wu	Vice President
City and State of Residence	Employer (if different than Bidder/Proposer
Jurupa Valley, CA	Pavement Coatings Co.
est in the transaction	

General Contractors- 50% or Greater

* Use Additional Pages if Necessary *

Under penalty of perjury under the laws of the State of California, I certify that I am responsible for the completeness and accuracy of the responses contained herein, and that all information provided is true, full and complete to the best of my knowledge and belief. I agree to provide written notice to the Mayor or Designee within five (5)-business days if, at any time, I learn that any portion of this Mandatory Disclosure of Business Interests Form requires an updated response. Failure to timely provide the Mayor or Designee with written notice is grounds for Contract terminatio

James Wu- Vice President

Print Name, Title

Signature

Date

7/21/2022

Failure to sign and submit this form with the bid/proposal shall make the bid/proposal non-responsive. In the case of an informal solicitation, the contract will not be awarded unless a signed and completed Mandatory Disclosure of Business Interests Form is submitted.

DEBARMENT AND SUSPENSION CERTIFICATION

PRIME CONTRACTOR

FAILURE TO COMPLETE AND SUBMIT AT TIME OF BID SHALL RENDER BID NON-RESPONSIVE

EFFECT OF DEBARMENT OR SUSPENSION

To promote integrity in the City's contracting processes and to protect the public interest, the City shall only enter into contracts with responsible- bidders and contractors. In accordance with San Diego Municipal Code §22.0814 (a): *Bidders* and *contractors* who have been *debarred* or *suspended* are excluded from submitting bids, submitting responses to requests for proposal or qualifications, receiving *contract* awards, executing *contracts*, participating as a *subcontractor*, employee, agent or representative of another *person* contracting with the City.

As part of its bid or proposal (Non-Price Proposal in the case of Design-Build contracts), the Bidder shall provide to the City a list of Names of the Principal Individual owner(s).

The names of all persons interested in the foregoing proposal as Principals are as follows:

NAME	TITLE	
Doug Ford	President	
Tom Mucenski	Secretary	
James Wu	Vice President	
Nathan Beyler	Treasurer	

IMPORTANT NOTICE: If Bidder or other interested person is a corporation, state secretary, treasurer, and manager thereof; if a co-partnership, state true name of firm, also names of all individual co-partners composing firm; if Bidder or other interested person is an individual, state first and last names in full.

The Bidder, under penalty of perjury, certifies that, except as noted below, he/she or any person associated therewith in the capacity of owner, partner, director, officer, manager:

- Is not currently under suspension, debarment, voluntary exclusion, or determination of ineligibility by any Federal, State or local agency;
- has not been suspended, debarred, voluntarily excluded or determined ineligible by any Federal, State or local agency within the past 3 years;
- does not have a proposed debarment pending; and
- has not been indicted, convicted, or had a civil judgment rendered against it by a court of competent jurisdiction in any matter involving fraud or official misconduct within the past 3 years.

If there are any exceptions to this certification, insert the exceptions in the following space.

N/A

Exceptions will be considered in determining bidder responsibility. For any exception noted above, indicate below to whom it applies, initiating agency, and dates of action.

Contractor Name: Pavement Coatings Co.

Certified By	James Wu	Title Vice President
	Name	Date Date
NO	Signature <u> TE</u> : Providing false information may result	in criminal prosecution or administrative sanctions.

DEBARMENT AND SUSPENSION CERTIFICATION

SUBCONTRACTORS, SUPPLIERS AND MANUFACTURERS

TO BE COMPLETED BY BIDDER

FAILURE TO COMPLETE AND SUBMIT AT TIME OF BID SHALL RENDER BID NON-RESPONSIVE

Names of the Principal individual owner(s)

As part of its bid or proposal (Non-Price Proposal in the case of Design-Build contracts), the Bidder shall provide to the City a list of Names of the Principal Individual owner(s) for their subcontractor/supplier/manufacturers.

	SUBCONTRACTOR		SUPPLIER		MANUFACTURER
	NAME			TITL	F
FB	S UTILITIES ADJUSTI	NG.IN	IC.		
TH	OMAS NANCI		PRES	SIDENT	
	SUBCONTRACTOR	7	SUPPLIER		MANUFACTURER
			JULIER		
	NAME			TITL	E
SU	STAINABLE EMVLSI	ONS			
-					
120	ng ford		PRES	IDENT	
	SUBCONTRACTOR		SUPPLIER		MANUFACTURER
	NAME			TITLI	
QU	ALITY AGGREGATES	S, INC			
124	AVE BECK		OW	NER	
	SUBCONTRACTOR		SUPPLIER		MANUFACTURER
	NAME			TITLE	
CH.	ANDLER AGGREGA	TES			
IFE					
JLF	4 GILMORE		PP	ESIDENT	
JUR	4 GILMORE		PP	ESIDENT	
	tor Name: Pavement Coating	gs Co.	[PP-	ESIDENT	
Contrac	tor Name: Pavement Coating	gs Co.	[PP		
Contrac	tor Name: Pavement Coating	gs Co.			ce President
	tor Name: Pavement Coating	gs Co.			
Contrac	tor Name: Pavement Coating		PP-		ce President
Contrac	tor Name: Pavement Coating		PP-		ce President
Contrac	tor Name: Pavement Coating		Je		ce President
Contrac	tor Name: Pavement Coating	Name BU Signature	Je	TitleVie	ce President
Contrac	tor Name: Pavement Coating	Name BU Signature	Je	TitleVie	ce President

DEBARMENT AND SUSPENSION CERTIFICATION SUBCONTRACTORS, SUPPLIERS AND MANUFACTURERS *TO BE COMPLETED BY BIDDER* FAILURE TO COMPLETE AND SUBMIT AT TIME OF BID SHALL RENDER BID NON-RESPONSIVE

Names of the Principal individual owner(s)

As part of its bid or proposal (Non-Price Proposal in the case of Design-Build contracts), the Bidder shall provide to the City a list of Names of the Principal Individual owner(s) for their subcontractor/supplier/manufacturers.

V	SUBCONTRACTOR		SUPPLIER		MANUFACTURER
	NAME			ТІТ	LE
TP	AFFIC LOOPS CRACK	FILLING	, INC		
MA	PY NGUYEN		VICE	PRESIDEN	Г
	SUBCONTRACTOR		SUPPLIER		MANUFACTURER
1	NAME			TIT	LE
PA	NEMENT PEHAB C	0.			
RC	BEPT STEEN		PRES	IDENT	
Ø	SUBCONTRACTOR		SUPPLIER		MANUFACTURER
	NAME			TIT	LE
QUI	ALITY CONSTRUCTION -				
	ENGINEEPI	NG, INC			
MC	DITAMIMAD QAHOU	SH	P	PESIDENT	
Ø	SUBCONTRACTOR		SUPPLIER		MANUFACTURER
	NAME			TITI	.E
PA	YLO SPECIALTIES,	INC			
RE	BECCA LEWELLYN	1	PRE	SIDENT	
Contra	actor Name:Pavement Coatin	ngs Co.			
Certifie	ed By James Wu			Title V	ice President
	7	Name	e	Date7/:	
	U	SE ADDITIO	NAL FORMS AS I	NECESSARY	

DEBARMENT AND SUSPENSION CERTIFICATION SUBCONTRACTORS, SUPPLIERS AND MANUFACTURERS *TO BE COMPLETED BY BIDDER* FAILURE TO COMPLETE AND SUBMIT AT TIME OF BID SHALL RENDER BID NON-RESPONSIVE

Names of the Principal individual owner(s)

As part of its bid or proposal (Non-Price Proposal in the case of Design-Build contracts), the Bidder shall provide to the City a list of Names of the Principal Individual owner(s) for their subcontractor/supplier/manufacturers.

	SUBCONTRACTOR		SUPPLIER		MANUFACTURER	
	NAME			TITL	E	
						_
	SUBCONTRACTOR		SUPPLIER		MANUFACTURER	
	NAME			TITL	E	
					9	
						_
	SUBCONTRACTOR		SUPPLIER		MANUFACTURER	
	NAME			TITL	E	
-						\neg
						\neg
	SUBCONTRACTOR		SUPPLIER		MANUFACTURER	
	NAME			TITL	E	-
						-
Contra	ctor Name: Pavement Coat	ings Co.				
Certifie	d By James Wu			_{Title} Vi	ice President	
		Name				
		Karne	11			
	-4	Jan	the second	Date7/2	1/2022	
	1 1	Signature				
	**	JSE ADDITIO	NAL FORMS AS NE	CESSARY**		

DEBARMENT AND SUSPENSION CERTIFICATION SUBCONTRACTORS, SUPPLIERS AND MANUFACTURERS *TO BE COMPLETED BY BIDDER* FAILURE TO COMPLETE AND SUBMIT AT TIME OF BID SHALL RENDER BID NON-RESPONSIVE

Names of the Principal individual owner(s)

As part of its bid or proposal (Non-Price Proposal in the case of Design-Build contracts), the Bidder shall provide to the City a list of Names of the Principal Individual owner(s) for their subcontractor/supplier/manufacturers.

	SUBCONTRACTOR		SUPPLIER		MANUFACTURER
	NAME			TITL	E
	SUBCONTRACTOR		SUPPLIER		MANUFACTURER
	NAME			TITL	E
	SUBCONTRACTOR		SUPPLIER		MANUFACTURER
	NAME			TITL	E
	SUBCONTRACTOR		SUPPLIER		MANUFACTURER
	NAME			TITL	E
Contra	ctor Name: Pavement Coatin	igs Co.			
Certifie	d By James Wu	Name		Title <u>Vi</u>	ce President
	4	da	le	Date7/21	1/2022
		Signature			
	05	E ADDITIO	NAL FORMS AS NECE	SSARY	

Bid Results

Bidder Details

Vendor NamePavement CoatingsAddress10240 San Sevaine WayJurupa Valley, California 91752Jurupa Valley, California 91752United StatesRespondeeJames WuRespondee TitleVice PresidentPhone714-826-3011EmailJwu@pavementrecycling.comVendor TypePQUAL, CADIRLicense #303609CADIR100003382

Bid Detail

Bid FormatElectronicSubmitted07/28/2022 1:40 PM (PDT)Delivery MethodBid ResponsiveBid StatusSubmittedConfirmation #299549

Respondee Comment

Buyer Comment

Attachments

File Title	File Name	File Type
Scanned Cert of Pending Action.pdf	Scanned Cert of Pending Action.pdf	Contractor's Certification of Pending Actions
Scanned Madatory Disclosure.pdf	Scanned Madatory Disclosure.pdf	Mandatory Disclosure of Business Interests Form
Scanned Debarment and Suspension For Subs & Suppliers.pdf	Scanned Debarment and Suspension For Subs & Suppliers.pdf	Debarment and Suspension Form - Subs/Supp/MFR

Scanned Prime Debarment.pdf Scanned Bid Bond.pdf Scanned Prime Debarment.pdf Scanned Bid Bond.pdf Debarment and Suspension Form - Prime Bid Bond

Showing 5 Subcontractors					
Name & Address	Desc	License Num	CADIR	Amount	Туре
EBS-Utilities Adjusting Inc 1320 East 6th st. Suite 100 Colton, California 92879	Adjust utilities to grade- Constructor	932798	1000004286	\$60,870.00	
Pavement Rehab Company 1181 Princess Ct. Costa Mesa, California 92626	Crack Seal- Constructor	1051374	1000064823	\$152,595.00	
Payco Specialties, Inc. 120 North Second Avenue Chula Vista, California 91910	Remove & replace striping, markings, and markers (Constructor)	298637	1000003515	\$473,802.68	Local
Quality Construction & Engineering i 11956 Bernardo Plaza Drive #133 san diego, California 92128	Crushed miscellaneous base/ Removal of humps, lumps and pavement irregularities/ Asphalt pavement repair/ Asphalt concrete with pavement fabric material- Constructor	1005282	1000026419	\$1,259,788.66	CADIR, SDB, SLBE, PQUAL, Local
Traffic Loops Crack Filling Inc 946 S Emerald St Anaheim, California 92804	Traffic Detector loop replacement/ Detector lead in cable- Constructor	652956	1000003794	\$76,250.00	

PlanetBids, Inc.

Line Items

Discount Terms No Discount

Item #	Item Code	Туре	Item Description	UOM	QTY	Unit Price	Line Total	Response	Comment
Main Bio	ł						\$5,342,936.97		
1	237310		Raise Appurtenance to Grade (Water, Sewer)	EA	41	\$650.00	\$26,650.00	Yes	
2	237310		Adjust Existing Manhole Frame and Cover to Grade	EA	23	\$1,025.00	\$23,575.00	Yes	
3	237310		Reconstruct Survey Monument Box	EA	7	\$1,450.00	\$10,150.00	Yes	
4	237310		Adjust Existing Survey Monument to Grade	EA	5	\$650.00	\$3,250.00	Yes	
5	237310		Crushed Miscellaneous Base	TON	195	\$44.50	\$8,677.50	Yes	
6	237310		Traffic Detector Loop Replacement or Conduit Stub Installed	EA	124	\$575.00	\$71,300.00	Yes	
7	238210		Detector Lead in Cable	LF	1400	\$6.00	\$8,400.00	Yes	
8	237310		Removal of Humps, Lumps, and Pavement Irregularities	LF	289	\$47.00	\$13,583.00	Yes	
9	237310		Asphalt Pavement Repair	TON	5600	\$228.00	\$1,276,800.00	Yes	
10	237310		Asphalt Concrete with Pavement Fabric Material	TON	500	\$38.00	\$19,000.00	Yes	
11	237310		Rubber Polymer Modified Slurry (RPMS) Type I (Bike Lane)	SF	374660	\$0.20	\$74,932.00	Yes	
12	237310		Rubber Polymer Modified Slurry (RPMS) Type I (Select Streets)	SF	587568	\$0.20	\$117,513.60	Yes	
13	237310		Rubber Polymer Modified Slurry (RPMS) Type I Over Type II	SF	4024103	\$0.46	\$1,851,087.38	Yes	
14	237310		Rubber Polymer Modified Slurry (RPMS) Type II (Select Streets)	SF	138252	\$0.26	\$35,945.52	Yes	
15	237310		Rubber Polymer Modified Slurry (RPMS) Type II Over Type III	SF	901639	\$0.73	\$658,196.47	Yes	
16	237310		Crack Seal	LBS	33910	\$4.75	\$161,072.50	Yes	
17	237310		Post-construction Requirements - Inlet Markings	EA	100	\$36.50	\$3,650.00	Yes	
18	524126		Bonds (Payment and Performance)	LS	1	\$25,000.00	\$25,000.00	Yes	
19	541330		WPCP Development	LS	1	\$747.50	\$747.50	Yes	
20	237310		WPCP Implementation	LS	1	\$2,656.50	\$2,656.50	Yes	
21			Field Orders - EOC Type II	AL	1	\$100,000.00	\$100,000.00	Yes	
22	237310		Remove, Replace & Install Traffic Striping, Markers, Markings, and Devices	LS	1	\$185,000.00	\$185,000.00	Yes	
23	541330		Traffic Control and Working Drawings	LS	1	\$360,500.00	\$360,500.00	Yes	
24	237310		Cass Street Striping, Signage, & Electrical Improvement	LS	1	\$33,500.00	\$33,500.00	Yes	
25	237310		Juniper St Striping and Signage Improvement	LS	1	\$30,500.00	\$30,500.00	Yes	
26	237310		Lincoln Ave Striping & Signage Improvement	LS	1	\$15,750.00	\$15,750.00	Yes	
27	237310		Lisbon St Striping, Signage & Electrical Improvement	LS	1	\$103,000.00	\$103,000.00	Yes	
28	237310		Skyline Dr Striping, Signing & Electrical Improvement	LS	1	\$58,500.00	\$58,500.00	Yes	
29	237310		Third Ave Striping and Signing Improvement	LS	1	\$24,000.00	\$24,000.00	Yes	
30	237310		Via Las Cumbres Striping, Signage, & Electrical Improvement	LS	1	\$40,000.00	\$40,000.00	Yes	

PlanetBids, Inc.

Line Item Subtotals

Section Title	Line Total
Main Bid	\$5,342,936.97
Grand Total	\$5,342,936.97

PlanetBids, Inc.

			Line Totals (Unit Price * Qu	uantity)			
ltem Num	Section	Item Code	Description	Reference	Unit of Measure	Quantity	Pavement Coatings - Unit Price	Pavement Coatings - Line Total
1	Main Bid	237310	Raise Appurtenance to Grade (Water, Sewer)	403-5	EA	41	\$650.00	\$26,650.00
2	Main Bid	237310	Adjust Existing Manhole Frame and Cover to Grade	403-5	EA	23	\$1,025.00	\$23,575.00
3	Main Bid	237310	Reconstruct Survey Monument Box	403-5	EA	7	\$1,450.00	\$10,150.00
4	Main Bid	237310	Adjust Existing Survey Monument to Grade	403-5	EA	5	\$650.00	\$3,250.00
5	Main Bid	237310	Crushed Miscellaneous Base	301-2.4	TON	195	\$44.50	\$8,677.50
6	Main Bid	237310	Traffic Detector Loop Replacement or Conduit Stub Installed	404-12	EA	124	\$575.00	\$71,300.00
7	Main Bid	238210	Detector Lead in Cable	701-2	LF	1400	\$6.00	\$8,400.00
8	Main Bid	237310	Removal of Humps, Lumps, and Pavement Irregularities	404-12	LF	289	\$47.00	\$13,583.00
9	Main Bid	237310	Asphalt Pavement Repair	301-1.7	TON	5600	\$228.00	\$1,276,800.00
10	Main Bid	237310	Asphalt Concrete with Pavement Fabric Material	404-12	TON	500	\$38.00	\$19,000.00
11	Main Bid	237310	Rubber Polymer Modified Slurry (RPMS) Type I (Bike Lane)	302-4.12.4	SF	374660	\$0.20	\$74,932.00

12	Main Bid	237310	Rubber Polymer Modified Slurry (RPMS) Type I (Select Streets)	302-4.12.4	SF	587568	\$0.20	\$117,513.60
13	Main Bid	237310	Rubber Polymer Modified Slurry (RPMS) Type I Over Type II	302-4.12.4	SF	4024103	\$0.46	\$1,851,087.38
14	Main Bid	237310	Rubber Polymer Modified Slurry (RPMS) Type II (Select Streets)	302-4.12.4	SF	138252	\$0.26	\$35,945.52
15	Main Bid	237310	Rubber Polymer Modified Slurry (RPMS) Type II Over Type III	302-4.12.4	SF	901639	\$0.73	\$658,196.47
16	Main Bid	237310	Crack Seal	302-15.5	LBS	33910	\$4.75	\$161,072.50
17	Main Bid	237310	Post-construction Requirements - Inlet Markings	1001-4.2	EA	100	\$36.50	\$3,650.00
18	Main Bid	524126	Bonds (Payment and Performance)	1-7.2.1	LS	1	\$25,000.00	\$25,000.00
19	Main Bid	541330	WPCP Development	1001-4.2	LS	1	\$747.50	\$747.50
20	Main Bid	237310	WPCP Implementation	1001-4.2	LS	1	\$2 <i>,</i> 656.50	\$2,656.50
21	Main Bid		Field Orders - EOC Type II	7-3.9	AL	1	\$100,000.00	\$100,000.00
22	Main Bid	237310	Remove, Replace & Install Traffic Striping, Markers, Markings, and Devices	314-5.7	LS	1	\$185,000.00	\$185,000.00
23	Main Bid	541330	Traffic Control and Working Drawings	601-7	LS	1	\$360,500.00	\$360,500.00

24	Main Bid	237310	Cass Street Striping, Signage, & Electrical Improvement	314-5.7	LS	1	\$33,500.00	\$33,500.00
25	Main Bid	237310	Juniper St Striping and Signage Improvement	314-5.7	LS	1	\$30,500.00	\$30,500.00
26	Main Bid	237310	Lincoln Ave Striping & Signage Improvement	314-5.7	LS	1	\$15,750.00	\$15,750.00
27	Main Bid	237310	Lisbon St Striping, Signage & Electrical Improvement	314-5.7	LS	1	\$103,000.00	\$103,000.00
28	Main Bid	237310	Skyline Dr Striping, Signing & Electrical Improvement	314-5.7	LS	1	\$58,500.00	\$58,500.00
29	Main Bid	237310	Third Ave Striping and Signing Improvement	314-5.7	LS	1	\$24,000.00	\$24,000.00
30	Main Bid	237310	Via Las Cumbres Striping, Signage, & Electrical Improvement	314-5.7	LS	1	\$40,000.00	\$40,000.00
							Subtotal	\$5,342,936.97
							Total	\$5,342,936.97