Welcome to DSD's WEBINAR: June 28, 2022

Spaces as Places

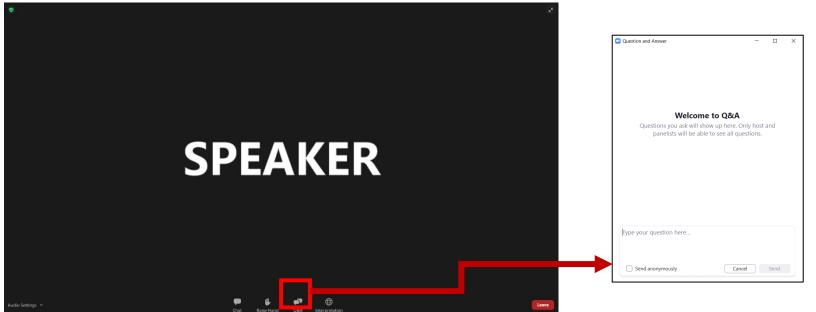
As a courtesy:

- **Please mute your microphone and turn your camera off**
- Do use the chat feature to submit any questions during the program
- * Additional time for questions will be available at the end of the program
- Use the Hand Raise feature to ask questions at the end

The program will begin promptly at <u>10 a.m.</u>




HOW TO USE ZOOM \ CÓMO USAR ZOOM



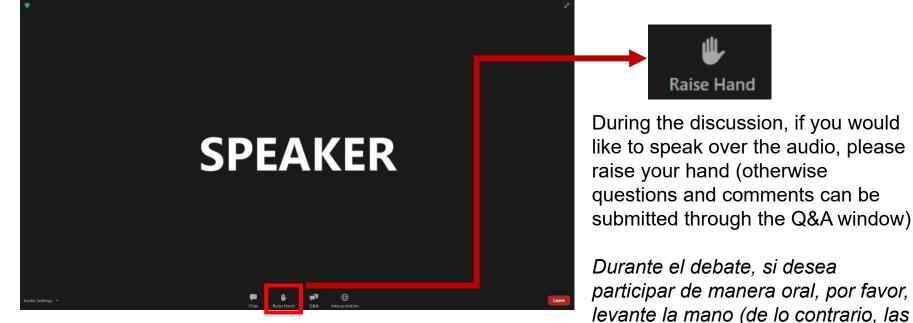
Please submit any questions during the presentation through the Q&A window (if you wish you can send your question anonymously) Mande sus preguntas durante la presentación por medio de la sección de Q&A (Si quiere, puede mandarlas de manera anónima)

HOW TO USE ZOOM \ CÓMO USAR ZOOM



del chat.

HOW TO USE ZOOM \ CÓMO USAR ZOOM

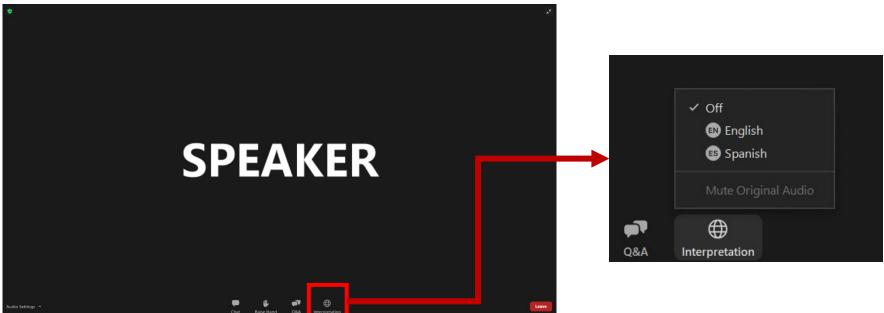


sandiego.gov

preguntas y comentarios pueden presentarse a través de la ventana

de preguntas y respuestas)

HOW TO USE ZOOM \ CÓMO USAR ZOOM



Please select your language of choice (you must select one option) Debe seleccionar el idioma de se preferencia (Tiene que escoger un idioma)

Spaces As Places Webinar Agenda

- Temporary Outdoor Operations (TOBO) and Spaces as Places History
- Menu of Options: Active Sidewalks, Dining on Private Property, Promenades, & Sidewalk Cafes
- Streetary
 - Requirements
 - Major Changes from TOBO
 - Resources to Plan and Design Your Project
 - July 13, 2022, Deadline to Apply
 - Required Submittal Documents
 - Online Application Process
 - Available Assistance

Temporary Outdoor Business Operations (TOBO)

COVID-19 State and City State of Emergencies requiring social distancing has impacted San Diego's small and medium size business community

The City of San Diego identified ways to support the local economy, and safely provide access to goods and services

Emergency ordinances that allow for Temporary Outdoor Business Operations for Retail, Eating and Drinking Establishments, and Personal and Commercial Services.

Emergency Ordinances Expire July 13th, 2022

Examples of the TOBO Four Outdoor Use Areas

Sidewalk Cafe



Street Closure



Pedestrian Plaza



Private Parking Lots



9





Internal City Coordination

Multi-Discipline Internal Working Group Meetings since January 2021





Development Services



SD





Transportation & SD







Public Outreach for Spaces as Places

- Chamber of Commerce
- Bayside Community Center
- Downtown Partnership
- SD Economic Development Corporation
- California Restaurants Association
- ✓City Heights CDC
- Hillcrest Business Association
- Business for Good
- ✓Little Italy Association of San Diego

- Promise Zone Working Group
- Convoy District
- Climate Action Campaign
 Circulate San Diego
- ✓ Little Saigon
- Equity Stakeholders Committee
- ✓PANA
- 🗸 Casa Familiar

Connect All – Jacobs Center



Development Services Department How will Spaces as Places improve San Diego's outdoor experience?

Activated streets and thriving public spaces

Facilitates the creation of wider sidewalks Allows for a variety of uses including outdoor dining

Allows for the creation of pedestrian and bike friendly streets

Ensures compatibility with surrounding land uses.

Menu of Options



STREETARIES



ACTIVE SIDEWALKS



OUTDOOR DINING WITHIN PRIVATE PROPERTY



PROMENADE



Right-of-Way Permit for Active Sidewalk

Extension of the curb into the parking lane to facilitate a variety of activities, such as recreation, outdoor dining and enjoyable public interaction



Building Permit for Outdoor Dining within Private Property

> Outdoor Dining in parking lots of a permitted eating and drinking establishment within Transit Priority Areas.



Promenade

Partial or complete street closure to vehicular traffic to facilitate active transportation uses such as walking, biking, recreation, outdoor dining and enjoyable public interaction

Sidewalk Cafe

Building Permit or Right-of-Way Permit



This information bulletin describes the approval process and submittal requirements for Sidewalk Café.

I. WHAT IS A SIDEWALK CAFÉ?

A sidewalk café is an area for outdoor dining located in the public right-of-way that is adjacent to a street level eating and drinking establishment. The regulations for sidewalk cafés are identified in San Diego Municipal Code (SDMC) Section 141.0621.

Outdoor eating and drinking establishment areas located on private property are not subject to the sidewalk café regulations.

II. SIDEWALK CAFÉ MAINTENANCE AND REMOVAL AGREEMENT (AGREEMENT)

An agreement recorded against the property, along with the required permit is required for any sidewalk café constructed in the public right-of-way and maintained by the property owner. This agreement will be prepared by staff during project review.

III. WHAT APPROVALS ARE REQUIRED?

Sidewalk cafés are permitted as a limited use in most commercial zones subject to the regulations in Section§141.0621, and may be approved as follows:

A. BUSINESS IMPROVEMENT DISTRICT (BID)

If the site is located within a BID and there will be no alcohol sales or new construction within the sidewalk café, approval maybe obtained directly from the BID in accordance with the Public Right of Way Enhancement Program. Please contact the applicable BID for information.

B. RIGHT-OF-WAY PERMIT

Sidewalk cafés consisting of only tables and chairs within 4 feet 6 inches of the building façade (no construction proposed within the right-of-way, and would not require building permit) will require a Right-of-Way Permit and Agreement.



Streetaries

Outdoor spaces created in areas formerly dedicated to parking spaces that serve as an extension of a restaurant or other establishment that sells food and drink

Streetary


Platform or Deck in Street Parking Lane

Sometimes Called a Parklet or Pedestrian Plaza



Location Requirements:

- ✓ Curbs with on street parking
- ✓ Yellow or green curbs
- ✓ Unpainted curbs
- ✓ 20 feet from intersection curb point of return





Location Restrictions:

X Speed limit > 30 mph







X Not within existing or planned bike lane





Location Restrictions:

- X Along bus lane, bus stops, existing or planned bike facility
- X Along a proposed bike lane project
- \mathbf{X} Within 10' of storm drain inlets or cleanouts
- X Within 5' radius of a fire hydrant
- X Over utility access panels, covers, handholes, transformers, water meters or water valves.

SPACES



sandiego.gov

PLANNING DEPT.



Design Requirements:

- ✓ Maintain 5 feet clear path of travel
- ✓ Platform even with sidewalk
- ✓ No overhead structures
 - Keep areas near intersections clear of structures
- ✓ Maintain clear sightlines and clear emergency access
 - 8" X 6" clear gutter along the length of the Streetary

SD) PLANNING DEPT.



Operational Requirements:

Public Right-Of-Way Permit

Encroachment Maintenance and Removal Agreement

✓ 2 Year renewable permit

✓ Limited operational hours within 150 feet of residential use

✓ Live entertainment restrictions

Comply with permitted noise levels

✓ No smoking or vaping

S P A C E S = P L A C E S

ES SD) PLANNING DEPT.

Fire Safety & Emergency Access



Credits: City of San Francisco

- A 3-foot wide horizontal and vertical emergency access gap for every 20 feet of structure length
- May include easily removable barrier for emergency personnel
- No overhead structures other than umbrellas
- Display address for each storefront on outside of enclosure



Fire Safety & Emergency Access



No overhead structure (Umbrellas are permitted)

Maintains sightlines & visibility above 42"

No heaters below umbrellas



Fire Safety & Emergency Access



No overhead structures allowed

Accessibility




Storm Water Compliance



Platform is even with the sidewalk

8" X 6 " clear gutter

Development Services Department Major Changes for Streetaries



Insurance Requirements



Encroachment Agreement

Property Owner Must Sign

Recorded on Title

Multiple Agreements Required if Encroaching in Front of Neighboring Property

Locational Criteria

- Separation Requirements from Poles and Equipment
 5 feet
- Distances from Intersections 20' from Curb Point of Return
- Bike Lanes Respected
- Sloped Streets Require Stepped Platforms for Access Every 10'

Design Requirements

- Designed by Architect or Engineer
- Constructed by Contractor
- No Roofs
- No Electrical
- ADA Access
- Historic Districts and Planned Districts

- Plan Check
- Inspection
- Development Impact 1/15th
- Per Square feet Per Year \$10, \$20, \$30 Doubled When Paying for Two Year Permit to \$20, \$40, \$60





Streetaries – Exclusive Use Fee

- Fee for exclusive use of right-of-way
- Open to public during non-operational hours

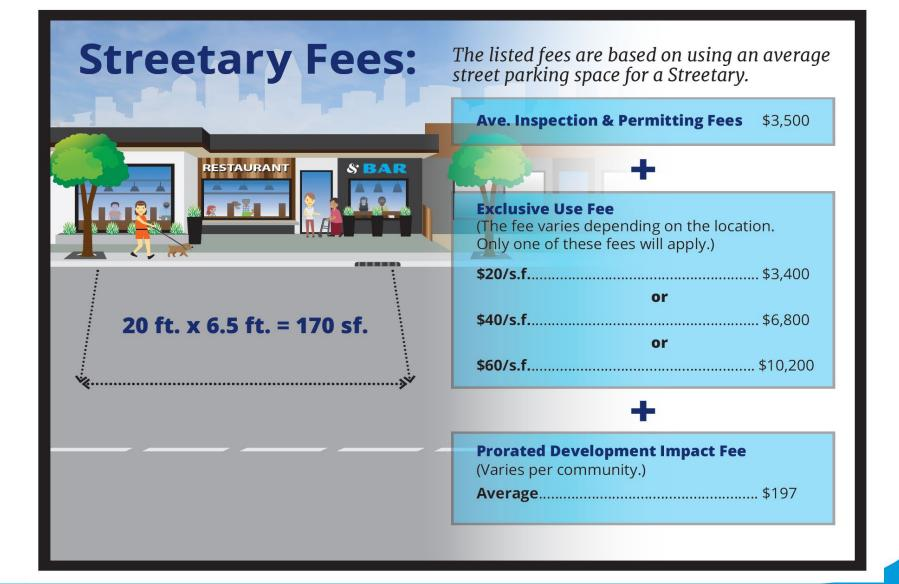




Safe and Enjoyable Places Citywide

- Full cost recovery enforcement/administration
- At least 50% of remaining funds to support and create outdoor dining areas within traditionally underserved neighborhoods
- Remaining revenue toward other Citywide public right-of way improvements







Valid for Two Years

Streetary Right-of-Way Permit



Renewable Every Two Years

Eating and Drinking Establishments Only

Streetary Checklist https://www.sa ndiego.gov/sites /default/files/ds

355_spaces_as _places_questi onare.pdf



THE CITY OF SAN DIEGO

FORM **DS-355** May 2022

Spaces as Places Ministerial Streetary Review Checklist

This checklist provides guidance on preparing Streetary designs required to apply for permits and will be updated as needed.

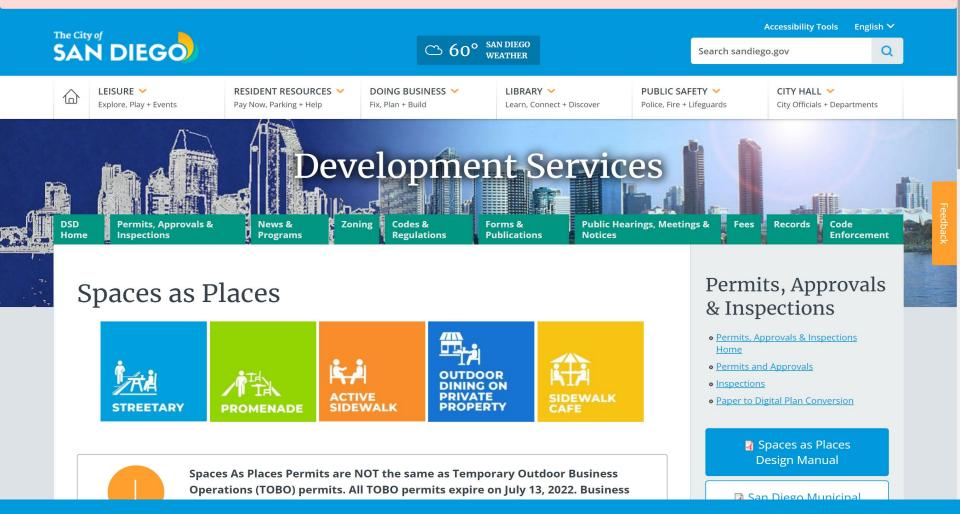
Selecting "Yes" confirms that the design of the Streetary meets the requirement. A selection of "N/A" below means that this requirement is not applicable.

A. General Requirements

	Yes	N/A	
١.			The platform is flush with the sidewalk.
2.			The Streetary is located at minimum 20 feet away from the nearest intersection or street corner.
3.			The Streetary is located at minimum 10 feet away from an alley.
1.			The Streetary is located outside of any San Diego Metropolitan Transit System (MTS) stop.
5.			The Streetary is located outside an existing or proposed bicycle lane or bicycle facility.
5.			The Streetary provides a 5-feet wide entry for every 10 feet of the utilized curb line.
7.			The Streetary has a minimum setback of 2 feet between its outer edge and the adjacent street travel lanes.
3.			The Streetary has a minimum setback of 4 feet from any adjacent parking spaces.

sandiego.gov/spaces-as-places

() Get the latest on COVID-19 | View status of City services | Trash/Recycling Collection Status



Design Manual https://www.sa ndiego.gov/sites /default/files/sp aces-as-placesdesignmanual.pdf



Information Bulletin



INFORMATION BULLETIN

304

May 2022

Spaces as Places

Spaces as Places allows for the use of the public right of way and private property for outdoor dining and other uses through a menu of options, including Streetaries, Active Sidewalks, Outdoor Dining on Private Property, and Promenades.

I. Where are Spaces as Places allowed?

Streetaries, Active Sidewalks and Outdoor Dining on Private Property are permitted where the Use Regulation Tables identify as a Limited Use. Generally, Streetaries, Active sidewalks and Outdoor Dining on Private Property are allowed in most Commercial Zones and Mixed Zones.

To determine if Spaces as Places is a permitted use for your business, you must first determine the Zoning designation for your property and if the Use Regulations Table for your Zone allows Spaces as Places.

II. Planning Your Project

To determine if Spaces as Places is a permitted use for your business, you must first determine the Zoning designation for your property and if the Use Regulations Table for your Zone allows Spaces as Places. Before applying, verify that Spaces as Places is a permitted use by:

- a. Verify the zoning designation for your business property using the <u>Zoning and Parcel Information</u> <u>Portal</u> (ZAPP) or the <u>Zoning Address Look-Up</u>.
- b. Cross-check your zoning designation with the <u>Use Regulations Table for your zone</u>. Streetaries and Active Sidewalks are listed as Separately Regulated Commercial Services Uses in the Use Regulation Tables and are grouped as Sidewalk Cafes, Streetaries and Active Sidewalks. Outdoor Dining on Private Property is listed as Separately Regulated Institutional Use in the Use Regulations Tables.
- c. Review <u>SDMC Chapter 13, Article 1, Divisions 1 through 7</u> to determine if the Use Regulation Tables for the property's Zone allows Spaces as Places. Streetaries and Active Sidewalks are listed as Separately Regulated Commercial Services Uses in the Use Regulation Tables and are grouped as Sidewalk Cafes, Streetaries and Active Sidewalks. Outdoor Dining on Private Property is listed as Separately Regulated Institutional Lies in the Lies Deviations Tables.

https://www.s andiego.gov/si tes/default/fil es/apply-fora-permitonlineengineering.p df



Apply for a **Permit Online**

ENGINEERING

Now and On-Going

- Applications for Spaces as Places right of way permits being accepted by DSD.
- Applications for Traffic Control Permits being accepted to allow for verification that the right of way occupied by Temporary Outdoor Business Operations (TOBO) have been returned to original condition.
- Code Enforcement of permitted TOBO locations to resolve Fire Marshall issues - primarily removal of roof structures.
- TOBOs that conflict with Capital Improvement Projects, utility projects and 5G projects must allow for these other projects to move forward.



May Letter



Development Services Engineering Division

May 20, 2022

Subject: Notice of Expiration of Temporary Outdoor Business Operations (TOBO) Permit **Action Required: Apply for Spaces as Places Permit to Continue Outdoor Operations.**

Dear Permit Holder,

Unless you received a Notice of Violation or Civil Penalty Notice, this letter supersedes any prior notification regarding your TOBO. On Wednesday, July 13, 2022, your TOBO Permit will expire.

All TOBO permitted operations must cease by this date, and all related structures, decks/platforms, and items in the street, sidewalk or parking lane(s) must be removed. The site must be restored to its original condition. *You must have submitted for or have an approved Spaces as Places permit, as outlined below, to continue business operations outdoors.*

What happens after July 13, 2022?

Continuation of TOBO operations beyond July 13, 2022, without submitting an application or having a valid Spaces as Places permit (information below) will be considered a violation of the City of San Diego Municipal Code and subject to Civil Penalties. In addition, the City may pursue legal remedies should you fail to act. Given the timeline for permit review, you are encouraged to apply as soon as possible to ensure you have a new permit issued in advance of July 13, 2022. Submittal of a Spaces as Places application, only available to



May 2022









LETTER SENT TO TOBO BUSINESSES EXPLAINING SPACES AS PLACES OPTIONS LETTER GAVE NOTICE TO START PERMIT PROCESS FOR SPACES AS PLACES OR REMOVE BY JULY 13TH LETTER FUNCTIONED AS APPROX. 45-DAY NOTICE TO REMOVE LETTER MADE BUSINESSES AWARE THAT A TRAFFIC CONTROL PERMIT IS REQUIRED TO DEMONSTRATE AREA HAS BEEN RETURNED TO ORIGINAL CONDITION



June Letter



Development Services Engineering Division

June 13, 2022

Subject: 30-Day Notice to Remove Temporary Outdoor Business Operations (TOBO)

Action Required: Apply for Spaces as Places Permit to Continue Outdoor Operations.

Dear Permit Holder,

Unless you received a Notice of Violation or Civil Penalty Notice, this letter supersedes any prior notification regarding your TOBO. On Wednesday, July 13, 2022, the emergency ordinance that allowed for TOBO will expire.

All TOBO permitted operations must cease by this date, and all related structures, decks/platforms, and items in the street, sidewalk, parking lane(s) or private parking lots must be removed. The site must be restored to its original condition. *You must have submitted for or have an approved Spaces as Places permit, as outlined below, to continue business operations outdoors.*

What happens after July 13, 2022?

Continuation of TOBO operations beyond July 13, 2022, without submitting an application or having a valid Spaces as Places permit (information below) will be considered a violation of the City of San Diego Municipal Code and subject to Civil Penalties. In addition, the City may pursue legal remedies should you fail to act.



June 2022







SECOND LETTER SENT TO TOBO BUSINESSES EXPLAINING SPACES AS PLACES OPTIONS LETTER GAVE NOTICE TO START PERMIT PROCESS FOR SPACES AS PLACES OR REMOVE BY JULY 13TH LETTER FUNCTIONED AS 30-DAY NOTICE TO REMOVE



July 13, 2022

All TOBOs must be removed or application must be made for Spaces as Places permit

In the right-of-way a Traffic Control Permit must be obtained or application must be made for a Spaces as Places Right-of-Way Permit

Code Enforcement to begin on TOBOs that have not applied for a permit



Timing TBD

Coastal Commission must certify Spaces as Places regulations in the Coastal Zone

Until certification Spaces as Places right of way permits cannot be issued in the Coastal Zone

It is possible that a Coastal Development Permit will be required for Spaces as Places projects

After July 13, 2022





CODE ENFORCEMENT FOR TOBO SITES THAT HAVE NOT OBTAINED A TRAFFIC CONTROL PERMIT TO REMOVE ITEMS OR MADE APPLICATION FOR SPACES AS PLACES STREETARY RIGHT-OF-WAY PERMITS PLAN IS TO ALLOW TOBOS TO REMAIN IN PLACE AS LONG AS APPLICATION HAS BEEN MADE FOR A SPACES AS PLACES STREETARY RIGHT-OF-WAY PERMIT Ō

PROJECTS WILL NEED TO CONTINUE THE PERMIT PROCESS IN A TIMELY MANNER



SITES LOCATED IN THE COASTAL OVERLAY ZONE WILL NOT BE ABLE TO OBTAIN A SPACES AS PLACES STREETARY RIGHT-OF-WAY PERMIT UNTIL A COASTAL DEVELOPMENT PERMIT IS OBTAINED, BUT DSD WILL ACCEPT APPLICATIONS FOR SITES LOCATED WITHIN THE COASTAL OVERLAY ZONE



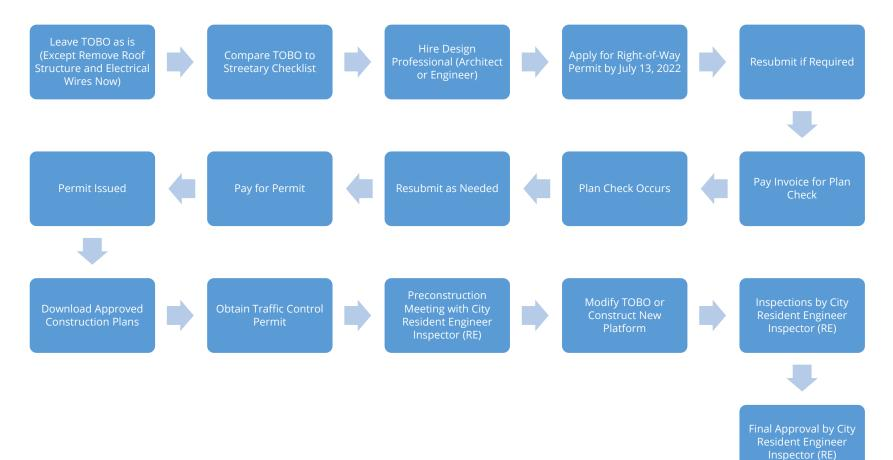
TOBOS THAT CONFLICT WITH CAPITAL IMPROVEMENT PROJECTS, UTILITY PROJECTS AND 5G PROJECTS MUST ALLOW FOR THESE OTHER PROJECTS TO MOVE FORWARD

Traffic Control Permit

Required if you do not want to continue with outdoor operations in the right-of-way

Required for Spaces as Places Rightof-Way Permits after permit issuance and prior to start of construction

Streetary Recommended Steps



NAME AND TITLE:

Submittal **Requirement:**

Construction Plan DS-3179SAP or DS-3179SAPL

	WORK TO BE	<u>DONE</u>	
	SPACES AS PLACE ACCORDING TO THE OF THE CITY OF S	S IMPROVEMENTS CONSIST OF THE FOLLO SE PLANS AND THE SPECIFICATIONS AND AN DIEGO	WING WORK TO BE DONE STANDARD DRAWINGS
	STANDARD SPECIFIC	ATIONS:	
	DOCUMENT NO.	DESCRIPTION	
	PWPI010119-01	STANDARD SPECIFICATIONS F CONSTRUCTION (GREENBOOK)	OR PUBLIC WORKS), 2018 EDITION
	PWP1010119-02	CITY OF SAN DIEGO STANDA. FOR PUBLIC WORKS CONSTR 2018 EDITION	RD SPECIFICATIONS UCTION (WHITEBOOK),
	PWPI010119-04	CITYWIDE COMPUTER AIDED L DRAFTING (CADD) STANDARD	DESIGN AND IS, 2018 EDITION
	<i>PWPI060121−10</i>	CALIFORNIA MANUAL OF UN DEVICES REVISION 6(CA MU 2014 EDITION	IFORM TRAFFIC CONTROL ICD REV6),
	₩ <i>₽₩₽1030119−05</i> NTS	CALIFORNIA DEPARTMENT OF U.S CUSTOMARY STANDARD 2018 EDITION	
	STANDARD DRAWN	I <u>CS:</u>	
VICINITY MAP	DOCUMENT NO.	DESCRIPTION	
PREPARED FOR: NAME OF COMPANY:	PWPI010119-03	CITY OF SAN DIEGO STANDA PUBLIC WORKS CONSTRUCTIO	
ADDRESS:	PWPI030119-06	CALIFORNIA DEPARTMENT OF U.S CUSTOMARY STANDARD	TRANSPORTATION PLANS, 2018 EDITION
NAME AND TITLE: PHONE: EMAIL:	<u>LEGEND</u> DESCRIPTION	STANDARD DRAWING	SYMBOL
PREPARED BY: NAME OF COMPANY: ADDRESS:			

Submittal Requirement:

Stormwater Form



Stormwater Requirements



FORM

DS-560

Applicability Checklist

Project Address:

Development Services Department

Project Number:

SECTION 1: Construction Stormwater Best Management Practices (BMP) Requirements

All construction sites are required to implement construction BMPs per the performance standards in the Stormwater Standards Manual. Some sites are also required to obtain coverage under the State Construction General Permit (CGP)¹, administered by the California State Water Resources Control Board.

For all projects, complete Part A - If the project is required to submit a Stormwater Pollution Prevention Plan (SWPPP) or Water Pollution Control Plan (WPCP), continue to Part B.

PART A - Determine Construction Phase Stormwater Requirements

1. Is the project subject to California's statewide General National Pollutant Discharge Elimination System (NPDES) permit for Stormwater Discharges Associated with Construction Activities, also known as the State Construction General Permit (CGP)? (Typically projects with land disturbance greater than or equal to 1 acre.)

O Yes, SWPPP is required; skip questions 2-4. O No; proceed to the next question.

2. Does the project propose construction or demolition activity, including but not limited to, clearing, grading, grubbing, excavation, or any other activity resulting in ground disturbance and/or contact with stormwater?

O Yes, WPCP is required; skip questions 3-4. O No; proceed to the next question.

3. Does the project propose routine maintenance to maintain the original line and grade, hydraulic capacity, or original purpose of the facility? (Projects such as pipeline/utility replacement)

O Yes, WPCP is required; skip question 4. O No; proceed to the next question.

- 4. Does the project only include the following Permit types listed below?
 - Electrical Permit, Fire Alarm Permit, Fire Sprinkler Permit, Plumbing Permit, Sign Permit, Mechanical Permit, Spa Permit.
 - Individual Right of Way Permits that exclusively include only ONE of the following activities: water service, sewer lateral, or utility service.
 - Right of Way Permits with a project footprint less than 150 linear feet that exclusively include only ONE of the following

Submittal Requirement:

Encroachment Agreement Signed by Owner

SD Develoj Service	SD Development Services					
RECORDING REQUES THE CITY OF SAN DIE WHEN RECORDED, M	GO					
		(THIS SPAC	CE FOR RECORDER'S USE ONLY)			
FORM DS-435 April 2022	-	etary Encroachment, Maintenance, and noval Agreement				
PRJ Number	PMT Number		Agreement Number			
Maintenance, and Remo		hade by and between	Municipal Code [SDMC], this Encroachment, the City of San Diego, a Municipal Corporation ed at:			
and more particularly d	escribed as					
in the City of San Diego,	County of San Diego, State	of California.				
Right of way for the use	and benefit of the Property	as shown on the pla	onstruct and operate a streetary, in the Public ns on file with the City of San Diego and grees with the City of San Diego as follows:			

- 1. The streetary shall be installed and maintained in a safe and sanitary condition at the sole cost, risk and responsibility of the Property Owner and their successors in interest.
- 2. With respect to any liability, including but not limited to claims asserted, demands, causes of action, costs, expenses, losses, attorney fees, damages, expenses or any utility providers whose facilities located within the public right-of way or payments that the City may sustain or incur in any manner for damages or injuries, including those to any person (including disability, dismemberment, illness damages, or death) or property,

Streetary Right-of-Way Permit Online Application and Submittal Process



Step 1 - Streetary Right-of-Way Permit

- Log into your online permitting account.
- Enter your username and password.*
 - * If you are a new user, see the <u>tutorial</u> on how to register for an account.

Home	DSD Permits	DSD Code Enforcement					
Advan	Advanced Search						
User	r Name or E-mail:		Password:	Login »			
Reme	ember me on this cor	mputer I've forgotten my password	New Users: Register for an Account				

Please Login

Many online services offered by the Agency require login for security reasons. If you are an existing user, please enter your user name and password in the box on the right.

New Users

If you are a new user you may register for a free Citizen Access account. It only takes a few simple steps and you'll have the added benefits of seeing a complete history of applications, access to invoices and receipts, checking on the status of pending activities, and more.

Register Now »

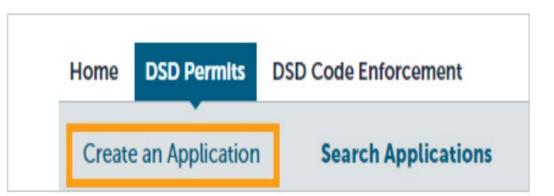
Step 2 - Streetary Right-of-Way Permit

Select "DSD Permits"



Step 3 - Streetary Right-of-Way Permit

 Select "Create an Application"



Step 4 - Streetary Right-of-Way Permit

- Read and acknowledge the Disclaimer
- Click Continue Application

General Disclaimer

This website is intended for convenience and informational purposes only.

While we strive to ensure the accuracy, timeliness, and function of this website, the City of San Diego makes no representations or warranties regarding its content, condition, sustained performance, resistance and immunity to computer viruses or malware, or proprietary infringement.

I ave read and accepted the above terms.

Continue Application »

Step 5 - Streetary Right-of-Way Permit

Select a Record Type

• Select the permit type you would like to apply for and click Continue Application

Note: For PTS Permits, please refer to instructions in the OpenDSD User Guide to PTS Projects.

Select a Record Type

> PTS O PTS Electronic Submittal Simple No Plan Permits O No-Plan - Nonresidential/Multifamily - Electrical O No-Plan - Nonresidential/Multifamily - Mechanical O No-Plan - Nonresidential/Multifamily - Plumbing O No-Plan - Residential - Combination Mech/Elec/Plum Traffic & Transportation O Traffic Control Permit O Transportation Permit Grading, Right of Way, Mapping Applications O Deferred As Graded O Engineering Construction Change O Grading, ROW, Mapping - Associated Submittal O Grading, ROW, Mapping - Standalone O Right of Way - Dry Utilities O Right of Way - Minor - Rapid Review

Continue Application

Miscellaneous Applications O Others

Building Applications

O Building Construction O Building Construction - CIP or Public Project O Building Construction - Master Plan Accessory Structure O Building Construction - Master Plan MDU O Building Construction - Master Plan SDU O Building Construction - Special Programs O Building Construction Change O Deferred Fire Submittal O Deferred Submittal O Demolition O Fire O Fire Construction Change O Photo-voltaic Construction Change O Photo-voltaic Residential Project O Plan - Mechanical/Electrical/Plumbing Standalone O Sign

Step 5a - Streetary Right-of-Way Permit

Select a Record Type

- For new engineering or mapping submittals, elect "Grading, ROW, Mapping Standalone"
- Click Continue Application

Note: For PTS Permits, please refer to instruction in the <u>OpenDSD User Guide to PTS Projects</u>.

Grading, Right of Way, Mapping Applications

- Deferred As Graded
- Engineering Construction Change
- O Grading, ROW, Mapping Associated Submittal
- Grading, ROW, Mapping Standalone
- 🔵 Right of Way Dry Utilities
- 🔿 Right of Way Minor Rapid Review

Continue Application »

Step 6 - Streetary Right-of-Way Permit

Submittal Validation

Answer the submittal validation questions.

If the answer is "Yes" to both questions you must submit a **Grading, ROW, Mapping- Associated** submittal to complete the permit application

Otherwise, click Continue Application

Submittal Validation

Submittal Validation

*Will this application have associated approvals such as Grading, ● Yes ○ No Right of Way, or Mapping Actions on the same site :

Are you submitting this application as an "Associated Submittal" to \bigcirc Yes \bigcirc No an existing Grading, Right of Way, or Mapping Actions in progress:

Step 7 - Streetary Right-of-Way Permit

Address Validation

- Indicate if there is an address for the Project Site
- Click Continue Application

ADDRESS VALIDATION

*Do you have an address for the project site?:

○ Yes ○ No

Continue Application »

Step 8 - Streetary Right-of-Way Permit

Address or Parcel Entry

- Enter Street No. and Street name only
- Click *Search* (the system will populate the parcel info)

np: For nume	enc stre	et names	in single digits, add a zei	o (o). For exampl	e, for	ISU AV	use
* Street No.:		Direction:	* Street Name:		Street	Type:	
1222		Select	Olst		Av	•	
Search	Clear						
Search	Clear						

marie Street Nerwas in single disits add a zero (0). For example, for 1st Av yes (

Step 9 - Streetary Right-of-Way Permit

Code Validation

Answer the Code enforcement Case question:

- If "no," continue application:
- If "yes," answer the additional questions

CE CASE VALIDATION	
*Is there a code enforcement violation case on this	site?: O Yes 💿
ode Enforcement Case Validation	
Code Enforcement Case Validation	
Code Enforcement Case Validation	
	● Yes ◯ No
Code Enforcement	Yes O No NC 123456
Code Enforcement *Is there a code enforcement violation case on this site?:	

Step 10 - Streetary Right-of-Way Permit

Project Information

Provide the following:

- 1. Project scope
- 2. Processing timeline
- 3. Applicant type
- Associated discretionary permit number(s), if applicable. If none, enter "N/A."
 - When complete, click *Continue Application*

iding, ROW, Mapping - Stan	dalone				
vaidation	1 Project Location	7 Project Information	4 Project Documents	5 Raview	6
p 3 : Project Information	on > Project Information	,			indicites a required flet
ustom Fields					
roject Information				_	
Define the scope of the work:		New Taffe Egnal.	*What is the processing timeline request application?:	ted for this	•
		Authorized Agent of 3	*Provide associated prior Discretionary	Approval Number(s)	- 1
Applicant Type:					

Step 11 - Streetary Right-of-Way Permit

Permit Specific Requirements

- Select permit type and answer any additional questions
- Click Continue Application

Step 3: Project Information > Permit Requirements

Custom Fields						
PERMIT REQUIREMENTS						
*Select the permit type:	Grading	•				
Select the type of Grading Permit: *	OSelect	•				

Step 12 - Streetary Right-of-Way Permit

Upload Required Project Documents

Required documents will be listed

- Select 'Choose File' and drag/drop or search your files to attach them.
- You will not be able to continue if files have not been uploaded.

If you encounter Failed Scout Validation, use the <u>Scout link</u> and check your files.

Scout Validation Help



Step 4: Project Documents > Required Documents

equired Documents						
The maximum file size allowed is 200 MB .						
 Required Documents 1. Required Attachment - Construction Plan (DS-3179) 	Choose File No file chosen					
2. Required Attachment - Storm Water Req. Applicability Checklist (DS-560)	Choose File No file chosen					

Continue Application »

Step 13 - Streetary Right-of-Way Permit

Additional Documents

Upload any Additional Documents you wish to include with your submittal

• Click Add

Step 4: Project Documents > Additional Documents

Please add any additional documents/forms or reference material that you feel are pertinent to the review and approval of this permit applicati

Addi	ditional Documents							
	The maximum file size allowed is 200 MB.							
			Туре					
	DS-3179 final draft BD.pdf	130.14 kB	Construction Plan (DS-3179)					
	DS-560.pdf	1.12 MB	Storm Water Req. Applicability Checklist (DS-560)					
	Add							

Step 14 - Streetary Right-of-Way Permit

- Select 'Choose File' and drag/drop or search your files to attach them
- Click 'Type' drop-down and select file type
- Provide a brief description of the document
- Click the Submit button
- Click Continue Application

New Attachment

New Attachment

Choose File Building Con...ns Vol 2.pdf

Туре

Building Construction Plans Vol. 2

Description

Volume 2

Close Submit

Continue Application »

sandiego.gov

~

Step 15 - Streetary Right-of-Way Permit

Review Application

Review the Application and return to previous steps by clicking on green and yellow steps tabs

	_			
1 2 6 4 Holoste V Poget Designation V Descent	ain.	E Distantian 2	li ultar	E ^{Talastini}
Save and means later				Continue Application
Please craims all information below. Click the Tubi' hadrons in make changes in	uniters of Castinus Apple			
Record Type				
		Fire		
Address Validation				
ACCUTE ON DATE OF				
Address				
1777 Blaide				
Parcel				
Parced Number 523-535 2820 Logal Description HECTER CLIEBOR 42.11 70400 Dile				
Additional Information-If applicable				
Addressed Information List any additional partner(ic) associated with the project senger		List any unit number(s) associated with	me project seager Taile (15	
Code Enforcement Case Validation				
Cade Inforcement Inforce a code enforcement violation care on Discole?. No				
Select Scope and Timeline				
Napas Manmainn Britan 18a angar at 18a waris. Pire prevail, Michen Juand Applicant 1992 : Authorized Appel of Property Danser or Other Person pre	Ri C. Sentines 112 (2102	What is the processing theoline request Preside descenter building Preside App	n far ffin application is Namlari Loui Namlari	
Parmit Specific Regularements				
Promi Type Talasi permi Types - Fire	Promit - Kitchen Hand			
Historic Designation				

Step 16 - Streetary Right-of-Way Permit

- Acknowledge the final certification
- Click Continue Application

I certify that I have read this application and state the above informate entitlement to the use of the property that is the subject of this applit policies and regulations applicable to the proposed development or laws or regulations, including before or during final inspections. City regulation, nor does it constitute a waiver by the City to pursue any the city to enter the above-identified property for inspection purpose



y checking this box, I agree to the above certification.

Continue Application »



Step 17 - Streetary Right-of-Way Permit

Your record number will created and displayed, and an email with further instructions will be sent.

Step 8: Submitted

Your application has been successfully submitted. Please print your record and retain a copy for your records.

Thank you for using our online services. Your Record Number is PRJ-8001732.

You will need this number to check the status of your application or to schedule/check results of insp fees have been assessed or permit issuance has been processed.

Choose "View Record Details" to Schedule Inspections, check status, or make other updates.

View Record Details »

Step 18 - Streetary Right-of-Way Permit

You will receive a system generated email with your project number and what to expect next.

Hello DONNA D'ORSI,	
Development Services has created yo	ur application.
Record ID: PRJ-8003236	
Record Address: 1222 01st Av, San E	hego, CA
Record Type: General	
Please do not reply to this email, this	s mailbox is not monitored.
We received the documents you subm	nitted and the current status of your project is In Queue.
Please allow 2-3 business days for yo	ur submittal to be processed. During Pre-Screen the documents will be reviewed by staff for completeness in accordance with the Project Submittal Manual.
An email notification will be sent with	h the next steps to complete the submittal process.
The progress of your application can	be tracked through your Online Permitting Account
For questions about your user accou	Int or help uploading, contact <u>DSDProjectInfo@sandiego.gov</u>
Thank you,	
City of San Diego	
Development Services Department	
serere parent our rees peparanent	

Streetary Permit Process Timeframes Completeness Check – Currently 12 Working Days

First Review – 20 Working Days

Second Review – 11 Working Days

Issuance - Currently 12 Working Days

Express Option

Applicant's Designer Response Time





Economic Development

SDBusiness@sandiego.gov

Online Virtual Appointments Development Services Webpage

Small Business and Restaurant Assistance Program





Questions?